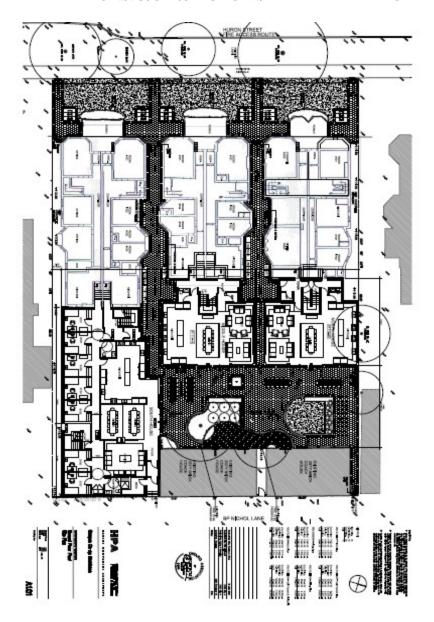
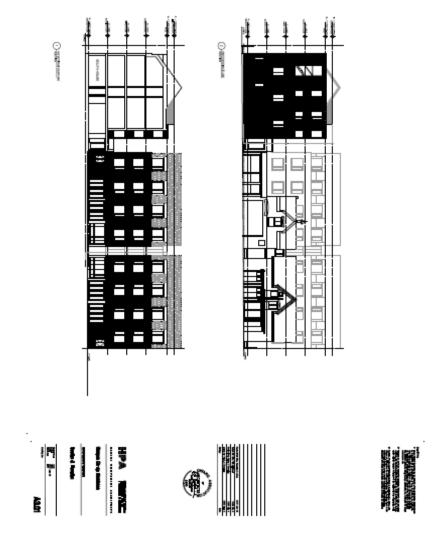
## PERMITTED ALTERATIONS: 395-405 HURON STREET ATTACHMENT NO. 4

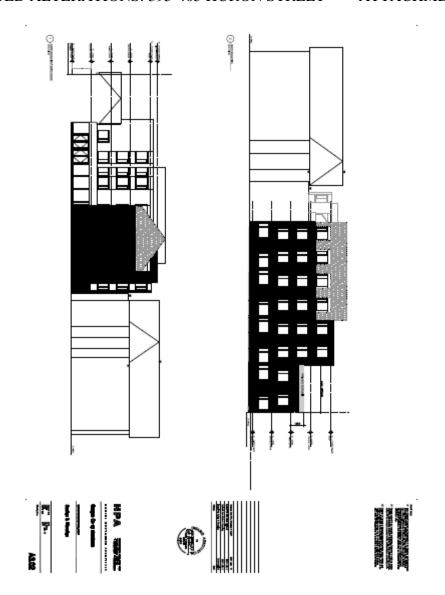
Drawing No.:	Description:	Prepared By:	Date:
	*	1 ,	
A1.01	Ground Floor / Site Plan	Hariri Pontarini Architects	June 13, 2007
A3.01	Sections and Elevations	Hariri Pontarini Architects	June 13, 2007
A3.02	Sections and Elevations	Hariri Pontarini Architects	June 13, 2007
A3.03	Sections and Elevations	Hariri Pontarini Architects	June 13, 2007
A3.04	Sections and Elevations	Hariri Pontarini Architects	June 13, 2007
A3.05	Sections and Elevations	Hariri Pontarini Architects	June 13, 2007
A3.06	Sections and Elevations	Hariri Pontarini Architects	June 13, 2007



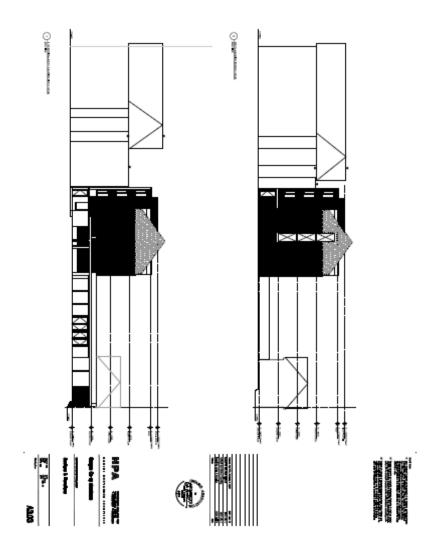
Proposed Ground / Site Plan as shown on the plans by Hariri Pontarini Architects dated June 13, 2007



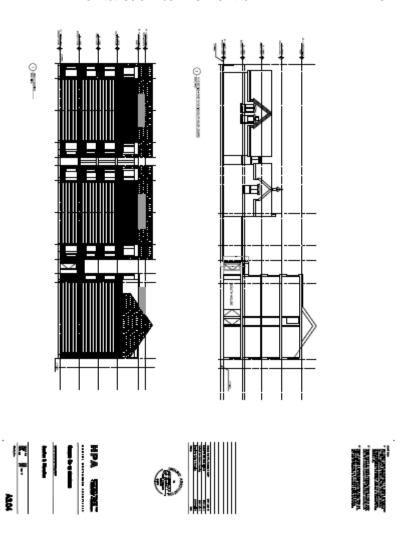
Proposed East Elevations as shown on the plans by Hariri Pontarini Architects dated June 13, 2007



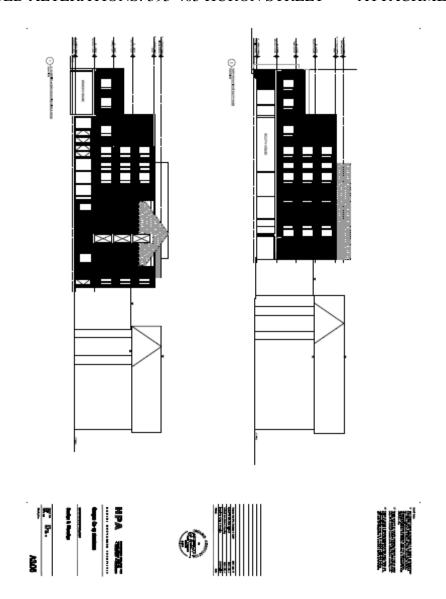
Proposed South and North Elevations as shown on the plans by Hariri Pontarini Architects dated June 13, 2007



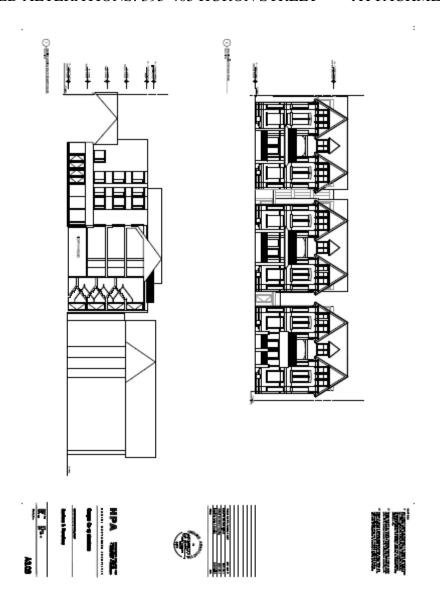
Proposed South Elevation at North Addition and East/West Section, South Elevation of Middle Addition as shown on the plans by Hariri Pontarini Architects dated June 13, 2007



Proposed North/South Section through South Addition West Elevation and Connection to Heritage Buildings as shown on the plans by Hariri Pontarini Architects dated June 13, 2007



Proposed North Elevation at South Addition East/West Section – North Elevation of Middle Addition as shown on the plans by Hariri Pontarini Architects dated June 13, 2007



Proposed West Elevation and Section Looking South at North Addition as shown on the plans by Hariri Pontarini Architects dated June 13, 2007