

This location map is for information purposes only. The exact boundaries of the property are <u>not</u> shown.

PHOTOGRAPHS: 38A &B BOSWELL AVENUE



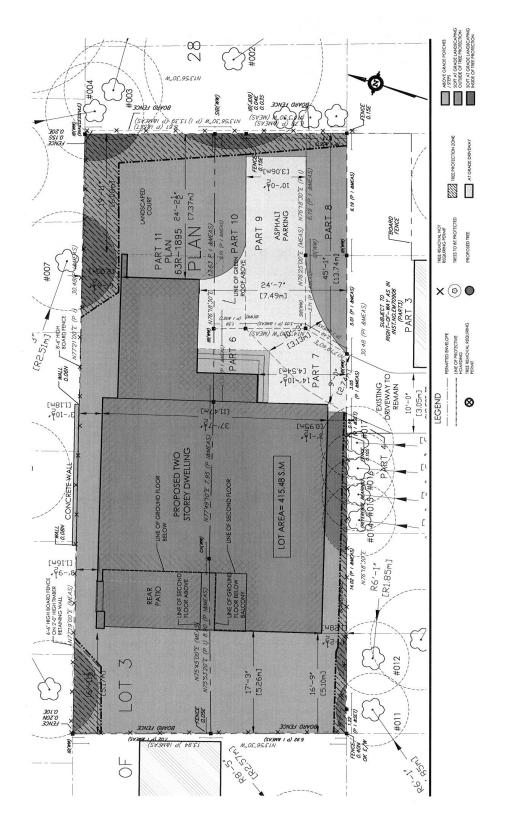


View North from Boswell along access lane.

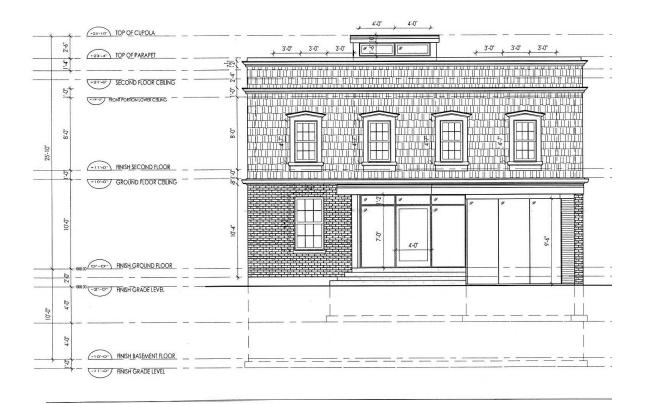
Original structure (s/w corner)

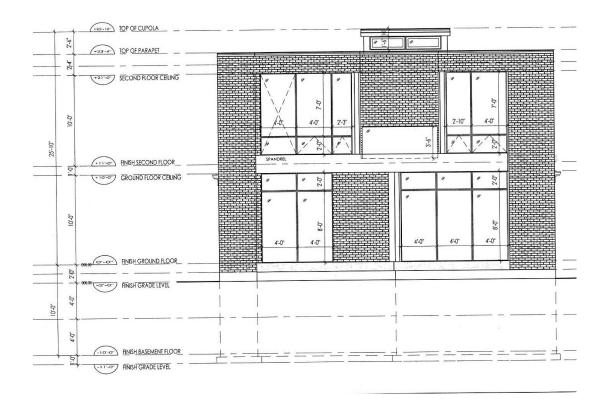



East façade (August 2008)

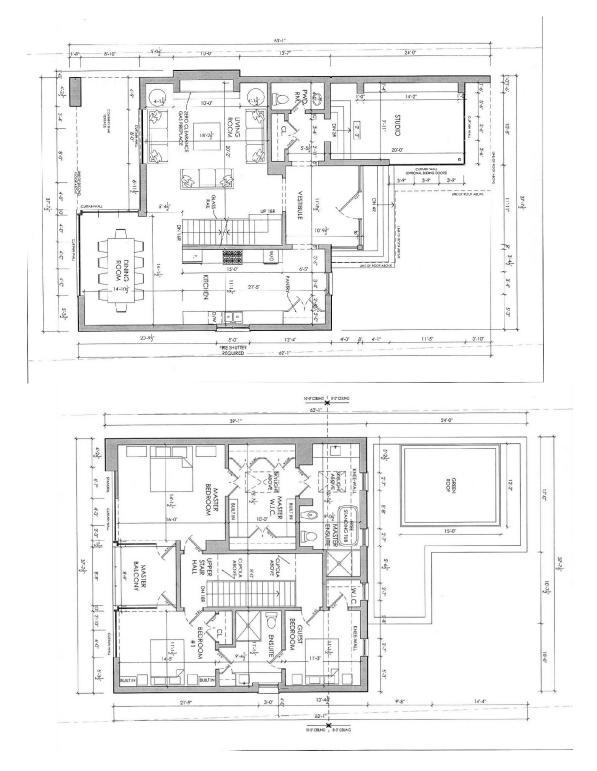


ELEVATIONS: 38A &B BOSWELL AVENUE










COMPUTER RENDERINGS: 38A &B BOSWELL AVENUE...ATTACHMENT NO. 7



COMPUTER RENDERING: 38A &B BOSWELL AVENUE...ATTACHMENT NO. 8

