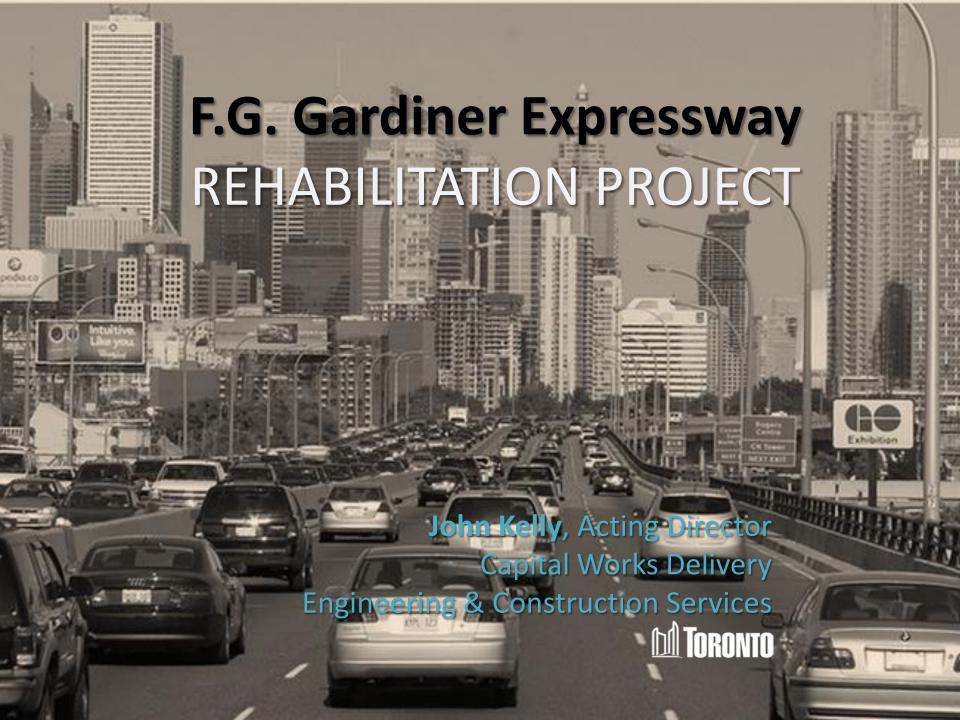
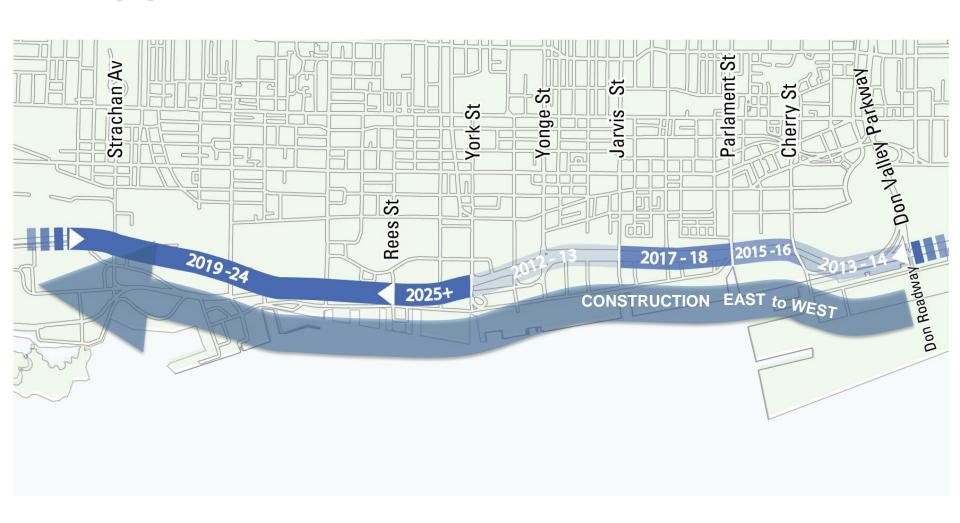
# F.G. Gardiner Expressway Public Works and Infrastructure Committee





## Approved 2012 Rehabilitation Plan

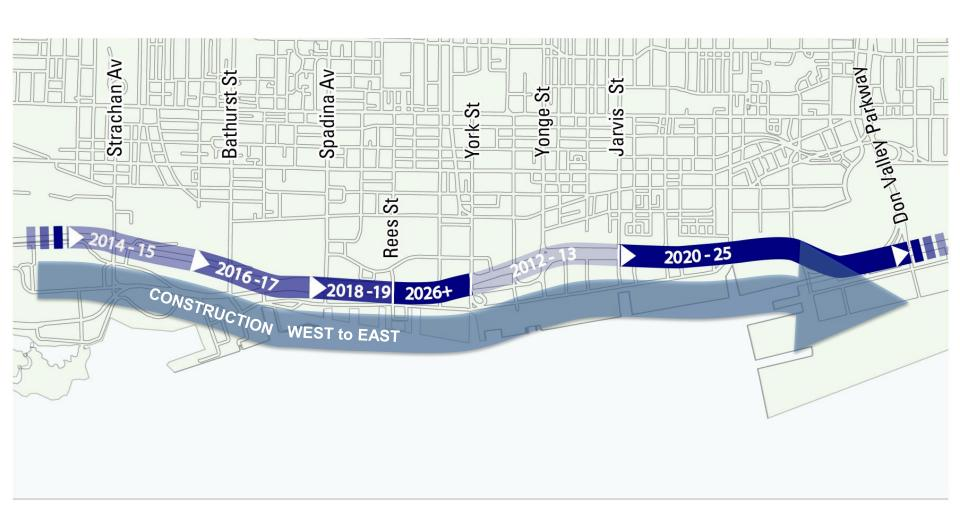


### F.G. Gardiner East

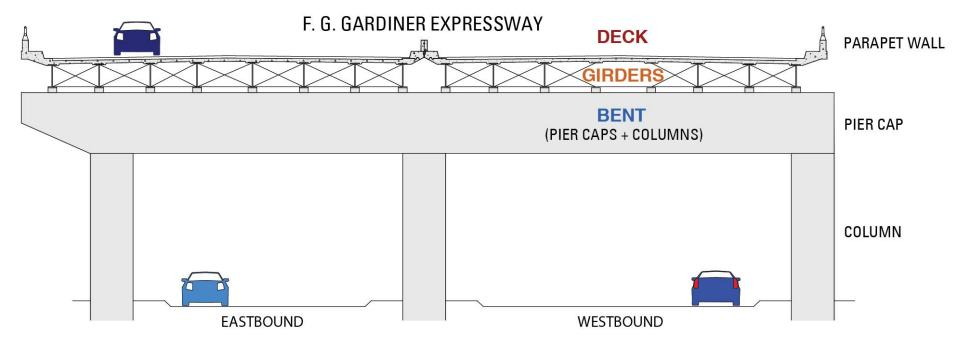
## **Environmental Assessment Study Area**



## Revised 2013 Rehabilitation Plan

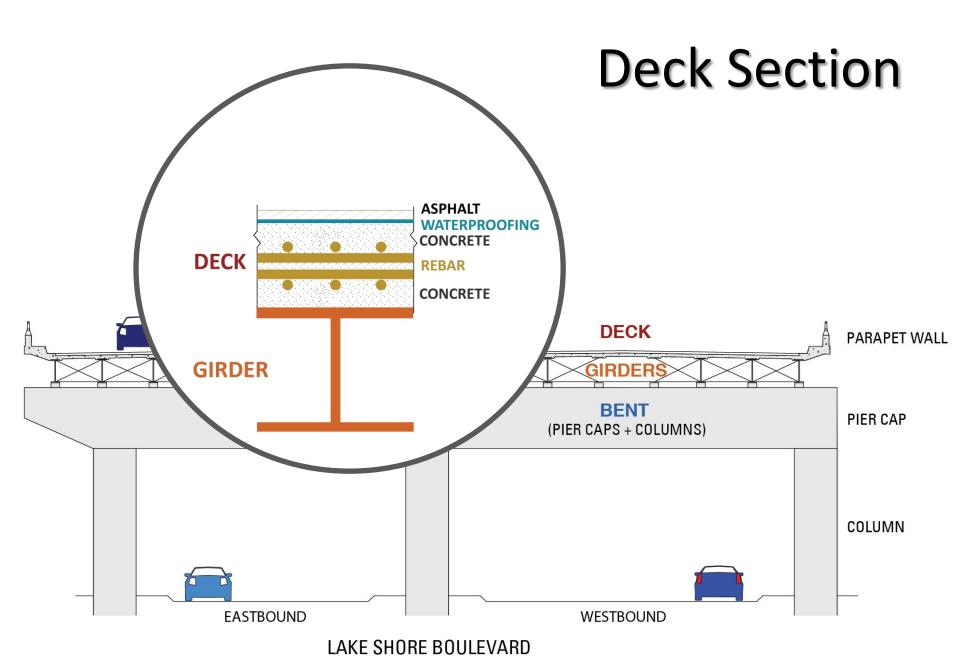


# **Typical Section**



LAKE SHORE BOULEVARD






### Other Maintenance

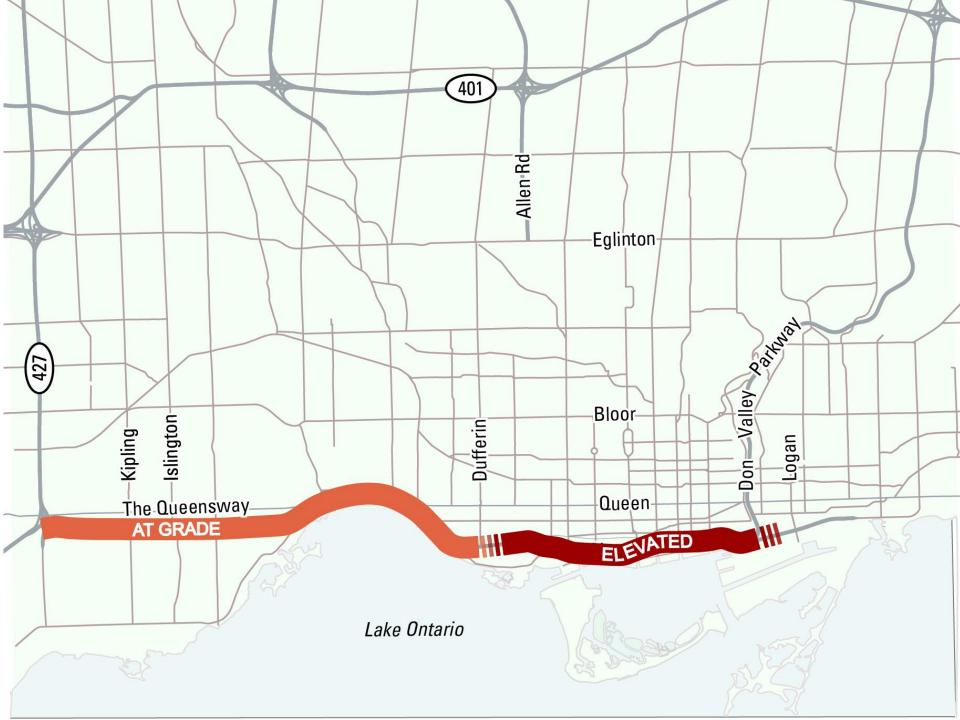
**Bent Repairs** 



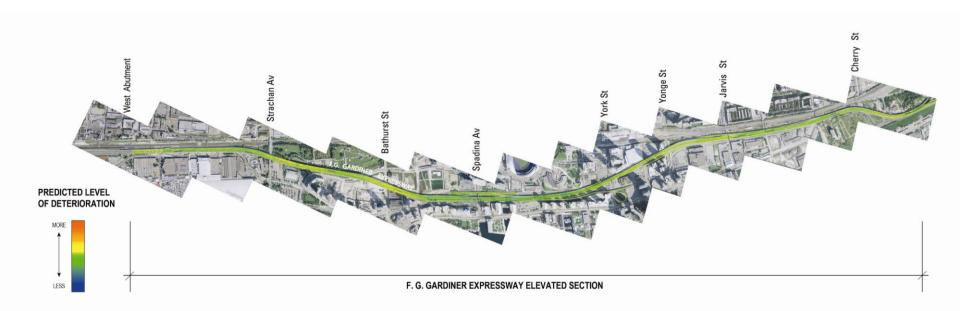
**Timber Bracing** 



Visual Inspection and Controlled chipping



# **Ground Penetrating Radar**



DRAFT SUMMARY GROUND PENETRATING RADAR BRIDGE DECK SURVEY November 2012 F. G. GARDINER EXPRESSWAY - ELEVATED SECTION





## F.G. Gardiner East Environmental Assessment Study Area



## **Project Goals**



1. Revitalize the Waterfront

2. Reconnect the City with the Lake



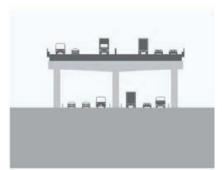
3. Balance Modes of Travel



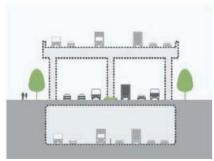
4. Achieve Sustainability

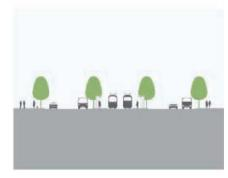
5. Create Value

#### **Alternatives**









#### do nothing

and maintain the elevated expressway

#### improve

the urban fabric while maintaining the existing expressway

#### replace

with a new above or below grade expressway


#### remove

the elevated expressway and build a new boulevard

#### **Evaluation Lenses**



Environment



**Economics** 



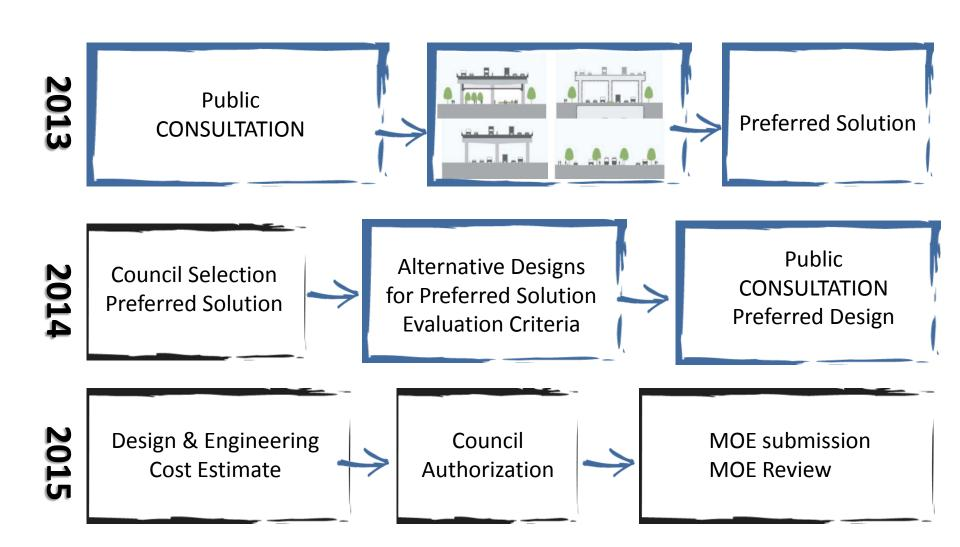
Urban Design



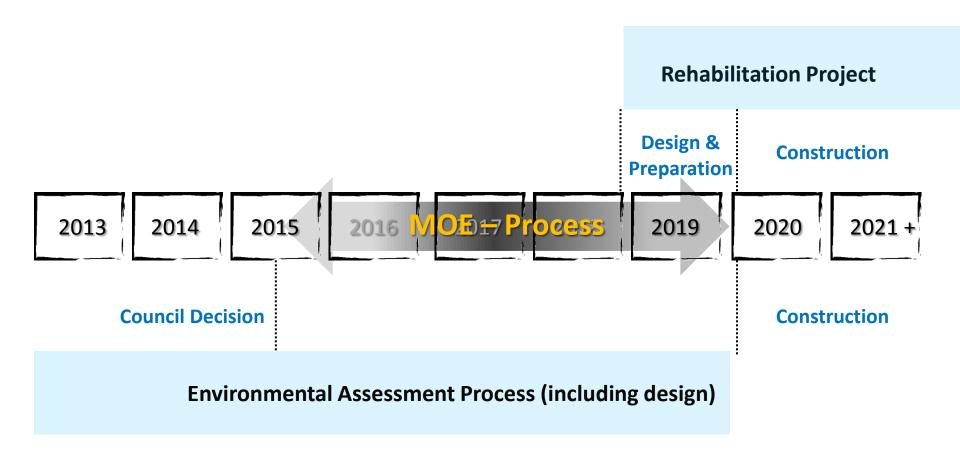
Transportation + Infrastructure



#### EA Schedule



## **EA & Rehabilitation Phasing**



# F.G. Gardiner Expressway Public Works and Infrastructure Committee

