Appendix B

SITE DETAILS 200 MADISON AVENUE

Property Location

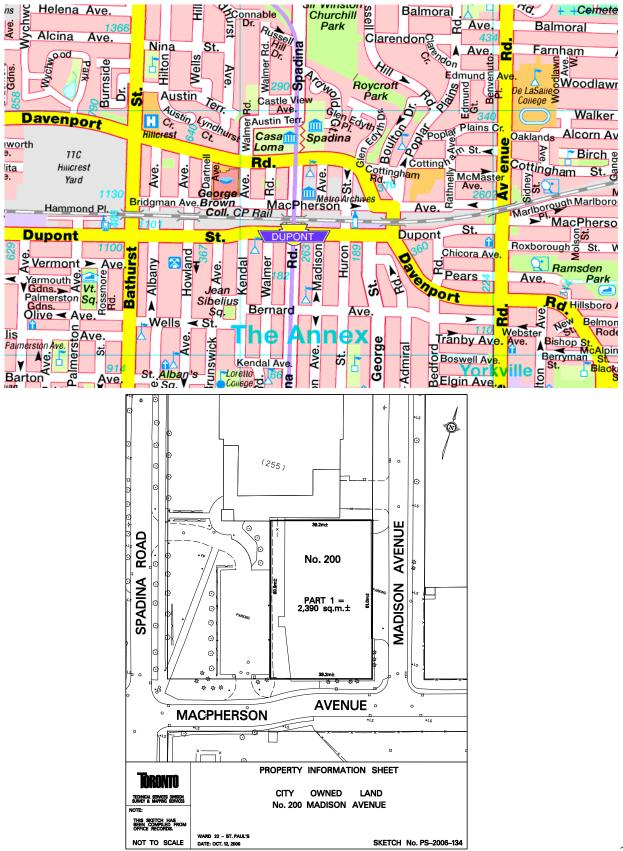
Address:	200 Madison Avenue
Location:	Northwest corner of Madison Avenue and MacPherson Avenue
Legal Description:	Parcel 259-1 for Section M-2, in the City of Toronto.
PIN.	21219-0009 (LT)
Ownership:	City of Toronto
Roll No.:	1904-05-4-130-02100
Encumbrances:	None

Property Description

Dimensions:	Rectangular shaped property with:61m frontage on Madison Avenue39m frontage on MacPherson Avenue
Area:	2,391m ²
Designation:	Toronto Official Plan:
-	Apartment Neighbourhood
	• permits apartment buildings and all other uses permitted within the <i>Neighbourhoods</i> designation.
	Area Specific Policy No. 264
	 development to be of low to moderate scale with height and massing that does not detract from the prominence of the Escarpment, Casa Loma and Spadina House complex rezoned by site specific zoning By-law No. 1148-2008 by City Council October 29 and 30, 2008

SITE DETAILS B

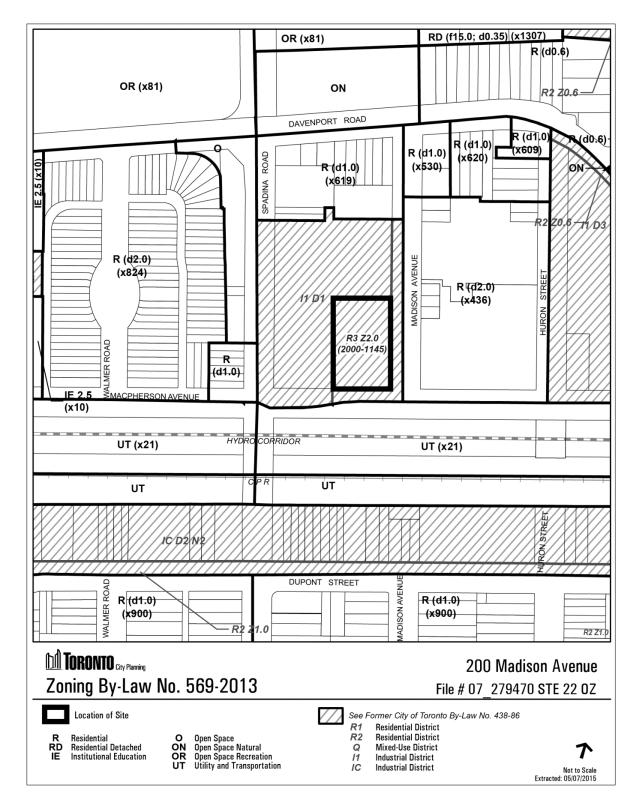
Area Map:




SITE DETAILS C

	J		
	CPR	z	N HUHON STREET
SPADINA ROAD		CTDEET	STREET January Street
DA TORONTO City Planning Division Official Plan			200 Madison Avenue File # 07_279470 & 07_279481
Site Mixed Usr Neighbourhoods Size Natural Au Apartment Neighbourhoods	reas C	Ither Open Space Areas Including Golf Courses, lemeteries, Public Utilities) nstitutional Areas	Employment Areas Utility Corridors Vitic to Scale 08/26/08

SITE DETAILS D



SITE DETAILS E



200 Madison View North East showing condominium on Madison Avenue

SITE DETAILS E



200 Madison View North West showing City Archives building

APPENDIX B SITE DETAILS F

