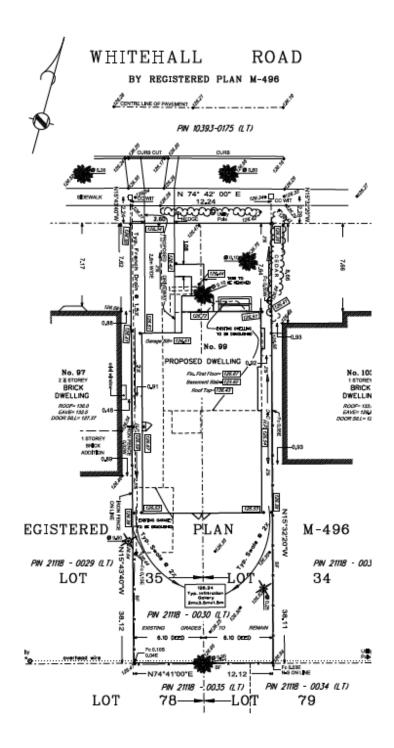
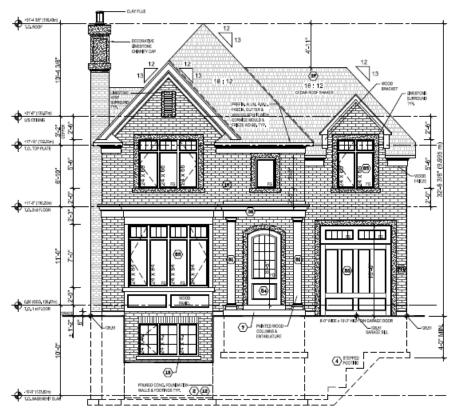
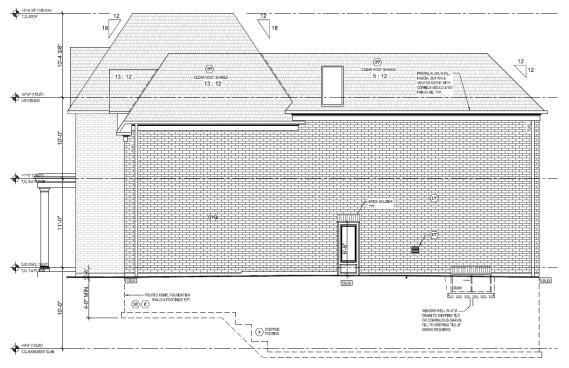
All drawings prepared by CIRCA Design



Site Plan

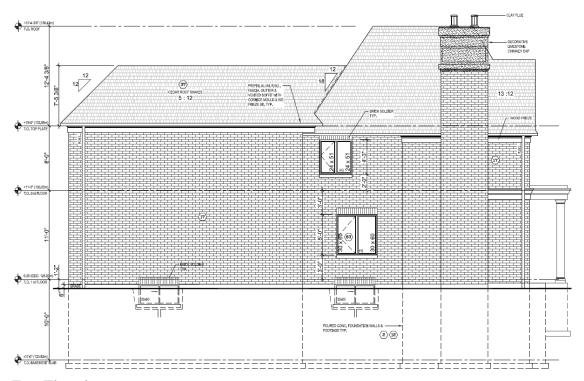


North (Primary) Elevation

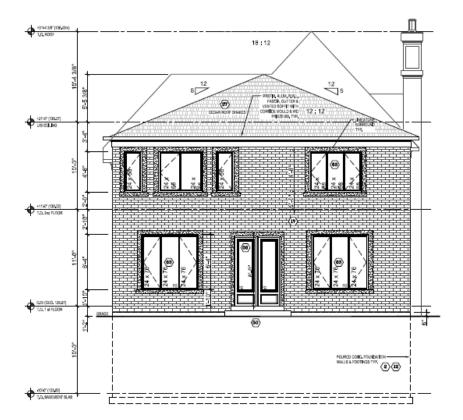


West Elevation

Demolition of a Heritage Property - 99 Whitehall Road

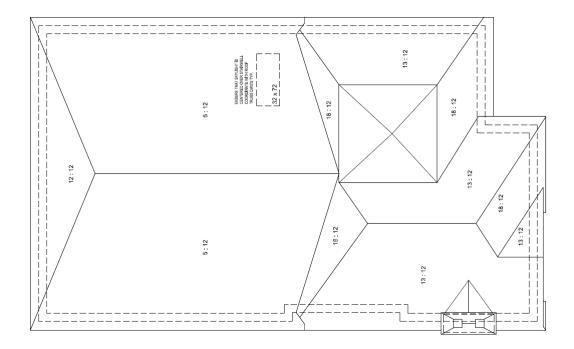


East Elevation

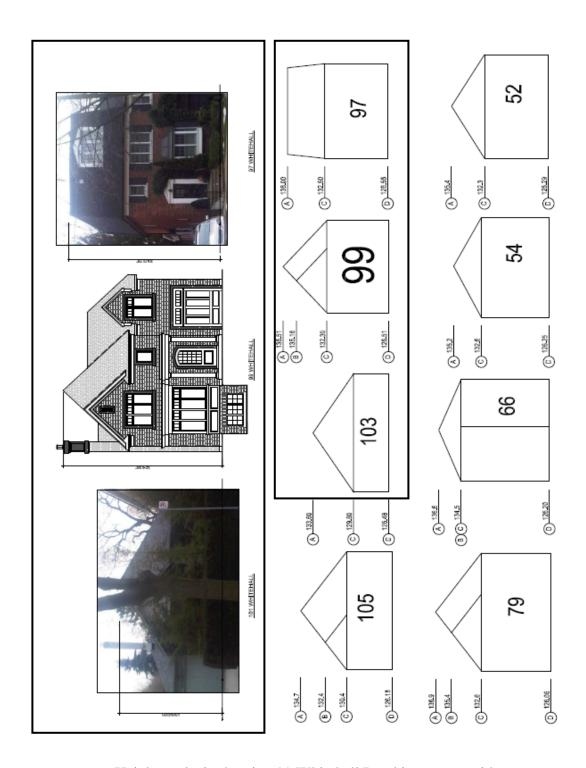


South (Rear) Elevation

Demolition of a Heritage Property - 99 Whitehall Road



Roof Plan



Height analysis showing 99 Whitehall Road in context with adjacent houses (outlined) and other houses along the street