

City Planning Division

Service Level Review



Overview

- Program Map
- Service Levels and Service Performance
- Development Review Metrics
- Performance Measures
- Service Challenges and Opportunities
- Strategies to Address Issues/Opportunities





City Planning Division 2015 Program Map

City Planning

To guide and manage the City's physical change and growth, and the effects on the social, economic and natural environment while seeking to enhance the quality of life for Toronto's diverse residential and business communities.

Development Review, Decision & Implementation

Purpose:

Review development applications to ensure desirable development through public consultation and timely review process, while ensuring the implementation of Council policies and applying relevant provincial regulations and plans.

City Building & Policy Development

Purpose:

Improves the built environment, the integration of land use and transportation, the natural environment, the optimization of the City's waterfront assets, the partnership with planning agencies and other orders of Government, the quality and accessibility of human services and Toronto's economic health, and achieving revitalization while ensuring the creation of sustainable neighbourhoods.

Service Customer

Development Review, Decision & Implementation

- · Property Owner(s)
- Community
- · Interest Groups
- · Applicants
- · Business Community
- · Residents
- Visitors
- Corporation

City Building & Policy Development

- · Property Owner(s)
- Community
- Interest Groups
- Applicants
- Business Community
- Residents
- Visitors
- Corporation





Key Service Levels – 2013 - 2015

Service Level Description Committee of Adjustment & Community Planning		2013	2014	2015
Official Plan Amendments / Rezoning Applications	Target		80% of complex applications completed within 9 -18 months	
	Actual	68% of complex applications completed within 9-18 months	69% of complex applications completed within 9-18 months	-
Site Plan Approval Applications	Target		65% of routine applications completed within 4-8 months	
	Actual	54% of routine applications completed within 4-8 months	45% of routine applications completed within 4-8 months	-
Part Lot Control Applications	Target		100% of routine applications cormonths	npleted within 4-8
	Actual	62% of routine applications completed within 4-8 months	70% of routine applications completed within 4-8 months	-
Minor Variance	Target		75% on applications have Committee hearing within 90 days of application receipt	
	Actual	Processed 2567 Applications	Processed 3387 applications	-
Consent	Target		75% on applications have Committee hearing within 60 days of application receipt	
	Actual	Processed 342 applications	Processed 319 applications	





Official Plan Implementation Indicators

- ✓ Action 40 of City Planning's 2013 2018 Strategic Plan specifies that the Division is to develop a series of key performance indicators that will assist in identifying progress in meeting both Official Plan and Divisional outcomes.
- ✓ The intention of these indicators is to provide a quantifiable and updatable system of tracking the
 performance of the Division, recognizing the complexity of the work program is not fully captured
 through our current service level metrics.
- ✓ A consultant has been retained to develop these indicators and the project is scheduled for completion in early 2016. One use of these indicators will be to complement the existing metrics in our 2016 Service Level Review.





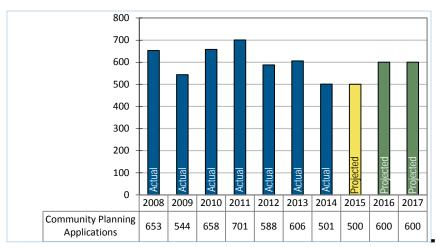
Key Service Levels – 2013 - 2015

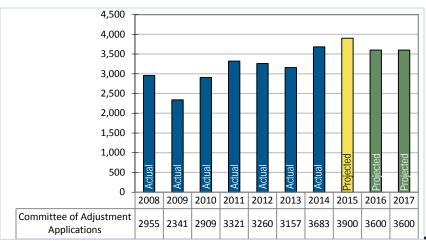
Service Level Description		2013	2014	2015
City Building & Policy Development				
City Building Studies: Area Studies, Avenue				
Studies, Secondary Plans, Transportation	Approved	13	18	18
Master Plans, Transportation Planning,				
Transportation Surveys	Actual	21	30	n.a.
Heritage Conservation Districts Studies/Plans				
	Approved	0	3	5
	Actual	-	3	n.a.
City-Wide Urban Design Guidelines				
	Approved	1	1	1
	Actual	1	_	n.a.





Development Review Metrics





Trend:

- Community Planning Applications have declined slightly in volume (partially due to Site Plan Control Bylaw mid-2012), but files have become significantly more complex (i.e. multiple towers).
- The application volume metric is dependent on submissions by private developers. As such, this volume is not a performance metric for the Division, but does reflect Community Planning work loads.

Trend:

- Committee of Adjustment volumes increased significantly in 2014 and this trend is projected to continue in 2015.
- Application volume is currently being driven by a strong residential resale market as homeowners "expand in place", and by developer initiated applications.





- Reviewing a range of development applications that contribute to the health, growth and tax base across Toronto
 - 214 reports Committees and Council (Jan Aug)
 - > 2,796 Committee of Adjustment applications (Jan Aug)
 - > 324 Planning applications (Jan-Aug)
- ✓ Advancing work on Development Permit System (DPS)
 - ➤ Building upon the recommendation in the 2013 Service Efficiency Review of the City Planning Division, City Planning is working to advance the DPS.
 - > The process is initiated through a robust community consultation process to establish a planned vision for the selected area.
 - > This vision is translated into a DPS that codifies these policy objectives and provides clear and defined parameters for redevelopment.
 - > The result will be a more comprehensive planning process in which outcomes are predictable and aligned with the expectations of the community, while at the same time enabling faster and more efficient approvals.
- Currently, the DPS team is preparing for the second pre-hearing on November 3, 2015. In the interim, five pilot areas across Toronto are being prepared for the forthcoming implementation of DPS.





- ✓ Advancing the Official Plan and Municipal Comprehensive Reviews including revised policies on Transportation, Neighbourhoods and Apartment Neighbourhoods, Environment, Housing, and Urban Design.
- ✓ Defending By-law 569-2103 (new zoning by-law), the DPS policy amendment and the revised policies on Employment (OPA 231), and responding to various Planning and Growth Management and Executive Committee directions.
- ✓ Leading various growth studies including, Port Lands Planning Framework, Concord Park Place, Regeneration Studies, and Consumer's Road.
- ✓ Pursuing significant transportation initiatives, including the Smart Track, Relief Line Project Assessment, and Scarborough Project Assessment.
- ✓ Urban Design studies including guidelines for stacked townhouses and a review of the mid-rise performance standards, as well as regular civic improvement initiatives.





- ✓ Responding to Council-initiatives, such as:
 - ➤ Gardiner Environmental Assessment City Planning's Waterfront Secretariat worked with Waterfront Toronto to study alignment options and report back to Council.
 - > Rooming House Review City Planning is supporting MLS in undertaking the Rooming House Review, as directed by Executive Committee.
- ✓ Mayor's Open Door Task Force City Planning is working with the Affordable Housing Office and other supporting Divisions to move forward the Mayor's initiative on affordable housing.
- ✓ Initiating the Toronto Planning Review Panel a representative body of residents empowered to study, deliberate, and develop input into major planning initiatives.
- Public engagement through Growing Conversations, Planners in Public Spaces, Chief Planner Roundtables, TOcore consultations, consultations associated with major transportation initiatives, and community meetings.
- ✓ Launched pilot of new Development Review Signs.





- ✓ TOcore Planning Toronto's Downtown is one of the largest studies currently underway in the City Planning Division. This multi-divisional study will create a comprehensive plan for Toronto's Downtown that balances growth with the necessary infrastructure to maintain a high quality of life.
- ✓ In 2015, Phase 1 was completed and an interim report is scheduled for TEYCC in the fall. Phase 2 is in the process of initiating and will extend through 2016.

PHASE 1: TAKING STOCK

BUILDING BLOCKS

EXISTING CONDITIONS REVIEW
SWOT ANALYSIS
DEVELOPMENT POTENTIAL REVIEW
EMERGING PRIORITIES:
PLANNING | INFRASTRUCTURE

PHASE 2: PLANNING & ANALYSIS

DRAFT PLANS AND DIRECTION

PROSPECTS FOR GROWTH
DRAFT INFRASTRUCTURE PLANS:

PARKS AND PUBLIC REALM WATER | SURFACE TRANSIT CYCLING | CS&F

PLANNING FRAMEWORK DIRECTIONS

PHASE 3: IMPLEMENTATION

FINAL PLANNING FRAMEWORK & INFRASTRUCTURE STRATEGIES

PARKS AND PUBLIC REALM
WATER | SURFACE TRANSIT
CYCLING | CS&F

PLANNING FRAMEWORK (STATUTORY & NON-STATUTORY)



2014 - 2015

2015 - 2016

2016 - 2017

QUICK STARTS

COMMUNITY CONSULTATION





- Continuing annual reporting initiatives, including the Toronto Employment Survey, City Planning Annual Report, and How Does the City Grow.
- Continuing to implement the Strategic Plan's Actions through staff leads/director champions.
- ✓ Program and Organization Review implementation
 - reviewing exempt positions in Heritage Preservation Services to better deliver unit's responsibilities related to development review and HCD studies/plans
- ✓ eService Delivery Program:
 - Harmonized process mapped for all four districts
 - IBMS programming has been completed
 - Committee of Adjustments Decisions for all four District Offices
 - Further improvements scheduled throughout 2015 culminating in full electronic submission / circulation / feedback
 - Pilot with ECS on electronic circulation of Community Planning Applications





Service Challenges & Opportunities

Challenges

- Responding to succession planning pressures over the next 2 to 5 years resulting from an aging workforce.
- Revising the Committee of Adjustment staff levels to respond appropriately to a higher volume of applications.
- Meeting the increasing demands of City Council and Standing Committees with existing resources, while continuing to deliver on our service levels.
- Fast tracking of emerging priority transit initiatives (i.e. RER SmartTrack, Davenport Rail Overpass); adequate resources are not yet available in the Transit Implementation Unit.
- ✓ Responding to the needs imposed by legislative changes
 - Bill 73 proposed Smart Growth for Our Communities Act
 - Greenbelt Conformity, and provincial co-ordinated review
 - Disposal of Surplus School Lands, resulting in analysis of Community Hubs
- ✓ The impact of OMB hearings on staff time and resources giving competing work program demands.





Service Challenges & Opportunities

Opportunities

- ✓ Advancing the Development Permit System (DPS) to enable City Planning to achieve area-based plans and rules that reflect local character and distinctiveness.
- ✓ Delivering work process solutions particularly through electronic service delivery.
- ✓ Focusing on continuous improvements as set out in the Strategic Plan.





Strategies to Address Challenges & Opportunities: Priority Actions Taken or Underway

Implementing City Planning's 2013 - 2018 Strategic Plan				
Actions	Results / Progress			
Establish a Council Request Protocol	City Planning is reporting to PGM in Fall 2015 on work program priorities, this will inform protocol			
Establish an Inter-Divisional Major Project Steering CommitteeDevelopment	Targeted to be initiated by end of 2015			
Establish an Inter-Divisional Development Management Team	Implemented, monitoring results			
Act as the Development Management Team Leader	Implemented, monitoring results			
Develop OMB Support Team	Will be initiated in 2015			
Establish an Administrative Support Task Force	Launch summit was held, further actions will be implemented in 2015			
Establish Mentoring Program	Launch event held in May, one third of staff participating			

29 of the Strategic Plan's 44 Actions have been implemented or initiated



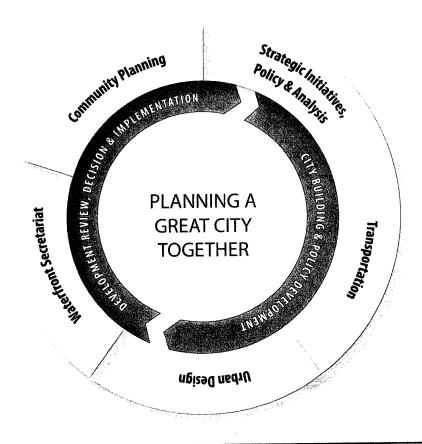




Thank You



Be: PG-6.1



PROGRAMS

Application Review
Business Performance & Standards
Civic Design
Committee of Adjustment
Design Review
Community Policy

Environmental Planning Graphics & Visualization Heritage Preservation Official Plan & Zoning By-law Outreach and Engagement Public Art Research & Information Strategic Initiatives Transit Initiatives Transit Planning Waterfront Renewal