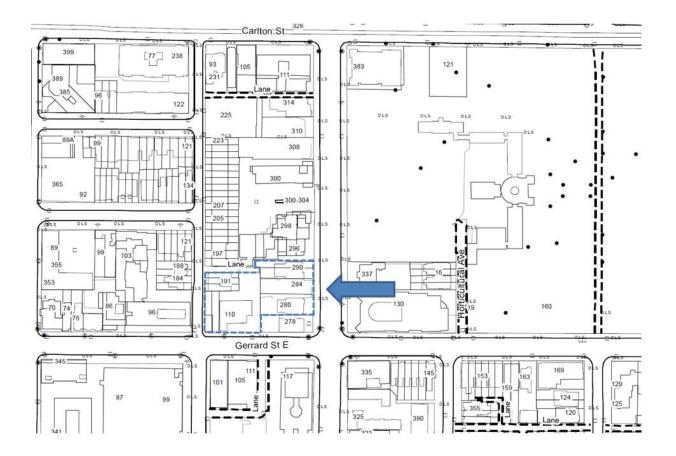
CC5.11 - Confidential Appendix A – Location Map, Photographs, and Proposal - made public on April 3, 2019



This location map is for information purposes only and is oriented with North at the top. The exact boundaries of the development are not shown. The arrow marks the east edge of the development site fronting on to Jarvis Street.

Confidential Attachment Re: Alterations, Amendment of By-Law, Intention to Designate and HEA– 280-290 Jarvis Street and 189-193 Mutual Street Page 1 of 11

Confidential Appendix A – Location Map, Photographs, and Proposal




2015 photograph of the heritage properties at 189-193 Mutual Street, the Mutual Street row houses which were designated in 2015 under Part IV of the Ontario Heritage Act under By-law 1294-2015. This photograph shows the condition of the properties prior to the fire.

Confidential Attachment Re: Alterations, Amendment of By-Law, Intention to Designate and HEA– 280-290 Jarvis Street and 189-193 Mutual Street Page 2 of 11



2019 photograph of the heritage properties at 189-193 Mutual Street, the Mutual Street row houses which were designated in 2015 under Part IV of the Ontario Heritage Act under By-law 1294-2015. This photograph shows the condition of the properties following the fire.



Photograph of the listed heritage property at 280 Jarvis Street with semi-detached houses showing the principal (east) elevation. (Heritage Preservation Services, March 2019)

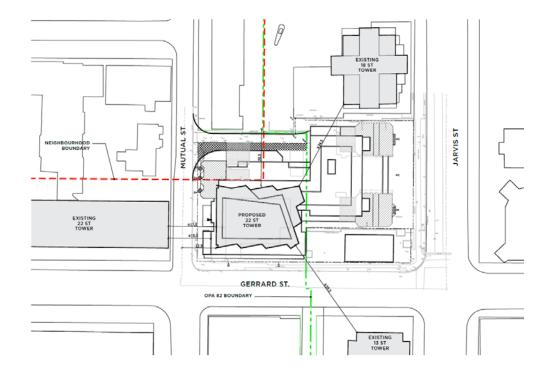
Confidential Attachment Re: Alterations, Amendment of By-Law, Intention to Designate and HEA– 280-290 Jarvis Street and 189-193 Mutual Street Page **4** of **11**

Confidential Appendix A – Location Map, Photographs, and Proposal

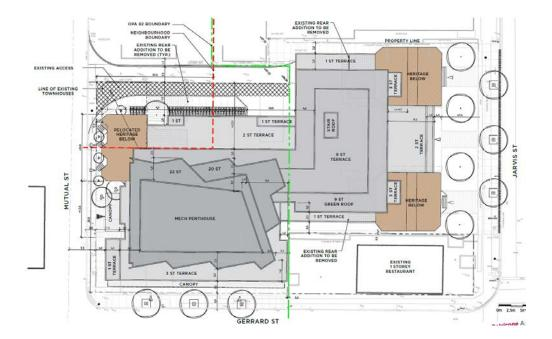


Photograph of the listed heritage property at 288-290 Jarvis Street with two semidetached houses showing the principal (east) elevation (Heritage Preservation Services, March 2019)

Confidential Attachment Re: Alterations, Amendment of By-Law, Intention to Designate and HEA– 280-290 Jarvis Street and 189-193 Mutual Street Page **5** of **11**

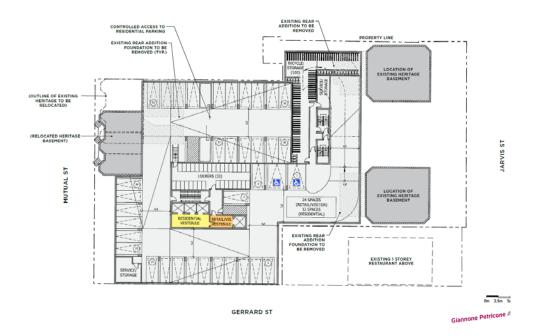


Context Plan

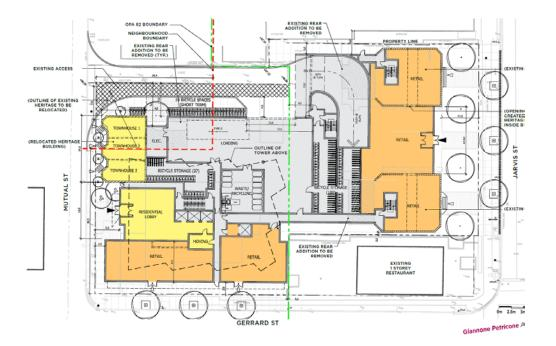


Site and Roof Plan

Confidential Attachment Re: Alterations, Amendment of By-Law, Intention to Designate and HEA– 280-290 Jarvis Street and 189-193 Mutual Street Page **6** of **11**



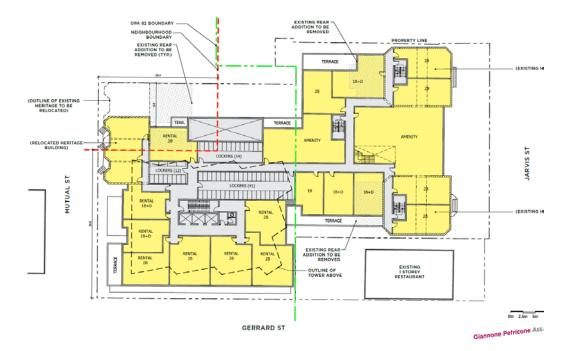
P1 Floor Plan



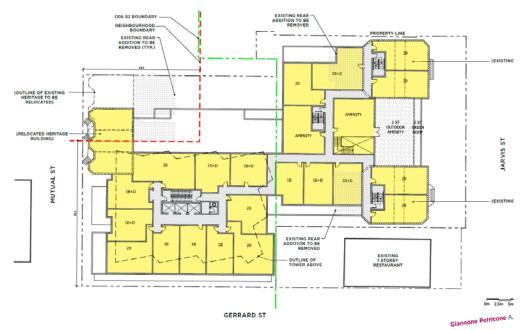
Ground Floor Plan

Confidential Attachment Re: Alterations, Amendment of By-Law, Intention to Designate and HEA– 280-290 Jarvis Street and 189-193 Mutual Street Page **7** of **11**

Confidential Appendix A – Location Map, Photographs, and Proposal

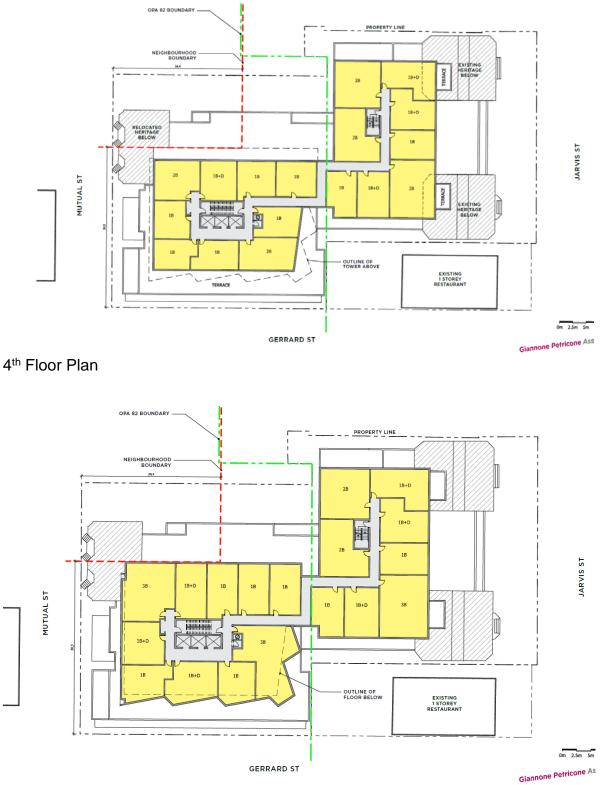


2nd Floor Plan



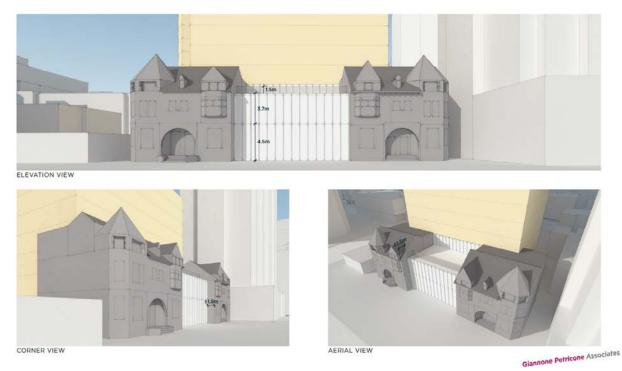
3rd Floor Plan

Confidential Attachment Re: Alterations, Amendment of By-Law, Intention to Designate and HEA– 280-290 Jarvis Street and 189-193 Mutual Street Page 8 of 11



5th-9th floor plan

Confidential Attachment Re: Alterations, Amendment of By-Law, Intention to Designate and HEA– 280-290 Jarvis Street and 189-193 Mutual Street Page **9** of **11**

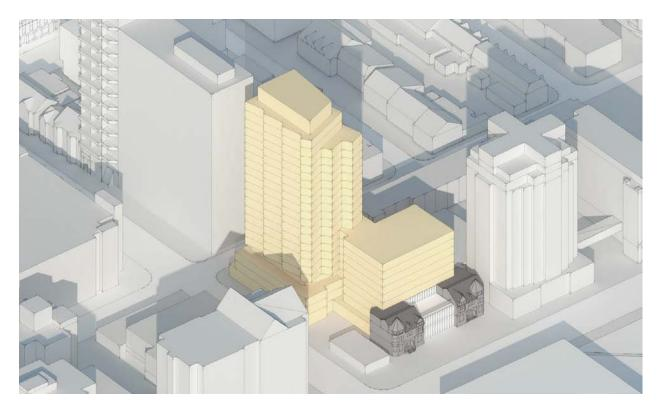


Gerrard Street East



Mutual Street

Confidential Attachment Re: Alterations, Amendment of By-Law, Intention to Designate and HEA– 280-290 Jarvis Street and 189-193 Mutual Street Page **10** of **11**



Axiomatic of proposed development looking northwest