Public Appendix 1 to Public Attachment 1

A0	PROJECT INFORMATION
A0.01	3D PERSPECTIVE VIEW
A1.00	SITE PLAN
A1.01	SURVEYOUR
A2.01	PARKING P4
A2.02	PARKING P3
A2.03	PARKING P2
A2.04	PARKING P1
A3.01	GROUND FLOOR PLAN
A3.02	SECOND FLOOR
A3.03	THIRD FLOOR
A3.04	4TH FLOOR PLAN
A3.05	5TH FLOOR PLAN
A3.06	TYPICAL NECK FLOOR 6TH-8TH
A3.07	TOWER FLOOR 9TH - 14TH
A3.08	TOWER FLOOR 15TH - 48TH
A3.09	49TH FLOOR PLAN
A3.10	50TH FLOOR PLAN
A3.11	ROOF PLAN
A4.01	NORTH ELEVATION
A4.02	EAST ELEVATION
A4.03	WEST ELEVATION
A4.04	SOUTH ELEVATION
A4.05	SECTION
A4.06	3D VIEWS
A4.07	3D VIEWS
A4.08	FACADE VIEW
A4.09	3D REVIEW

Project Statistics Summary

Client:

Project: 301-319 King Street West

PHASE 1

1. Municipal Address & Legal Description

301-319 King Street West
Part of Lot 14 & Lots 15,16 &17 Registered Plan 57 City of Toronto
Part of Lots 1,2,3,4,5 &6 - Registered Plan 537 City of Toronto

2. Site Area
2.1 Gross Site

Survey Information taken from Survey dated Sep.29,2015
Prepared by AKSAN PILLER CORPORATION LTD
sq.m.
Total

Level	GFA	To	otal Residentia	I GFA	Total C	ommercial GFA	In	door Amenity	0	utdoor Amenity	
	sq.m.	Floors	sq.m.	sq.ft.	Floors	sq.m.	sq.ft	sq.m.	sq.ft.	sq.m.	sq.f
Level 1: Ground	933.50	1	167.05	1,798	1	766.45	8,250	0.00	0	0.00	
Level 2	1,123.08	1	0.00	0	1	1,123.08	12,089	0.00	0	0.00	
Level 3	1,362.90	1	0.00	0	1	1,362.90	14,670	0.00	0	0.00	
Level 4	0.00	1	0.00	0	0	0.00	0	462.58	4,979	853.10	9,18
Level 5	0.00	1	0.00	0	1	0.00	0	482.59	5,195	0.00	
Level 6	519.13	1	519.13	5,588	1	0.00	0	0.00	0	0.00	
Level 7	542.93	1	542.93	5,844	0	0.00	0	0.00	0	0.00	
Level 8	606.63	1	606.63	6,530	0	0.00	0	0.00	0	0.00	
Level 9-46	640.75	40	25,630.00	275,879	0	0.00	0	0.00	0	0.00	
Level 49	487.25	1	487.25	5,245	0	0.00	0	0.00	0	0.00	
Level 50	487.25	1	487.25	5,245	0	0.00	0	0.00	0	0.00	
Total	31,692.67	50	28,440.24	306,128	5	3,252.43	35,009	945.17	10,174	853.10	9,18

Total Proposed GFA	31,692.67	341,137	
4. Proposed Density			
Proposed Floor Space Index (Total	Proposed GFA	Gross Site Area)	2

5. No. of Resider	ntial Units + Suit	te Mix								
	Floors	S	1B	1B+D	2B	2B+D	3B (10%)			Total
Level 6	1	2	5	1	2	0	0			10
Level 7	1	2	5	1	2	0	0			10
Level 8	1	2	5	1	2	0	0			10
Level 9-14	6	12	18	6	18	6	0			60
Level 15-48	34	34	102	34	68	34	34			306
Level 49-50	2	0	0	0	0	0	7			7
Total	45	52	135	43	92	40	41			403

6. Vehicular Parking	6. V	ehicu	lar P	arking
----------------------	------	-------	-------	--------

Total Amenity (Indoor + Outdoor)

6.1 Required Par	king								
		# of Units	Min. Per	Min. Per	Min. Per 1B	Min. Per	Min. Per 2B	Min. Per 3B	Minimum
Type		# 01 011113	Unit	Bach. Unit	Unit	1B+D Unit	Unit	Unit	Required
Tenant		403		0.3	0.5	0.5	0.8	1.0	219
Visitor		403	0.1						41
Commercial	1/100m2								32
Total Required			40	16	68	22	74	41	292

8.2 Provided Parking							
	Tenant	Tenant	Commercial	Commercial	Visitor	Visitor	
	(Standard	(Accessible	(Standard	(Accessible	(Standard	(Accessible	
	Parking	Parking	Parking	Parking	Parking	Parking	
Level	Space)	Space)	Space)	Space)	Space)	Space)	Total
Level P1	0	0	7	0	0	0	7
Level P2	0	0	0	0	28	2	30
Level P3	28	2	0	0	0	0	30
Level P4	28	2	0	0	0	0	30
Total Provided:	56	4	7	0	28	2	97

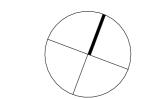
7.1 Required Bicycle Parking					
	# of Units		1in Req. er Unit	Minimum Required	
Tenant	403		0.9	363	
Vistitor	403		0.1	41	
Comm. Long Term	Area/100m2		0.2+3	10	
Comm. Short Term	Area/100m2		0.2	7	
Total				421	
7.2 Provided Bicycle Parking					
Level	P1	L1	L2	Total Provided	
Tenant	344	20	0	364	
Visitor	0	43	0	43	
Comm. Long Term	0	10	0	10	
Comm. Short Term	0	7	0	7	
Total	344	80	0	424	

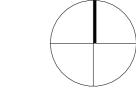
No. of Units Req. per Unit (sq.m.)

403

General Notes

- 1. ALL DIMENSIONS IN MILLIMETRES.
- VERIFY ALL DIMENSIONS.
 DO NOT SCALE DRAWINGS.
- 4. CHECK DRAWINGS AGAINST SPECIFICATIONS.5. USE THE LATEST REVISED DRAWINGS ONLY.
- REPORT ANY DISCREPANCIES, DISCOVERED ERRORS, OR OMISSIONS, TO THE ARCHITECT BEFORE PROCEEDING.
- DRAWINGS AND SPECIFICATIONS ARE THE PROPERTY OF THE ARCHITECT, AND MUST BE RETURNED UPON COMPLETION OF WORK.





True North Pr

Key Plan

(6	Issued for Settlement	Oct 28/201
,	5	Issued for Review	July 25/201
4	4	Issued for Review	July 17/201
,	3	Issued for Review	May 14/201
2	2	Issued for Review	Feb 13/201
	1	Review	Jan 25/201



Own

301-319 KING STREET WEST

PROJECT INFORMATION

Project number	18901
Date	Feb. 05/2018
Drawn by	KK
Checked by	DS

A0

Scale

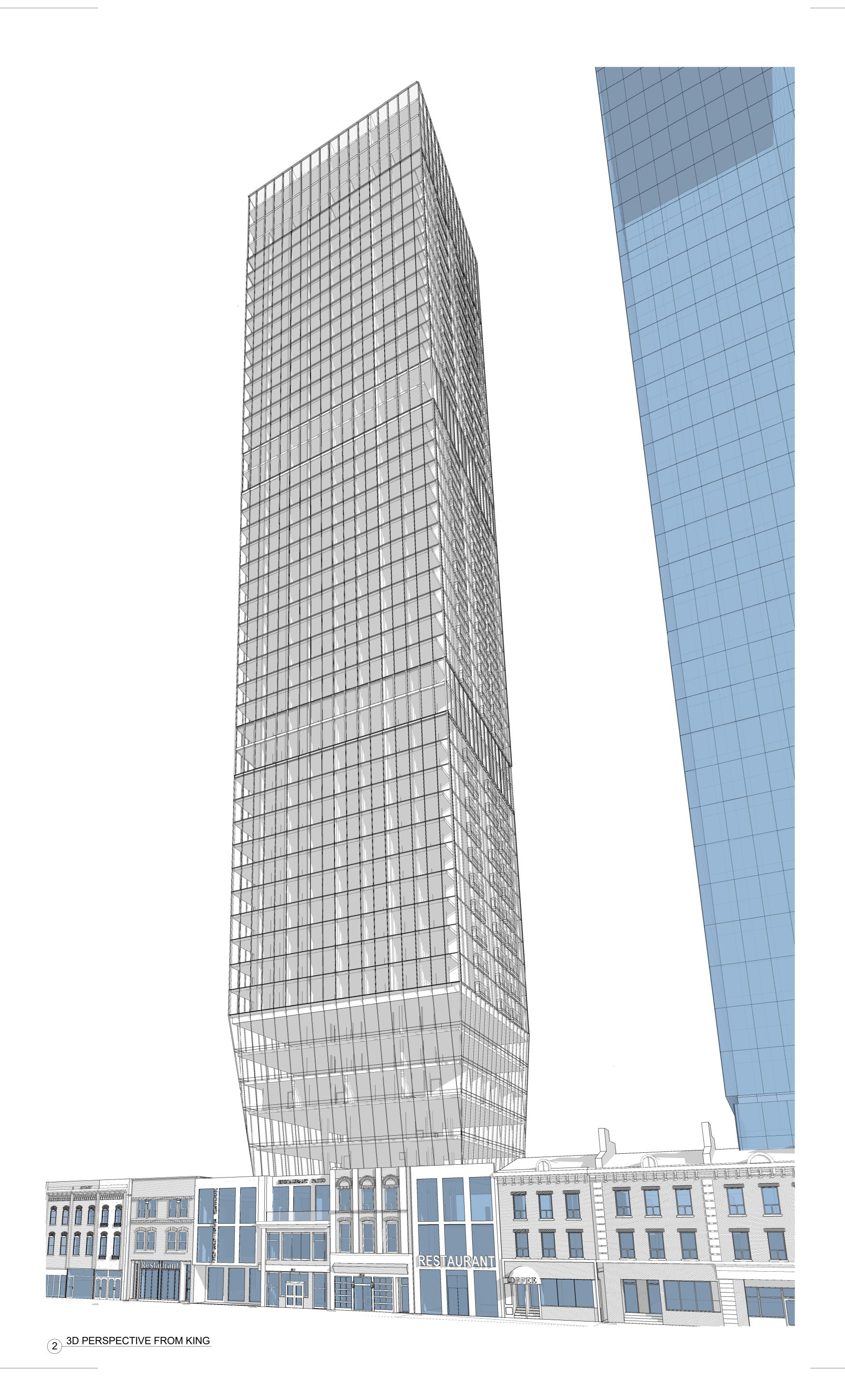
Total Provided. (sq.m.) 945.17 853.10


1,798.27

Total Required (sq.m.) 806.00

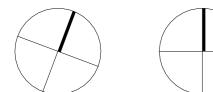
806.00

1,612.00





- 1. ALL DIMENSIONS IN MILLIMETRES.
- VERIFY ALL DIMENSIONS.
- 3. DO NOT SCALE DRAWINGS.
- 4. CHECK DRAWINGS AGAINST SPECIFICATIONS.5. USE THE LATEST REVISED DRAWINGS ONLY.
- REPORT ANY DISCREPANCIES, DISCOVERED ERRORS, OR OMISSIONS, TO THE ARCHITECT BEFORE PROCEEDING.
- 7. DRAWINGS AND SPECIFICATIONS ARE THE PROPERTY OF THE ARCHITECT, AND MUST BE RETURNED UPON COMPLETION OF WORK.



Key Plan

6 Issued for Settlement
4 Issued for Review July 17/2019
3 Issued for Review May 14/2019
2 Issued for Review Feb 13/2018
1 Review Jan 25/2018



Owne

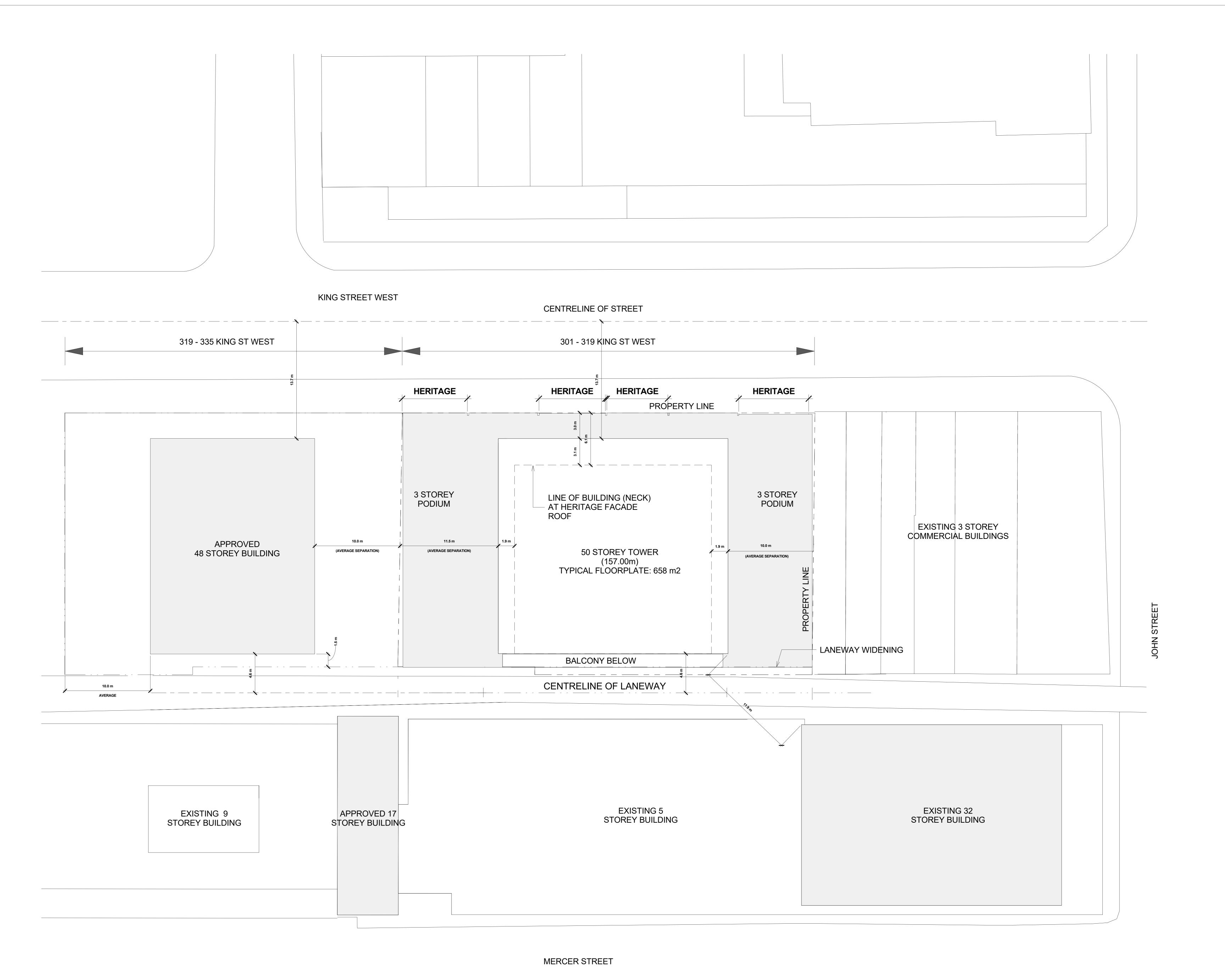
301-319 KING STREET WEST

3D PERSPECTIVE VIEW

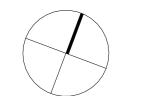
Project number	18901
Date	Feb. 05/2018
Drawn by	Author
Checked by	Checker

A0.01

Scale



- 1. ALL DIMENSIONS IN MILLIMETRES.
- 2. VERIFY ALL DIMENSIONS.
- 3. DO NOT SCALE DRAWINGS.
- 4. CHECK DRAWINGS AGAINST SPECIFICATIONS. 5. USE THE LATEST REVISED DRAWINGS ONLY.
- 6. REPORT ANY DISCREPANCIES, DISCOVERED ERRORS, OR OMISSIONS, TO THE ARCHITECT BEFORE PROCEEDING.
- DRAWINGS AND SPECIFICATIONS ARE THE PROPERTY OF THE ARCHITECT, AND MUST BE RETURNED UPON COMPLETION OF WORK.





Key Plan

Issued for Oct 28/2019 Settlement 4 Issued for Review July 17/2019 Issued for Review May 14/2019 Issued for Review Feb 13/2018 Jan 25/2018 Date



Owner

301-319 KING STREET WEST

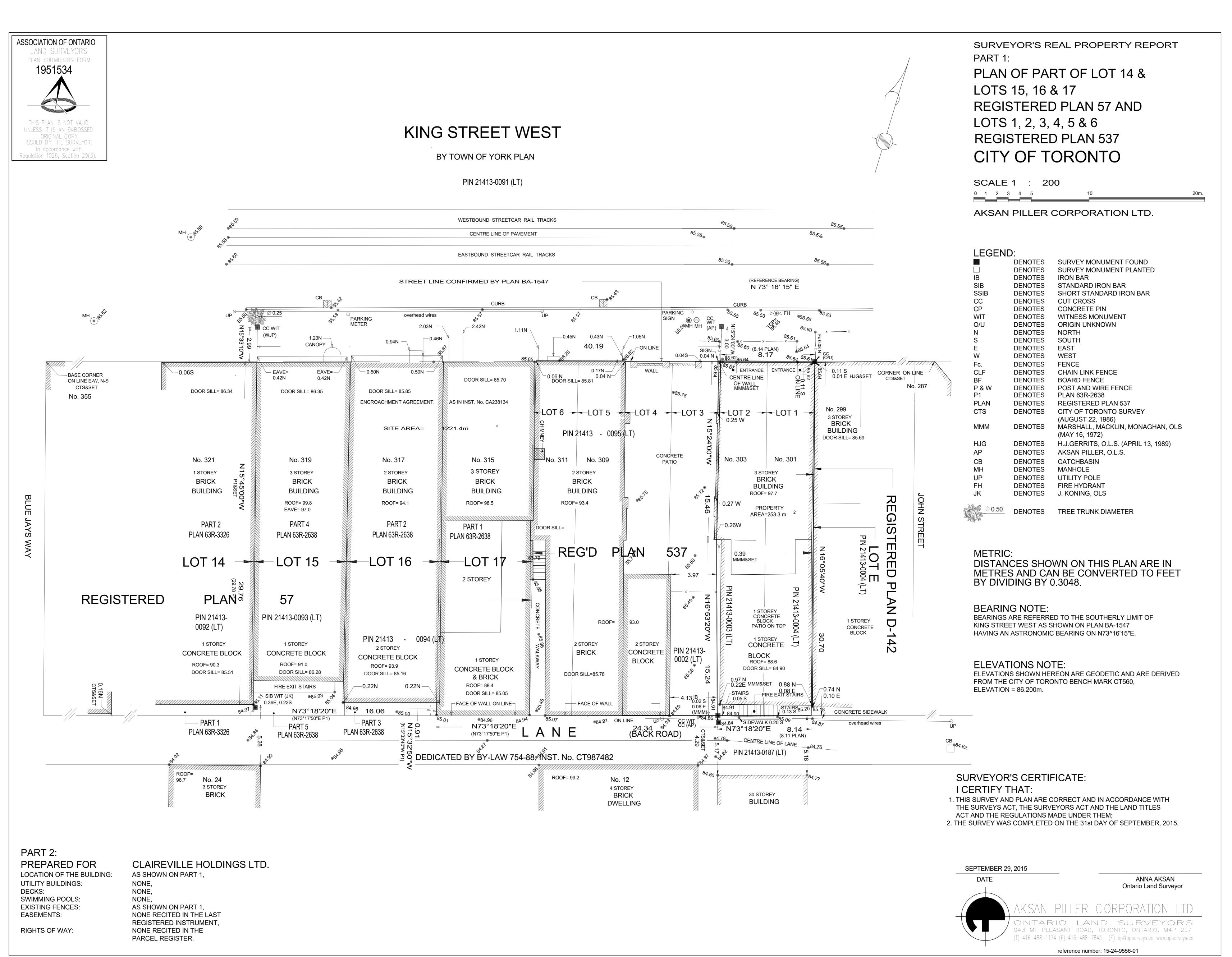
SITE PLAN

Project number	18901
Date	Feb. 05/2018
Drawn by	KK
Checked by	DS

A1.00

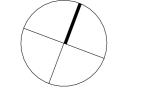
Scale 1:200

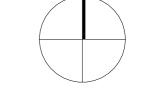
1 site plan 1 : 200



- 1. ALL DIMENSIONS IN MILLIMETRES
- VERIFY ALL DIMENSIONS.
 DO NOT SCALE DRAWINGS.
- 3. DO NOT SCALE DRAWINGS.4. CHECK DRAWINGS AGAINST SPECIFICATIONS
- 5. USE THE LATEST REVISED DRAWINGS ONLY.6. REPORT ANY DISCREPANCIES, DISCOVERED
- 6. REPORT ANY DISCREPANCIES, DISCOVERED ERRORS, OR OMISSIONS, TO THE ARCHITECT BEFORE PROCEEDING.







Key Plan

า

Issued for Oct 28/2019
Settlement
Issued for Review Feb 13/2018
Review Jan 25/2018
O. Issue Date



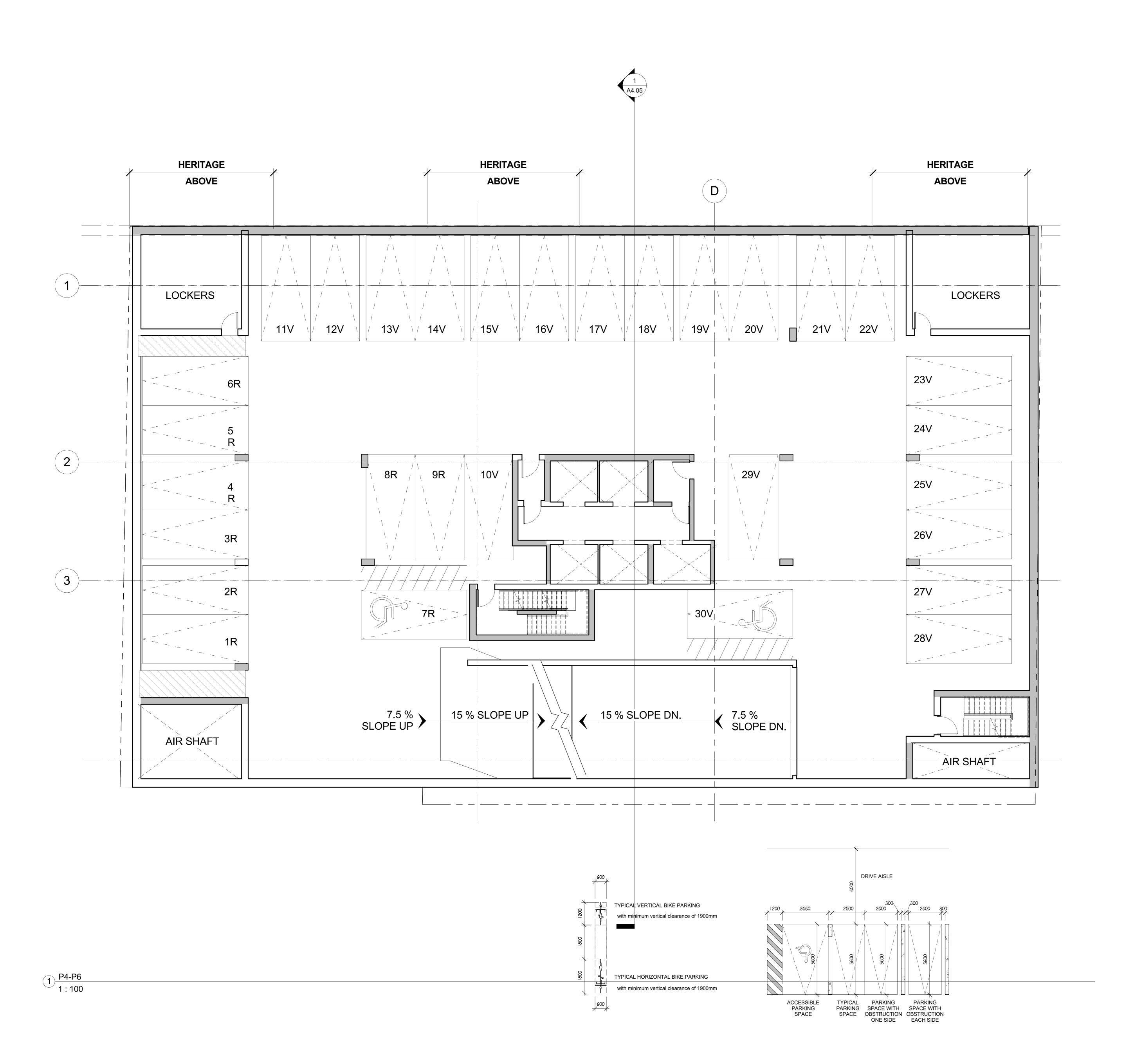
Owner

301-319 KING STREET WEST

SURVEYOUR

Project number	18901
Date	Feb. 05/2018
Drawn by	KK
Checked by	DS

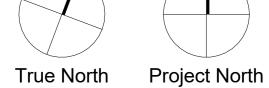
A1.01



- 1. ALL DIMENSIONS IN MILLIMETRES.
- VERIFY ALL DIMENSIONS.
- 3. DO NOT SCALE DRAWINGS. 4. CHECK DRAWINGS AGAINST SPECIFICATIONS.
- 5. USE THE LATEST REVISED DRAWINGS ONLY.
- REPORT ANY DISCREPANCIES, DISCOVERED ERRORS, OR OMISSIONS, TO THE ARCHITECT BEFORE PROCEEDING.
- DRAWINGS AND SPECIFICATIONS ARE THE PROPERTY OF THE ARCHITECT, AND MUST BE RETURNED UPON COMPLETION OF WORK.







Key Plan

Issued for Oct 28/2019 Settlement 5 Issued for Review July 25/2019 Issued for Review May 14/2019 Issued for Review Feb 13/2018 Jan 25/2018 Date



Owner

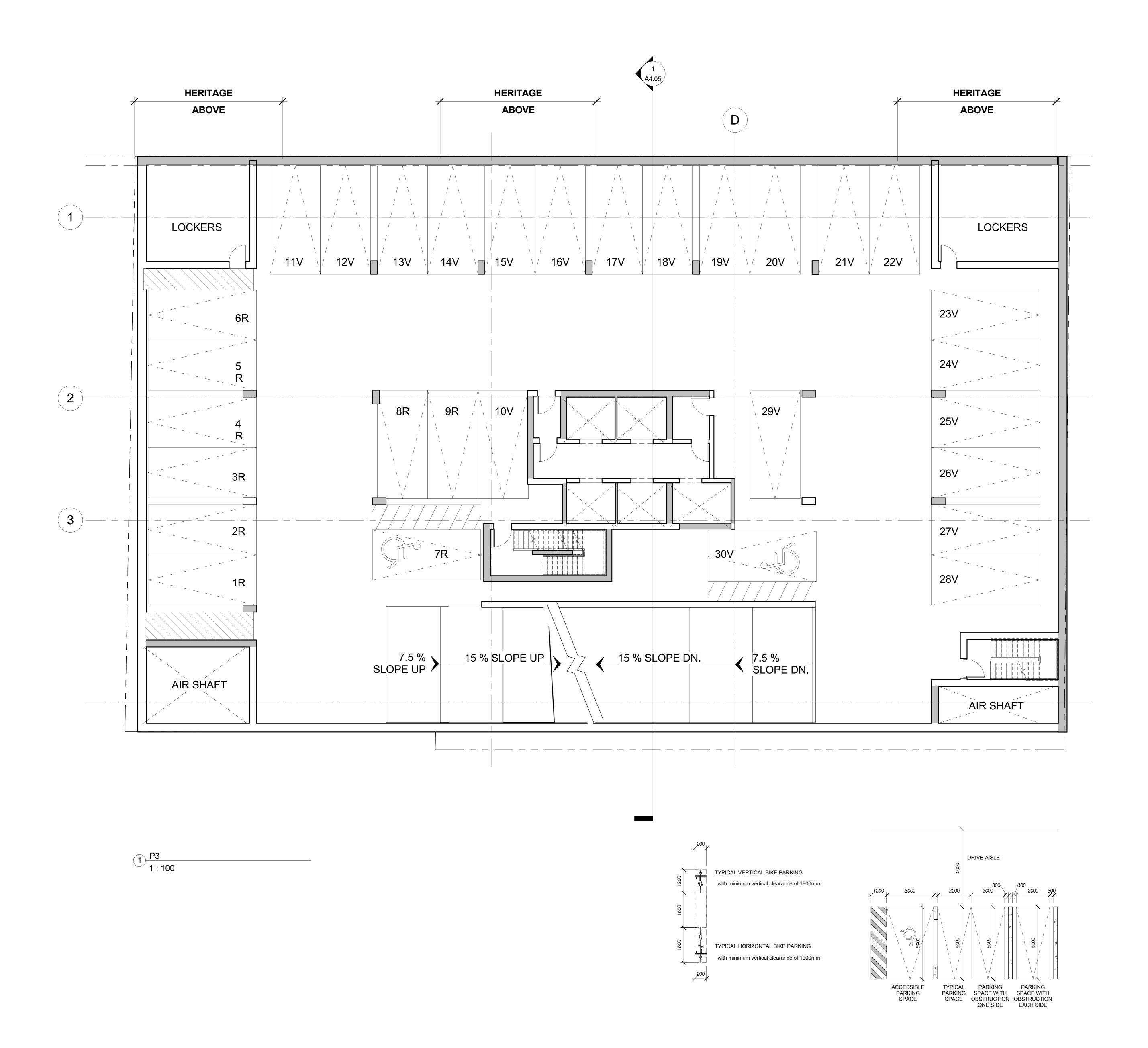
301-319 KING STREET WEST

PARKING P4

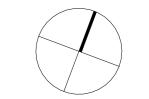
Project number	18901
Date	Feb. 05/2018
Drawn by	KK
Checked by	Checker

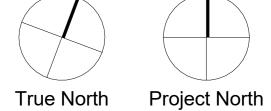
A2.01

As indicated



- 1. ALL DIMENSIONS IN MILLIMETRES.
- VERIFY ALL DIMENSIONS.
- 3. DO NOT SCALE DRAWINGS. 4. CHECK DRAWINGS AGAINST SPECIFICATIONS.
- 5. USE THE LATEST REVISED DRAWINGS ONLY.
- REPORT ANY DISCREPANCIES, DISCOVERED ERRORS, OR OMISSIONS, TO THE ARCHITECT BEFORE PROCEEDING.
- DRAWINGS AND SPECIFICATIONS ARE THE PROPERTY OF THE ARCHITECT, AND MUST BE RETURNED UPON COMPLETION OF WORK.





Key Plan

6	3	Issued for Settlement	Oct	28/20
5	5 Issu	ed for Revie	w July	25/20
3	B Issu	ed for Revie	w May	14/20
2	2 Issu	ed for Revie	w Feb	13/20
1		Review	Jan	25/20



Owner

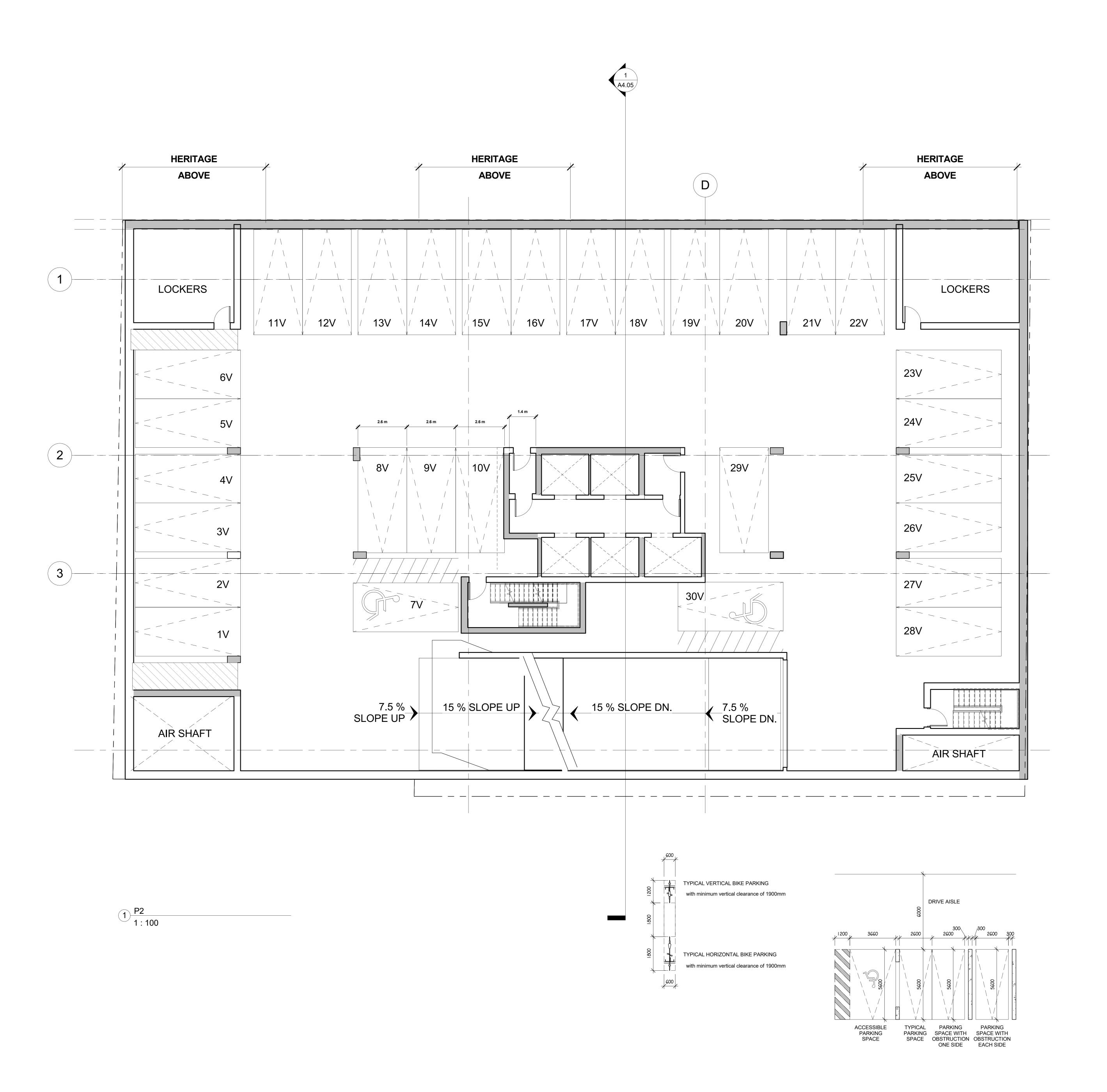
301-319 KING STREET WEST

PARKING P3

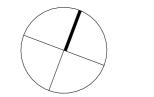
Project nui	mber 18901
Date	Feb. 05/2018
Drawn by	KK
Checked I	by DS

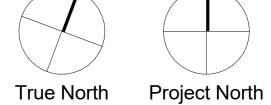
A2.02

As indicated



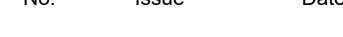
- 1. ALL DIMENSIONS IN MILLIMETRES.
- VERIFY ALL DIMENSIONS. 3. DO NOT SCALE DRAWINGS.
- 4. CHECK DRAWINGS AGAINST SPECIFICATIONS.
- 5. USE THE LATEST REVISED DRAWINGS ONLY.
- REPORT ANY DISCREPANCIES, DISCOVERED ERRORS, OR OMISSIONS, TO THE ARCHITECT BEFORE PROCEEDING.
- DRAWINGS AND SPECIFICATIONS ARE THE PROPERTY OF THE ARCHITECT, AND MUST BE RETURNED UPON COMPLETION OF WORK.





Key Plan

6	Issued for	Oct 28/2019
	Settlement	
5	Issued for Review	July 25/2019
3	Issued for Review	May 14/2019
2	Issued for Review	Feb 13/2018
1	Review	Jan 25/2018





Owner

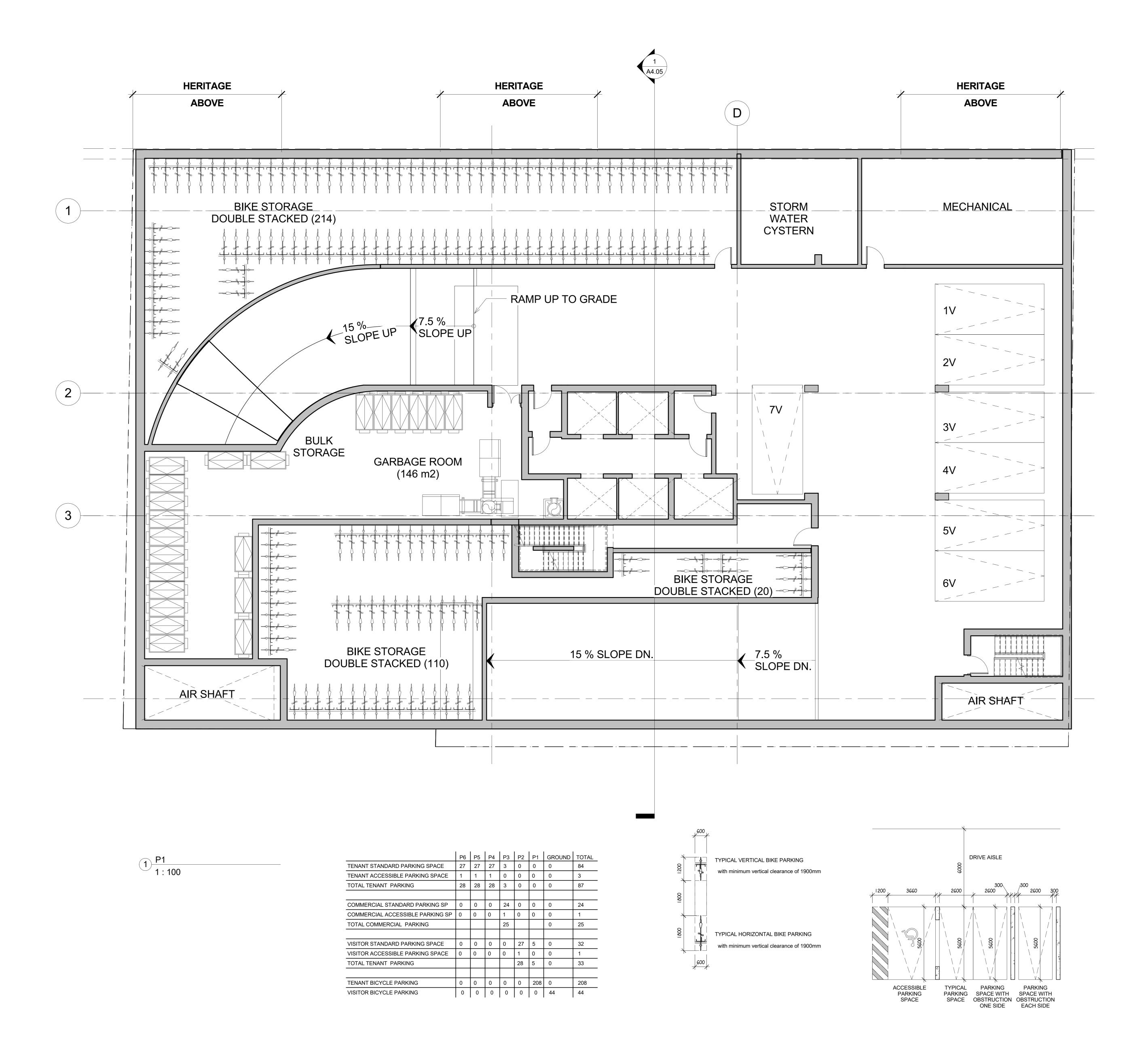
301-319 KING STREET WEST

PARKING P2

Project num	ber 18901
Date	Feb. 05/2018
Drawn by	KK
Checked by	, DS

A2.03

As indicated

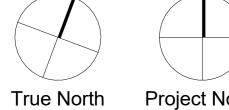


- 1. ALL DIMENSIONS IN MILLIMETRES.
- 2. VERIFY ALL DIMENSIONS.
- 3. DO NOT SCALE DRAWINGS.
- 5. USE THE LATEST REVISED DRAWINGS ONLY.

4. CHECK DRAWINGS AGAINST SPECIFICATIONS.

- REPORT ANY DISCREPANCIES, DISCOVERED ERRORS, OR OMISSIONS, TO THE ARCHITECT BEFORE PROCEEDING.
- DRAWINGS AND SPECIFICATIONS ARE THE PROPERTY OF THE ARCHITECT, AND MUST BE RETURNED UPON COMPLETION OF WORK.







Key Plan

Oct 28/2019 Settlement 5 Issued for Review July 25/2019 Issued for Review May 14/2019 Issued for Review Feb 13/2018 Jan 25/2018 Date



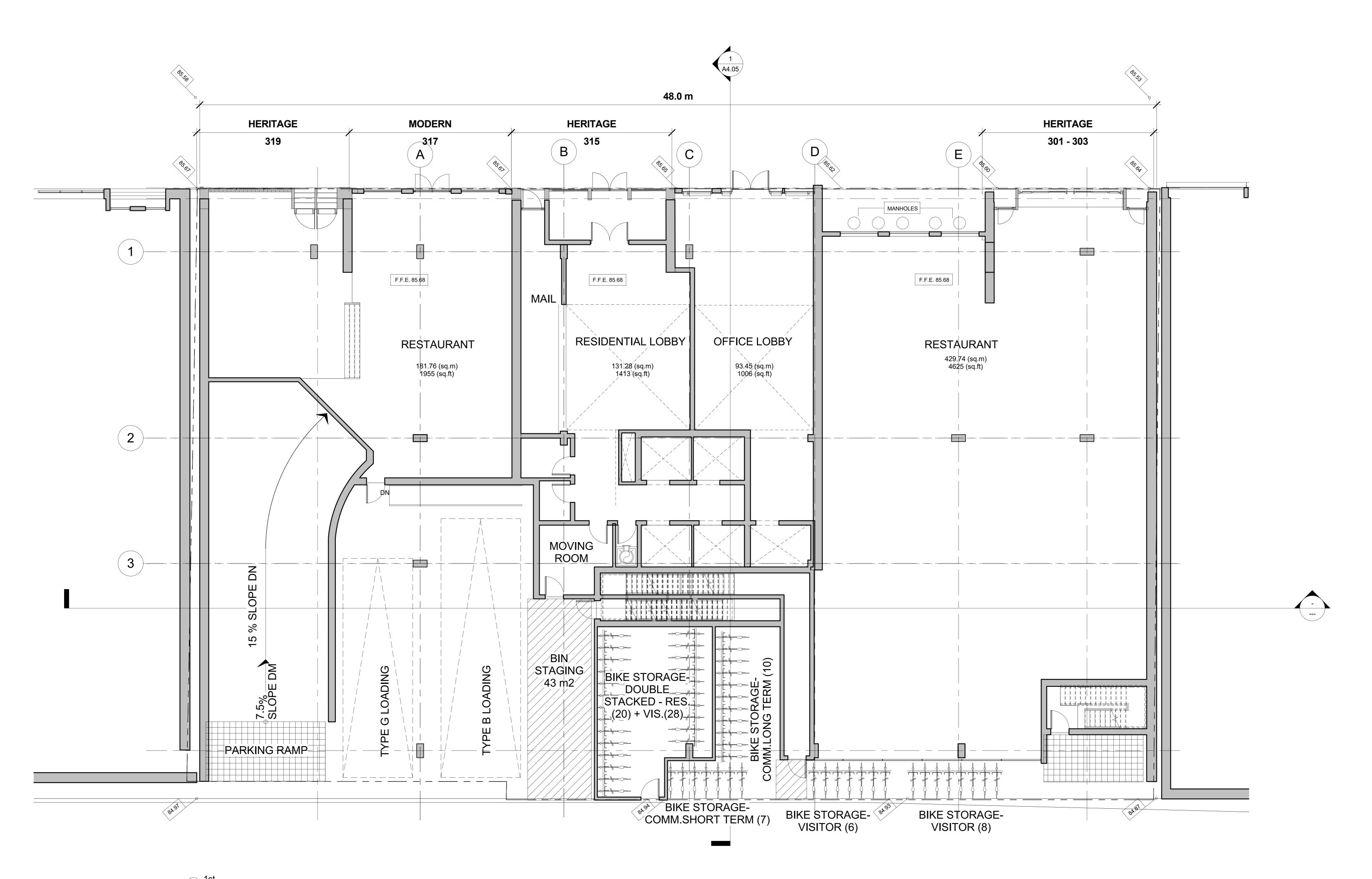
Owner

301-319 KING STREET WEST

	Project number	18901
	Date	Feb. 05/2018
-	Drawn by	KK
-	Checked by	DS

A2.04

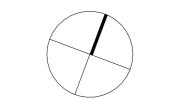
CENTRELINE OF STREET



 $(1)\frac{150}{1:100}$

General Notes

- 1. ALL DIMENSIONS IN MILLIMETRES.
- VERIFY ALL DIMENSIONS.
 DO NOT SCALE DRAWINGS.
- 4. CHECK DRAWINGS AGAINST SPECIFICATIONS.5. USE THE LATEST REVISED DRAWINGS ONLY.
- REPORT ANY DISCREPANCIES, DISCOVERED ERRORS, OR OMISSIONS, TO THE ARCHITECT BEFORE PROCEEDING.
- 7. DRAWINGS AND SPECIFICATIONS ARE THE PROPERTY OF THE ARCHITECT, AND MUST BE RETURNED UPON COMPLETION OF WORK.





True North Project North

Key Plan

6	3	Issued for Settlement	Oct 28/201
Ę	5	Issued for Review	July 25/20 ²
4	4	Issued for Review	July 17/20
3	3	Issued for Review	May 14/20
	2	Issued for Review	Feb 13/20 ²
•	1	Review	Jan 25/201



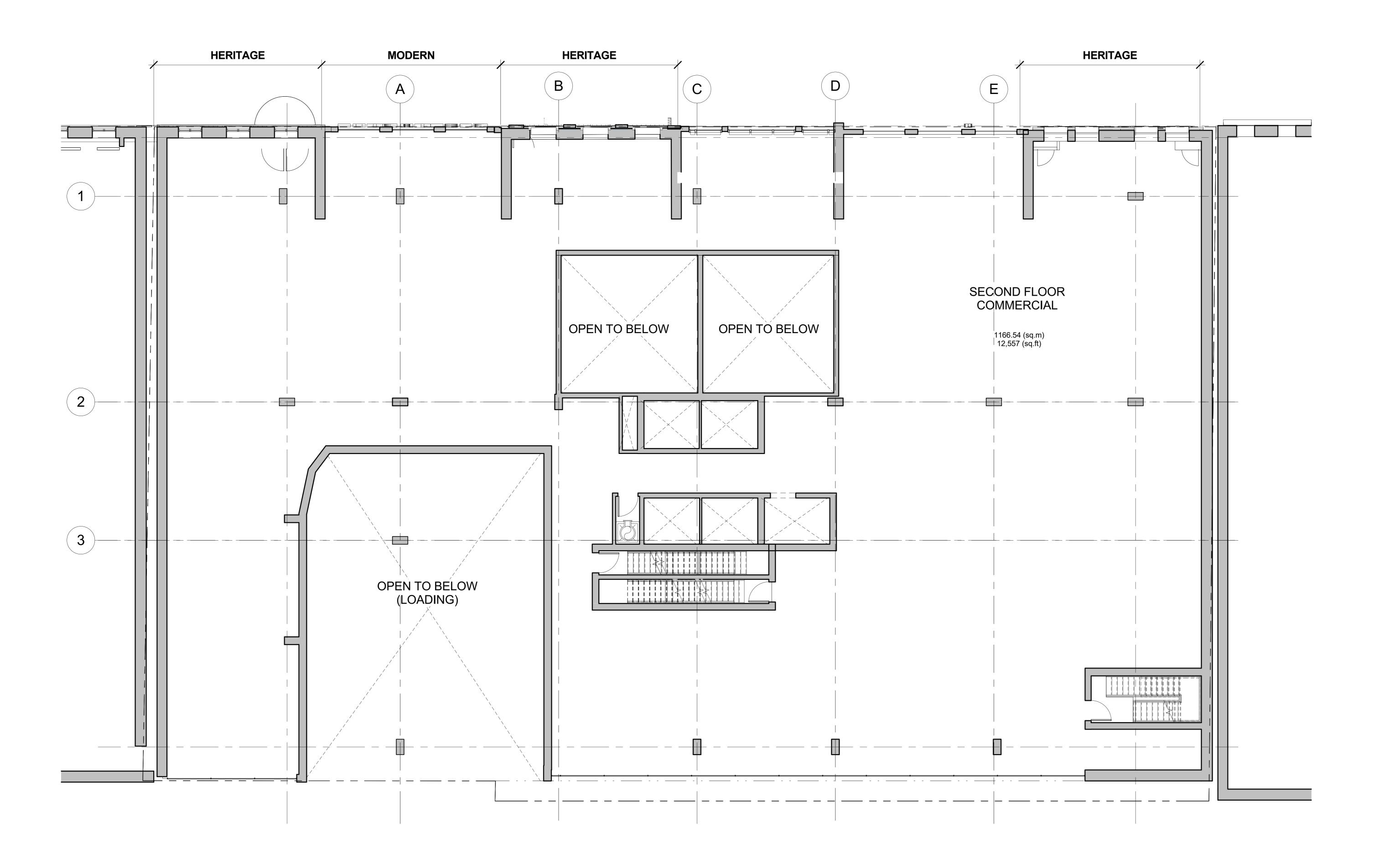
Owner

301-319 KING STREET WEST

GROUND FLOOR PLAN

Project number	18901
Date	Feb. 05/2018
Drawn by	KK
Checked by	DS

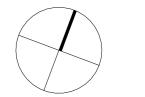
A3.01



1 2nd 1:100

General Notes

- 1. ALL DIMENSIONS IN MILLIMETRES.
- VERIFY ALL DIMENSIONS.
 DO NOT SCALE DRAWINGS.
- 4. CHECK DRAWINGS AGAINST SPECIFICATIONS.
- 5. USE THE LATEST REVISED DRAWINGS ONLY.
- REPORT ANY DISCREPANCIES, DISCOVERED ERRORS, OR OMISSIONS, TO THE ARCHITECT BEFORE PROCEEDING.
- 7. DRAWINGS AND SPECIFICATIONS ARE THE PROPERTY OF THE ARCHITECT, AND MUST BE RETURNED UPON COMPLETION OF WORK.





True North Project North

Key Plan

6	Issued for Settlement	Oct 28/2
5	Issued for Review	July 25/2
4	Issued for Review	July 17/2
3	Issued for Review	May 14/2
2	Issued for Review	Feb 13/2
1	Review	Jan 25/2



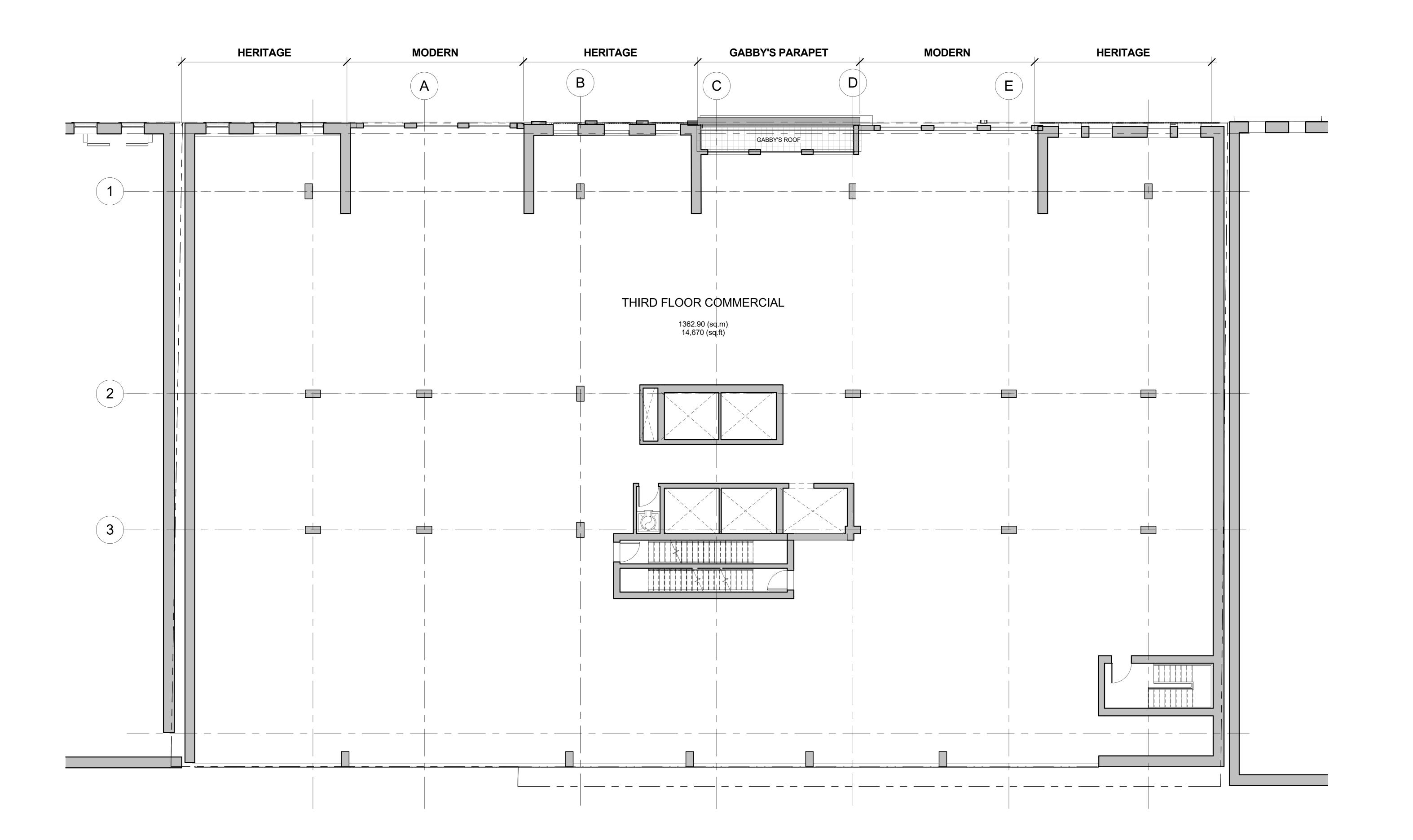
Owne

301-319 KING STREET WEST

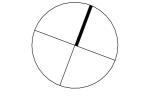
SECOND FLOOR

Project number	18901
Date	Feb. 05/2018
Drawn by	KK
Checked by	DS

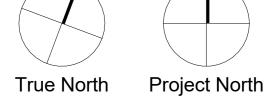
A3.02



- 1. ALL DIMENSIONS IN MILLIMETRES.
- 2. VERIFY ALL DIMENSIONS.
- 3. DO NOT SCALE DRAWINGS. 4. CHECK DRAWINGS AGAINST SPECIFICATIONS.
- 5. USE THE LATEST REVISED DRAWINGS ONLY.
- REPORT ANY DISCREPANCIES, DISCOVERED ERRORS, OR OMISSIONS, TO THE ARCHITECT BEFORE PROCEEDING.
- DRAWINGS AND SPECIFICATIONS ARE THE PROPERTY OF THE ARCHITECT, AND MUST BE RETURNED UPON COMPLETION OF WORK.



Key Plan



6	Issued for Settlement	Oct 28/20
5	Issued for Review	July 25/20
4	Issued for Review	July 17/20
3	Issued for Review	May 14/20
2	Issued for Review	Feb 13/20
1	Review	Jan 25/20

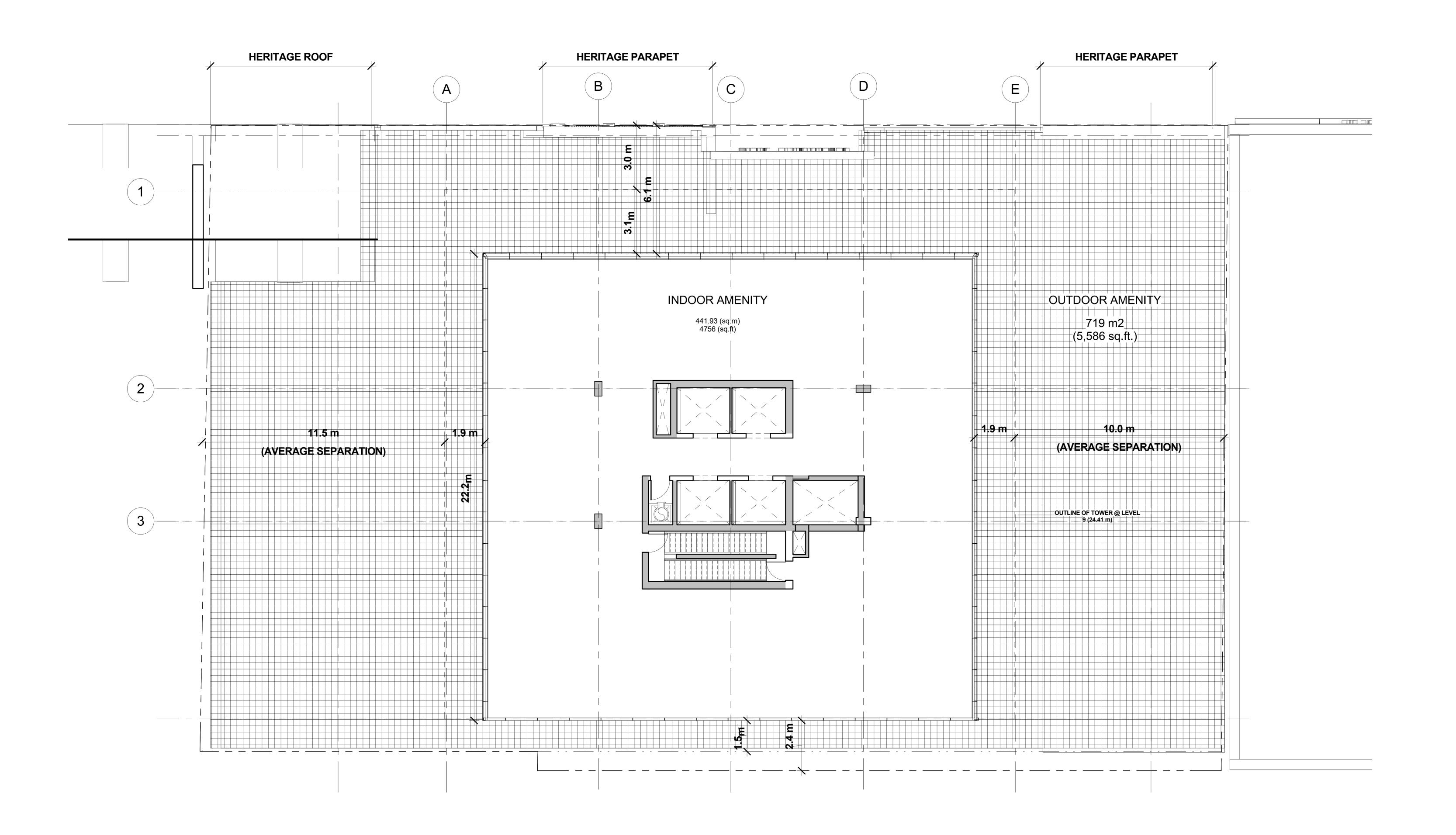


301-319 KING STREET WEST

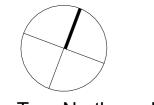
THIRD FLOOR

	Project number	18901
	Date	Feb. 05/2018
_	Drawn by	KK
_	Checked by	DS

A3.03



- 1. ALL DIMENSIONS IN MILLIMETRES.
- VERIFY ALL DIMENSIONS. 3. DO NOT SCALE DRAWINGS.
- 4. CHECK DRAWINGS AGAINST SPECIFICATIONS.
- 5. USE THE LATEST REVISED DRAWINGS ONLY. 6. REPORT ANY DISCREPANCIES, DISCOVERED
- ERRORS, OR OMISSIONS, TO THE ARCHITECT BEFORE PROCEEDING.
- 7. DRAWINGS AND SPECIFICATIONS ARE THE PROPERTY OF THE ARCHITECT, AND MUST BE RETURNED UPON COMPLETION OF WORK.





Key Plan

Oct 28/2019 Settlement 5 Issued for Review July 25/2019 Issued for Review July 17/2019 Issued for Review May 14/2019 Issued for Review Feb 13/2018 Review Jan 25/2018 Date



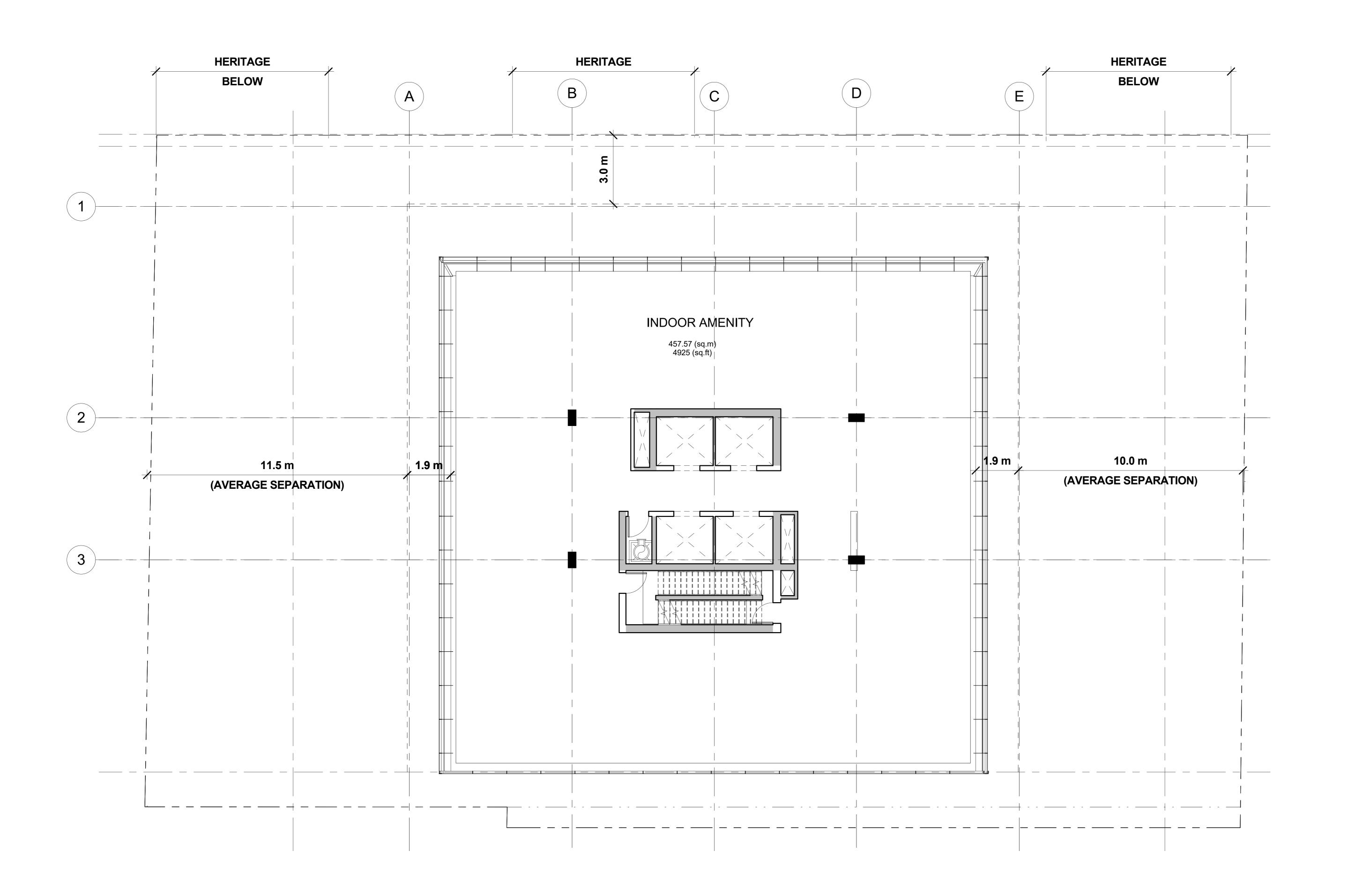
Owner

301-319 KING STREET WEST

4TH FLOOR PLAN

Project numb	per 18901
Date	Feb. 05/2018
Drawn by	KK
Checked by	DS

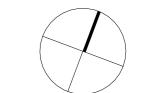
A3.04



100

General Notes

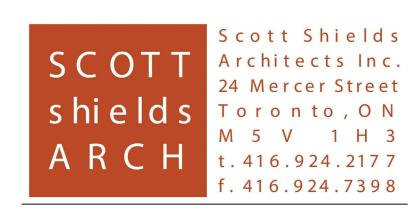
- 1. ALL DIMENSIONS IN MILLIMETRES.
- VERIFY ALL DIMENSIONS.
 DO NOT SCALE DRAWINGS.
- 4. CHECK DRAWINGS AGAINST SPECIFICATIONS.5. USE THE LATEST REVISED DRAWINGS ONLY.
- REPORT ANY DISCREPANCIES, DISCOVERED ERRORS, OR OMISSIONS, TO THE ARCHITECT BEFORE PROCEEDING.
- 7. DRAWINGS AND SPECIFICATIONS ARE THE PROPERTY OF THE ARCHITECT, AND MUST BE RETURNED UPON COMPLETION OF WORK.





Key Plan

6	Issued for Settlement	Oct 28/2019
5	Issued for Review	July 25/2019
4	Issued for Review	July 17/2019
3	Issued for Review	May 14/2019
2	Issued for Review	Feb 13/2018
1	Review	Jan 25/2018
		D 1



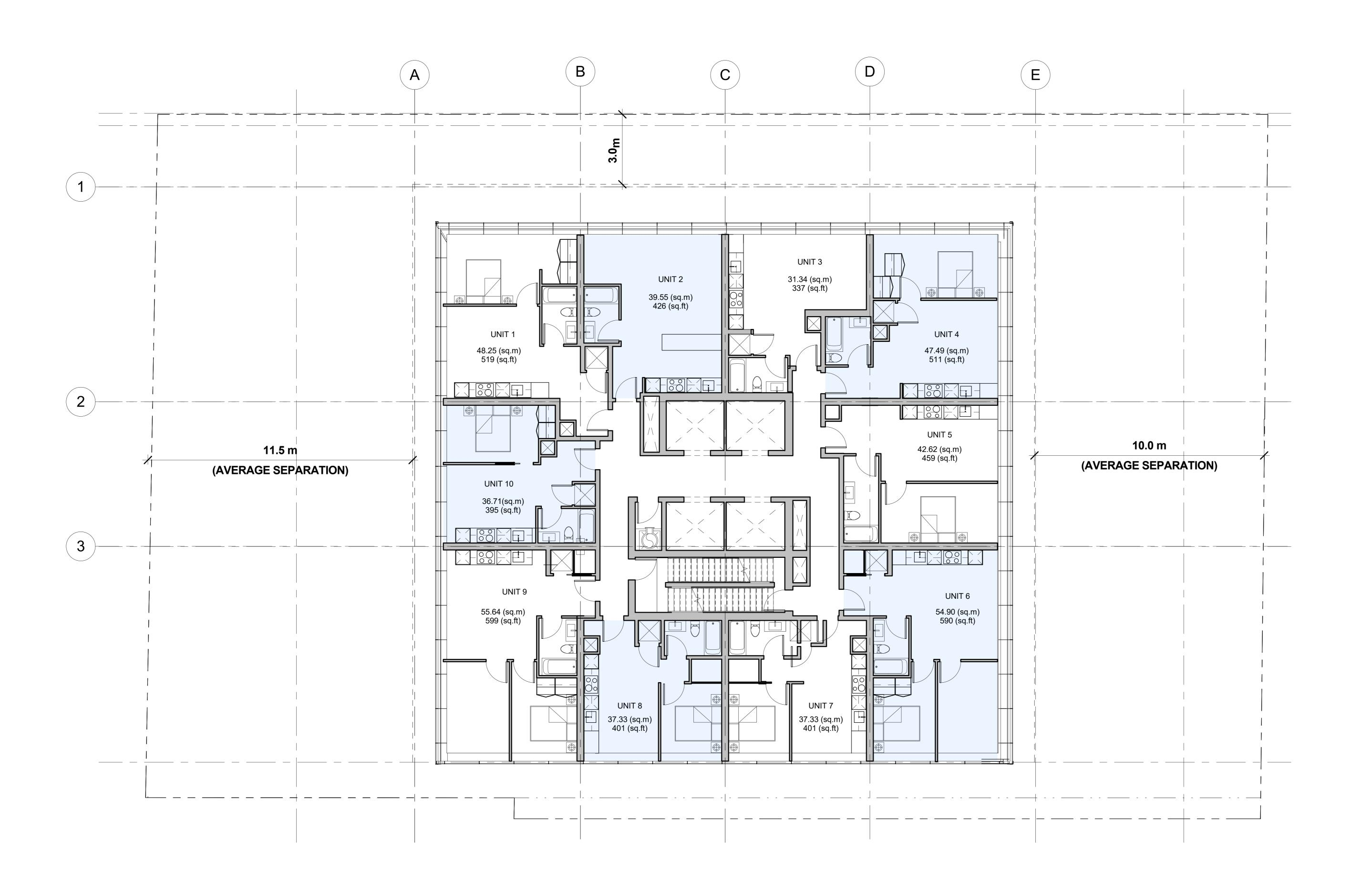
Owne

301-319 KING STREET WEST

5TH FLOOR PLAN

Project number	18901
Date	Feb. 05/2018
Drawn by	KK
Checked by	DS

A3.05



1 6th 1:100

General Notes

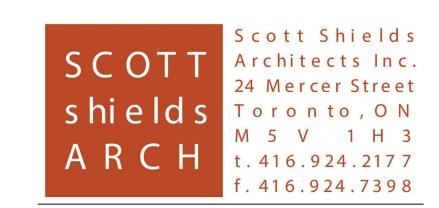
- 1. ALL DIMENSIONS IN MILLIMETRES.
- 2. VERIFY ALL DIMENSIONS. 3. DO NOT SCALE DRAWINGS.
- 4. CHECK DRAWINGS AGAINST SPECIFICATIONS.
- 5. USE THE LATEST REVISED DRAWINGS ONLY.
- 6. REPORT ANY DISCREPANCIES, DISCOVERED ERRORS, OR OMISSIONS, TO THE ARCHITECT BEFORE PROCEEDING.
- DRAWINGS AND SPECIFICATIONS ARE THE PROPERTY OF THE ARCHITECT, AND MUST BE RETURNED UPON COMPLETION OF WORK.





Key Plan

Oct 28/2019 Settlement 5 Issued for Review July 25/2019 Issued for Review July 17/2019 Issued for Review May 14/2019 2 Issued for Review Feb 13/2018



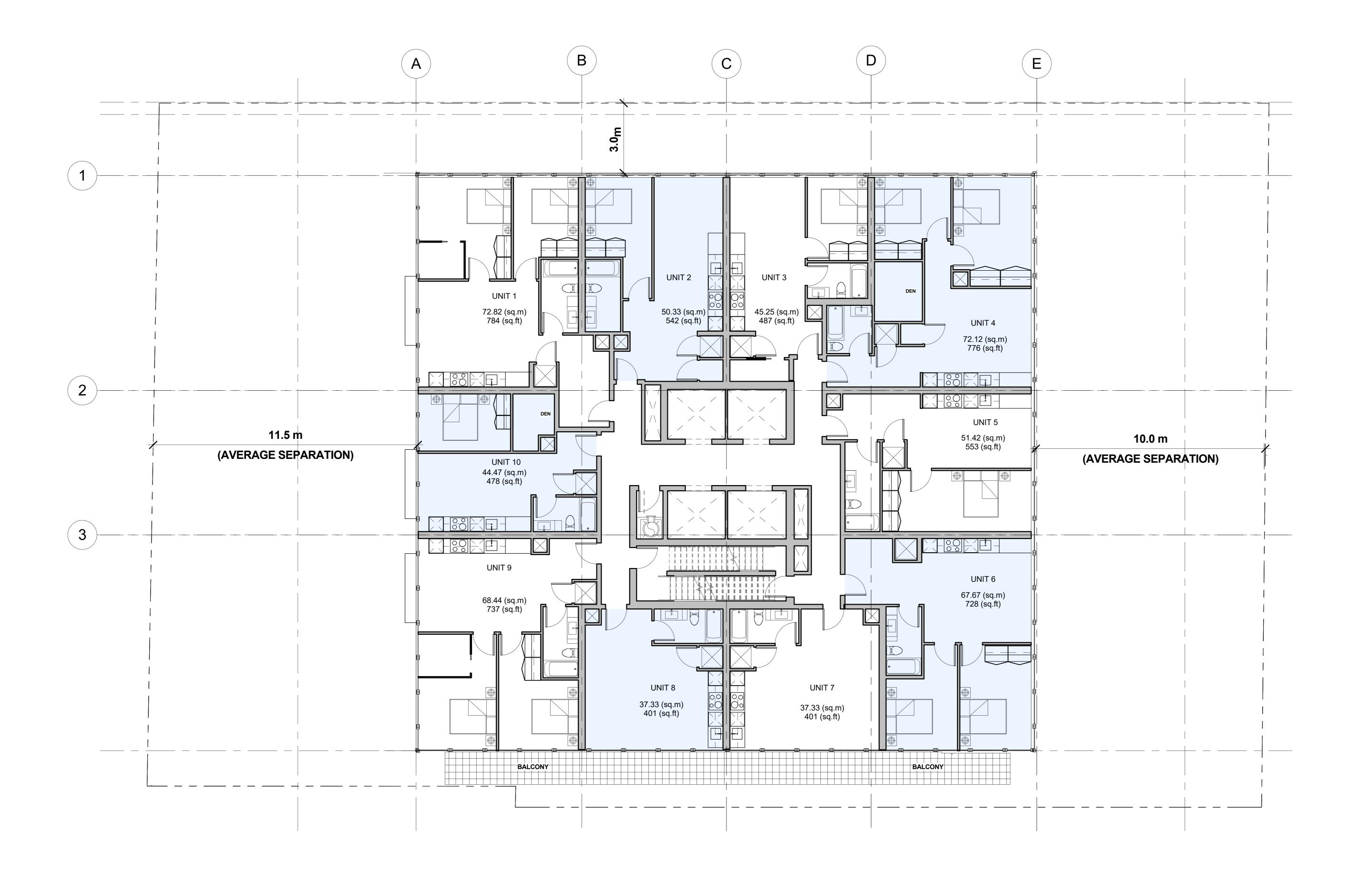
Owner

301-319 KING STREET WEST

TYPICAL NECK FLOOR 6TH-8TH

Project number	18901
Date	Feb. 05/2018
Drawn by	KK
Checked by	DS


A3.06



1 20th 1:100

General Notes

- 1. ALL DIMENSIONS IN MILLIMETRES.
- VERIFY ALL DIMENSIONS.
 DO NOT SCALE DRAWINGS.
- 4. CHECK DRAWINGS AGAINST SPECIFICATIONS.
- 5. USE THE LATEST REVISED DRAWINGS ONLY.6. REPORT ANY DISCREPANCIES, DISCOVERED
- REPORT ANY DISCREPANCIES, DISCOVERED ERRORS, OR OMISSIONS, TO THE ARCHITECT BEFORE PROCEEDING.
- 7. DRAWINGS AND SPECIFICATIONS ARE THE PROPERTY OF THE ARCHITECT, AND MUST BE RETURNED UPON COMPLETION OF WORK.





Key Plan

6 Issued for Oct 28/2019 Settlement



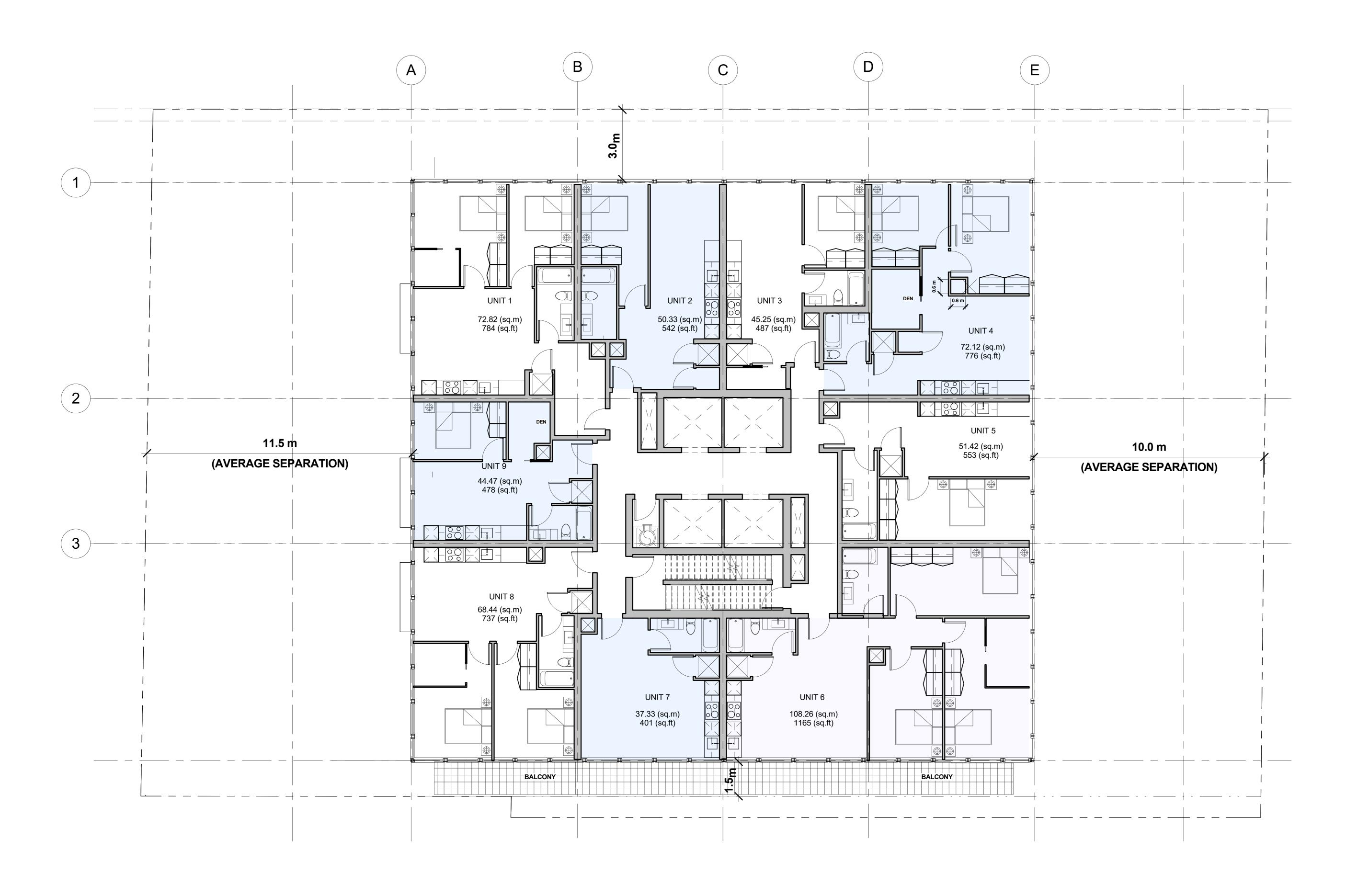
Owner

301-319 KING STREET WEST

TOWER FLOOR 9TH -14TH

Project number	18901
Date	Feb. 05/2018
Drawn by	Author
Checked by	Checker

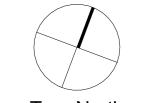
A3.07



1 19th 1 · 100

General Notes

- 1. ALL DIMENSIONS IN MILLIMETRES.
- VERIFY ALL DIMENSIONS.
 DO NOT SCALE DRAWINGS.
- CHECK DRAWINGS AGAINST SPECIFICATIONS.
- 5. USE THE LATEST REVISED DRAWINGS ONLY.
- REPORT ANY DISCREPANCIES, DISCOVERED ERRORS, OR OMISSIONS, TO THE ARCHITECT BEFORE PROCEEDING.
- 7. DRAWINGS AND SPECIFICATIONS ARE THE PROPERTY OF THE ARCHITECT, AND MUST BE RETURNED UPON COMPLETION OF WORK.





Key Plan

6 Issued for Settlement
5 Issued for Review July 25/2019
4 Issued for Review July 17/2019
3 Issued for Review May 14/2019
2 Issued for Review Feb 13/2018



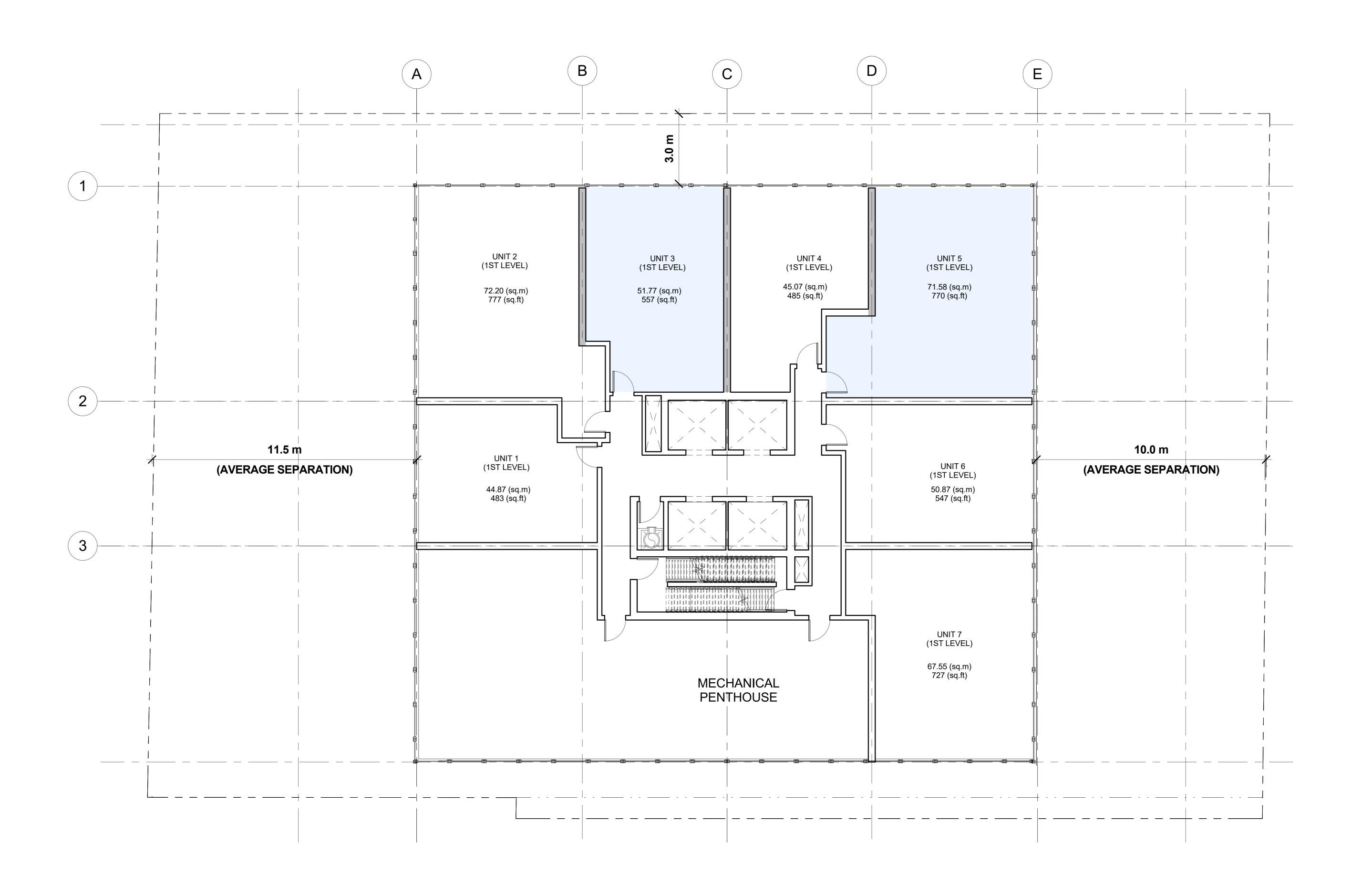
Owner

301-319 KING STREET WEST

TOWER FLOOR 15TH - 48TH

Project number	18901
Date	Feb. 05/2018
Drawn by	KK
Checked by	DS

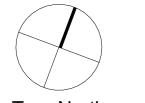
A3.08



1 49th 1:10

General Notes

- 1. ALL DIMENSIONS IN MILLIMETRES.
- VERIFY ALL DIMENSIONS.
 DO NOT SCALE DRAWINGS.
- 4. CHECK DRAWINGS AGAINST SPECIFICATIONS.
- 5. USE THE LATEST REVISED DRAWINGS ONLY.6. REPORT ANY DISCREPANCIES, DISCOVERED
- REPORT ANY DISCREPANCIES, DISCOVERED ERRORS, OR OMISSIONS, TO THE ARCHITECT BEFORE PROCEEDING.
- 7. DRAWINGS AND SPECIFICATIONS ARE THE PROPERTY OF THE ARCHITECT, AND MUST BE RETURNED UPON COMPLETION OF WORK.





Key Plan

6 Issued for Settlement
5 Issued for Review July 25/2019
4 Issued for Review July 17/2019
3 Issued for Review May 14/2019
2 Issued for Review Feb 13/2018

No. Issue Date



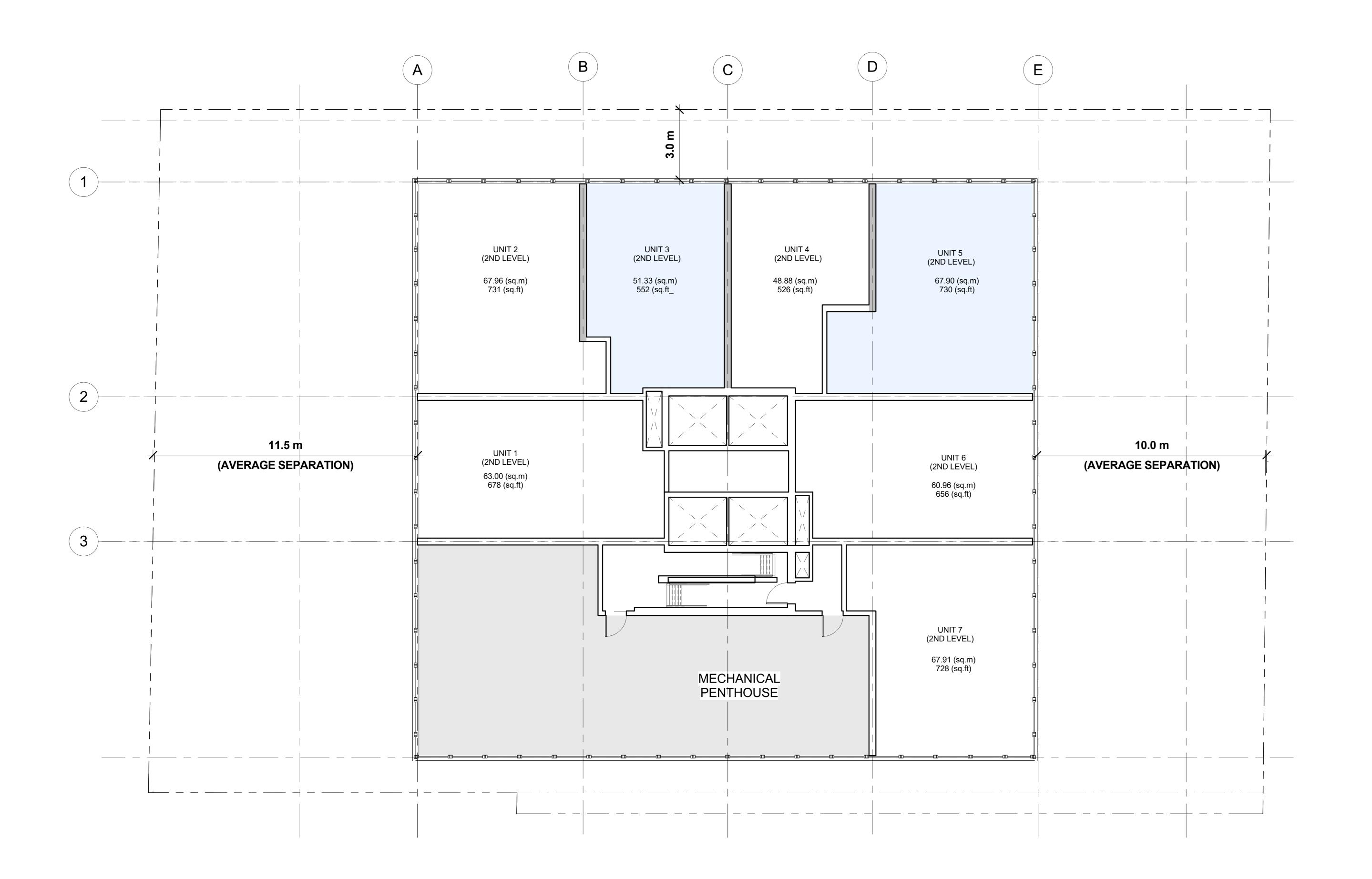
Owner

301-319 KING STREET WEST

49TH FLOOR PLAN

Project number	18901
Date	Feb. 05/2018
Drawn by	KK
Checked by	DS

A3.09



1) 50th 1:100

General Notes

- 1. ALL DIMENSIONS IN MILLIMETRES.
- 2. VERIFY ALL DIMENSIONS.
- 3. DO NOT SCALE DRAWINGS.
- 4. CHECK DRAWINGS AGAINST SPECIFICATIONS. 5. USE THE LATEST REVISED DRAWINGS ONLY.
- REPORT ANY DISCREPANCIES, DISCOVERED ERRORS, OR OMISSIONS, TO THE ARCHITECT BEFORE PROCEEDING.
- DRAWINGS AND SPECIFICATIONS ARE THE PROPERTY OF THE ARCHITECT, AND MUST BE RETURNED UPON COMPLETION OF WORK.





Key Plan

6	Issued for Settlement	Oct 28/2019



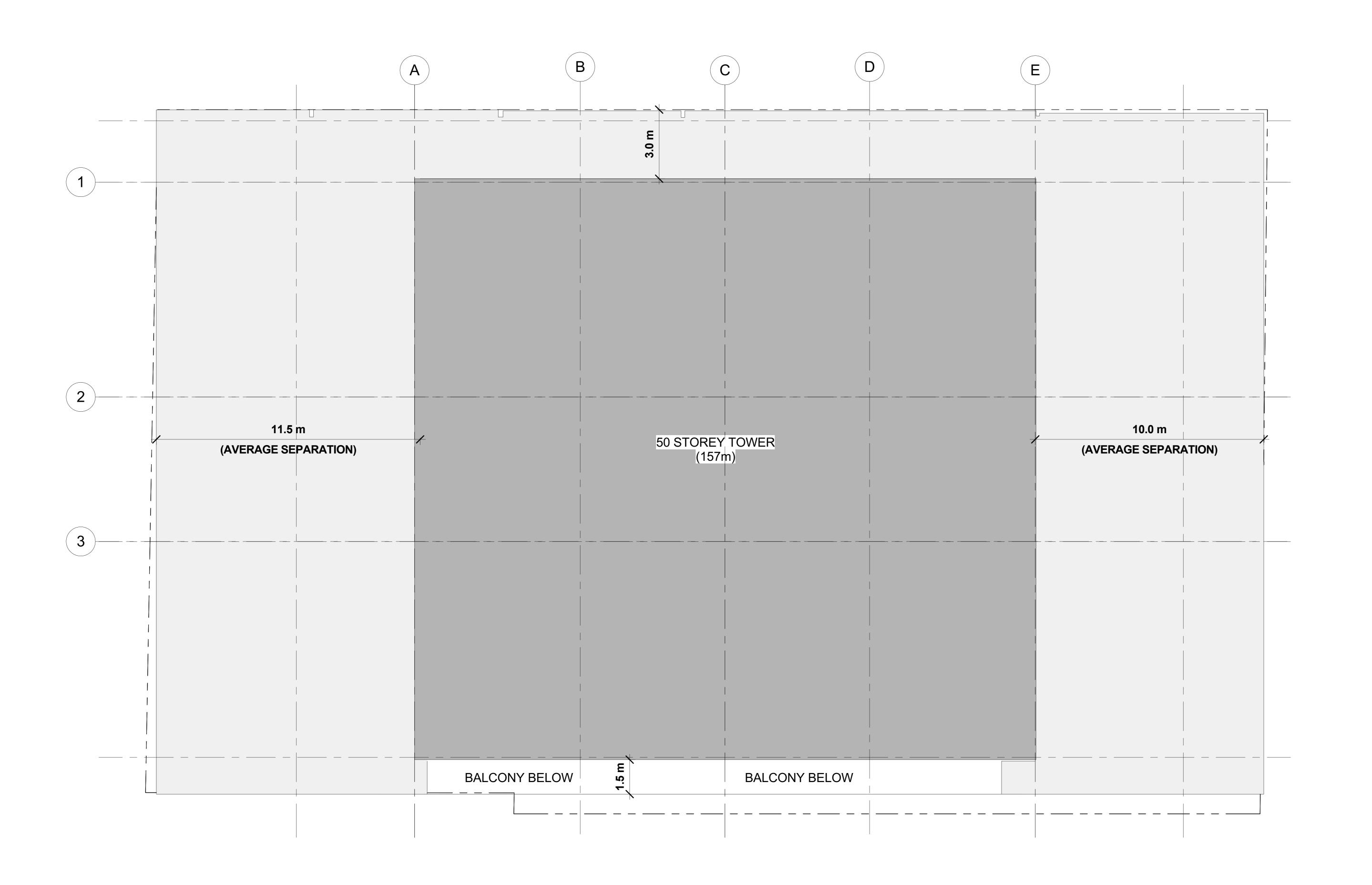
Owner

301-319 KING STREET WEST

50TH FLOOR PLAN

Project number	18901
Date	Feb. 05/2018
Drawn by	Author
Checked by	Checker

A3.10



1) TOP OF MECH 1:100

General Notes

- 1. ALL DIMENSIONS IN MILLIMETRES.
- 2. VERIFY ALL DIMENSIONS.
- 3. DO NOT SCALE DRAWINGS.
- 4. CHECK DRAWINGS AGAINST SPECIFICATIONS. 5. USE THE LATEST REVISED DRAWINGS ONLY.
- REPORT ANY DISCREPANCIES, DISCOVERED ERRORS, OR OMISSIONS, TO THE ARCHITECT BEFORE PROCEEDING.







Key Plan

Issued for Settlement Oct 28/2019 4 Issued for Review July 17/2019 Issued for Review May 14/2019 2 Issued for Review Feb 13/2018 Date




301-319 KING STREET WEST

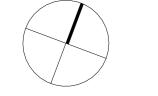
ROOF PLAN

Project number	18901
Date	Feb. 05/2018
Drawn by	KK
Checked by	DS

A3.11



- 1. ALL DIMENSIONS IN MILLIMETRES.
- VERIFY ALL DIMENSIONS.
 DO NOT SCALE DRAWINGS
- 3. DO NOT SCALE DRAWINGS.
- 4. CHECK DRAWINGS AGAINST SPECIFICATIONS.5. USE THE LATEST REVISED DRAWINGS ONLY.
- REPORT ANY DISCREPANCIES, DISCOVERED ERRORS, OR OMISSIONS, TO THE ARCHITECT BEFORE PROCEEDING.
- 7. DRAWINGS AND SPECIFICATIONS ARE THE PROPERTY OF THE ARCHITECT, AND MUST BE RETURNED UPON COMPLETION OF WORK.





_ .

Key Plan

6 Issued for Oct 28/2019
Settlement
4 Issued for Review July 17/2019
3 Issued for Review May 14/2019
2 Issued for Review Feb 13/2018




Owner

301-319 KING STREET WEST

NORTH ELEVATION

Project number	18901
Date	Feb. 05/2018
Drawn by	KK
Checked by	DS

A4.01



- 1. ALL DIMENSIONS IN MILLIMETRES.
- VERIFY ALL DIMENSIONS. 3. DO NOT SCALE DRAWINGS.
- 4. CHECK DRAWINGS AGAINST SPECIFICATIONS.
- 5. USE THE LATEST REVISED DRAWINGS ONLY. 6. REPORT ANY DISCREPANCIES, DISCOVERED
- ERRORS, OR OMISSIONS, TO THE ARCHITECT BEFORE PROCEEDING. 7. DRAWINGS AND SPECIFICATIONS ARE THE







Key Plan

Oct 28/2019 4 Issued for Review July 17/2019 Issued for Review May 14/2019 2 Issued for Review Feb 13/2018




Owner

301-319 KING STREET WEST

EAST ELEVATION

Project number	18901
Date	Feb. 05/2018
Drawn by	KK
Checked by	DS

A4.02

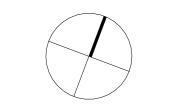


- 1. ALL DIMENSIONS IN MILLIMETRES.
- VERIFY ALL DIMENSIONS. 3. DO NOT SCALE DRAWINGS.
- 4. CHECK DRAWINGS AGAINST SPECIFICATIONS
- 6. REPORT ANY DISCREPANCIES, DISCOVERED ERRORS, OR OMISSIONS, TO THE ARCHITECT

5. USE THE LATEST REVISED DRAWINGS ONLY.

BEFORE PROCEEDING.







Key Plan

Oct 28/2019 4 Issued for Review July 17/2019 Issued for Review May 14/2019 2 Issued for Review Feb 13/2018




Owner

301-319 KING STREET WEST

WEST ELEVATION

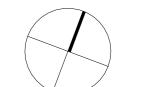
Project number	18901
Date	Feb. 05/2018
Drawn by	KK
Checked by	DS

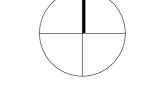
A4.03



- 1. ALL DIMENSIONS IN MILLIMETRES.
- 2. VERIFY ALL DIMENSIONS.
- 3. DO NOT SCALE DRAWINGS.
- 4. CHECK DRAWINGS AGAINST SPECIFICATIONS. 5. USE THE LATEST REVISED DRAWINGS ONLY.
- 6. REPORT ANY DISCREPANCIES, DISCOVERED ERRORS, OR OMISSIONS, TO THE ARCHITECT BEFORE PROCEEDING.
- 7. DRAWINGS AND SPECIFICATIONS ARE THE PROPERTY OF THE ARCHITECT, AND MUST

BE RETURNED UPON COMPLETION OF WORK.





Key Plan

Oct 28/2019 4 Issued for Review July 17/2019 Issued for Review May 14/2019 Issued for Review Feb 13/2018



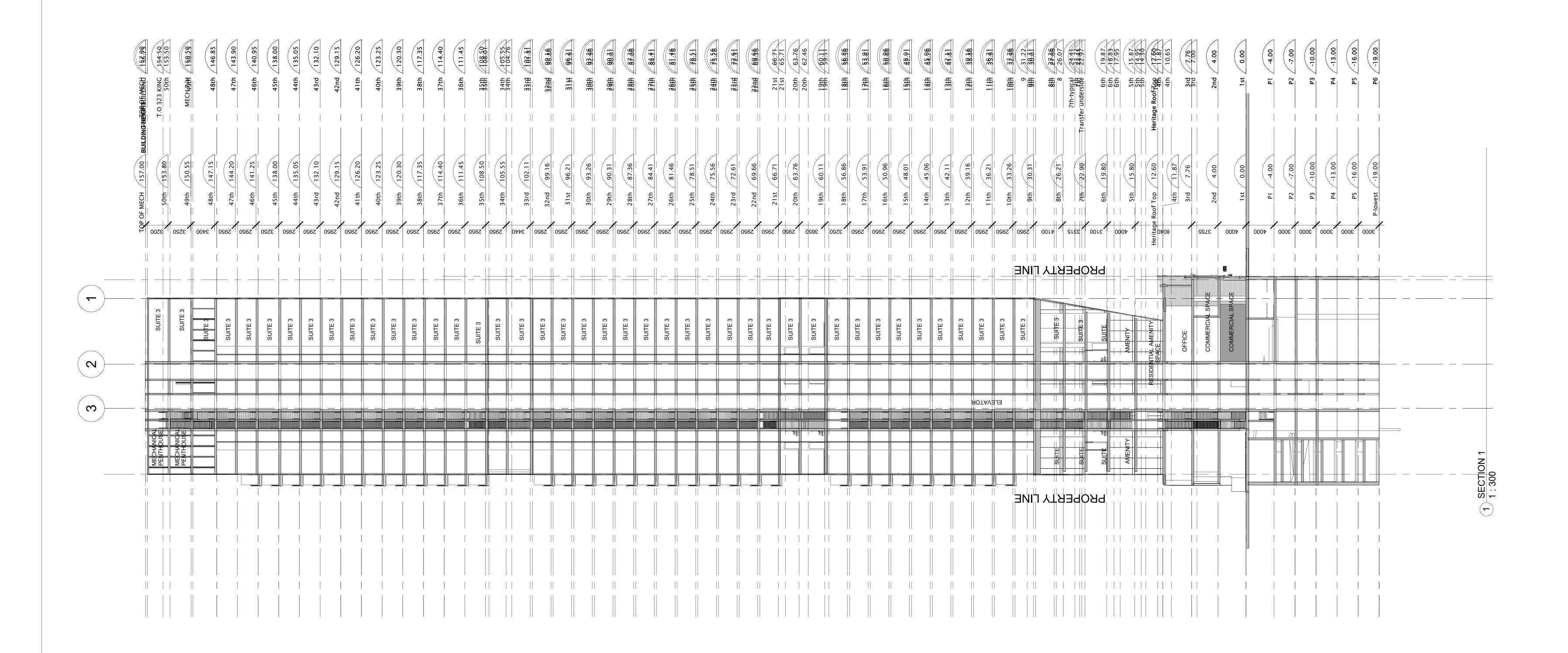
301-319 KING STREET WEST

SOUTH ELEVATION

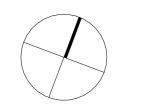
Project number	18901
Date	Feb. 05/2018
Drawn by	KK
Checked by	DS

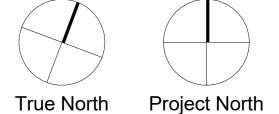
A4.04

1:300 Scale



- 1. ALL DIMENSIONS IN MILLIMETRES.
- 2. VERIFY ALL DIMENSIONS.
- 3. DO NOT SCALE DRAWINGS.
- 4. CHECK DRAWINGS AGAINST SPECIFICATIONS. 5. USE THE LATEST REVISED DRAWINGS ONLY.
- REPORT ANY DISCREPANCIES, DISCOVERED ERRORS, OR OMISSIONS, TO THE ARCHITECT BEFORE PROCEEDING.
- DRAWINGS AND SPECIFICATIONS ARE THE PROPERTY OF THE ARCHITECT, AND MUST BE RETURNED UPON COMPLETION OF WORK.





Key Plan

6	Issued for Settlement	Oct 28/201
4	Issued for Review	July 17/201
3	Issued for Review	May 14/201
2	Issued for Review	Feb 13/201



Owner

301-319 KING STREET WEST

SECTION

Project number	18901
Date	Feb. 05/2018
Drawn by	KK
Checked by	DS

A4.05