Toronto Preservation Board

August 27, 2020

ITORONTO

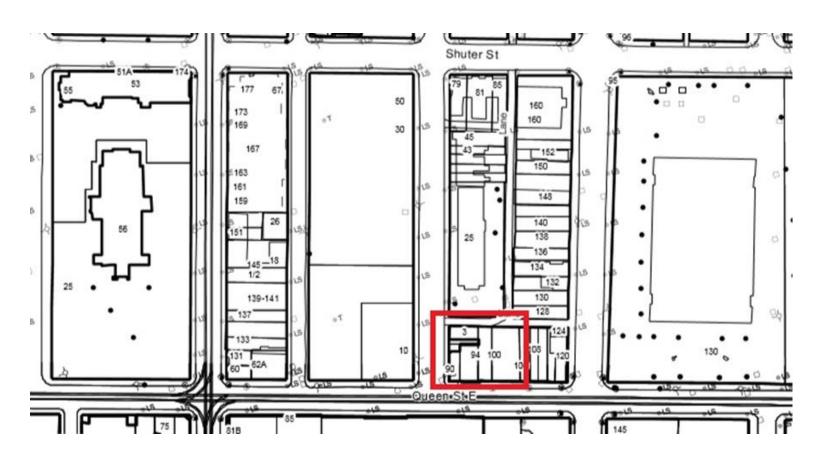




PB16.7

Inclusion on the City of Toronto's Heritage Register, Intention to Designate under Part IV, Section 29 of the Ontario Heritage Act, Alterations to a Heritage Property and Authority to Enter into a Heritage Easement Agreement – 3 Mutual Street, 98, 100, 102 and 104 Queen Street East





City of Toronto Property Data Map showing the location of the subject properties and marked by the red rectangle.

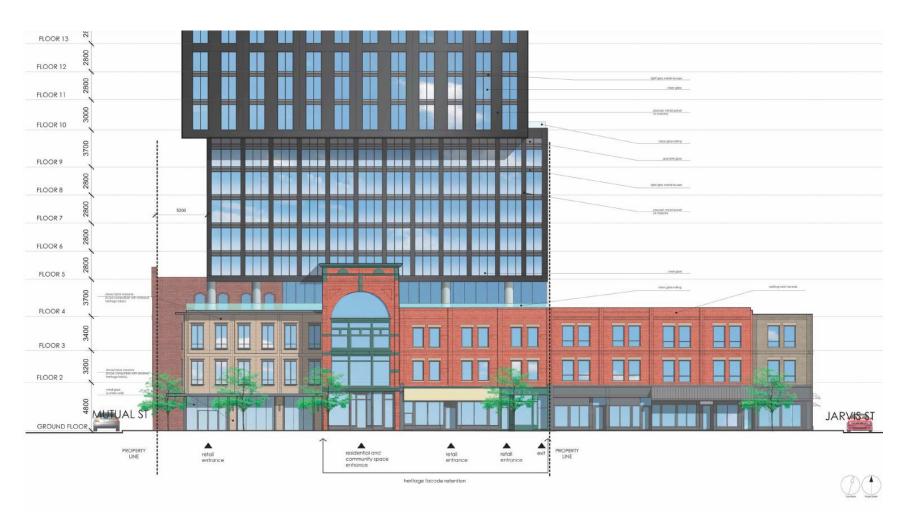






Left: The property at 3 Mutual Street; Right: The properties at 98-104 Queen Street East, as well as the attached properties at 106-114 Queen Street East (indicated by the blue line) that were the subject of a separate listing report adopted by City Council on July 28, 2020.





South Elevation (Queen Street)





South & North Sides of Queen Street (Adjacency relationship)



West Elevation (Mutual Street)





Looking north-east from Queen Street





Looking north-west from Queen Street



Bird's Eye View looking north-east along Queen Street (previous design with lower cantilever)





Street level view looking north-east along Queen Street (previous design with lower cantilever)








West Elevation (Mutual Street) (previous design with lower cantilever)





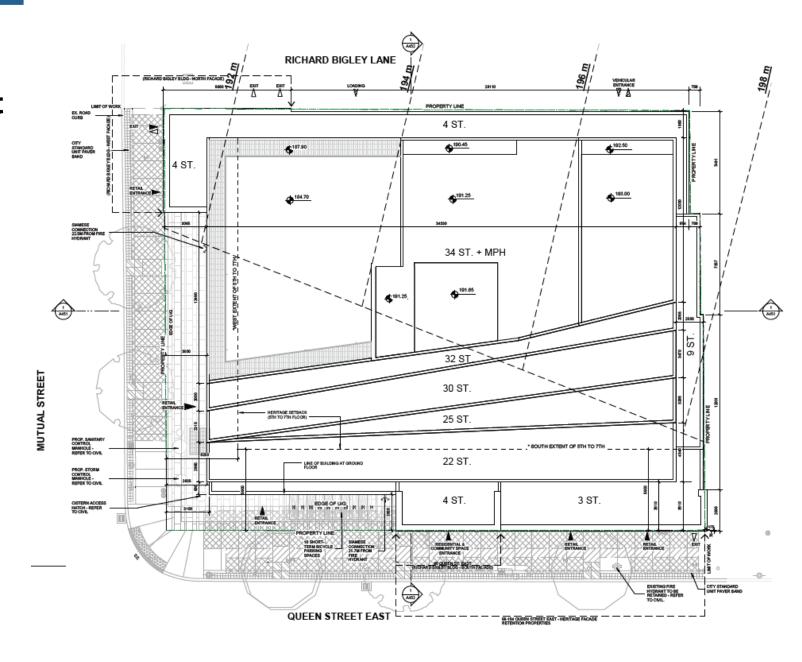


North-west corner of site (looking south on Mutual Street) (previous design with lower cantilever)



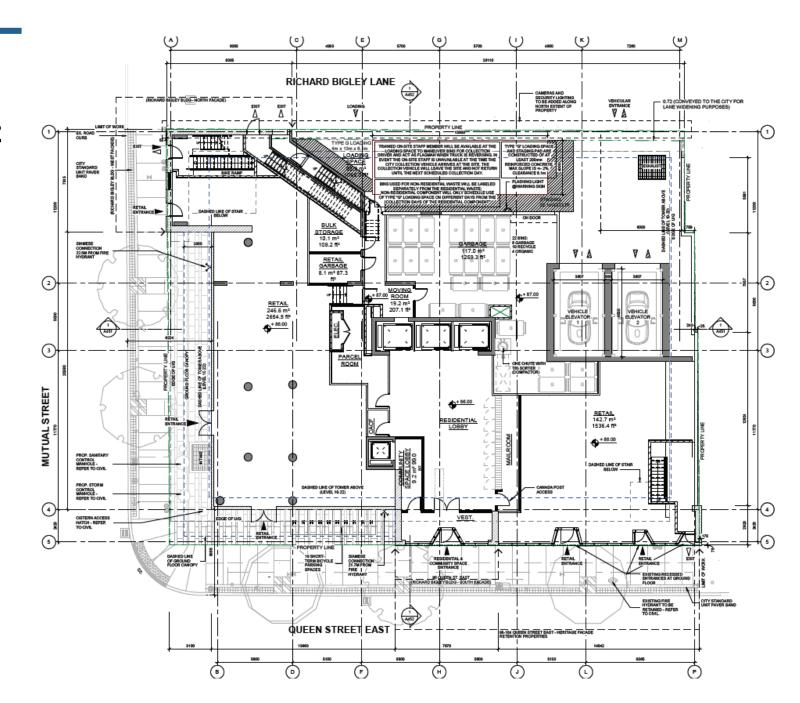


Site Plan





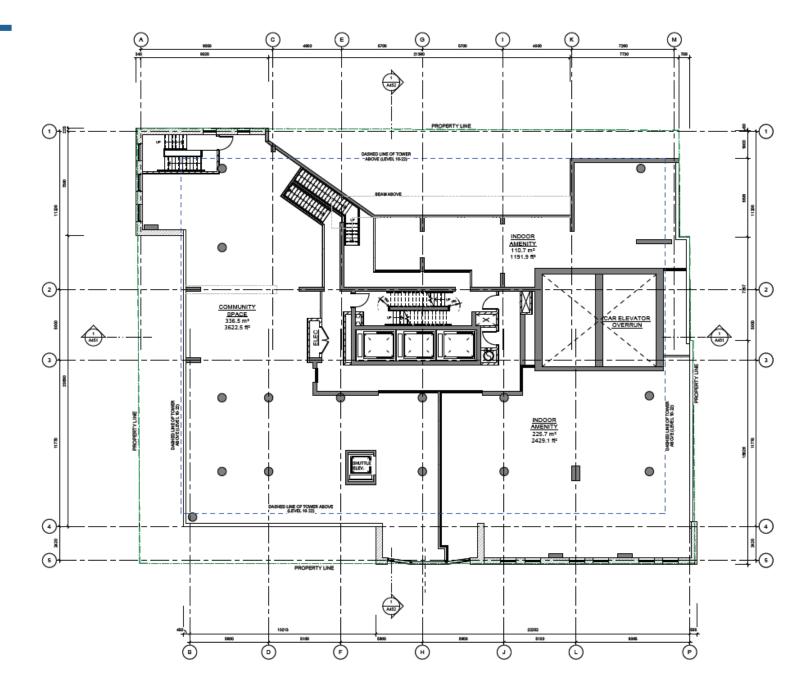
Ground Floor





PB16.7 3 Mutual Street & 98-104 Queen Street East

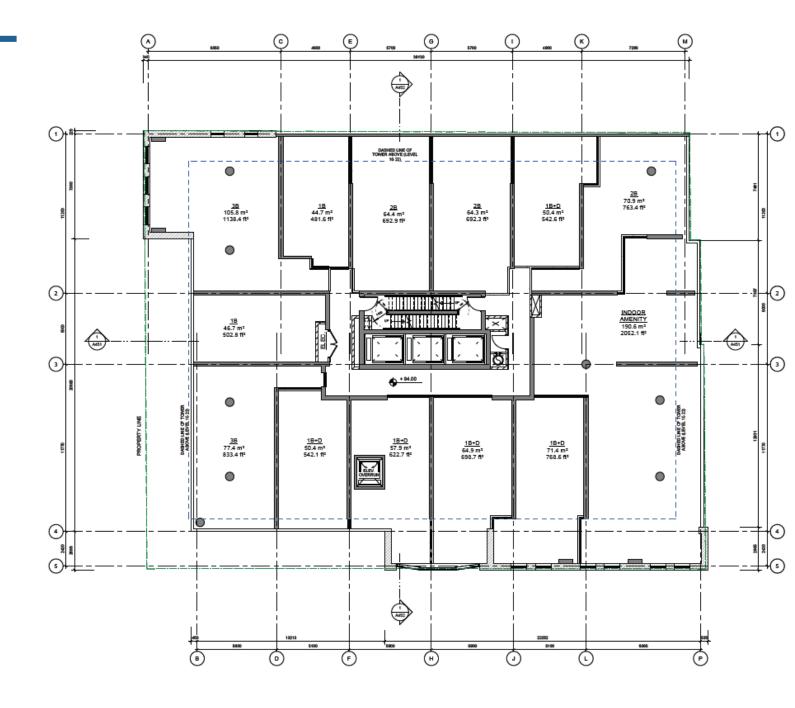
Second Floor





PB16.7 3 Mutual Street & 98-104 Queen Street East

Third Floor





PB16.7 3 Mutual Street & 98-104 Queen Street East

INDOOR AMENITY 320.1 m² 3445.0 ft² INDOOR AMENITY 107.7 m² 1159.6 ft²

Fourth Floor

