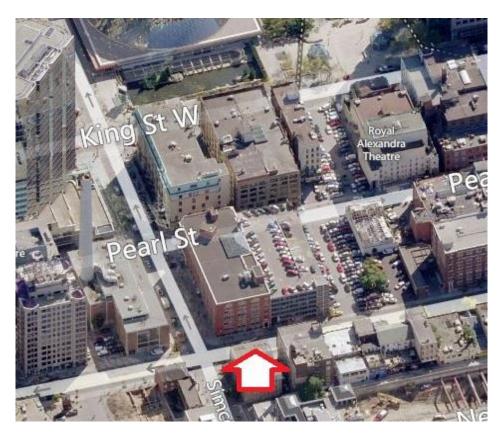
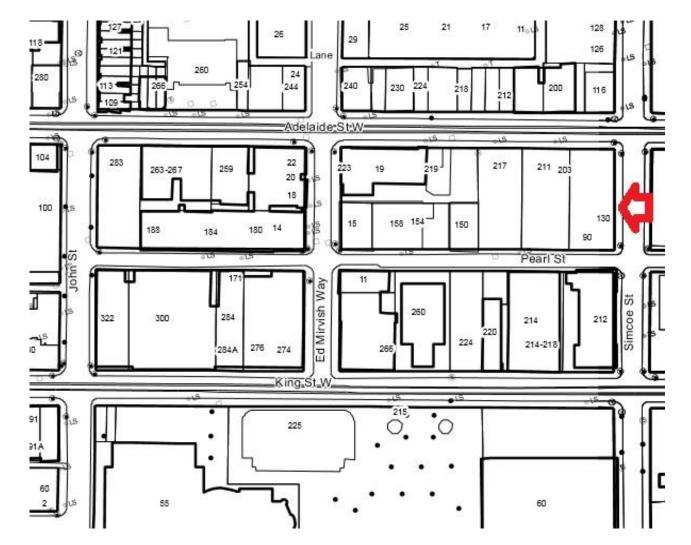


PB19.2 Intention to Designate under Part IV, Section 29 of the Ontario Heritage Act - 100 Simcoe Street (Ward 10)







Location Maps: showing the location of the subject property on the west side of Simcoe Street between Pearl (south) and Adelaide Street West (north). The aeriel photograph (left) is oriented with north on the bottom and looks south toward Roy Thomson Hall (City of Toronto Property Data Map and <u>www.bing.ca/maps</u>) *Please note: all maps are oriented with north at the top, unless otherwise indicated*






Photos of the property at 100 Simcoe Street (Rolph and Clark Limited Building, showing the 1904 south section and east elevation along Simcoe Street (top), and the 1905 north section adjoining Adelaide Street (bottom) (Heritage Planning, 2020)

TORONTO

Archival Photograph: 100 Simcoe Street, circa 1911: view looking west on Adelaide Street West from Simcoe Street showing the north entrance to Rolph and Clark Limited's complex on the left

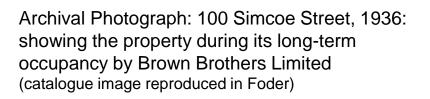
(City of Toronto Archives, Series 372, Item 48)





Archival Photograph: 100 Simcoe Street, 1929: Clark and Rolph Limited's complex with the cornice is shown in this view looking south on Simcoe Street from Richmond Street West (City of Toronto Archives, Series 71, Item 7335)

TORONTO





TORONTO





Archival Photographs: 100 Simcoe Street, 1973: showing the complex following the removal of the cornice and before the addition of the fifth storey (City of Toronto Archives, Fonds 2040, Files 4, 202 and 257)



Archival Photograph: 100 Simcoe Street, 1988: showing the north elevation of the complex on Adelaide Street West after the addition of the complementary fifth storey (Toronto Historical Board)



