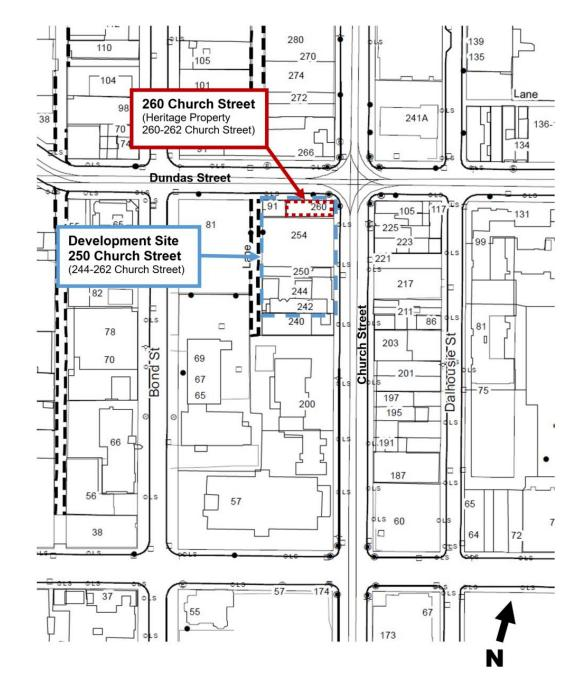


PB22.2

Inclusion on the City of Toronto's Heritage Register, Intention to Designate under Part IV, Section 29 of the Ontario Heritage Act, Alterations to a Heritage Property and Authority to Enter into a Heritage Easement Agreement – 260 Church Street



This location map is for information purposes only; the exact boundaries of the property are not shown.










1971 archival photo of The Sterling Bank at 260 Church St (above left); current photograph of St. Michael's Cathedral (above centre); current photograph of the properties at 60-64 Queen St & 131-135 Church St (above right); and, current photograph of the surviving portion of the Georgian terraces at 191-197 Church St (right).











1981 archival photo of the property at 260 Church Street (above); Current image of the property showing the applied commercial signage and tiling at the first-floor level (right)



Satellite view of the subject property at 260 Church Street. (Google Maps) The arrow marks the location of the site.

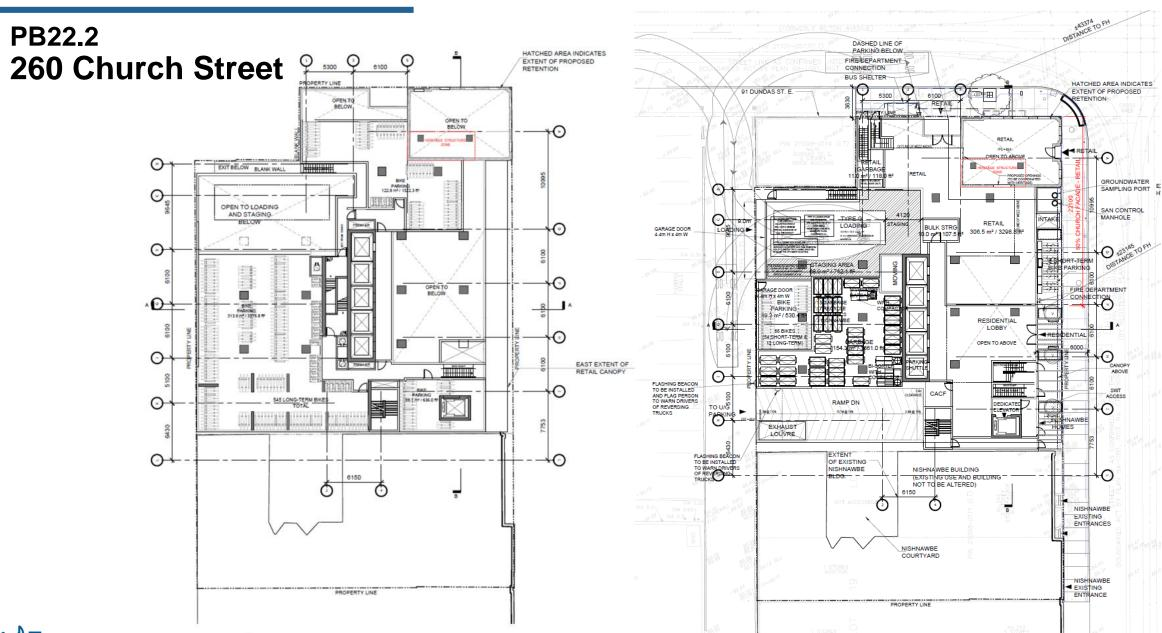




Project Rendering (Looking West along Dundas Street)

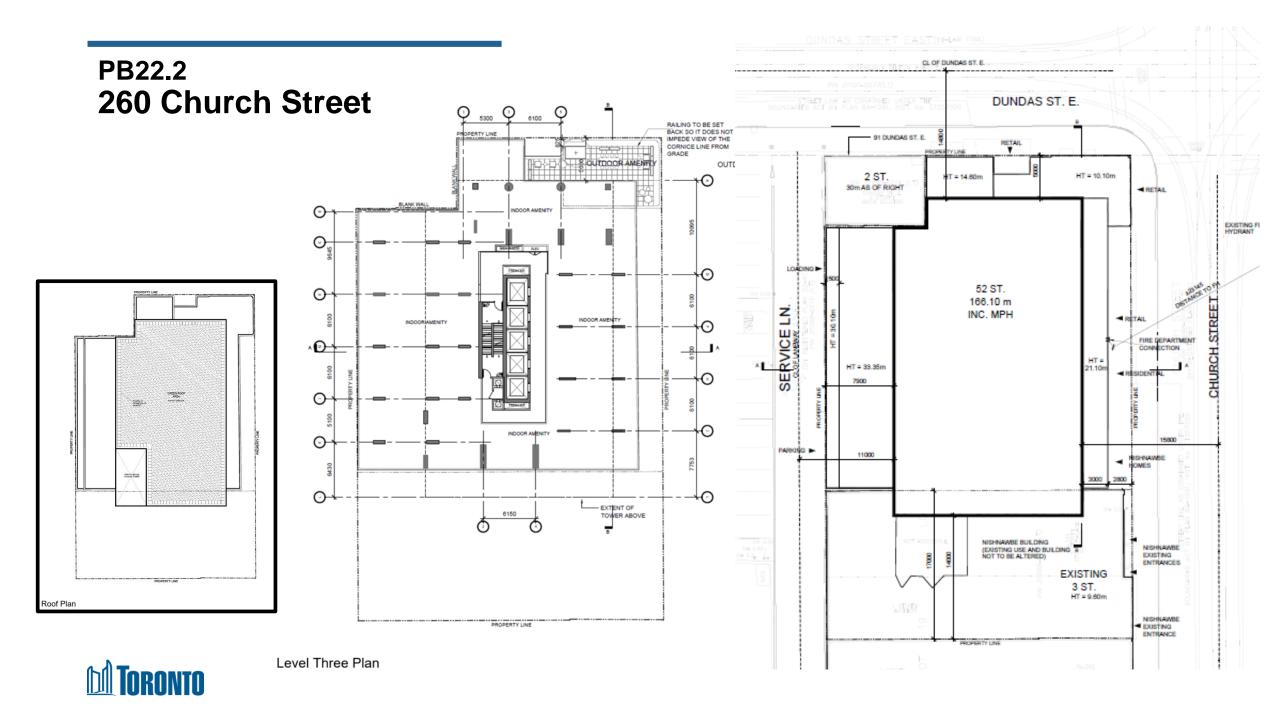








Mezzanine Level Plan





East Elevation - Lower Level Detail



North Elevation Lower Level Detail



Full East Elevation

Full North Elevation

21ST .

15TH 14TH



Architectural Rendering - Looking North up Church Street



Architectural Rendering - Looking South down Church Street





Architectural Rendering - Looking East across Dundas Street



Architectural Rendering - Looking West across Dundas Street





Architectural Rendering - Looking South West across the intersection of Church and Dundas Streets







Architectural Renderings - Original Submission

