

**PB32.2** 

2726 and 2734 Danforth Avenue - Notice of Intention to Designate a Property under Part IV, Section 29 of the Ontario Heritage Act




This location map is for information purposes only; the exact boundaries of the property are not show. The blue box marks the location of the site.



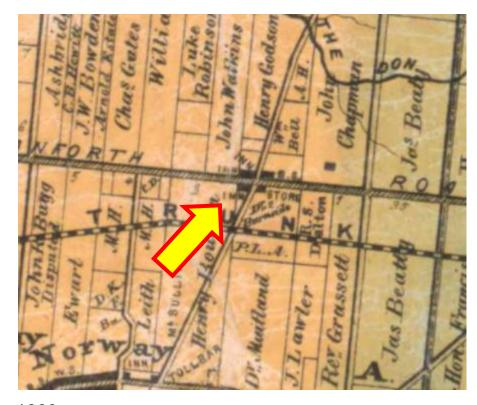




Current photograph showing the principal (south) elevations of the subject properties at 2726 and 2734 Danforth Avenue.







1860

Historical maps showing the location of Dawes & Danforth Rd in the 19<sup>th</sup> century.



1884










Above: current photo of the Little York Hotel Top right: The (Charles) Gates Hotel built c.1858 Bottom right: The Miller Tavern built c.1857






Current photo showing the tongue-and-groove wooden siding and window arrangement on the west elevation at the upper level elevation of the Little York Hotel.



Current photos inside the unfinished basement of the Little York Hotel showing the massive timber support beams with their hand-hewn markings.













Current photos of 2734 Danforth Avenue showing the wooden cornice and decorative corner bracket. Also visible are the two adjacent properties at 2736 and 2740, which were built together with the subject property in c.1886







1920s archival photo (left) and current photo (right) showing an oblique view of the site looking northeast.

