

PB34.3

508 and 510 Church Street - Notice of Intention to Designate a Property under Part IV, Section 29 of the Ontario Heritage Act







This location map is for information purposes only; the exact boundaries of the property are not shown. The arrow marks the location of the site.



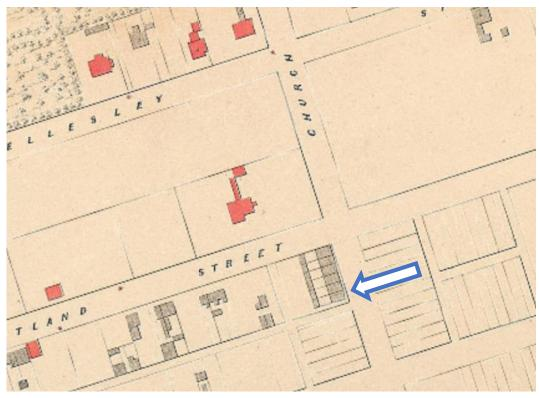


PB34.3 508 & 510 Church Street

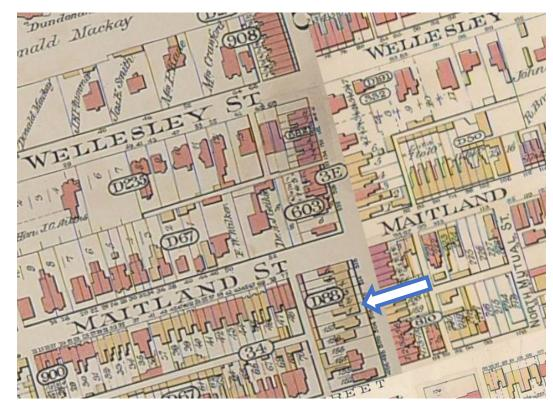








1858 Boulton Atlas of the City of Toronto; location of 508 and 510 Church Street indicated by the arrow.



1889 Goad's Atlas of the City of Toronto; location of 508 and 510 Church Street indicated by the arrow.



Full historic row of six residential buildings at 508-518 Church Street; location of 508 and 510 Church Street indicated by the arrow; image dated to c.1945-1958.







1954 aerial photograph; location of 508 and 510 Church Street indicated by the arrow.



1965 aerial photograph; location of 508 and 510 Church Street indicated by the arrow.





St. Charles Tavern, 484 Yonge Street (Photo by James Salmon. Toronto Public Library.)



508 and 510 Church Street, prior to 2013






Miss Crews and Tangos 2018. (Courtesy of Mitchel Raphael, photographer.)





A memorial on the steps of Crews and Tangos for the iconic drag queen Michelle Ross, 2021. (Courtesy of Mitchel Raphael, photographer.)





PB34.3 508 & 510 Church Street





PB34.3 508 & 510 Church Street







PB34.3 508 & 510 Church Street





PB34.3 508 & 510 Church Street





PB34.3 508 & 510 Church Street



