

### WEST QUEEN WEST HERITAGE CONSERVATION DISTRICT

HCD PLAN VOLUME 2 2024



### **Table of Contents**

### **Appendices**

- A. Definitions (See Volume 1)
- B. Heritage Incentives (See Volume 1)
- C. Index of Contributing Properties
- D. Statements of Contribution
- E. List of Non-Contributing Properties
- F. Transition

City of Toronto, City Planning Division

West Queen West Heritage Conservation District Plan online: https://www.toronto.ca/city-government/planning-development/ heritage-preservation/heritage-conservation-districts-planning-studies/

### C. Index of Contributing Properties

No.	Primary Address	Street Name	Structure Address/ Entrance Address
1.	588	Queen Street West	
2.	592	Queen Street West	
3.	600-602	Queen Street West	
4.	606	Queen Street West	606 A Queen Street West
5.	620	Queen Street West	620 A Queen Street West
6.	626	Queen Street West	
7.	630	Queen Street West	628 Queen Street West
8.	632	Queen Street West	
9.	634	Queen Street West	
10.	636	Queen Street West	
11.	638	Queen Street West	638 A Queen Street West
12.	640	Queen Street West	
13.	644	Queen Street West	
14.	646	Queen Street West	
15.	648	Queen Street West	
16. 650 Queen Street W		Queen Street West	650 A Queen Street West
17. 650 1/2 Que		Queen Street West	
<b>18. 652</b> Que		Queen Street West	2 A Palmerston Avenue
19.	654	Queen Street West	
20.	656	Queen Street West	658 Queen Street West
21.	660	Queen Street West	
22.	662	Queen Street West	
23.	664	Queen Street West	
24.	666	Queen Street West	
25.	668	Queen Street West	668 A Queen Street West
26.	669	Queen Street West	
		Queen Street West	
28.	671	Queen Street West	
29.	672	Queen Street West	
30.			
		Queen Street West	
35.			682 A Queen Street West
36.	684	Queen Street West	
37.	687	Queen Street West	
38.	689	Queen Street West	
39.	691	Queen Street West	

No. Primary Address		Street Name	Structure Address/ Entrance Address
40	40. 692 Queen Street West		
41.	693	Queen Street West	
42.	694	Queen Street West	694 A Queen Street West
43.	695	Queen Street West	
44.	696	Queen Street West	
45.	697	Queen Street West	
46.	698	Queen Street West	
47.	700	Queen Street West	
48.	702	Queen Street West	
49.	703	Queen Street West	
50.	703 A	Queen Street West	
51.	704	Queen Street West	
52.	706	Queen Street West	1 A Manning Avenue 1 Manning Avenue
53.	708	Queen Street West	2 Manning Avenue
54.	710	Queen Street West	710 A Queen Street West
55. 712 Queen Street West			
56.	56. 715 Queen Street W		
57. 717 Queen S		Queen Street West	
58.	719	Queen Street West	
59.	720	Queen Street West	
60.	721	Queen Street West	
61.	722	Queen Street West	
62.	723	Queen Street West	
63.	724	Queen Street West	
64.	726	Queen Street West	
65.	728	Queen Street West	728 A Queen Street West
<b>66.</b> 730		Queen Street West	1 A Claremont Street 1 Claremont Street
67.	732	Queen Street West	734 Queen Street West
68.	735	Queen Street West	
69.	744	Queen Street West	
70.			
		Queen Street West	748 Queen Street West
72.			749 A Queen Street West 749 B Queen Street West
73.	750	Queen Street West	
74.	752	Queen Street West	
75.	753	Queen Street West	755 Queen Street West
76.	754	Queen Street West	754 A Queen Street West
77.	756	Queen Street West	
78.	757	Queen Street West	759 Queen Street West

No.	Primary Address	Street Name	Structure Address/ Entrance Address
79.	758 Queen Street West		
80.	760	Queen Street West	
81.	762	Queen Street West	
82.	764	Queen Street West	
83.	765	Queen Street West	761 Queen Street West
84.	766	Queen Street West	768 A Queen Street West 768 Queen Street West
85.	770	Queen Street West	
86.	775	Queen Street West	773 Queen Street West
87.	777	Queen Street West	
88.	779	Queen Street West	
89.	781	Queen Street West	781 A Queen Street West
90.	783	Queen Street West	
91.	785	Queen Street West	
92.	787	Queen Street West	
93.	789	Queen Street West	
94. 791 Queen Street		Queen Street West	
<b>95. 793</b> Queen		Queen Street West	
<b>96. 795</b> Qu		Queen Street West	
97.	797	Queen Street West	
98.	799	Queen Street West	799 A Queen Street West
99.	801	Queen Street West	
100.	803	Queen Street West	803 A Queen Street West
101.	805	Queen Street West	
102.	807	Queen Street West	
103.	809	Queen Street West	
104.	811	Queen Street West	
105.	5. 813 Queen Street West		813 A Queen Street West
106.	106. 815 Queen Street We		817 Queen Street West
107.	819	Queen Street West	
108.	821	Queen Street West	
109.	109. 823 Queen Street Wes		
110. 827 Queen Street		Queen Street West	
111.	111.831Queen Street Wes		
112.	112.833Queen Street We		
<b>113. 859</b> Queen Stre		Queen Street West	
114.	861	Queen Street West	
115.	863	Queen Street West	
116.	865	Queen Street West	
117.	867	Queen Street West	
118.	869	Queen Street West	

No.	Primary Address	Street Name	Structure Address/
	870	Queen Street West	Entrance Address
119.	872	Queen Street West	
120.			
121.	874	Queen Street West	075 A Outcom Christet Mont
122.	875	Queen Street West	875 A Queen Street West
123.	876	Queen Street West	
124.	877	Queen Street West	879 Queen Street West
125.	878	Queen Street West	880 Queen Street West 880 A Queen Street West 9 Trinity Park Lane
126.	881	Queen Street West	
127.	882	Queen Street West	
128.	883	Queen Street West	
129.	884	Queen Street West	19 Trinity Park Lane
130.	886	Queen Street West	23 Trinity Park Lane
131.	887	Queen Street West	885 Queen Street East
132.	888	Queen Street West	
133.	889	Queen Street West	891 Queen Street West
134.	890	Queen Street West 29 Trinity Park Lane 31 Trinity Park Lane	
135.			33 Trinity Park Lane
136.	893	Queen Street West	
137.	894	Queen Street West	
138.	895	Queen Street West	
139.	900	Queen Street West	906 Queen Street West 910 Queen Street West
140.	905	Queen Street West	
141.	907	Queen Street West	911 Queen Street West
142.	913	Queen Street West	
143.	915	Queen Street West	
144.	144.917Queen Street West		
145.	919	Queen Street West	
146.	920	Queen Street West	
147.	47. 921 Queen Street West		
148.	148.922Queen Street West		
149.	19.   923   Queen Street West		
150.	925	Queen Street West	
151.	927	Queen Street West	
152.	929	Queen Street West	931 Queen Street West
153.	934	Queen Street West	
154.	935	Queen Street West	
155.	936	Queen Street West	
156.	940	Queen Street West	940 A Queen Street West

No.	Primary Address	Street Name	Structure Address/ Entrance Address
157.	942	Queen Street West	
158.	955	Queen Street West	107 A Crawford Street107 B Crawford Street109 A Crawford Street109 B Crawford Street111 Crawford Street111 Crawford Street112 Massey Street114 Massey Street116 Massey Street118 Massey Street120 Massey Street120 Massey Street953 A Queen Street West955 Queen Street West965 Queen Street West969 Queen Street West
159.	960	Queen Street West	
160.	962	Queen Street West	
161.	974	Queen Street West	
162.	978	Queen Street West	
163.	163. 980 Queen Street West		
164.	982	Queen Street West	
165. 984 Queen S		Queen Street West	
166.	986	Queen Street West	
167.	988	Queen Street West	
168.	990	Queen Street West	
169.	992	Queen Street West	
170.	993	Queen Street West	104 Crawford Street
171.	994	Queen Street West	
172.	996	Queen Street West	
173.	998	Queen Street West	
174.	1018	Queen Street West	1020 Queen Street West 1022 Queen Street West
175.	75. 1024 Queen Street West		
176.	1026	Queen Street West	1028 Queen Street West
177.	1030	Queen Street West	5 Brookfield Street
178.	1032	Queen Street West	1034 Queen Street West
179.	179. 1036 Queen Street West		
180.	180.1038Queen Street West		
181.	181.1040Queen Street West		
182.	<b>182. 1042</b> Queen Street West		
183.	<b>183. 1044</b> Queen S		
184.	1046	Queen Street West	
185.	1048	Queen Street West	
186.	1068	Queen Street West	
187.	1070	Queen Street West	

No.	Primary Address	Street Name	Structure Address/ Entrance Address
188.	1072	Queen Street West	
189.	<b>J</b>		1074-1076 Queen Street West 1076 Queen Street West
190.	1075	Queen Street West	
191.	1077	Queen Street West	
192.	1078	Queen Street West	
193.	1079	Queen Street West	
194.	1080	Queen Street West	
195.	1081	Queen Street West	
196.	1082 1/2	Queen Street West	1082 Queen Street West
197.	1083	Queen Street West	
198.	1084	Queen Street West	
199.	1085	Queen Street West	
200.	1086	Queen Street West	
201.	1086 1/2	Queen Street West	
202.	1089	Queen Street West	1087 Queen Street West
203.	1092	Queen Street West	108 Dovercourt Road
204.	1094	Queen Street West	1094 A Queen Street West
205.	1098	Queen Street West	
206.	1100	Queen Street West	
207.	1112	Queen Street West	1112 A Queen Street West
208.	1114	Queen Street West	
209.	1115	Queen Street West	
210.	1116	Queen Street West	
211.	1117	Queen Street West	
212.	1118	Queen Street West	1118 A Queen Street West
213.	1120	Queen Street West	
214.	1122	Queen Street West	101 Lisgar Street (Non-contributing) 1120 A Queen Street West 1122 A Queen Street West
215.	1128	Queen Street West	
216.	1130	Queen Street West	1130 A Queen Street West
217.	217. 1132 Queen Street Wes		1132 A Queen Street West
218.	<b>218</b> . <b>1134</b> Queen Street		
219.	19. 1150 Queen Street West		
220.	<b>220. 1154</b> Queen Street W		2 Beaconsfield Avenue
221.	1156	Queen Street West	
222.	1158	Queen Street West	
223.	1160	Queen Street West	
224.	1162	Queen Street West	
225.	1164	Queen Street West	1164 A Queen Street West
226.	1166	Queen Street West	

No.	Primary Address	Street Name	Structure Address/ Entrance Address	
227.	1168	Queen Street West		
228.	1170	Queen Street West		
229.	1172	Queen Street West		
230.	1174	Queen Street West		
231. 1176 Queen Street W		Queen Street West	1178 Queen Street West 1180 Queen Street West 1182 Queen Street West 1184 Queen Street West	
232.	1186	Queen Street West	1188 Queen Street West	
<b>233. 1190</b> Queen Street We		Queen Street West		
234.1192Queen Street West		Queen Street West		
<b>235. 1194</b> Queen Street		Queen Street West		
<b>236</b> . <b>1196</b> Queen S		Queen Street West		
<b>237. 1198</b> Queen S		Queen Street West		
238.	238.1200Queen Street West		1202 Queen Street West	
239.	1204	Queen Street West	1214 Queen Street West	

### Total:

Contributing Properties:	239
Designated Part IV:	22

### Schedule 1

Statements of Contribution provide a brief description and rationale for how each *contributing property's* demonstrates or supports the character, *cultural heritage values*, and *integrity* of the HCD. They also help to determine how the *policies* and *guidelines* of the HCD Plan apply to each *contributing property*. *Contributing properties* within the District were evaluated according to the criteria listed in Ontario Regulation 9/06 section 3(1):

- i. The properties have design value or physical value because they are rare, unique, representative or early examples of a style, type, expression, material or construction method.
- i. The properties have design value or physical value because they display a high degree of craftsmanship or artistic merit.
- ii. The properties have design value or physical value because they demonstrate a high degree of technical or scientific achievement.
- iii. The properties have historical value or associative value because they have a direct association with a theme, event, belief, person, activity, organization or institution that is significant to a community.
- iv. The properties have historical value or associative value because they yield, or have the potential to yield, information that contributes to an understanding of a community or culture.

- v. The properties have historical value or associative value because they demonstrate or reflect the work or ideas of an architect, artist, builder, designer or theorist who is significant to a community.
- vi. The properties have contextual value because they define, maintain or support the character of the district.
- vii. The properties have contextual value because they are physically, functionally, visually or historically linked to each other.
- viii. The properties have contextual value because they are defined by, planned around or are themselves a landmark.

### NORTH SIDE of the STREET – CONTRIBUTING PROPERTIES



<b>General Information</b>	
Primary Address(es) (Structure or Entrance Address/es)	588 Queen Street West
Typology	Landmark
Architectural Style	Edwardian Classicism
Construction Date	c.1900s

### Statement of Contribution

Located on the northwest corner of Queen Street West and Bathurst Street, the property contains a two-storey building with raised basement that was a former Canadian Bank of Commerce and has since been converted into a community centre.

The property has value for being representative of the Edwardian Classicism architectural style. Notable features of its design include, but are not limited to, its flat roof profile with parapet, expressed cornice, entablature, and triangular pediment detail; decorative brick cladding with stone details and a rusticated stone base; regular rhythm of flat headed window openings with triangular and round arch pediments incorporated into Gibb's Surrounds; stone pilasters and engaged columns with carved capitals; stone cartouches; and a central main entrance with stone surround of a broken pediment with a carving, and a cornice with entablature. Many of these features are carried over onto the property's east façade.

The property is associated through its construction date with the District's Period of Significance, where it historically facilitated, and continues to facilitate, institutional, social, and community activities for the District and surrounding areas.

Contextually, the design, scale, and massing of the property's built form is prominent within the *adjacent* streetscape, which is a key characteristic of a landmark building and contributes to its role as a well-known marker within the District.

Photo	General Information	
	Primary Address(es) (Structure or Entrance Address/es)	592 Queen Street West
	Typology	Main Street Commercial Row
	Architectural Style	Italianate
	Construction Date	c.1870s

### **Statement of Contribution**

Located on the north side of Queen Street West, west of Bathurst Street, the property contains a three-storey building.

The property has value for being representative of the Italianate architectural style. Notable features of its design include, but are not limited to, its flat roof profile with expressed cornice supported by pilasters, decorative brick cladding, regular rhythm of flat headed window openings on its upper storey with decorative surround, terracotta details, stone details, and a street level storefront with intact pilasters.

The property is associated through its construction date and typology as a precursor to the historical development trends that came to define the District's Period of Significance, and therefore it supports the *cultural heritage value* of the District.

Contextually, the property shares a consistent low-rise, fine-grained built form with the other *contributing properties* on the block, where it is important in maintaining and supporting the historic main street character of the District.

12

'hoto	Ge
PO BETHE	Pri (St Add
	Typ Arc
Home Esqly Decor velocité (generales Rendes Residential - Commisercial - Residential - Commisercial - R	

General Information		
Primary Address(es) (Structure or Entrance Address/es)	600-602 Queen Street West	
Typology	Main Street Commercial Block	
Architectural Style	Art Deco	
Construction Date	c.1940s	

Located on the north side of Queen Street West, mid-block between Bathurst and Markham Streets, the property contains a three-storey former theatre building that was known as the Orpheum Theatre and has since been converted to mixed-use.

The property has value for being representative of the Art Deco architectural style. Notable features of its design include, but are not limited to, its flat roof profile, decorative brick cladding, stepped walls, regular rhythm of flat headed window openings, projecting marquee sign, and street level storefront.

The property is associated with the District's *cultural heritage value* due to its typology, which historically facilitated social and community activities for the District and surrounding areas.

Contextually, the property shares a consistent low-rise, fine-grained built form with the other *contributing properties* on the block, where it is important in maintaining and supporting the historic main street character of the District.

Photo	General Information	
	Primary Address(es) (Structure or Entrance Address/es)	606 Queen Street West (606A Queen Street West)
	Typology	Main Street Commercial Row
	Architectural Style	19th/20th Century Vernacular
AllS on Queen 416-603-688	Construction Date	c.1910s

### Statement of Contribution

Located on the north side of Queen Street West, mid-block between Bathurst and Markham Streets, the property contains a two-storey building.

The property has value for its vernacular architectural style, which reflects local design trends for commercial buildings in the late 19th and early 20th centuries within the District. Notable features of its design include, but are not limited to, its flat roof profile with parapet and pilasters, brick cladding, oriel window, and street level storefront.

The property is associated through its construction date and typology with the District's Period of Significance.

Contextually, the property shares a consistent low-rise, fine-grained built form with the other *contributing properties* on the block, where it is important in maintaining and supporting the historic main street character of the District.



General Information	
Primary Address/es (Structure or Entrance Address/es)	620 Queen Street West (620A Queen Street West)
Typology	Main Street Commercial Row
Architectural Style	Italianate
Construction Date	c.1890s

### Statement of Contribution

Located on the north side of Queen Street West, west of Markham Street, the property contains a two-storey building.

The property has value for being representative of the Italianate architectural style. Notable features of its design include, but are not limited to, its flat roof profile with cornice supported by brackets and pilasters, decorative brick cladding including molded stringcourses, segmental arch window openings with hoodmoulds and sills, and a street level storefront with intact cornice.

The property is associated through its construction date and typology with the District's Period of Significance.

Contextually, the property's low-rise, fine-grained built form contributes to an historic *streetwall* between Markham Street and Palmerston Avenue. As a result, the property maintains and supports the historic main street character of the District.


Photo	General Information	
	Primary Address(es) (Structure or Entrance Address/es)	626 Queen Street West
	Typology	Main Street Commercial Row
MELLO .	Architectural Style	Italianate
SUSHI SUSHI	Construction Date	c.1880s
Statement of Contribution		

Located on the north side of Queen Street West, mid-block between Markham Street and Palmerston Avenue, the property contains a two-storey building.

The property has value for being representative of the Italianate architectural style. Notable features of its design include, but are not limited to, its flat roof profile with cornice and brackets, brick cladding, segmental arch window opening with brick voussoirs, and a street level storefront.

The property is associated through its construction date and typology with the District's Period of Significance.

Contextually, the property's low-rise, fine-grained built form contributes to an historic *streetwall* between Markham Street and Palmerston Avenue. As a result, the property maintains and supports the historic main street character of the District.



General Information	
Primary Address(es) (Structure or Entrance Address/es)	630 Queen Street West (628 Queen Street West)
Typology	Main Street Commercial Block
Architectural Style	19th/20th Century Vernacular
Construction Date	c.1880s

Located on the north side of Queen Street West, mid-block between Markham Street and Palmerston Avenue, the property contains a three-storey building.

The property has value for its vernacular architectural style, which reflects local design trends for commercial buildings in the late 19th and early 20th centuries within the District. Notable features of its design include, but are not limited to, its gable roof profile, regular rhythm of flat headed window openings with hoodmoulds, and street level storefronts.

The property is associated through its construction date and typology with the District's Period of Significance.

Contextually, the property's low-rise, fine-grained built form contributes to an historic streetwall between Markham Street and Palmerston Avenue. As a result, the property maintains and supports the historic main street character of the District.

Photo	General Information	General Information	
	Primary Address(es) (Structure or Entrance Address/es)	632 Queen Street West	
	Typology	Main Street Commercial Row	
	Architectural Style	Italianate	
	Construction Date	c.1880s	
Statement of Contribution			

Located on the north side of Queen Street West, mid-block between Markham Street and Palmerston Avenue, the property contains a two-storey building.

The property has value for being representative of the Italianate architectural style. Notable features of its design include, but are not limited to, its flat roof profile with cornice and brackets, regular rhythm of flat headed window openings, and street level storefront.

The property is associated through its construction date and typology with the District's Period of Significance.

Contextually, the property's low-rise, fine-grained built form contributes to an historic streetwall between Markham Street and Palmerston Avenue. As a result, the property maintains and supports the historic main street character of the District.

# Photo General Information Image: protocol of the street weak of th

### **Statement of Contribution**

Located on the north side of Queen Street West, mid-block between Markham Street and Palmerston Avenue, the two properties contain a pair of two-and-a-half-storey buildings.

The properties have value for being representative of the Second Empire architectural style. Notable features of their design include, but are not limited to, their shared mansard roof profile with round arch dormer windows, brackets under the eaves, decorative brick cladding including quoins, regular rhythm of round arch windows with brick voussoirs and keystones, and street level storefronts.

The properties are associated through their construction date and typology with the District's Period of Significance.

Contextually, the properties' low-rise, fine-grained built forms contribute to an historic *streetwall* between Markham Street and Palmerston Avenue. As a result, the properties maintain and support the historic main street character of the District.

Photo	<b>General Information</b>	
	Primary Address/es (Structure or Entrance Address/es)	638 Queen Street West (638A Queen Street West)
	Typology	Main Street Commercial Row
	Architectural Style	Second Empire
	Construction Date	c.1880s

### **Statement of Contribution**

Located on the north side of Queen Street West, mid-block between Markham Street and Palmerston Avenue, the property contains a two-and-a-half-storey building.

The property has value for being representative of the Second Empire architectural style. Notable features of its design include, but are not limited to, its mansard roof profile with round arch dormer windows, brackets under the eaves, decorative polychromatic brick cladding including quoins, regular rhythm of segmental arch windows with brick voussoirs, and a street level storefront.

The property is associated through its construction date and typology with the District's Period of Significance.

Contextually, the property's low-rise, fine-grained built form contributes to an historic *streetwall* between Markham Street and Palmerston Avenue. As a result, the property maintains and supports the historic main street character of the District.

CITY OF TORONTO NOVEMBER 2024

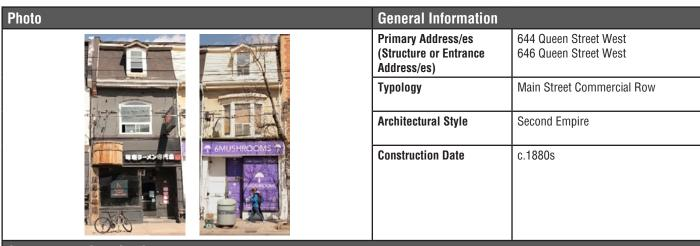
Photo	General Information	
	Primary Address/es (Structure or Entrance Address/es)	640 Queen Street West
	Typology	Main Street Commercial Row
	Architectural Style	Second Empire
	Construction Date	c.1880s

Located on the north side of Queen Street West, mid-block between Markham Street and Palmerston Avenue, the property contains a two-and-a-half-storey building.

The property has value for being representative of the Second Empire architectural style. Notable features of its design include, but are not limited to, its mansard roof profile with dormer window, decorative brick cladding, centered flat headed window opening, and street level storefront with intact cornice detail.

The property is associated through its construction date and typology with the District's Period of Significance.

Contextually, the property's low-rise, fine-grained built form contributes to an historic *streetwall* between Markham Street and Palmerston Avenue. As a result, the property maintains and supports the historic main street character of the District.



### **Statement of Contribution**

Located on the north side of Queen Street West, mid-block between Markham Street and Palmerston Avenue, the two properties contain a pair of two-and-a-half-storey buildings that have both been over-clad.

The properties have value for being representative of the Second Empire architectural style. Notable features of their design include, but are not limited to, their shared mansard roof profile with dormer windows, regular rhythm of centered window openings, and street level storefronts.

The properties are associated through their construction date and typology with the District's Period of Significance.

Contextually, the properties' low-rise, fine-grained built forms contribute to an historic *streetwall* between Markham Street and Palmerston Avenue. As a result, the properties maintain and support the historic main street character of the District.



<b>General Information</b>	
Primary Address/es (Structure or Entrance Address/es)	648 Queen Street West 650 Queen Street West (650A Queen Street West)
Typology	Main Street Commercial Row
Architectural Style	Second Empire
Construction Date	c.1890s

### **Statement of Contribution**

Located on the north side of Queen Street West, east of Palmerston Avenue, the two properties contain a two-storey, semi-detached building.

The properties have value for being representative of the Second Empire architectural style. Notable features of their design include, but are not limited to, their shared mansard roof profile with round arch dormer windows, brackets under the eaves, regular rhythm of flat headed window openings, and a street level storefront with intact cornice detail.

The properties are associated through their construction date and typology with the District's Period of Significance.

Contextually, the properties' low-rise, fine-grained built forms contribute to an historic *streetwall* between Markham Street and Palmerston Avenue. As a result, the properties maintain and support the historic main street character of the District.



General Information		
Primary Address/es (Structure or Entrance Address/es)	650 ½ Queen Street West	
Typology	Main Street Commercial Block	
Architectural Style	19th/20th Century Vernacular	
Construction Date	c.1890s	

### **Statement of Contribution**

Located on the northeast corner of Queen Street West and Palmerstone Avenue, the property contains a three-storey former hotel building with a two-and-a-half-storey rear *addition*.

The property has value for its vernacular architectural style, which reflects local design trends for commercial buildings in the late 19th and early 20th centuries within the District. Notable features of its design include, but are not limited to, its flat roof profile with brackets under the eaves, mansard roof profile at the rear *addition* with dormer windows, regular rhythm of segmental arch windows, sign that reads 'Heartbreak Hotel,' and a street level storefront. Many of these features are carried over onto the property's west façade.

The property is associated through its construction date and typology with the District's Period of Significance.

Contextually, the property's low-rise, fine-grained built form contributes to an historic *streetwall* between Markham Street and Palmerston Avenue. As a result, the property maintains and supports the historic main street character of the District.

Photo	General Information	
	Primary Address/es (Structure or Entrance Address/es)	<ul> <li>652 Queen Street West (2A Palmerston Avenue)</li> <li>654 Queen Street West</li> <li>656 Queen Street West (658 Queen Street West)</li> <li>660 Queen Street West</li> <li>662 Queen Street West</li> <li>664 Queen Street West</li> <li>666 Queen Street West</li> <li>668 Queen Street West (668A</li> <li>Queen Street West)</li> <li>670 Queen Street West</li> <li>672 Queen Street West</li> </ul>
	Typology	Main Street Commercial Block
	Architectural Style	Italianate
	Construction Date	1891
	Heritage Status	Designated Part IV
Statement of Contribution		

Located on the north side of Queen Street West, the ten properties contain a large, three to three-and-a-half-storey building designed as a cohesive block, spanning from the northwest corner of Palmerstone Avenue to mid-block between Euclid Avenue.

The properties have value for being representative of the Italianate architectural style. Notable features of their design include, but are not limited to, their shared flat roof profile with parapet and expressed cornice; decorative brick cladding including pilasters and molded stringcourses, and voussoirs; second storey cornice; regular rhythm of flat and segmental arch window openings; stone sills, lintels, capitals, and keystones; and storefronts at street level, as well as Historic Storefronts at 662 and 670 Queen Street West (see Schedule 2). Additionally, 652 Queen Street West is accentuated by a corner tower with flat roof and expressed cornice that emphasises its corner lot placement, where many of the aforementioned design elements continue onto its east façade.

The properties are associated through their construction date and typology with the District's Period of Significance.

Contextually, the properties' low-rise, fine-grained built forms contribute to a consistent historic *streetwall* between Palmerston and Euclid Avenues. The consistency of the *streetwall* is further accentuated by nature of their typology. As a result, the properties maintain and support the historic main street character of the District.

Photo	<b>General Information</b>	
	Primary Address/es (Structure or Entrance Address/es)	676 Queen Street West 678 Queen Street West 680 Queen Street West 682 Queen Street West (682A Queen Street West) 684 Queen Street West
	Typology	Main Street Commercial Row
	Architectural Style	Second Empire
	Construction Date	c.1880s

Located on the northeast corner of Queen Street West and Euclid Avenue, the five properties contain a row of two-and-a-half-storey buildings.

The properties have value for being representative of the Second Empire architectural style. Notable features of their design include, but are not limited to, their shared mansard roof profile with dormer windows, decorative brick cladding, regular rhythm of segmental arch window openings with voussoirs and keystones, and street level storefronts. Many of these features are carried over onto the west façade of 684 Queen Street West. Additionally, 676 Queen Street West retains its brackets under the eaves and visible polychromatic brick designs.

The properties are associated through their construction date and typology with the District's Period of Significance.

Contextually, the properties' low-rise, fine-grained built forms contribute to a consistent historic *streetwall* between Palmerston and Euclid Avenues, where 684 Queen Street West anchors the T-intersection. As a result, the properties maintain and support the historic main street character of the District.

Photo	General Information	
	Primary Address/es (Structure or Entrance Address/es)	692 Queen Street West
	Typology	Main Street Commercial Row
	Architectural Style	19th/20th Century Vernacular
	Construction Date	c.1880s
Statement of Contribution		•

Located on the north side of Queen Street West, west of Euclid Avenue, the property contains a two-storey building.

The property has value for its vernacular architectural style, which reflects local design trends for commercial buildings in the late 19th and early 20th centuries within the District. Notable features of its design include, but are not limited to, its gable roof profile, regular rhythm of flat headed window openings, and a street level storefront.

The property is associated through its construction date and typology with the District's Period of Significance.

Contextually, the property's low-rise, fine-grained built form contributes to a consistent historic *streetwall* between Euclid Avenue and Manning Street. As a result, the property maintains and supports the historic main street character of the District.

20

oto		
-		
THE LATEST BOOOP	A AUNTERALIAN	
0-2-00		-1

General Information	
Primary Address/es (Structure or Entrance Address/es)	694 Queen Street West 696 Queen Street West 698 Queen Street West 700 Queen Street West
Typology	Main Street Commercial Row
Architectural Style	Italianate
Construction Date	c.1880s

Located on the north side of Queen Street West, mid-block between Euclid and Manning Avenues, the four properties contain a row of threestorey buildings.

The properties have value for being representative of the Italianate architectural style. Notable features of their design include, but are not limited to, their shared flat roof profile, decorative brick cladding including molded stringcourses, pilasters, regular rhythm of segmental arch window openings with brick voussoirs and prominent keystones, and street level storefronts.

The properties are associated through their construction date and typology with the District's Period of Significance.

Contextually, the properties' low-rise, fine-grained built forms contribute to a consistent historic *streetwall* between Euclid and Manning Avenues. As a result, the properties maintain and support the historic main street character of the District.

### Photo



Ĩ	
General Information	
Primary Address/es (Structure or Entrance Address/es)	702 Queen Street West 704 Queen Street West 706 Queen Street West (1A Manning Avenue and 1 Manning Avenue)
Typology	Main Street Commercial Row
Architectural Style	Second Empire
Construction Date	c.1880s

### Statement of Contribution

Located on the northeast corner of Queen Street West and Manning Avenue, the three properties contain a row of two-and-a-half-storey buildings.

The properties have value for being representative of the Second Empire architectural style. Notable features of their design include, but are not limited to, their shared mansard roof profile with dormer windows, decorative brick cladding, regular rhythm of rectangular window openings with rounded corners and brick voussoirs, and street level storefronts. Additionally, the property at 706 Queen Street West has an Historic Store-front (see Schedule 2), and design features that extend to its west façade including segmental arch window openings with brick voussoirs and its mansard roofline with dormers.

The properties are associated through their construction date and typology with the District's Period of Significance.

Contextually, the properties' low-rise, fine-grained built forms contribute to a consistent historic *streetwall* between Euclid and Manning Avenues, where 706 Queen Street West anchors the T-intersection. As a result, the properties maintain and support the historic main street character of the District.



<b>General Information</b>	
Primary Address/es (Structure or Entrance Address/es)	708 Queen Street West (2 Manning Avenue)
Typology	Main Street Commercial Block
Architectural Style	Italianate
Construction Date	c.1890s

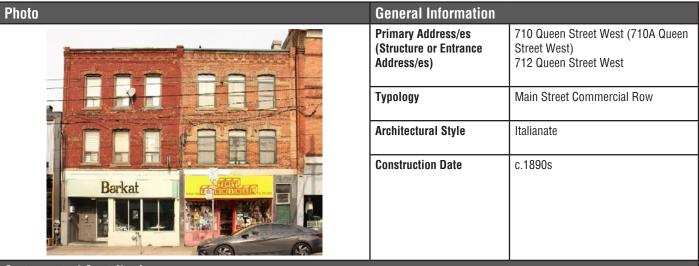
### Statement of Contribution

Located on the northwest corner of Queen Street West and Manning Avenue, the property contains a three-storey building.

The property has value for being representative of the Italianate architectural style. Notable features of its design include, but are not limited to, its flat roof profile with expressed cornice supported by brackets and pilasters, decorative brick cladding, regular rhythm of pointed arch window openings with brick voussoirs, hoodmoulds, and decorative sills that extend to its east façade, and a street level storefront.

The property is associated through its construction date and typology with the District's Period of Significance.

Contextually, the property's low-rise, fine-grained built form contributes to a consistent historic *streetwall* between Manning Avenue and Claremont Street, where it anchors the T-intersection. As a result, the property maintains and supports the historic main street character of the District.



### **Statement of Contribution**

Located on the north side of Queen Street West, west of Manning Avenue, the two properties contain a pair of three-storey buildings.

The properties have value for being representative of the Italianate architectural style. Notable features of their design include, but are not limited to, their shared flat roof profile, decorative brick cladding including pilasters, regular rhythm of segmental arch window openings with brick voussoirs, prominent keystones, and hoodmoulds, decorative sills, and street level storefronts.

The properties are associated through their construction date and typology with the District's Period of Significance.

Contextually, the properties' low-rise, fine-grained built forms contribute to a consistent historic *streetwall* between Manning Avenue and Claremont Street. As a result, the properties maintain and support the historic main street character of the District.



<b>General Information</b>	
Primary Address/es (Structure or Entrance Address/es)	720 Queen Street West 722 Queen Street West 724 Queen Street West
Typology	Main Street Commercial Block
Architectural Style	19th/20th Century Vernacular
Construction Date	c.1880s

### **Statement of Contribution**

Located on the north of Queen Street West, mid-block between Manning Avenue and Claremont Street, the three properties contain a two-storey building block.

The properties have value for their vernacular architectural style, which reflects local design trends for commercial buildings in the late 19th and early 20th centuries within the District. Notable features of their design include, but are not limited to, their shared flat roof profile with stepped parapet, brick cladding, segmental arch window openings, and street level storefronts.

The properties are associated through their construction date and typology with the District's Period of Significance.

Contextually, the properties' low-rise, fine-grained built forms contribute to a consistent historic streetwall between Manning Avenue and Claremont Street. As a result, the properties maintain and support the historic main street character of the District.

# Photo

General Information	
Primary Address/es (Structure or Entrance Address/es)	726 Queen Street West 728 Queen Street West (728A Queen Street West)
Typology	Main Street Commercial Row
Architectural Style	Italianate
Construction Date	c.1880s


### Statement of Contribution

Located on the north side of Queen Street West, east of Claremont Street, the two properties contain a pair of three-storey buildings.

The properties have value for being representative of the Italianate architectural style. Notable features of their design include, but are not limited to, their shared flat roof profile with cornices; decorative brick cladding including recessed bays; regular rhythm of segmental arch window openings with brick voussoirs, keystones, and stone sills; and street level storefronts.

The properties are associated through their construction date and typology with the District's Period of Significance.

Contextually, the properties' low-rise, fine-grained built forms contribute to a consistent historic streetwall between Manning Avenue and Claremont Street. As a result, the properties maintain and support the historic main street character of the District.



<b>General Information</b>	
Primary Address/es (Structure or Entrance Address/es)	730 Queen Street West (1A Clare- mont Street and 1 Claremont Street)
Typology	Main Street Commercial Row
Architectural Style	Second Empire
Construction Date	c.1880s

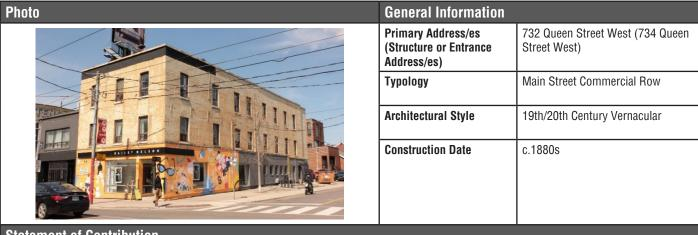
### **Statement of Contribution**

Located on the northeast corner of Queen Street West and Claremont Street, the property contains a two-and-a-half-storey building.

The property has value for being representative of the Second Empire architectural style. Notable features of its design include, but are not limited to, its mansard roof profile with dormer windows and brackets under the eaves, decorative brick cladding, regular rhythm of segmental arch window openings, and a street level storefront. Many of these features are carried over onto the property's west façade.

The property is associated through its construction date and typology with the District's Period of Significance.

Contextually, the property's low-rise, fine-grained built form contributes to a consistent historic *streetwall* between Manning Avenue and Claremont Street, where it anchors the T-intersection. As a result, the property maintains and supports the historic main street character of the District.



### Statement of Contribution

Located on the northwest corner of Queen Street West and Claremont Street, the property contains a three-storey main building with an *adjacent* two-storey building that abuts it to the west and is a *non-contributing* structure.

The property has value for its vernacular architectural style, which reflects local design trends for commercial buildings in the late 19th and early 20th centuries within the District. Notable features of its design include, but are not limited to, its flat roof profile, brick cladding and soldier course detail near the roof profile, regular rhythm of segmental arch and flat headed window openings with soldier course brick voussoirs, and street level storefront. Many of these features are carried over onto the property's east façade.

The property is associated through its construction date and typology with the District's Period of Significance.

Contextually, the property's low-rise, fine-grained built form contributes to a consistent historic *streetwall* between Claremont Street and Bellwoods Avenue, where it anchors the T-intersection. As a result, the property maintains and supports the historic main street character of the District.

CITY OF TORONTO NOVEMBER 2024



General Informati	on
Primary Address/es (Structure or Entrance Address/es)	744 Queen Street West 746 Queen Street West (748 Queen Street West) 750 Queen Street West
Typology	Main Street Commercial Block
Architectural Style	Second Empire
Construction Date	c.1880s

Located on the north side of Queen Street West, mid-block between Claremont Street and Bellwoods Avenue, the three properties contain a twoand-a-half-storey building block.

The properties have value for being representative of the Second Empire architectural style. Notable features of their design include, but are not limited to, their shared mansard roof profile, decorative brick cladding, regular rhythm of flat headed window openings with a mix of hoodmoulds and round relieving arches with prominent keystones, molded stringcourses, and street level storefronts. Additionally, 750 Queen Street West retains its triangular dormer window with bargeboards.

The properties are associated through their construction date and typology with the District's Period of Significance.

Contextually, the properties' low-rise, fine-grained built forms contribute to a consistent historic *streetwall* Claremont Street and Bellwoods Avenue. As a result, the properties maintain and support the historic main street character of the District.



<b>General Information</b>	
Primary Address/es (Structure or Entrance Address/es)	752 Queen Street West 754 Queen Street West (754A Queen Street West)
Typology	Main Street Commercial Row
Architectural Style	19th/20th Century Vernacular
Construction Date	c.1880s

### **Statement of Contribution**

Located on the north side of Queen Street West, mid-block between Claremont Street and Bellwoods Avenue, the two properties contain a pair of two-storey buildings.

The properties have value for their vernacular architectural style, which reflects local design trends for commercial buildings in the late 19th and early 20th centuries within the District. Notable features of their design include, but are not limited to, their shared gable roof profile, regular rhythm of window openings, and street level storefronts.

The properties are associated through their construction date and typology with the District's Period of Significance.

Contextually, the properties' low-rise, fine-grained built forms contribute to a consistent historic *streetwall* between Claremont Street and Bellwoods Avenue. As a result, the properties maintain and support the historic main street character of the District.



General Information	
Primary Address/es (Structure or Entrance Address/es)	756 Queen Street West 758 Queen Street West
Typology	Main Street Commercial Row
Architectural Style	Second Empire
Construction Date	c.1880s


### Statement of Contribution

Located on the north side of Queen Street West, mid-block between Claremont Street and Bellwoods Avenue, the two properties contain a pair of two-and-a-half-storey buildings.

The properties have value for being representative of the Second Empire architectural style. Notable features of their design include, but are not limited to, their shared mansard roof profile, triangular dormer windows with bargeboards, brackets under the eaves, decorative brick cladding, regular rhythm of flat headed window openings with rounded corners, brick voussoirs and keystones, decorative sills with recessed panels beneath, and street level storefronts including an intact cornice and pilasters on the storefront at 758 Queen Street West.

The properties are associated through their construction date and typology with the District's Period of Significance.

Contextually, the properties' low-rise, fine-grained built forms contribute to a consistent historic *streetwall* between Claremont Street and Bellwoods Avenue. As a result, the properties maintain and support the historic main street character of the District.



General Information	
Primary Address/es (Structure or Entrance Address/es)	760 Queen Street West 762 Queen Street West 764 Queen Street West
Typology	Main Street Commercial Row
Architectural Style	Edwardian Classicism
Construction Date	c.1880s

### Statement of Contribution

Located on the north side of Queen Street West, east of Bellwoods Avenue, the three properties contain a row of three-storey buildings.

The properties have value for being representative of the Edwardian Classicism architectural style. Notable features of their design include, but are not limited to, their shared flat roof profile with cornice and brackets, brick cladding, regular rhythm of window openings with jack arch lintels, stone sills, and street level storefronts.

The properties are associated through their construction date and typology with the District's Period of Significance.

Contextually, the properties' low-rise, fine-grained built forms contribute to a consistent historic *streetwall* between Claremont Street and Bellwoods Avenue. As a result, the properties maintain and support the historic main street character of the District.



General Information	
Primary Address/es (Structure or Entrance Address/es)	766 Queen Street West (768A Queen Street West and 768 Queen Street West)
Typology	Main Street Commercial Row
Architectural Style	19th/20th Century Vernacular
Construction Date	c.1880s

### **Statement of Contribution**

Located on the northeast corner of Queen Street West and Bellwoods Avenue, the property contains a two-storey building that has been overclad.

The property has value for its vernacular architectural style, which reflects local design trends for commercial buildings in the late 19th and early 20th centuries within the District. Notable features of its design include, but are not limited to, its gable roof profile that is also visible from the property's west façade, regular rhythm of window openings, and street level storefront.

The property is associated through its construction date and typology with the District's Period of Significance.

Contextually, the property's low-rise, fine-grained built form contributes to a consistent historic *streetwall* between Claremont Street and Bellwoods Avenue, where it anchors the T-intersection. As a result, the property maintains and supports the historic main street character of the District.

## Photo General Information Image: primary Address/es (Structure or Entrance Address/es) 770 Queen Street West Typology Landmark Architectural Style Gothic Revival Construction Date c.1910s

Located on the northwest corner of Queen Street West and Bellwoods Avenue, the property contains a three-storey church building with raised basement, known as the St. Nicholas Ukrainian Catholic Church (formerly the Dale Presbyterian Church).

The property has value for being representative of the Gothic Revival architectural style, designed by the architect Herbert G. Paull. Notable features of its design include, but are not limited to, its gable roof profile with gabled end parapets; monumental square symmetrical massing anchored by squared, flat roof towers at each corner; decorative brick cladding with stone details including hoodmoulds and stringcourses; rusticated stone base; mix of pointed arch window openings with stone voussoirs and flat headed window openings with stone lintels; trefoil mullion patterns; stained glass glazing; buttresses; entrances located on each tower with triangular pediments; and a pointed arch opening for the main entrance.

The property is associated through its construction date with the District's Period of Significance, where it historically facilitated, and continues to facilitate, institutional, social, and community activities for the District and surrounding areas.

Contextually, the design, scale, and massing of the property's built form is prominent within the *adjacent* streetscape, which is a key characteristic of a landmark building and contributes to its role as a well-known marker within the District.

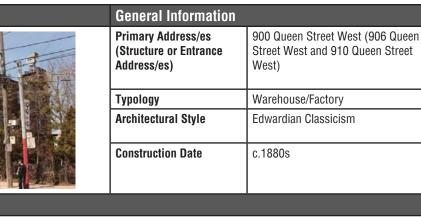
Photo	General Information	
	Primary Address/es (Structure or Entrance Address/es)	<ul> <li>870 Queen Street West</li> <li>872 Queen Street West</li> <li>874 Queen Street West</li> <li>876 Queen Street West</li> <li>878 Queen Street West (880 Queen</li> <li>Street West, 880A Queen Street</li> <li>West, and 9 Trinity Park Lane)</li> <li>882 Queen Street West</li> <li>884 Queen Street West (19 Trinity</li> <li>Park Lane)</li> <li>886 Queen Street West (23 Trinity</li> <li>Park Lane)</li> <li>888 Queen Street West (29 Trinity</li> <li>Park Lane and 31 Trinity Park Lane)</li> <li>892 Queen Street West (33 Trinity</li> <li>Park Lane)</li> <li>894 Queen Street West</li> </ul>
	Typology	Main Street Commercial Block
	Architectural Style	Italianate
	Construction Date	c.1880s

Located on the north side of Queen Street West, the twelve properties contain a three-storey building that spans the entire block from Trinity Bellwoods Park to Crawford Street.

The properties have value for being representative of the Italianate architectural style. Notable features of their design include, but are not limited to, their shared flat roof profile with parapet; decorative brick cladding including pilasters, hoodmoulds, and molded stringcourses; regular rhythm of flat headed and segmental arch window openings and brick voussoirs, and street level storefronts with intact cornices and pilasters, and an Historic Storefront at 876 Queen Street West (see Schedule 2). Additionally, 894 Queen Street West retains an expressed cornice, chamfered corner, and a two-storey rear *addition* of *compatible* design.

The properties are associated through their construction date and typology with the District's Period of Significance.

Contextually, the properties' low-rise, fine-grained built forms contribute to a consistent historic *streetwall* Trinity Bellwoods Park and Crawford Street, where the consistency of the *streetwall* is further accentuated by nature of their typology. As a result, the properties maintain and support the historic main street character of the District.



Located on the northwest corner of Queen Street West and Crawford Street, the property contains a three-storey, former warehouse/factory building with raised basement that has been converted into a multi-unit residential building.

The property has value for being representative of the Edwardian Classicism architectural style. Notable features of its design include, but are not limited to, its flat roof profile, brick cladding with stone courses, regular rhythm of flat headed window openings on its Queen Street West facing façade, and a mix of segmental arch window openings with brick voussoirs on its east façade.

The property is associated through its construction date and typology with the District's Period of Significance and historic large-scale manufacturing uses.

As a result, the property is important in maintaining and supporting the historic main street character of the District.

Photo

Photo



<b>General Information</b>	
Primary Address/es (Structure or Entrance Address/es)	920 Queen Street West 922 Queen Street West
Typology	Main Street Commercial Row
Architectural Style	19th/20th Century Vernacular
Construction Date	c.1880s

### **Statement of Contribution**

Located on the north side of Queen Street West, mid-block between Crawford and Shaw Streets, the two properties contain a two-storey, semidetached building that has been over-clad.

The properties have value for their vernacular architectural style, which reflects local design trends for commercial buildings in the late 19th and early 20th centuries within the District. Notable features of their design include, but are not limited to, their shared gable roof profile, regular rhythm of window openings, and street level storefronts.

The properties are associated through their construction date and typology with the District's Period of Significance.

Contextually, the properties share a consistent low-rise, fine-grained built form with the other *contributing properties* on the block, where they are important in maintaining and supporting the historic main street character of the District.



<b>General Information</b>	
Primary Address/es (Structure or Entrance Address/es)	934 Queen Street West 936 Queen Street West
Typology	Main Street Commercial Row
Architectural Style	19th/20th Century Vernacular
Construction Date	c.1900s

### **Statement of Contribution**

Located on the northeast corner of Queen Street West and Shaw Street, the two properties contain a pair of two-storey buildings.

The properties have value for their vernacular architectural style, which reflects local design trends for commercial buildings in the late 19th and early 20th centuries within the District. Notable features of their design include, but are not limited to, their shared flat roof profile, decorative brick cladding, regular rhythm of segmental arch window openings with brick voussoirs, and street level storefronts. Many of these features are carried over onto the west façade of 936 Queen Street West.

The properties are associated through their construction date and typology with the District's Period of Significance.

Contextually, the properties share a consistent low-rise, fine-grained built form with the other *contributing properties* on the block, where they are important in maintaining and supporting the historic main street character of the District.

### Photo



General Information	
Primary Address/es (Structure or Entrance Address/es)	940 Queen Street West (940A Queen Street West)
Typology	Main Street Commercial Row
Architectural Style	Second Empire
Construction Date	c.1890s

### **Statement of Contribution**

Located on the north side of Queen Street West, west of Shaw Street, the property contains a two-and-a-half-storey building.

The property has value for being representative of the Second Empire architectural style. Notable features of its design include, but are not limited to, its mansard roof profile with dormer windows with bargeboards, brackets under the eaves, brick cladding, and a street level storefront.

The property is associated through its construction date and typology with the District's Period of Significance.

Contextually, the property shares a consistent low-rise, fine-grained built form with the other *contributing properties* on the block, where it is important in maintaining and supporting the historic main street character of the District.

30

Primary Address/es	942 Queen
(Structure or Entrance Address/es)	
Typology	Main Street
Architectural Style	Edwardian
Construction Date	c.1890s
	Typology Architectural Style


Primary Address/es (Structure or Entrance Address/es)	942 Queen Street West
Typology	Main Street Commercial Row
Architectural Style	Edwardian Classicism
Construction Date	c.1890s

Located on the north side of Queen Street West, west of Shaw Street, the property contains a three-storey building.

The property has value for being representative of the Edwardian Classicism architectural style. Notable features of its design include, but are not limited to, its flat roof profile with parapet, triangular pediment, and cornice details supported by pilasters, its double-height, canted bay windows, and its street level storefront.

The property is associated through its construction date and typology with the District's Period of Significance.

Contextually, the property shares a consistent low-rise, fine-grained built form with the other contributing properties on the block, where it is important in maintaining and supporting the historic main street character of the District.



### **Statement of Contribution**

Located on the north side of Queen Street West, mid-block between Shaw and Givins Streets, the two properties contain a pair of three-storey buildings.

The properties have value for being representative of the Edwardian Classicism architectural style. Notable features of their design include, but are not limited to, their shared flat roof profile with cornice supported by pilasters, decorative brick cladding, regular rhythm of segmental arch window openings with brick voussoirs, canted bay windows, and Historic Storefronts (see Schedule 2) at street level.

The properties are associated through their construction date and typology with the District's Period of Significance.

Contextually, the properties share a consistent low-rise, fine-grained built form with the other contributing properties on the block, where they are important in maintaining and supporting the historic main street character of the District.

Photo	<b>General Information</b>	
	Primary Address/es (Structure or Entrance Address/es)	974 Queen Street West 978 Queen Street West 980 Queen Street West 982 Queen Street West
	Typology	Main Street Commercial Row
	Architectural Style	Second Empire
	Construction Date	c.1880s

Located on the north side of Queen Street West, mid-block between Givins Street and Ossington Avenue, the four properties contain a row of two-and-a-half-storey buildings.

The properties have value for being representative of the Second Empire architectural style. Notable features of their design include, but are not limited to, their shared mansard roof profile with pedimented dormer windows and brackets under the eaves, decorative brick cladding including polychromatic brick at 974 and 978 Queen Street West, regular rhythm of segmental arch window openings with brick voussoirs and keystones, and street level storefronts, including Historic Storefronts at 978 and 980 Queen Street West (see Schedule 2).

The properties are associated through their construction date and typology with the District's Period of Significance.

Contextually, the properties' low-rise, fine-grained built forms contribute to a consistent historic streetwall between Givins Street and Ossington Avenue. As a result, the properties maintain and support the historic main street character of the District.

Photo	<b>General Information</b>	
	Primary Address/es (Structure or Entrance Address/es)	984 Queen Street West
	Typology	Main Street Commercial Row
	Architectural Style	19th/20th Century Vernacular
	Construction Date	c.1910s
Statement of Contribution		


Located on the north side of Queen Street West, mid-block between Givins Street and Ossington Avenue, the property contains a three-storey building.

The property has value for its vernacular architectural style, which reflects local design trends for commercial buildings in the late 19th and early 20th centuries within the District. Notable features of its design include, but are not limited to, its flat roof profile with parapet, polychromatic brick cladding, centered flat headed window openings, and a street level storefront.

The property is associated through its construction date and typology with the District's Period of Significance.

Contextually, the property's low-rise, fine-grained built form contributes to a consistent historic streetwall between Givins Street and Ossington Avenue. As a result, the property maintains and supports the historic main street character of the District.

CITY OF TORONTO NOVEMBER 2024




General Information	
Primary Address/es (Structure or Entrance Address/es)	986 Queen Street West 988 Queen Street West 990 Queen Street West 992 Queen Street West 994 Queen Street West 996 Queen Street West 998 Queen Street West
Typology	Main Street Commercial Row
Architectural Style	Second Empire
Construction Date	c.1880s

Located on the north of Queen Street West, mid-block between Givins Street and Ossington Avenue, the seven properties contain a row of twoand-a-half-storey buildings.

The properties have value for being representative of the Second Empire architectural style. Notable features of their design include, but are not limited to, their shared mansard roof profile, dormer windows with bargeboards and round arch openings, decorative brick cladding, regular rhythm of round arch window openings with brick voussoirs and decorative keystones, and street level storefronts. Additionally, the property at 988 Queen Street West has an Historic Storefront (see Schedule 2).

The properties are associated through their construction date and typology with the District's Period of Significance.

Contextually, the properties' low-rise, fine-grained built forms contribute to a consistent historic *streetwall* between Givins Street and Ossington Avenue. As a result, the properties maintain and support the historic main street character of the District.



General Information	
Primary Address/es (Structure or Entrance Address/es)	1018 Queen Street West (1020 Queen Street West and 1022 Queen Street West)
Typology	Main Street Commercial Block
Architectural Style	Edwardian Classicism
Construction Date	c.1880s

### **Statement of Contribution**

Located on the north side of Queen Street West, mid-block between Ossington Avenue and Brookfield Street, the property contains a three-storey building.

The property has value for being representative of the Edwardian Classicism architectural style. Notable features of its design include, but are not limited to, its flat roof profile with parapet, brick cladding, regular rhythm of jack arch window openings with brick voussoirs, stone sills, and street level storefronts with an intact cornice. Some of these features are carried over onto the property's east façade.

The property is associated through its construction date and typology with the District's Period of Significance.

Contextually, the property's low-rise, fine-grained built form contributes to an historic *streetwall* between Ossington Avenue and Brookfield Street. As a result, the property maintains and supports the historic main street character of the District.

Photo	General Information	
	Primary Address/es (Structure or Entrance Address/es)	1024 Queen Street West
	Typology	Main Street Commercial Row
	Architectural Style	Italianate
	Construction Date	c.1880s
Statement of Contribution		

Located on the north side of Queen Street West, mid-block between Ossington Avenue and Brookfield Street, the property contains a three-storey building.

The property has value for being representative of the Italianate architectural style. Notable features of its design include, but are not limited to, its flat roof profile with expressed cornice with entablature, stone cladding, regular rhythm of flat headed window openings and sills, and an Historic Storefront (see Schedule 2).

The property is associated through its construction date and typology with the District's Period of Significance.

Contextually, the property's low-rise, fine-grained built form contributes to an historic *streetwall* between Ossington Avenue and Brookfield Street. As a result, the property maintains and supports the historic main street character of the District.



General Information	
Primary Address/es (Structure or Entrance Address/es)	1026 Queen Street West (1028 Queen Street West)
Typology	Main Street Commercial Row
Architectural Style	Italianate
Construction Date	c.1880s

### Statement of Contribution

Located on the north side of Queen Street West, east of Brookfield Street, the property contains a two-storey building.

The property has value for being a *restored* representative of the Italianate architectural style. Notable features of its design include, but are not limited to, its flat roof profile, decorative polychromatic brick cladding, regular rhythm of round arch window openings with brick voussoirs and sills, and a street level storefront.

The property is associated through its construction date and typology with the District's Period of Significance.

Contextually, the property's low-rise, fine-grained built form contributes to an historic *streetwall* between Ossington Avenue and Brookfield Street. As a result, the property maintains and supports the historic main street character of the District.



<b>General Information</b>	
Primary Address/es (Structure or Entrance Address/es)	1030 Queen Street West (5 Brook- field Street)
Typology	Main Street Commercial Row
Architectural Style	Second Empire
Construction Date	c.1880s

### **Statement of Contribution**

Located on the northeast corner of Queen Street West and Brookfield Street, the property contains a three-storey building.

The property has value for being representative of the Second Empire architectural style. Notable features of its design include, but are not limited to, its mansard roof profile with dormer windows, patterned shingles, decorative polychromatic brick cladding, regular rhythm of segmental arch window openings with brick voussoirs, pilasters, and a street level storefront. Many of these features are carried over onto the property's west façade.

The property is associated through its construction date and typology with the District's Period of Significance.

Contextually, the property's low-rise, fine-grained built form contributes to an historic *streetwall* between Ossington Avenue and Brookfield Street, where it anchors the T-intersection. As a result, the property maintains and supports the historic main street character of the District.



<b>General Information</b>	
Primary Address/es (Structure or Entrance Address/es)	1032 Queen Street West (1034 Queen Street West)
Typology	Main Street Commercial Block
Architectural Style	Second Empire
Construction Date	c.1880s
Heritage Status	Designated Part IV

### **Statement of Contribution**

Located on the northwest corner of Queen Street West and Brookfield Street, the property contains a three-storey building with a two-storey rear *addition*. The property is known as the Robert Vogan Block.

The property has value for being representative of the Second Empire architectural style. Notable features of its design include, but are not limited to, its mansard roof profile with dormers, patterned shingles, octagonal corner spire, pyramidal tower on the east façade, chimneys, cornice and entablature, and scrolled end brackets; decorative polychromatic brick cladding including pilasters; regular rhythm of round arch and segmental arch window openings with hoodmoulds, brick voussoirs, stone keystones, and decorative sills; and a storefront at street level with intact cornice and leaded glass over the south façade entrance. Many of these features are carried over onto the property's east façade, including additional entrances.

The property is associated through its construction date and typology with the District's Period of Significance.

Contextually, the property's low-rise, fine-grained built form contributes to an historic *streetwall* between Brookfield Street and Fennings Street, where it anchors the T-intersection. As a result, the property maintains and supports the historic main street character of the District.

<b>General Information</b>	
Primary Address/es (Structure or Entrance Address/es)	1036 Queen Street West 1038 Queen Street West 1040 Queen Street West 1042 Queen Street West 1044 Queen Street West 1046 Queen Street West
Typology	Main Street Commercial Block
Architectural Style	Italianate
Construction Date	c.1880s
Heritage Status	Designated Part IV

### **Statement of Contribution**

Located on the north side of Queen Street West, mid-block between Brookfield and Fennings Streets, the six properties contain a two-storey building block known as the Samuel S. Mutton Block.

The properties have value for being representative of the Italianate architectural style. Notable features of their design include, but are not limited to, their shared flat roof profile with paired scroll brackets beneath the cornice, brick cladding and polychromatic brick cladding, regular rhythm of round arch window openings with brick voussoirs, and street level storefronts.

The properties are associated through their construction date and typology with the District's Period of Significance.

Contextually, the properties' low-rise, fine-grained built forms contribute to an historic *streetwall* between Brookfield and Fennings Streets. As a result, the properties maintain and support the historic main street character of the District.

Photo	General Information	General Information	
	Primary Address/es (Structure or Entrance Address/es)	1048 Queen Street West	
	Typology	Main Street Commercial Row	
	Architectural Style	19th/20th Century Vernacular	
bay suscept	Construction Date	c.1880s	

### **Statement of Contribution**

Located on the north side of Queen Street West, mid-block between Brookfield and Fennings Streets, the property contains a two-storey building.

The property has value for its vernacular architectural style, which reflects local design trends for commercial buildings in the late 19th and early 20th centuries within the District. Notable features of its design include, but are not limited to, its flat roof profile, cornice, brick cladding, and street level storefront.

The property is associated through its construction date and typology with the District's Period of Significance.

Contextually, the property's low-rise, fine-grained built form contributes to an historic *streetwall* between Brookfield and Fennings Streets. As a result, the property maintains and supports the historic main street character of the District.

CITY OF TORONTO NOVEMBER 2024

10to	0	
	GEORET CONTRACTOR	= <
	REE ENTRE	
		100

<b>General Information</b>	
Primary Address/es (Structure or Entrance Address/es)	1068 Queen Street West 1070 Queen Street West
Typology	Main Street Commercial Block
Architectural Style	Second Empire
Construction Date	c.1880s

Located on the northwest corner of Queen Street West and Fennings Street, the two properties contain a pair of two-and-a-half-storey buildings.

The properties have value for being representative of the Second Empire architectural style. Notable features of their design include, but are not limited to, their shared mansard roof profile with dormer windows and patterned shingles, projecting eaves, decorative polychromatic brick cladding including quoins, regular rhythm of segmental arch window openings with hoodmoulds and brick voussoirs, decorative sills, and street level storefronts. Some of these features are carried over onto the east façade of 1068 Queen Street West.

The properties are associated through their construction date and typology with the District's Period of Significance.

Contextually, the properties' low-rise, fine-grained built forms contribute to a consistent historic *streetwall* between Fennings Street and Dovercourt Road. As a result, the properties maintain and support the historic main street character of the District.

Photo	<b>General Information</b>	
	Primary Address/es (Structure or Entrance Address/es)	1072 Queen Street West 1074 Queen Street West (1074- 1076 Queen Street West and 1076 Queen Street West)
	Typology	Main Street Commercial Row
	Architectural Style	Italianate
	Construction Date	c.1880s

#### Statement of Contribution

Located on the north side of Queen Street West, mid-block between Fennings Street and Dovercourt Road, the three properties contain a row of two-storey buildings.

The properties have value for being representative of the Italianate architectural style. Notable features of their design include, but are not limited to, their shared flat roof profile, decorative brick cladding including recessed bays, regular rhythm of segmental arch window openings with brick voussoirs, and street level storefronts.

The properties are associated through their construction date and typology with the District's Period of Significance.

Contextually, the properties' low-rise, fine-grained built forms contribute to a consistent historic *streetwall* between Fennings Street and Dovercourt Road. As a result, the properties maintain and support the historic main street character of the District.

General Information		
Primary Address/es (Structure or Entrance Address/es)	1078 Queen Street West	
Typology	Main Street Commercial Row	
Architectural Style	19th/20th Century Vernacular	
Construction Date	c.1880s	

#### Statement of Contribution

Located on the north side of Queen Street West, mid-block between Fennings Street and Dovercourt Road, the property contains a two-storey building.

The property has value for its vernacular architectural style, which reflects local design trends for commercial buildings in the late 19th and early 20th centuries within the District. Notable features of its design include, but are not limited to, its flat roof profile with cornice and chimney, brick cladding, regular rhythm of segmental arch window openings with brick voussoirs, and a street level storefront.

The property is associated through its construction date and typology with the District's Period of Significance.

Contextually, the property's low-rise, fine-grained built form contributes to a consistent historic *streetwall* between Fennings Street and Dovercourt Road. As a result, the property maintains and supports the historic main street character of the District.

Photo	General Information	
	Primary Address/es (Structure or Entrance Address/es)	1080 Queen Street West
	Typology	Main Street Commercial Row
	Architectural Style	Queen Anne Revival
	Construction Date	c.1880s

#### Statement of Contribution

Located on the north side of Queen Street West, mid-block between Fennings Street and Dovercourt Road, the property contains a two-storey building.

The property has value for being representative of the Queen Anne Revival architectural style. Notable features of its design include, but are not limited to, its flat roof profile with central gable and cornice, brick cladding, regular rhythm of pointed arch window openings with brick voussoirs, and a street level storefront.

The property is associated through its construction date and typology with the District's Period of Significance.

Contextually, the property's low-rise, fine-grained built form contributes to a consistent historic *streetwall* between Fennings Street and Dovercourt Road. As a result, the property maintains and supports the historic main street character of the District.

Photo	General Information	
	Primary Address/es (Structure or Entrance Address/es)	1082 ½ Queen Street West (1082 Queen Street West)
	Typology	Main Street Commercial Row
	Architectural Style	19th/20th Century Vernacular
	Construction Date	c.1880s

Located on the north side of Queen Street West, mid-block between Fennings Street and Dovercourt Road, the property contains a two-storey building.

The property has value for its vernacular architectural style, which reflects local design trends for commercial buildings in the late 19th and early 20th centuries within the District. Notable features of its design include, but are not limited to, its gable roof profile, brick cladding, regular rhythm of flat headed window openings, and street level storefronts.

The property is associated through its construction date and typology with the District's Period of Significance.

Contextually, the property's low-rise, fine-grained built form contributes to a consistent historic *streetwall* between Fennings Street and Dovercourt Road. As a result, the property maintains and supports the historic main street character of the District.

Photo	General Information	
	Primary Address/es (Structure or Entrance Address/es)	1084 Queen Street West 1086 Queen Street West 1086 ½ Queen Street West
	Typology	Main Street Commercial Block
	Architectural Style	Italianate
	Construction Date	c.1890s


#### **Statement of Contribution**

Located on the north side of Queen Street West, mid-block between Fennings Street and Dovercourt Road, the three properties contain a threestorey building block.

The properties have value for being representative of the Italianate architectural style. Notable features of their design include, but are not limited to, their flat roof profile with parapet, decorative brick cladding including molded stringcourses and recessed panels, regular rhythm of round arch and segmental arch window openings with brick voussoirs, stone sills, and street level storefronts with intact cornices and stone pilasters.

The properties are associated through their construction date and typology with the District's Period of Significance.

Contextually, the properties' low-rise, fine-grained built forms contribute to a consistent historic *streetwall* between Fennings Street and Dovercourt Road. As a result, the properties maintain and support the historic main street character of the District.



General Information	
Primary Address/es (Structure or Entrance Address/es)	1092 Queen Street West (108 Dover- court Road)
Typology	Main Street Commercial Block
Architectural Style	Second Empire
Construction Date	c.1880s

#### Statement of Contribution

Located on the northwest corner of Queen Street West and Dovercourt Road, the property contains a four-storey building.

The property has value for being representative of the Second Empire architectural style. Notable features of its design include, but are not limited to, its mansard roof profile with patterned shingles and pedimented dormer windows, cornice and entablature, decorative brick cladding, regular rhythm of jack-arch and round arch window openings with brick voussoirs and keystones, and a street level storefront. Many of these features are carried over onto the property's east facade.

The property is associated through its construction date and typology with the District's Period of Significance.

Contextually, the property's low-rise, fine-grained built form contributes to an historic streetwall between Dovercourt Road and Lisgar Street. As a result, the property maintains and supports the historic main street character of the District.

Photo	General Information	
	Primary Address/es (Structure or Entrance Address/es)	1094 Queen Street West (1094A Queen Street West)
	Typology	Main Street Commercial Row
	Architectural Style	19th/20th Century Vernacular
poppies	Construction Date	c.1880s

Located on the north side of Queen Street West, west of Dovercourt Road, the property contains a two-storey building.

The property has value for its vernacular architectural style, which reflects local design trends for commercial buildings in the late 19th and early 20th centuries within the District. Notable features of its design include, but are not limited to, its flat roof profile with cornice and paired brackets, regular rhythm of round arch window openings, and street level storefront.

The property is associated through its construction date and typology with the District's Period of Significance.

Contextually, the property's low-rise, fine-grained built form contributes to an historic streetwall between Dovercourt Road and Lisgar Street. As a result, the property maintains and supports the historic main street character of the District.



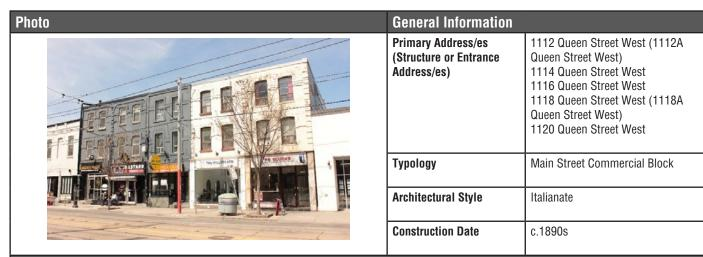
General Information	
Primary Address/es (Structure or Entrance Address/es)	1098 Queen Street West 1100 Queen Street West
Typology	Main Street Commercial Block
Architectural Style	19th/20th Century Vernacular
Construction Date	c.1890s

Located on the north side of Queen Street West, mid-block between Dovercourt Road and Lisgar Street, the properties contain a two-storey former warehouse/factory building that has been converted into commercial use.

The properties have value for their vernacular architectural style, which reflects local design trends for warehouse and factory buildings in the late 19th and early 20th centuries within the District. Notable features of their design include, but are not limited to, their flat roof profile with parapet and metal cornice, decorative brick cladding, trio of large, two-storey, round arch windows with gridded mullions in the second storey, four blind oculi with stone insets, and street level storefront.

The properties are associated through their construction date and typology with the District's Period of Significance and historic large-scale manufacturing uses.

As a result, the properties maintain and support the historic main street character of the District, where their low-rise built form contributes to the historic *streetwall*.




#### **Statement of Contribution**

Located on the north side of Queen Street West, mid-block between Dovercourt Road and Lisgar Street, the five properties contain a three-storey building block.

The properties have value for being representative of the Italianate architectural style. Notable features of their design include, but are not limited to, their shared flat roof profile, decorative brick cladding including quoins, regular rhythm of segmental arch window openings with hoodmoulds, and street level storefronts.

The properties are associated through their construction date and typology with the District's Period of Significance.

Contextually, the properties' low-rise, fine-grained built forms contribute to an historic *streetwall* between Dovercourt Road and Lisgar Street. As a result, the properties maintain and support the historic main street character of the District.




Located on the northeast corner of Queen Street West and Lisgar Street, the property contains a two-storey building, including a later two-storey rear *addition*.

The property has value for being representative of the Italianate architectural style. Notable features of its design include, but are not limited to, its flat roof profile, decorative brick cladding including molded stringcourses, regular rhythm of segmental arch window openings with hoodmoulds and decorative sills, and street level storefront. Some of these features are carried over onto the property's west façade.

The property is associated through its construction date and typology with the District's Period of Significance.

Contextually, the property's low-rise, fine-grained built form contributes to an historic *streetwall* between Dovercourt Road and Lisgar Street. As a result, the property maintains and supports the historic main street character of the District.



# Located on the north side of Queen Street West, west of Lisgar Street, the four properties contain a row of two-and-a-half-storey buildings. The property at 1132 Queen Street West has been over-clad.

The properties have value for being representative of the Second Empire architectural style. Notable features of their design include, but are not limited to, their shared mansard roof profile with dormer windows and brackets under the eaves, mostly regular rhythm of window openings, and street level storefronts where the mullions in the glazing of 1128 Queen Street West remain intact. Additionally, the properties at 1128 and 1134 Queen Street West retain their decorative brick cladding, and segmental arch lintels with brick voussoirs.

The properties are associated through their construction date and typology with the District's Period of Significance.

Contextually, the properties' low-rise, fine-grained built forms contribute to an historic *streetwall* between Lisgar Street and Beaconsfield Avenue. As a result, the properties maintain and support the historic main street character of the District.

42

1150 Queen Street West

Edwardian Classicism

Landmark

c.1890s

Photo	General Information	l
	Primary Address/es (Structure or Entrance Address/es)	
	Typology	-
	Architectural Style	
	Construction Date	

#### **Statement of Contribution**

Located on the northeast corner of Queen Street West and Beaconsfield Avenue, the property contains a three-storey building with a two-and-a-half-storey rear wing, known as the Drake Hotel.

The property has value for being representative of the Edwardian Classicism architectural style, while its west façade incorporates elements of the Second Empire style. Notable features of its design include, but are not limited to, its flat roof profile with expressed cornice and entablature supported by pilasters, rusticated ashlar cladding, regular rhythm of flat headed and round arch window openings with surrounds and keystones on its Queen Street West facing façade, and a mansard roof profile with dormer windows, decorative polychromatic brick cladding, regular rhythm of round arch window openings, and chimney stack on its Beaconsfield Avenue facing façade.

The property is associated through its construction date with the District's Period of Significance, where it historically facilitated, and continues to facilitate, social and community activities for the District and surrounding areas.

Contextually, the design, scale, and massing of the property's built form is prominent within the *adjacent* streetscape, which is a key characteristic of a landmark building and contributes to its role as a well-known marker within the District.

Photo	General Information	
	Primary Address/es (Structure or Entrance Address/es)	1154 Queen Street West (2 Bea- consfield Avenue) 1156 Queen Street West 1158 Queen Street West 1160 Queen Street West 1162 Queen Street West 1164 Queen Street West (1164A Queen Street West)
	Typology	Main Street Commercial Row
	Architectural Style	Second Empire
	Construction Date	c.1890s

#### **Statement of Contribution**

Located on the northwest corner of Queen Street West and Beaconsfield Avenue, the six properties contain a row of two-and-a-half-storey buildings.

The properties have value for being representative of the Second Empire architectural style. Notable features of their design include, but are not limited to, their shared mansard roof profile with dormer windows and brackets under the eaves, decorative brick cladding with polychromatic designs, regular rhythm of round arch windows with brick voussoirs and keystones, and street level storefronts. Many of these features are carried over onto the east façade of 1154 Queen Street West, in addition to an intact cornice above a stone clad storefront with carved stone lettering in the entablature that indicates the property's former use as a bank building that has been converted into mixed-use. Additionally, 1160 Queen Street West has an Historic Storefront (see Schedule 2).

The properties are associated through their construction date and typology with the District's Period of Significance.

Contextually, the properties' low-rise, fine-grained built forms contribute to a consistent historic *streetwall* between Beaconsfield and Northcote Avenues, where 1154 Queen Street West anchors the T-intersection. As a result, the properties maintain and support the historic main street character of the District.



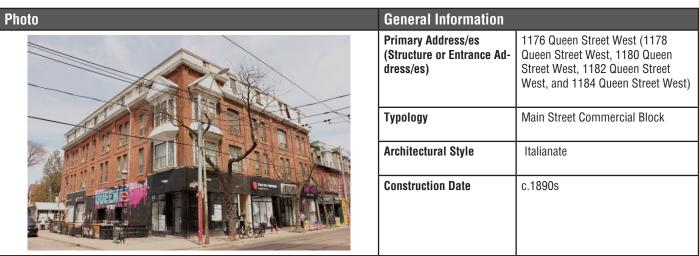
<b>General Information</b>	
Primary Address/es (Structure or Entrance Address/es)	1166 Queen Street West 1168 Queen Street West 1170 Queen Street West 1172 Queen Street West 1174 Queen Street West
Typology	Main Street Commercial Block
Architectural Style	Second Empire
Construction Date	c.1880s

Located on the north side of Queen Street West, mid-block between Beaconsfield and Northcote Avenues, the five properties contain a two-and-ahalf-storev building block. The property at 1166 Queen Street West has been over-clad.

The properties have value for being representative of the Second Empire architectural style. Notable features of their design include, but are not limited to, their shared mansard roof profile with slate tiles and a variety of dormer windows with decorative wood bargeboards and two protruding wood cornice features, pyramidal roof profiles over two of the dormer windows, decorative brick cladding, regular rhythm of segmental arch and flat headed window openings with rounded corners, brick voussoirs, and street level storefronts including Historic Storefronts at 1168 and 1170 Queen Street West (see Schedule 2).

The properties are associated through their construction date and typology with the District's Period of Significance.

Contextually, the properties' low-rise, fine-grained built forms contribute to a consistent historic streetwall between Beaconsfield and Northcote Avenues. As a result, the properties maintain and support the historic main street character of the District.



#### Statement of Contribution

Located on the northeast corner of Queen Street West and Northcote Avenue, the property contains a three-and-a-half-storey building.

The property has value for being representative of the Italianate architectural style. Notable features of its design include, but are not limited to, its flat roof profile with later mansard roof addition and cornice, decorative brick cladding including molded stringcourses, regular rhythm of segmental arch and flat headed window openings with brick voussoirs and aprons beneath the sills, two-storey bay windows with cornices at both sides of the southwest corner, and street level storefronts. Many of these features are carried over onto the property's west façade. Additionally, there is evidence of a former tower element at the building's southwest corner.

The properties are associated through their construction date and typology with the District's Period of Significance.

Contextually, the properties' low-rise, fine-grained built forms contribute to a consistent historic streetwall between Beaconsfield and Northcote Avenues, where it anchors the T-intersection. As a result, the properties maintain and support the historic main street character of the District.

44

0	General Information	
	Primary Address/es (Structure or Entrance Address/es)	1186 Queen Street West (1188 Queen Street West)
	Typology	Main Street Commercial Block
	Architectural Style	Edwardian Classicism
	Construction Date	c.1900s

Located on the northwest of Queen Street West and Northcote Avenue, the property contains a two-storey building.

The property has value for being representative of the Edwardian Classicism architectural style. Notable features of its design include, but are not limited to, its flat roof profile with cornice, chimney, decorative brick cladding, regular rhythm of flat headed window openings with stone lintels and sills, and street level storefront. Some of these features are carried over onto the property's east facade.

The property is associated through its construction date and typology with the District's Period of Significance.

Contextually, the property's low-rise, fine-grained built form contributes to a consistent historic streetwall between Northcote and Gladstone Avenues, where it anchors the T-intersection. As a result, the property maintains and supports the historic main street character of the District.

Primary Address/es (Structure or Entrance Address/es)1190 Queen Street WestTypologyMain Street Commercial RowArchitectural Style19th/20th Century VernacularConstruction Datec.1880s	Photo	General Information	
Architectural Style     19th/20th Century Vernacular       Construction Date     c.1880s		(Structure or Entrance	1190 Queen Street West
Construction Date c.1880s		Typology	Main Street Commercial Row
		Architectural Style	19th/20th Century Vernacular
		Construction Date	c.1880s

Located on the north side of Queen Street West, west of Northcote Avenue, the property contains a two-storey building.

The property has value for its vernacular architectural style, which reflects local design trends for commercial buildings in the late 19th and early 20th centuries within the District. Notable features of its design include, but are not limited to, its flat roof profile with parapet, decorative brick cladding, centered window opening, and street level storefront.

The property is associated through its construction date and typology with the District's Period of Significance.

Contextually, the property's low-rise, fine-grained built form contributes to a consistent historic streetwall between Northcote and Gladstone Avenues. As a result, the property maintains and supports the historic main street character of the District.



General Information		
Primary Address/es (Structure or Entrance Address/es)	1192 Queen Street West	
Typology	Main Street Commercial Row	
Architectural Style	19th/20th Century Vernacular	
Construction Date	c.1880s	

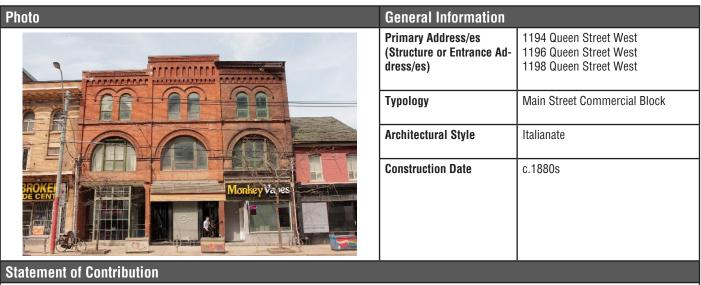
#### Statement of Contribution

Located on the north side of Queen Street West, mid-block between Northcote and Gladstone Avenues, the property contains a two-storey building.

The property has value for its vernacular architectural style, which reflects local design trends for commercial buildings in the late 19th and early 20th centuries within the District. Notable features of its design include, but are not limited to, its gable roof profile with brackets under the eaves, brick cladding, regular rhythm of segmental arch window openings and brick voussoirs, and a street level storefront with intact leaded transom window.

The property is associated through its construction date and typology with the District's Period of Significance.

Contextually, the property's low-rise, fine-grained built form contributes to a consistent historic *streetwall* between Northcote and Gladstone Avenue. As a result, the property maintains and supports the historic main street character of the District.



# Located on the north side of Queen Street West, mid-block between Northcote and Gladstone Avenues, the three properties contain a three-storey building block.

The properties have value for being representative of the Italianate architectural style. Notable features of their design include, but are not limited to, their shared flat roof profile with parapet and partial cornice, decorative brick cladding such as pilasters, molded stringcourses, and hood-moulds, regular rhythm of round arch window openings with brick voussoirs and wood mullions in the glazing, and street level storefronts.

The properties are associated through their construction date and typology with the District's Period of Significance.

Contextually, the properties' low-rise, fine-grained built forms contribute to a consistent historic *streetwall* between Northcote and Gladstone Avenues. As a result, the properties maintain and support the historic main street character of the District.

1200 Queen Street West (1202

Main Street Commercial Block

Queen Street West)

Italianate

c.1900s

Photo	General Information
	Primary Address/es (Structure or Entrance Address/es)
	Typology
	Architectural Style
ieden en e	Construction Date

#### **Statement of Contribution**

Located on the north side of Queen Street West, east of Gladstone Avenue, the property contains a three-storey building.

The property has value for being representative of the Italianate architectural style. Notable features of its design include, but are not limited to, its flat roof profile with expressed cornice, decorative brick cladding with stone detailing, regular rhythm of round arch window openings with brick voussoirs on the third storey and flat headed window openings with stone lintels on the second storey on either side of an oriel window with decorative parapet, and a street level storefront with intact cornice.

The property is associated through its construction date and typology with the District's Period of Significance.

Contextually, the property's low-rise, fine-grained built form contributes to a consistent historic *streetwall* between Northcote and Gladstone Avenues. As a result, the property maintains and supports the historic main street character of the District.

Photo	<b>General Information</b>	
	Primary Address/es (Structure or Entrance Ad- dress/es)	1204 Queen Street West (1214 Queen Street West)
	Typology	Landmark
STAR WEEEEEEEEEE	Architectural Style	Romanesque Revival
THE FEFE	Construction Date	1889
	Heritage Status	Designated Part IV

#### **Statement of Contribution**

Located on the northeast corner of Queen Street West and Gladstone Avenue, the property contains a four-storey building with five-storey southwest corner tower and two main façades, known as the Gladstone Hotel.

The property has value for being representative of the Romanesque Revival architectural style. Notable features of its design include, but are not limited to, its flat roof profile with parapet; cornices at the first, third, and fourth storeys; decorative brick cladding including pilasters, corbelling, and recessed panels; stone stringcourses, carvings, capitals, and keystones; regular rhythm of flat headed windows with stone lintel courses and round arch windows with brick voussoirs; round archways over recessed ground level entrances and over upper storey balconies; ornamental iron railings; oriel windows with cornices, decorative wood mullions and ornately carved stone corbels; ornamental terra cotta carvings; ornate 'Gladstone House' stone carved lettering; four-storey squared tower at the southwest corner with expressed cornice and flat roof profile, and a *restored* Historic Storefront (see Schedule 2).

The property is associated through its construction date with the District's Period of Significance, where it historically facilitated, and continues to facilitate, social and community activities for the District and surrounding areas.

Contextually, the design, scale, and massing of the property's built form is prominent within the *adjacent* streetscape, which is a key characteristic of a landmark building and contributes to its role as a well-known marker within the District.

#### SOUTH SIDE of the STREET – CONTRIBUTING PROPERTIES

Photo	General Information	
	Primary Address/es (Structure or Entrance Address/es)	669 Queen Street West 671 Queen Street West
	Typology	Main Street Commercial Row
	Architectural Style	Romanesque Revival
	Construction Date	c.1870s

#### **Statement of Contribution**

Located on the south side of Queen Street West, mid-block between Bathurst and Tecumseth Streets, the two properties contain a three-storey, semi-detached building.

The properties have value for being representative of the Romanesque Revival architectural style. Notable features of its design include, but are not limited to, their shared flat roof profile, cornice, decorative brick cladding, regular rhythm of segmental arch window openings, canted bay windows, stone courses across the second storey, and a street level storefront.

The properties are associated through their construction date and typology as precursors to the historical development trends that came to define the District's Period of Significance, and therefore they support the *cultural heritage value* of the District.

Contextually, the properties share a consistent low-rise, fine-grained built form with the other *contributing properties* on the block, where they are important in maintaining and supporting the historic main street character of the District.


Photo	General Information	
	Primary Address/es (Structure or Entrance Address/es)	673 Queen Street West 675 Queen Street West
	Typology	Main Street Commercial Row
	Architectural Style	19th/20th Century Vernacular
Nails & Lashes Converteeve + Wirdes Cab	Construction Date	c.1880s
Statement of Contribution		

#### Located on the south side of Queen Street West, mid-block between Bathurst and Tecumseth Streets, the two properties contain a pair of twostorey buildings. The property at 675 Queen Street West has been over-clad.

The properties have value for their vernacular architectural style, which reflects local design trends for commercial buildings in the late 19th and early 20th centuries within the District. Notable features of their design include, but are not limited to, their shared gable roof profile, dormer windows with bargeboards, regular rhythm of window openings, and street level storefronts. Additionally, 673 Queen Street West retains its wood brackets in the entablature under the eaves.

The properties are associated through their construction date and typology with the District's Period of Significance.

Contextually, the properties share a consistent low-rise, fine-grained built form with the other *contributing properties* on the block, where they are important in maintaining and supporting the historic main street character of the District.



<b>General Information</b>	
Primary Address/es (Structure or Entrance Address/es)	687 Queen Street West 689 Queen Street West 691 Queen Street West
Typology	Main Street Commercial Row
Architectural Style	19th/20th Century Vernacular
Construction Date	c.1880s

Located on the south side of Queen Street West, mid-block between Bathurst and Tecumseth Streets, the three properties contain a row of twostorey buildings.

The properties have value for their vernacular architectural style, which reflects local design trends for commercial buildings in the late 19th and early 20th centuries within the District. Notable features of their design include, but are not limited to, their shared flat roof profile with cornice, dentils, and brackets, brick cladding, regular rhythm of window openings, and street level storefronts.

The properties are associated through their construction date and typology with the District's Period of Significance.

Contextually, the properties share a consistent low-rise, fine-grained built form with the other *contributing properties* on the block, where they are important in maintaining and supporting the historic main street character of the District.



General Information		
Primary Address/es (Structure or Entrance Address/es)	693 Queen Street West 695 Queen Street West 697 Queen Street West	
Typology	Main Street Commercial Row	
Architectural Style	Second Empire	
Construction Date	c.1880s	

#### **Statement of Contribution**

Located on the south side of Queen Street West, mid-block between Bathurst and Tecumseth Streets, the three properties contain a row of twoand-a-half-storey buildings.

The properties have value for being representative of the Second Empire architectural style. Notable features of their design include, but are not limited to, their shared mansard roof profile with dormer windows, decorative brick cladding, regular rhythm of segmental arch window openings with brick voussoirs, and street level storefronts.

The properties are associated through their construction date and typology with the District's Period of Significance.

Contextually, the properties share a consistent low-rise, fine-grained built form with the other *contributing properties* on the block, where they are important in maintaining and supporting the historic main street character of the District.



General Information		
Primary Address/es (Structure or Entrance Address/es)	703 Queen Street West 703A Queen Street West	
Typology	Main Street Commercial Row	
Architectural Style	19th/20th Century Vernacular	
Construction Date	c.1890s	

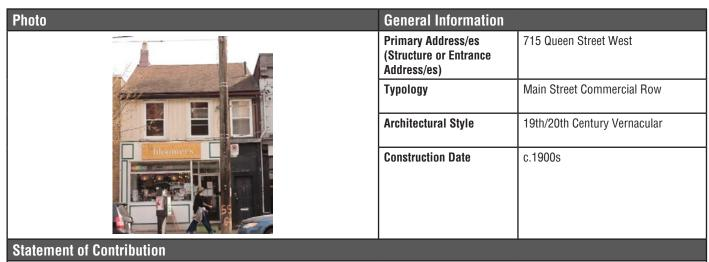
#### **Statement of Contribution**

Located on the south side of Queen Street West, mid-block between Bathurst and Tecumseth Streets, the two properties contain a two-storey, semi-detached building.

The properties have value for their vernacular architectural style, which reflects local design trends for commercial buildings in the late 19th and early 20th centuries within the District. Notable features of their design include, but are not limited to, their shared flat roof profile with cornice, brick cladding, regular rhythm of window openings, and street level storefronts.

The properties are associated through their construction date and typology with the District's Period of Significance.

Contextually, the properties share a consistent low-rise, fine-grained built form with the other *contributing properties* on the block, where they are important in maintaining and supporting the historic main street character of the District.



# Located on the south side of Queen Street West, mid-block between Bathurst and Tecumseth Streets, the property contains a two-storey building that has been over-clad.

The property has value for its vernacular architectural style, which reflects local design trends for commercial buildings in the late 19th and early 20th centuries within the District. Notable features of its design include, but are not limited to, its gable roof profile, its regular rhythm of window openings, and street level storefront.

The property is associated through its construction date and typology with the District's Period of Significance.

Contextually, the property shares a consistent low-rise, fine-grained built form with the other *contributing properties* on the block, where it is important in maintaining and supporting the historic main street character of the District.

50

Photo	General Information	
The second strain and the	Primary Address/es (Structure or Entrance Address/es)	717 Queen Street 719 Queen Street West
	Typology	Main Street Commercial Row
	Architectural Style	Italianate
	Construction Date	c.1890s

Located on the south side of Queen Street West, mid-block between Bathurst and Tecumseth Street, the properties contain a two-storey, semidetached building.

The properties have value for being representative of the Italianate architectural style. Notable features of their design include, but are not limited to, their shared flat roof profile with expressed cornice and entablature, decorative brick cladding, regular rhythm of segmental arch window openings with brick voussoirs, and street level storefronts including an intact transom window with leaded glass at 717 Queen Street West.

The properties are associated through their construction date and typology with the District's Period of Significance.

Contextually, the properties share a consistent low-rise, fine-grained built form with the other *contributing properties* on the block, where they are important in maintaining and supporting the historic main street character of the District.

Photo	General Information	
	Primary Address/es (Structure or Entrance Address/es)	721 Queen Street West
	Typology	Main Street Commercial Row
	Architectural Style	Second Empire
	Construction Date	c.1880s

#### **Statement of Contribution**

Located on the south side of Queen Street West, east of Tecumseth Street, the property contains a two-and-a-half-storey building.

The property has value for being representative of the Second Empire architectural style. Notable features of its design include, but are not limited to, its mansard roof profile with dormer windows, decorative brick cladding, regular rhythm of window openings with stone lintels and sills, and a street level storefront.

The property is associated through its construction date and typology with the District's Period of Significance.

Contextually, the property shares a consistent low-rise, fine-grained built form with the other *contributing properties* on the block, where it is important in maintaining and supporting the historic main street character of the District.



General Information	
Primary Address/es (Structure or Entrance Address/es)	723 Queen Street West
Typology	Main Street Commercial Block
Architectural Style	Edwardian Classicism
Construction Date	c.1920s

#### **Statement of Contribution**

Located on the southeast corner of Queen Street West and Tecumseth Street, the property contains a three-storey, former church building that was converted into community use, known as the Florence Booth House (Salvation Army).

The property has value for being representative of the Edwardian Classicism architectural style. Notable features of its design include, but are not limited to, its flat roof profile with expressed parapet and cornice with entablature, brick cladding with stone details, regular rhythm of flat headed window openings, pier buttresses, and articulated corners facing the main street. Many of these features are carried over onto the property's west façade.

The property is associated through its construction date with the District's Period of Significance. Additionally, its typology is associated with the District's cultural heritage value where it historically facilitated institutional, social, and community activities for the District and surrounding areas.

Contextually, the property shares a consistent low-rise, fine-grained built form with the other contributing properties on the block, where it is important in maintaining and supporting the historic main street character of the District.

Photo	General Information	
	Primary Address/es (Structure or Entrance Address/es)	735 Queen Street West
	Typology	Main Street Commercial Row
	Architectural Style	19th/20th Century Vernacular
Frank And Gak	Construction Date	c.1900s

#### Statement of Contribution

Located on the southwest corner of Queen Street West and Tecumseth and Street, the property contains a two-storey building.

The property has value for its vernacular architectural style, which reflects local design trends for commercial buildings in the late 19th and early 20th centuries within the District. Notable features of its design include, but are not limited to, its flat roof profile with parapet, decorative brick cladding, regular rhythm of flat headed window openings, and chamfered corner entrance at street level. Many of these features are carried over onto the property's east facade.

The property is associated through its construction date and typology with the District's Period of Significance.

Contextually, the property shares a consistent low-rise, fine-grained built form with the other contributing properties on the block, where it is important in maintaining and supporting the historic main street character of the District.

52

Photo	General Information	
N.	Primary Address/es (Structure or Entrance Address/es)	745 Queen Street West
	Typology	Main Street Commercial Row
	Architectural Style	19th/20th Century Vernacular
Barifada	Construction Date	c.1900s

Located on the south side of Queen Street West, west of Tecumseth Street, the property contains a two-storey building that has been over-clad.

The property has value for its vernacular architectural style, which reflects local design trends for commercial buildings in the late 19th and early 20th centuries within the District. Notable features of its design include, but are not limited to, its gable roof profile, regular rhythm of window openings, and street level storefront.

The property is associated through its construction date and typology with the District's Period of Significance.

Contextually, the property shares a consistent low-rise, fine-grained built form with the other *contributing properties* on the block, where it is important in maintaining and supporting the historic main street character of the District.



General Information	
Primary Address/es (Structure or Entrance Address/es)	749 Queen Street West (749A and 749B Queen Street West)
Typology	Main Street Commercial Row
Architectural Style	19th/20th Century Vernacular
Construction Date	c.1880s

#### **Statement of Contribution**

Located on the south side of Queen Street West, west of Tecumseth Street, the property contains a two-storey building.

The property has value for its vernacular architectural style, which reflects local design trends for commercial buildings in the late 19th and early 20th centuries within the District. Notable features of its design include, but are not limited to, its flat roof profile with cornice, decorative brick cladding, regular rhythm of segmental arch windows with brick voussoirs, chamfered corner, and street level storefront. Some of these features are carried over onto the property's west façade.

The property is associated through its construction date and typology with the District's Period of Significance.

Contextually, the property shares a consistent low-rise, fine-grained built form with the other *contributing properties* on the block, where it is important in maintaining and supporting the historic main street character of the District.



<b>General Information</b>	
Primary Address/es (Structure or Entrance Address/es)	753 Queen Street West (755 Queen Street West)
Typology	Main Street Commercial Row
Architectural Style	19th/20th Century Vernacular
Construction Date	c.1900s

Located on the south side of Queen Street West, mid-block between Tecumseth and Niagara Streets, the property contains a three-storey building.

The property has value for its vernacular architectural style, which reflects local design trends for commercial buildings in the late 19th and early 20th centuries within the District. Notable features of its design include, but are not limited to, its flat roof profile with cornice and bracket, decorative brick cladding with quoins and recessed panels, regular rhythm of rectangular windows with rounded corners and brick voussoirs, and a street level storefront.

The property is associated through its construction date and typology with the District's Period of Significance.

Contextually, the property's low-rise, fine-grained built form contributes to a consistent historic *streetwall* between the laneway west of Tecumseth Street and Niagara Street. As a result, the property maintains and supports the historic main street character of the District.

Photo	General Information	
	Primary Address/es (Structure or Entrance Address/es)	757 Queen Street West (759 Queen Street West)
	Typology	Main Street Commercial Row
	Architectural Style	19th/20th Century Vernacular
ANONG'S FRUIT MARKET	Construction Date	c.1880s

#### Statement of Contribution

Located on the south side of Queen Street West, mid-block between Tecumseth and Niagara Streets, the property contains a three-storey building.

The property has value for its vernacular architectural style, which reflects local design trends for commercial buildings in the late 19th and early 20th centuries within the District. Notable features of its design include, but are not limited to, its mansard roof profile with dormer windows, regular rhythm of windows, and street level storefront.

The property is associated through its construction date and typology with the District's Period of Significance.

Contextually, the property's low-rise, fine-grained built form contributes to a consistent historic *streetwall* between the laneway west of Tecumseth Street and Niagara Street. As a result, the property maintains and supports the historic main street character of the District.

54



General Information	
Primary Address/es (Structure or Entrance Address/es)	765 Queen Street West (761 Queen Street West)
Typology	Landmark
Architectural Style	Gothic Revival
Construction Date	c.1900s

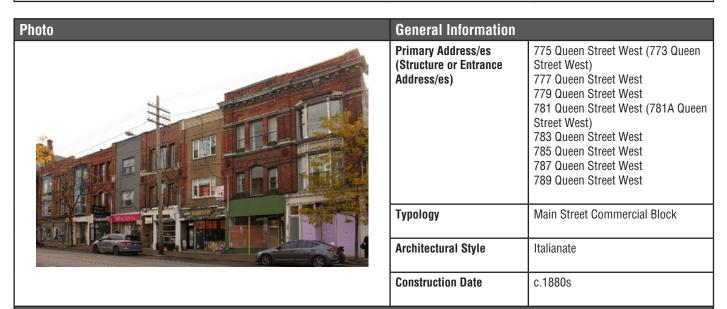
#### **Statement of Contribution**

Located on the south side of Queen Street West, mid-block between Tecumseth and Niagara Streets, the property contains a three-storey former church building with a four-storey tower, formerly known as the Euclid Avenue Methodist Church. It has since been converted into mixed-use.

The property has value for being representative of the Gothic Revival architectural style. Notable features of its design include, but are not limited to, its complex roof profile with parapet and gables, wood brackets under the eaves, asymmetric façade arrangement, decorative brick cladding with stone details, buttresses, pointed arch windows with hoodmoulds and flat headed window openings with stone lintels, stone sills, trefoil and quatrefoil tracery in the glazing, lead patterns in the glazing, pointed arch openings for the main entrances with transom windows, and squared tower with belfry and parapet.

The property is associated through its construction date with the District's Period of Significance, where it historically facilitated institutional, social, and community activities for the District and surrounding areas.

Contextually, the design, scale, and massing of the property's built form is prominent within the *adjacent* streetscape, which is a key characteristic of a landmark building and contributes to its role as a well-known marker within the District.



#### **Statement of Contribution**

Located on the south side of Queen Street West, mid-block between Tecumseth and Niagara Streets, the eight properties contain a three-storey building block.

The properties have value for being representative of the Italianate architectural style. Notable features of their design include, but are not limited to, their shared flat roof profile with parapet supported by pilasters; decorative brick cladding; regular rhythm of flat headed and segmental arch window openings; two-storey, canted bay windows with wood panels, pilasters, and cornices; terracotta, wood, and stone ornamentation, and street level storefronts including intact leaded glass in the transom window at 775 Queen Street West, and intact cornices on the storefronts at 783 and 789 Queen Street West. Additionally, 787 and 789 Queen Street West retain an expressed cornice below their shared parapet.

The properties are associated through their construction date and typology with the District's Period of Significance.

Contextually, the properties' low-rise, fine-grained built forms contribute to a consistent historic *streetwall* between the laneway west of Tecumseth Street and Niagara Street. As a result, the properties maintain and support the historic main street character of the District.



General Information	
Primary Address/es (Structure or Entrance Address/es)	791 Queen Street West 793 Queen Street West 795 Queen Street West 797 Queen Street West
Typology	Main Street Commercial Row
Architectural Style	19th/20th Century Vernacular
Construction Date	c.1880s

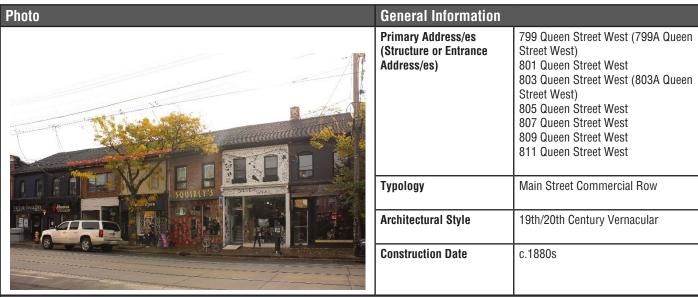
#### Statement of Contribution

Located on the south side of Queen Street West, mid-block between Tecumseth and Niagara Streets, the four properties contain a row of twostorey buildings.

The properties have value for their vernacular architectural style, which reflects local design trends for commercial buildings in the late 19th and early 20th centuries within the District. Notable features of their design include, but are not limited to, their shared flat roof profile with cornice, brick cladding, mostly regular rhythm of window openings, and street level storefronts.

The properties are associated through their construction date and typology with the District's Period of Significance.

Contextually, the properties' low-rise, fine-grained built forms contribute to a consistent historic *streetwall* between the laneway west of Tecumseth Street and Niagara Street. As a result, the properties maintain and support the historic main street character of the District.



#### Statement of Contribution

Located on the south side of Queen Street West, mid-block between Tecumseth and Niagara Streets, the seven properties contain a row of twostorey buildings.

The properties have value for their vernacular architectural style, which reflects local design trends for commercial buildings in the late 19th and early 20th centuries within the District. Notable features of their design include, but are not limited to, their shared gable roof profile with dentils beneath the eaves, brick cladding, regular rhythm of window openings (excepting 803 Queen Street West) where the majority retain their segmental arches and brick voussoirs, and street level storefronts including an intact cornice at 805 Queen Street West.

The properties are associated through their construction date and typology with the District's Period of Significance.

Contextually, the properties' low-rise, fine-grained built forms contribute to a consistent historic *streetwall* between the laneway west of Tecumseth Street and Niagara Street. As a result, the properties maintain and support the historic main street character of the District.

CITY OF TORONTO NOVEMBER 2024

Photo			
and as to		1 North No	
		R VI	
In Stephant	ME	KAN	
The The Party of t			
		0	

General Information	
Primary Address/es (Structure or Entrance Address/es)	813 Queen Street West (813A Queen Street West) 815 Queen Street West (817 Queen Street West)
Typology	Main Street Commercial Block
Architectural Style	Queen Anne Revival
Construction Date	c.1880s

Located on the south side of Queen Street West, mid-block between Tecumseth and Niagara Streets, the two properties contain a two-and-a-halfstorey building block.

The properties have value for being representative of the Queen Anne Revival architectural style. Notable features of their design include, but are not limited to, their shared cross-gable roof profile with central gable and dormer windows, decorative brick cladding, regular rhythm of segmental arch windows with brick voussoirs and hoodmoulds with prominent keystones, a pointed arch window in the gable, and street level storefronts.

The properties are associated through their construction date and typology with the District's Period of Significance.

Contextually, the properties' low-rise, fine-grained built forms contribute to a consistent historic *streetwall* between the laneway west of Tecumseth Street and Niagara Street. As a result, the properties maintain and support the historic main street character of the District.



<b>General Information</b>	
Primary Address/es (Structure or Entrance Address/es)	<ul> <li>819 Queen Street West</li> <li>821 Queen Street West</li> <li>823 Queen Street West</li> <li>827 Queen Street West</li> <li>831 Queen Street West</li> <li>833 Queen Street West</li> </ul>
Typology	Main Street Commercial Row
Architectural Style	19th/20th Century Vernacular
Construction Date	c.1880s

#### **Statement of Contribution**

Located on the south side of Queen Street West, east of Niagara Street, the six properties contain a row of two-storey buildings of which 819, 823, 827, 831, and 833 Queen Street West have been over-clad.

The properties have value for their vernacular architectural style, which reflects local design trends for commercial buildings in the late 19th and early 20th centuries within the District. Notable features of their design include, but are not limited to, their shared gable roof profile, rhythm of paired or centered window openings, and street level storefronts. Additionally, 827 Queen Street West retains its segmental arch window openings and dentils beneath the eaves.

The properties are associated through their construction date and typology with the District's Period of Significance.

Contextually, the properties' low-rise, fine-grained built forms contribute to a consistent historic *streetwall* between the laneway west of Tecumseth Street and Niagara Street. As a result, the properties maintain and support the historic main street character of the District.



General Information	
Primary Address/es (Structure or Entrance Address/es)	859 Queen Street West 861 Queen Street West 863 Queen Street West 865 Queen Street West 867 Queen Street West 869 Queen Street West
Typology	Main Street Commercial Row
Architectural Style	Edwardian Classicism
Construction Date	c.1910s

#### **Statement of Contribution**

Located on the south side of Queen Street West, mid-block between Niagara Street and Walnut Avenue, the six properties contain a two-storey building. The property at 861 Queen Street West has been over-clad.

The properties have value for being representative of the Edwardian Classicism architectural style. Notable features of their design include, but are not limited to, their shared flat roof profile, decorative brick cladding with stone details, regular rhythm of segmental arch windows with brick voussoirs, and street level storefronts including Historic Storefronts at 863 and 865 Queen Street West (see Schedule 2).

The properties are associated through their construction date and typology with the District's Period of Significance.

Contextually, the properties share a consistent low-rise, fine-grained built form, where they are important in maintaining and supporting the historic main street character of the District.

Photo	General Information	
	Primary Address/es (Structure or Entrance Address/es)	<ul> <li>875 Queen Street West (875A</li> <li>Queen Street West)</li> <li>877 Queen Street West (879 Queen</li> <li>Street West)</li> <li>881 Queen Street West</li> <li>883 Queen Street West</li> <li>887 Queen Street West (885 Queen</li> <li>Street West)</li> <li>889 Queen Street West (891 Queen</li> <li>Street West)</li> <li>893 Queen Street West</li> <li>895 Queen Street West</li> </ul>
	Typology	Main Street Commercial Block
	Architectural Style	Edwardian Classicism
	Construction Date	c.1880s

#### Statement of Contribution

Located on the south side of Queen Street West, the eight properties contain a three-storey building designed as a cohesive block that spans from the southeast corner of Walnut Avenue and Queen Street West to mid-block between Strachan Avenue.

The properties have value for being representative of the Edwardian Classicism architectural style. Notable features of their design include, but are not limited to, their shared flat roof profile with parapet and pilasters, decorative brick cladding including stringcourses, regular rhythm of flat headed window openings with jack arch brick voussoirs and keystones, chamfered corner detail, and street level storefronts including Historic Storefronts at 877, 881, 883, 887, 889, and 893 Queen Street West (see Schedule 2). Some of these features are carried over onto the east façade of 875 Queen Street West. Additionally, 895 Queen Street West retains its expressed cornice.

The properties are associated through their construction date and typology with the District's Period of Significance.

Contextually, the properties' low-rise, fine-grained built forms contribute to an historic *streetwall* between Walnut and Strachan Avenues. As a result, the properties maintain and support the historic main street character of the District.

58



General Information	
Primary Address/es (Structure or Entrance Address/es)	905 Queen Street West
Typology	Landmark
Architectural Style	Georgian
Construction Date	1847
Heritage Status	Designated Part IV

#### **Statement of Contribution**

Located on the south side of Queen Street West, mid-block between Walnut and Strachan Avenue, the property contains a two-storey building known as the former John Farr House.

The property has value for being representative of the Georgian architectural style, with elements of the Classical Revival style. Notable features of its design include, but are not limited to, its hipped roof profile with chimney and projecting eaves, decorative brick cladding with quoins, symmetrical main façade, regular rhythm of six-over-six windows with jack arch lintels and keystones, and central entrance with cornice and entablature, transom window, and sidelights.

The property is associated with one of the District's earliest commercial businesses, the John Farr Brewery. Additionally, it is one of the oldest surviving buildings within the District, where it historically facilitated social and community activities for the District and surrounding areas.

Contextually, the design, scale, and massing of the property's built form are unique within the surrounding streetscape and reflect how the *adjacent*, later properties were planned around it. The property's age and placement contribute to its role as a well-known marker within the District.

Photo	General Information	
A A A A	Primary Address/es (Structure or Entrance Address/es)	907 Queen Street West (911 Queen Street West)
	Typology	Main Street Commercial Row
	Architectural Style	Queen Anne Revival
	Construction Date	c.1880s

#### **Statement of Contribution**

Located on the south side of Queen Street West, mid-block between Walnut and Strachan Avenues, the property contains a two-and-a-half-storey building.

The property has value for being representative of the Queen Anne Revival architectural style. Notable features of its design include, but are not limited to, its cross-gable roof profile with gable dormer with round arch window opening, decorative polychromatic brick cladding, flat headed window openings, and street level storefront.

The property is associated through its construction date and typology with the District's Period of Significance.

Contextually, the property's low-rise, fine-grained built form contributes to an historic *streetwall* between Walnut and Strachan Avenue. As a result, the property maintains and supports the historic main street character of the District.



<b>General Information</b>	
Primary Address/es (Structure or Entrance Address/es)	913 Queen Street West 915 Queen Street West 917 Queen Street West 919 Queen Street West
Typology	Main Street Commercial Block
Architectural Style	19th/20th Century Vernacular
Construction Date	c.1860s

#### **Statement of Contribution**

Located on the south side of Queen Street West, mid-block between Walnut and Strachan Avenues, the four properties contain a two-storey residential building block that was converted into mixed-use.

The properties have value for their vernacular architectural style, which reflects local design trends for commercial buildings in the late 19th and early 20th centuries within the District. Notable features of their design include, but are not limited to, their shared flat roof profile with central gable and cornice with brackets, decorative brick cladding, regular rhythm of window openings with rounded corners and brick voussoirs with keystones, and street level storefronts.

The properties are associated through their construction date and typology as precursors to the historical development trends that came to define the District's Period of Significance, and therefore they support the *cultural heritage value* of the District.

Contextually, the properties' low-rise, fine-grained built forms contribute to an historic *streetwall* between Walnut and Strachan Avenues. As a result, the properties maintain and support the historic main street character of the District.

#### Photo



General Information	
Primary Address/es (Structure or Entrance Address/es)	921 Queen Street West 923 Queen Street West 925 Queen Street West 927 Queen Street West
Typology	Main Street Commercial Block
Architectural Style	19th/20th Century Vernacular
Construction Date	c.1860s

#### Statement of Contribution

Located on the south side of Queen Street West, mid-block between Walnut and Strachan Avenues, the four properties contain a two-storey residential building block that was converted into mixed-use.

The properties have value for their vernacular architectural style, which reflects local design trends for commercial buildings in the late 19th and early 20th centuries within the District. Notable features of their design include, but are not limited to, their shared flat roof profile with central gable and cornice with brackets, decorative brick cladding, regular rhythm of window openings with rounded corners and brick voussoirs with keystones, and street level storefronts.

The properties are associated through their construction date and typology as precursors to the historical development trends that came to define the District's Period of Significance, and therefore they support the *cultural heritage value* of the District.

Contextually, the properties' low-rise, fine-grained built forms contribute to an historic *streetwall* between Walnut and Strachan Avenues. As a result, the properties maintain and support the historic main street character of the District.

Photo



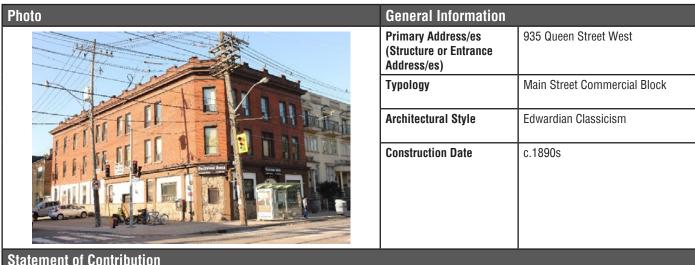
Primary Address/es (Structure or Entrance Address/es)	929 Queen Street West (931 Queen Street West)
Typology	Main Street Commercial Block
Architectural Style	19th/20th Century Vernacular
Construction Date	c.1880s

Located on the southeast corner of Queen Street West and Strachan Avenue, the property contains a two-storey building with a later one-storey addition.

The property has value for its vernacular architectural style, which reflects local design trends for commercial buildings in the late 19th and early 20th centuries within the District. Notable features of its design include, but are not limited to, evidence of its gable roof profile, brick cladding, regular rhythm of segmental arch windows on its second storey and mix of round arch and flat headed window openings on its first storey including a round arch over the main entrance, stone sills, and chimney stack. Many of these features are carried over onto the property's west facade.

The property is associated through its construction date and typology with the District's Period of Significance.

Contextually, the property's low-rise, fine-grained built form contributes to an historic streetwall between Walnut and Strachan Avenues, where it anchors the T-intersection and maintains views to the Trinity Bellwoods Park gate. As a result, the property maintains and supports the historic main street character of the District.



#### Statement of Contribution

Located on the southwest corner of Queen Street West and Strachan Avenue, the property contains a three-storey former hotel building that was known as Bromell House.

The property has value for being representative of the Edwardian Classicism architectural style. Notable features of its design include, but are not limited to, its flat roof profile with parapet and cornice with entablature, brick cladding, regular rhythm of jack arch window openings with brick voussoirs, and chamfered corner detail. Many of these features are carried over onto the property's east facade.

The property is associated through its construction date with the District's Period of Significance.

Contextually, the property's low-rise, fine-grained built form is important in maintaining and supporting the historic main street character of the District, where its chamfered corner detail anchors and accentuates the T-intersection and maintains views to the Trinity Bellwoods Park gate. As a result, the property maintains and supports the historic main street character of the District.




<b>General Information</b>	
Primary Address/es (Structure or Entrance Address/es)	955 Queen Street West (107A Crawford Street, 107B Craw- ford Street, 109A Crawford Street, 109B Crawford Street, 111 Crawford Street, 110 Massey Street, 112 Massey Street, 114 Massey Street, 116 Massey Street, 118 Massey Street, 120 Massey Street, 953A Queen Street West, 953 Queen Street West, 965 Queen Street West, 967 Queen Street West, and 969 Queen Street West)
Typology	Warehouse/Factory
Architectural Style	Edwardian Classicism
Construction Date	c.1920s

Located on the south side of Queen Street West, spanning the block between Massey and Crawford Streets, the property contains a four-storey former warehouse/factory building with raised basement that has been converted into multi-residential mixed-use, with a later five-storey *addition*. It was formerly known as the Patterson Candy Company Factory.

The property has value for being representative of the Edwardian Classicism architectural style. Notable features of its design include, but are not limited to, its flat roof profile with parapet, decorative polychromatic brick cladding, regular rhythm of flat headed window openings, buttress piers delineating the bays, raised bays at the corners with triangular parapets, recessed brick panels and aprons beneath the window sills, and a main entrance with round arch opening and round pediment with carved leaf details. Many of these features are carried over onto the property's east and west façades.

The property is associated through its construction date and original typology with the District's Period of Significance and historic large-scale manufacturing uses.

As a result, the property is important in maintaining and supporting the historic main street character of the District.



General Information	
Primary Address/es (Structure or Entrance Address/es)	993 Queen Street West (104 Craw- ford Street)
Typology	Warehouse/Factory
Architectural Style	19th/20th Century Vernacular
Construction Date	c.1900s

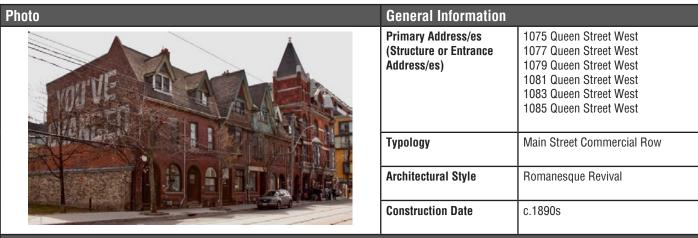
#### **Statement of Contribution**

Located on the south side of Queen Street West, spanning the block between Crawford and Shaw Streets, the property contains a five-storey former warehouse/factory building with raised basement that was known as the York Knitting Mills and has since been converted into a multi-unit residential building.

The property has value for its industrial vernacular architectural style, which reflects local design trends for warehouse and factory buildings in the late 19th and early 20th centuries within the District. Notable features of its design include, but are not limited to, its flat roof profile, brick cladding, regular rhythm of segmental arch window openings with brick voussoirs and flat headed window openings with stone lintels and sills, buttress piers delineating the bays, raised bays at the corners, stone courses, and a pair of round arch openings at the main entrance. Many of these features are carried over onto the property's west and east façades.

The property is associated through its construction date and typology with the District's Period of Significance and historic large-scale manufacturing uses.

As a result, the property is important in maintaining and supporting the historic main street character of the District.



#### **Statement of Contribution**

Located on the south side of Queen Street West, mid-block between White Squirrel Way and Dovercourt Road, the six properties contain a threeand-a-half-storey residential row building that has since been converted to mixed-use.

The properties have value for being representative of the Romanesque Revival (Richardsonian Romanesque) architectural style. Notable features of their design include, but are not limited to, their shared gable roof profile with dormer windows and gables with bargeboards, dentils, patterned shingles, and cornices; decorative brick cladding; a mix of round arch window openings with brick voussoirs and hoodmoulds, segmental arch window openings with brick voussoirs, and flat headed window openings with stone lintels; oriel windows; and recessed entrances within round and flat headed archways.

The properties are associated through their construction date with the District's Period of Significance.

As a result, the properties are important in maintaining and supporting the historic main street character of the District, where their low-rise, finegrained built form contributes to the consistent historic *streetwall* between Paul E. Garfinkle Park and Dovercourt Road.



<b>General Information</b>	
Primary Address/es (Structure or Entrance Address/es)	1089 Queen Street West (1087 Queen Street West)
Typology	Landmark
Architectural Style	Queen Anne Revival
Construction Date	1889
Heritage Status	Designated Part IV

#### Statement of Contribution

Located on the southeast corner of Queen Street West and Dovercourt Road, the property contains a three-storey building with four-storey corner tower known as the Great Hall.

The property has value for being representative of the Queen Anne Revival architectural style. Notable features of its design include, but are not limited to, its hipped roof profile with projecting turret, spire, and chimneys, cross gables and dormer window, decorative chimneys and cornice; decorative brick cladding; stone stringcourses; regular rhythm of round arch window openings with brick voussoirs and flat headed window openings with stone lintels; oriel windows with decorative wood mullions; three-storey corner oriel window; four-storey squared corner tower with pyramidal roof; first storey cornice and pilasters, and a recessed main entrance. Many of these features are carried over onto the property's west façade.

The property is associated through its construction date with the District's Period of Significance, where it historically facilitated, and continues to facilitate, social and community activities for the District and surrounding areas.

Contextually, the design, scale and massing of the property's built form is prominent within the *adjacent* streetscape, which is a key characteristic of a landmark building and contributes to its role as a well-known marker within the District.

General Information	
Primary Address/es (Structure or Entrance Address/es)	1115 Queen Street West
Typology	Landmark
Architectural Style	Edwardian Classicism
Construction Date	1908
Heritage Status	Designated Part IV

#### Statement of Contribution

Located on the southeast corner of Queen Street West and Lisgar Street, the property contains a one-storey former Carnegie library building on a raised basement that has been converted into a mixed-use space currently known as the Theatre Centre.

The property has value for being representative of the Edwardian Classicism architectural style designed according to Beaux-Arts principles. Notable features of its design include, but are not limited to, its truncated hipped roof profile with extended eaves, expressed cornice and entablature; symmetrical façade; decorative brick and stone cladding including panels and quoins; regular rhythm of window openings with stone jack arch lintels; stone stringcourses; stone pilasters with capitals; projecting central bay with carved lettering and datestone in the parapet above a main entrance set in a stone surround with decorative pediment on carved corbels, transom window, and staircase. Many of these features are carried over onto the property's west and east façades.

The property is associated through its construction date with the District's Period of Significance, where it historically facilitated, and continues to facilitate, social and community activities for the District and surrounding areas.

Contextually, the design, scale, and massing of the property's built form is prominent within the *adjacent* streetscape, which is a key characteristic of a landmark building and contributes to its role as a well-known marker within the District.



General Information	
Primary Address/es (Structure or Entrance Address/es)	1117 Queen Street West
Typology	Landmark
Architectural Style	Beaux-Arts
Construction Date	1903
Heritage Status	Designated Part IV

Located on the southwest corner of Queen Street West and Lisgar Street, the property contains a two-storey former postal station with raised basement, formerly known as "Postal Station C."

The property has value for being representative of the Beaux-Arts architectural style. Notable features of its design include, but are not limited to, its flat roof profile with 'Postal Station C' parapet sign and expressed metal cornice with entablature supported by pilasters and piers; symmetrical façades; projecting corner bays; brick cladding with stone detailing; regular rhythm of flat headed window openings on the second storey and round arch window openings on the first storey with brick voussoirs; continuous stone lintel and sill courses; and rusticated stone base. Many of these features are carried over onto all four façades of the building.

The property is associated through its construction date with the District's Period of Significance, where it historically facilitated institutional, social, and community activities for the District and surrounding areas.

Contextually, the design, scale, and massing of the property's built form is prominent within the *adjacent* streetscape, which is a key characteristic of a landmark building and contributes to its role as a well-known marker within the District.

#### Schedule 2

The table below reflects the historic storefront analysis pertaining to *contributing properties* in the District. The first column provides a reference number (Ref. No.) corresponding to the line number in the "Statements of Contribution." The second column (Address) includes photo records of each analyzed storefront. The third column (Historic Documents) features archival photography, the earliest photo available of the property, and/or links to relevant archival documents. Finally, the Historic Components column provides a point form description of historic components.

The list of historic components is a non-exhaustive description of readily identifiable historic components based on visual observation during the field review and informed by archival sources where available. The table also includes some storefronts for which no archival photographic evidence of a previous condition has been located, and the general configuration and composition of storefront elements is similar to other examples for which archival photos are available, and at least two components still exist that appear original or *restored*.

APPENDICES | WEST QUEEN WEST HCD PLAN

#### **Historic Storefronts**

### Ref Address

1. 662 Queen Street West





**Historic Documents** 


City of Toronto Archives, 1990

Historic Components

The property at 662 Queen Street West is a mid-block property with one primary elevation.

The historic components include, but are not limited to:

- General configuration and composition.
- Recessed storefront entry and separate upper unit entry (one to either side of the storefront fenestration), each with side wall panelling.
- Cornice, pilasters, capitals/ brackets, fenestration with transom windows, and base.



#### **Historic Storefronts**

### Ref Address

2. 670 Queen Street West





#### Historic Documents

#### Archival Photo(s):



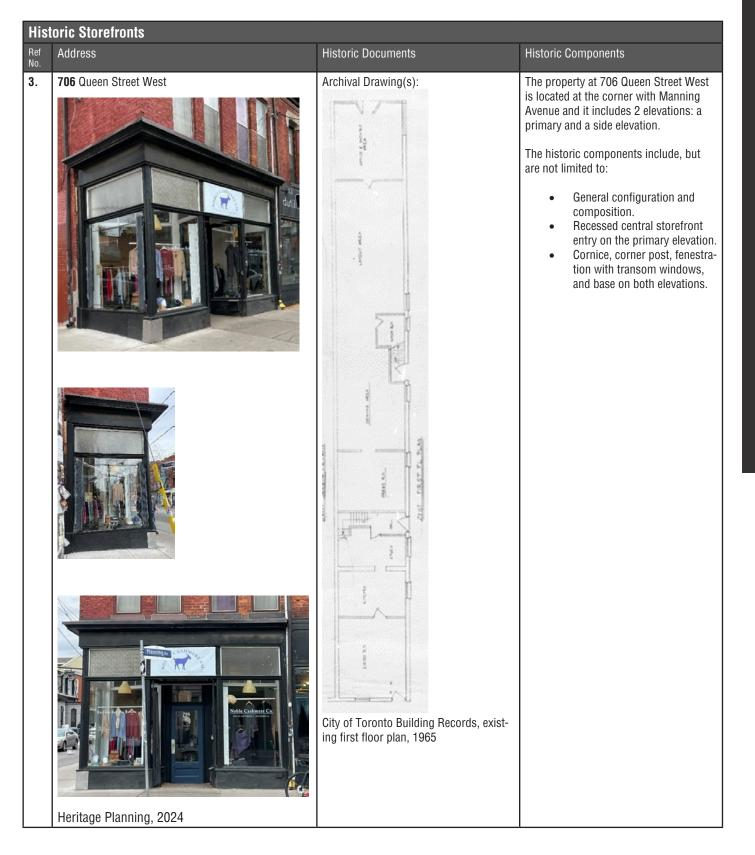
City of Toronto Building Records, 1954

#### Historic Components

The property at 670 Queen Street West is a mid-block property with one primary elevation. It is part of a pair together with 672 Queen Street West.

The historic components include, but are not limited to:

- General configuration and composition.
- Central recessed storefront entry.
- Cornice, bracket detailing, fenestration, and transom window at storefront entry base.



Hist	istoric Storefronts					
Ref No.	Address	Historic Documents	Historic Components			
4.	863 Queen Street West	N/A	<ul> <li>The property at 863 Queen Street</li> <li>West is a mid-block property with one primary elevation. It is part of a pair together with 865 Queen Street West.</li> <li>The historic components include, but are not limited to: <ul> <li>General configuration and composition.</li> <li>Recessed central entrance.</li> <li>Cornice, fenestration with transom windows with lead came design, colonnettes, and base.</li> </ul> </li> </ul>			
	With the second seco					

Historic Storefronts								
Ref No.	Address	Historic Documents	Historic Components					
5.	<image/>	N/A	<ul> <li>The property at 865 Queen Street West is a mid-block property with one primary elevation. It is part of a pair together with 863 Queen Street West.</li> <li>The historic components include, but are not limited to: <ul> <li>General configuration and composition.</li> <li>Recessed central entrance.</li> <li>Cornice, transom windows with lead came design, colon- nettes, and base.</li> </ul> </li> </ul>					
	ZUMEL & CO         ZUMEL & CO         Visit of the second s							

#### **Historic Storefronts**

Address

#### Ref No. 876 Queen Street West 6.





# **Historic Documents** Archival Drawing(s): Ô

City of Toronto Building Records, extract, first floor plan, 1986

FIRST FLOOR PLAN

SCALE

1/4\*= 1'-0\*

18

N Buy pulling

#### Historic Components

The property at 876 Queen Street West is a mid-block property with one primary elevation.

The historic components include, but are not limited to:

- General configuration and • composition.
- Recessed storefront entry and separate upper unit entry (one to either side of the storefront fenestration).
- Cornice, brackets detailing, fenestration, metal colon-• nettes, and base.

## **Historic Storefronts**

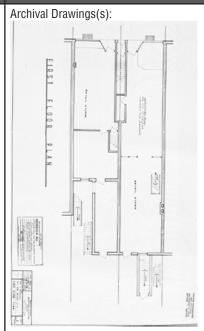
#### Ref Address No.

7. 877 Queen Street West









**Historic Documents** 

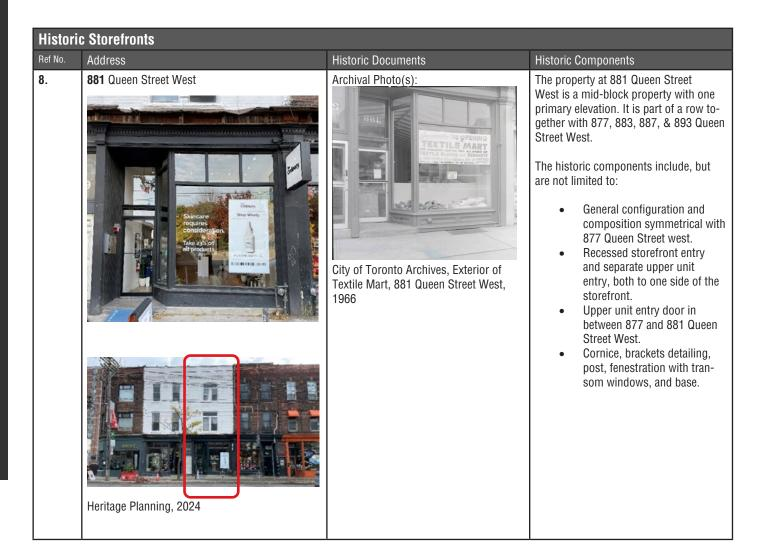
City of Toronto Building Records, first floor plan, 877-881 Queen Street West, 1969

#### Historic Components

The property at 877 Queen Street West is a mid-block property with one primary elevation. It is part of a row together with 881, 883, 887, & 893 Queen Street West.

The historic components include, but are not limited to:

- General configuration and composition symmetrical with 881 Queen Street West.
- Recessed storefront entry and separate upper unit entry, both to one side of the storefront.
- Upper unit entry door in between 877 and 881 Queen Street West.
- Cornice, brackets detailing, post, fenestration with transom windows, and base.



His	Historic Storefronts				
Ref No.	Address	Historic Documents	Historic Components		
9.	<image/>	N/A	<ul> <li>The property at 883 Queen Street</li> <li>West is a mid-block property with one primary elevation. It is part of a row together with 877, 881, 887, &amp; 893 Queen Street West.</li> <li>The historic components include, but are not limited to: <ul> <li>General configuration and composition symmetrical with 887 Queen Street West.</li> <li>Recessed storefront entry and separate upper unit entry, both to one side of the storefront.</li> <li>Upper unit entry door in between 883 and 887 Queen Street West.</li> <li>Cornice, brackets detailing, post, fenestration with transom windows, and base.</li> </ul> </li> </ul>		
	With the second seco				

### **Historic Storefronts**

#### Ref Address No.

#### **10. 887** Queen Street West

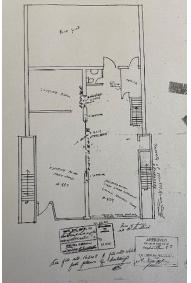






#### Historic Documents

#### Archival Drawing(s):



City of Toronto Building Records, 887 Queen Street West, 1963

#### Historic Components

The property at 887 Queen Street West is a mid-block property with one primary elevation. It is part of a row together with 877, 881, 887, & 893 Queen Street West.

The historic components include, but are not limited to:

- General configuration and composition symmetrical with 883 Queen Street West.
- Recessed storefront entry and separate upper unit entry, both to one side of the storefront.
- Upper unit entry door in between 883 and 887 Queen Street West.
- Cornice, brackets detailing, post, fenestration with transom windows.

#### **Historic Storefronts**

# Ref Address

11. 889 Queen Street West



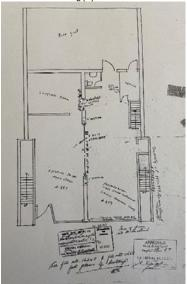




Heritage Planning, 2024

#### Historic Documents

#### Archival Drawing(s):



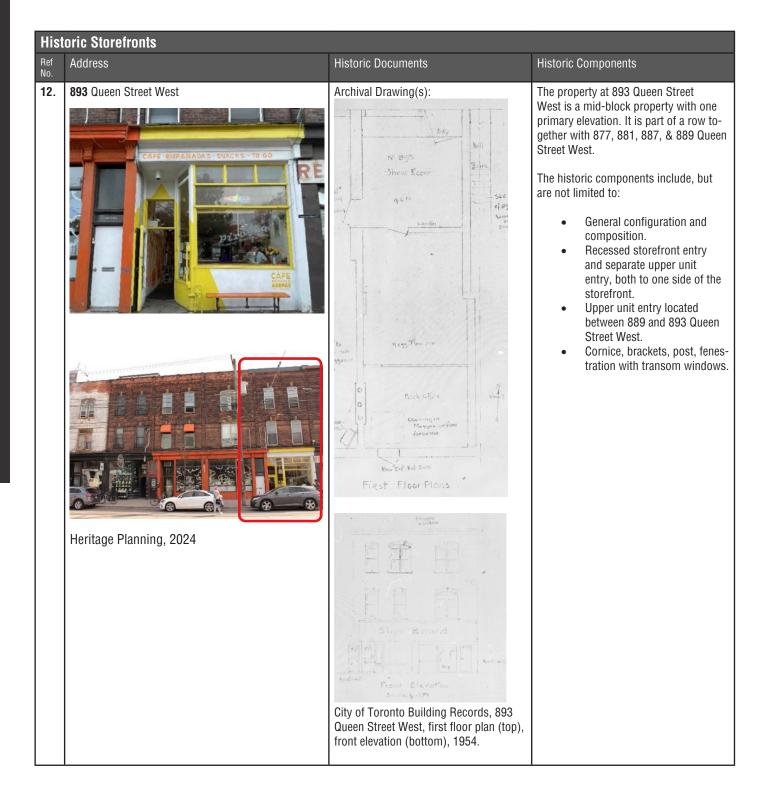
City of Toronto Building Records, 887 (and showing also 889) Queen Street West, 1963

#### Historic Components

The property at 889 Queen Street West is a mid-block property with one primary elevation. It is part of a row together with 877, 881, 887, & 893 Queen Street West. The unit was joined to 887 Queen Street West through interior *alterations* c. 1960s.

The historic components include, but are not limited to:

- General configuration and composition.
- Former storefront entry bay converted to window c. 1960s; storefront entry at 887.
- Separate upper unit entry is to one side of the storefront, located between 889 and 893 Queen Street West.
- Cornice, brackets detailing, post, fenestration with transom windows, post.



CITY OF TORONTO NOVEMBER 2024

His	Historic Storefronts					
Ref No.	Address	Historic Documents	Historic Components			
13.	960 Queen Street West	N/A	<ul> <li>The property at 960 Queen Street West is a mid-block property with one primary elevation. It is part of a pair together with 962 Queen Street West.</li> <li>The historic components include, but are not limited to:</li> <li>General configuration and composition, symmetrical with its pair.</li> <li>Recessed storefront and sepa- rate upper unit entry, both to one side of the storefront.</li> <li>Cornice, fenestration with transom windows, and tran- som mullion.</li> </ul>			
	With the second secon					

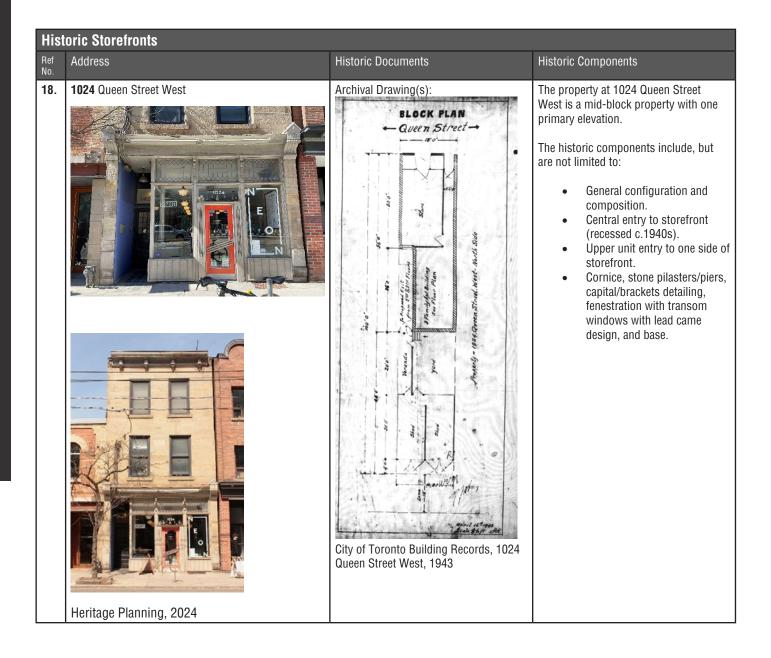
His	Historic Storefronts				
Ref No.	Address	Historic Documents	Historic Components		
14.	962 Queen Street West	N/A	<ul> <li>The property at 962 Queen Street West is a mid-block property with one primary elevation. It is part of a pair together with 960 Queen Street West.</li> <li>The historic components include, but are not limited to: <ul> <li>General configuration and composition, symmetrical with its pair.</li> <li>Recessed storefront and sepa- rate upper unit entry, both to one side of the storefront.</li> <li>Cornice, fenestration with transom windows, and tran- som mullion.</li> </ul> </li> </ul>		
	With the sector of the secto				

Hist	Historic Storefronts				
Ref No.	Address	Historic Documents	Historic Components		
15.	<image/>	N/A	<ul> <li>The property at 978 Queen Street West is a mid-block property with one primary elevation.</li> <li>The historic components include, but are not limited to: <ul> <li>General configuration and composition.</li> <li>Central recessed entry to storefront.</li> <li>Cornice, bracket detailing, fenestration with transom windows with lead came design and metal colonnettes, and base.</li> </ul> </li> </ul>		
	With the second secon				

## **Historic Storefronts** Ref No. Address Historic Documents Historic Components 16. 980 Queen Street West Archival Photo(s): The property at 980 Queen Street West is a mid-block property with one primary elevation. The historic components include, but are not limited to: General configuration and • composition. Central recessed entry to storefront. Cornice, pilasters/piers, capi-tal/brackets detailing, posts, fenestration with transom windows with lead came City of Toronto Archives, 1990 • A design, and base. Heritage Planning, 2024

His	Historic Storefronts				
Ref No.	Address	Historic Documents	Historic Components		
17.	<image/>	N/A	<ul> <li>The property at 988 Queen Street West is a mid-block property with one primary elevation.</li> <li>The historic components include, but are not limited to: <ul> <li>General configuration and composition.</li> <li>Recessed storefront entry and separate upper unit entry, one to either side of the storefront.</li> <li>Cornice, pilasters/capital detailing, fenestration with transom windows with lead came design, and base.</li> </ul> </li> </ul>		
	Heritage Planning, 2024				

APPENDICES | WEST QUEEN WEST HCD PLAN




# **Historic Storefronts** Ref No. Address **Historic Documents** Historic Components The property at 1160 Queen Street West is a mid-block property with one 19. 1160 Queen Street West Archival Photo(s): primary elevation. The historic components include, but are not limited to: INabstracto General configuration and • composition. Recessed central storefront entry. City of Toronto Archives1993. Cornice, fenestration, and base. **INabstracte** Heritage Planning, 2024

Hist	Historic Storefronts				
Ref No.	Address	Historic Documents	Historic Components		
20.	<image/>	N/A	<ul> <li>The property at 1168 Queen Street West is a mid-block property with one primary elevation.</li> <li>The historic components include, but are not limited to: <ul> <li>General configuration and composition symmetrical with 1170 Queen Street West.</li> <li>Recessed entry to one side of the storefront.</li> <li>Cornice, pilaster/capital details, fenestration, transom with transom windows, and base.</li> </ul> </li> </ul>		
	Heritage Planning, 2024				

His	Historic Storefronts				
Ref No.	Address	Historic Documents	Historic Components		
21.	1170 Queen Street West	N/A	<ul> <li>The property at 1170 Queen Street West is a mid-block property with one primary elevation.</li> <li>The historic components include, but are not limited to: <ul> <li>General configuration and composition symmetrical with 1168 Queen Street West.</li> <li>Recessed entry to one side of the storefront.</li> <li>Cornice, pilaster/capital details, fenestration, with tran- som windows, and base.</li> </ul> </li> </ul>		
	Heritage Planning, 2024				

#### Historic Storefronts Ref Address

## Ref Address No. **1204** Queen Street West





Heritage Planning, 2024.

# Archival Photo(s):

Toronto Public Library, 1901

**Historic Documents** 



Toronto Public Library, 1952



#### Historic Components

The property at 1204 Queen Street West is located at the corner with Gladstone Avenue and it includes 2 elevations: a primary and a side elevation. It contains a row of 3 storefronts on the property's primary elevation, each with one primary elevation.

The historic components include, but are not limited to:

- General configuration and composition.
- Cornice, stone piers/ pilasters, capital details.
- Recessed storefront entries, fenestration with transom windows, and base.

# E. List of Non-Contributing Properties

No.	Primary Address	Street Name	Structure Address/ Entrance Address
1.	1B	Givins Street	
2.	10	Givins Street	
3.	1D	Givins Street	
4.	1E	Givins Street	
5.	1F	Givins Street	
6.	2	Ossington Avenue	
7.	594-596	Queen Street West	
8.	598	Queen Street West	596 Queen Street West
9.	604	Queen Street West	
10.	610	Queen Street West	
11.	614	Queen Street West	
12.	616	Queen Street West	6 Markham Street 618 A Queen Street West 618 Queen Street West
13.	622	Queen Street West	
14.	624	Queen Street West	
15.	642	Queen Street West	
16.	655	Queen Street West	
17.	657	Queen Street West	
18.	659	Queen Street West	178 Bathurst Street
19.	663	Queen Street West	663 A Queen Street West
20.	665	Queen Street West	
21.	667	Queen Street West	
22.	674	Queen Street West	
23.	677	Queen Street West	
24.	679	Queen Street West	
25.	685	Queen Street West	
26.	686	Queen Street West	
27.	690	Queen Street West	
28.	699	Queen Street West	
29.	701	Queen Street West	
30.	705	Queen Street West	
31.	707	Queen Street West	
32.	709	Queen Street West	709 A Queen Street West
33.	711-713	Queen Street West	
34.	714	Queen Street West	
35.	716	Queen Street West	716 A Queen Street West
36.	718	Queen Street West	718 A Queen Street West

No.	Primary	Street Name	Structure Address/
	Address		Entrance Address
37.	739	Queen Street West	737 Queen Street West 741 Queen Street West
38.	740	Queen Street West	742 A Queen Street West 742 Queen Street West
39.	751	Queen Street West	
40.	780	Queen Street West	1 Gore Vale Avenue
41.	825	Queen Street West	
42.	829	Queen Street West	
43.	835-837	Queen Street West	
44.	839	Queen Street West	
45.	841	Queen Street West	
46.	843	Queen Street West	
47.	845	Queen Street West	
48.	847	Queen Street West	
49.	849	Queen Street West	
50.	851	Queen Street West	
51.	871-873	Queen Street West	
52.	897	Queen Street West	
53.	901	Queen Street West	899 Queen Street West 903 Queen St W
54.	924	Queen Street West	926 Queen Street West
55.	928	Queen Street West	928 A Queen Street West
56.	930	Queen Street West	932 Queen Street West
57.	937	Queen Street West	
58.	938	Queen Street West	
59.	939	Queen Street West	
60.	941	Queen Street West	
61.	943	Queen Street West	
62.	944	Queen Street West	
63.	945	Queen Street West	
64.	947	Queen Street West	
65.	949	Queen Street West	
66.	952	Queen Street West	
67.	964	Queen Street West	
68.	968	Queen Street West	966 Queen Street West
69.	970	Queen Street West	972 Queen Street West
70.	1000	Queen Street West	
71.	1006	Queen Street West	1010 Queen Street West
72.	1050	Queen Street West	1050 A Queen Street West
73.	1052	Queen Street West	

No.	Primary Address	Street Name	Structure Address/ Entrance Address
74.	1056*	Queen Street West	
75.	1088	Queen Street West	
76.	1090	Queen Street West	
77.	1093	Queen Street West	106 Dovercourt Road 1095 Queen Street West 1099 Queen Street West 1101 Queen Street West
78.	1096	Queen Street West	
79.	1106	Queen Street West	1108 Queen Street West
80.	1119	Queen Street West	
81.	1124	Queen Street West	
82.	1126	Queen Street West	
83.	1136	Queen Street West	
84.	1138	Queen Street West	
85.	1140	Queen Street West	
86.	1142	Queen Street West	
87.	1144	Queen Street West	
88.	1149-1153	Queen Street West	1151 Queen Street West
89.	1169	Queen Street West	1171 Queen Street West 1155 Queen Street West 1155-1171 Queen Street West 1157 Queen Street West 1159 Queen Street West 1161 Queen Street West 1163 Queen Street West 1165 Queen Street West 1173 Queen Street West 1175 Queen Street West 1179 A Queen Street West 1179 B Queen Street West
90.	1181	Queen Street West	1187 Queen Street West
91.	1220	Queen Street West	

## Total:

Non-Contributing Properties:

91

\*Note: While the property itself is classified as non-contributing, a mature American Elm tree is located at the northwest corner of the property. Any proposed impact to this tree will involve review by Urban Forestry staff in consultation with Heritage Planning to confirm whether the tree should be subject to any additional protections.

# F. Transition

This Plan does not apply to those approvals identified in Appendix "F" (the "Listed Approvals"). For clarity such Listed Approvals are inclusive of instruments that have been approved in principle, either by a decision of Council or the Ontario Land Tribunal, or successor, and of any pending or subsequent site plan applications which implement such approvals.

This Plan also does not apply to any modifications or changes to such Listed Approvals provided that such modifications or changes are substantially in accordance with the Conservation Plan related to the Listed Approval, if a Conservation Plan was required as part of the earlier application. For the purposes of this appendix, "approved in principle" shall mean an approval by City Council or the Ontario Land Tribunal, or successor, approving a proposal in principle, but does not require bills to have been adopted by Council or a final Order from the Ontario Land Tribunal, or successor.

This appendix shall not be interpreted as to exclude or exempt a property from this Plan should a *new development* application(s) be proposed on a property that is not substantially in accordance with such Listed Approval.

Address & Application Number	Date of Decision	File/Item Number	By-law

92

