Wanless and Kappele Intersection Safety Improvements Public Information Event

May 17, 2018 7:00 p.m. to 8:30 p.m.

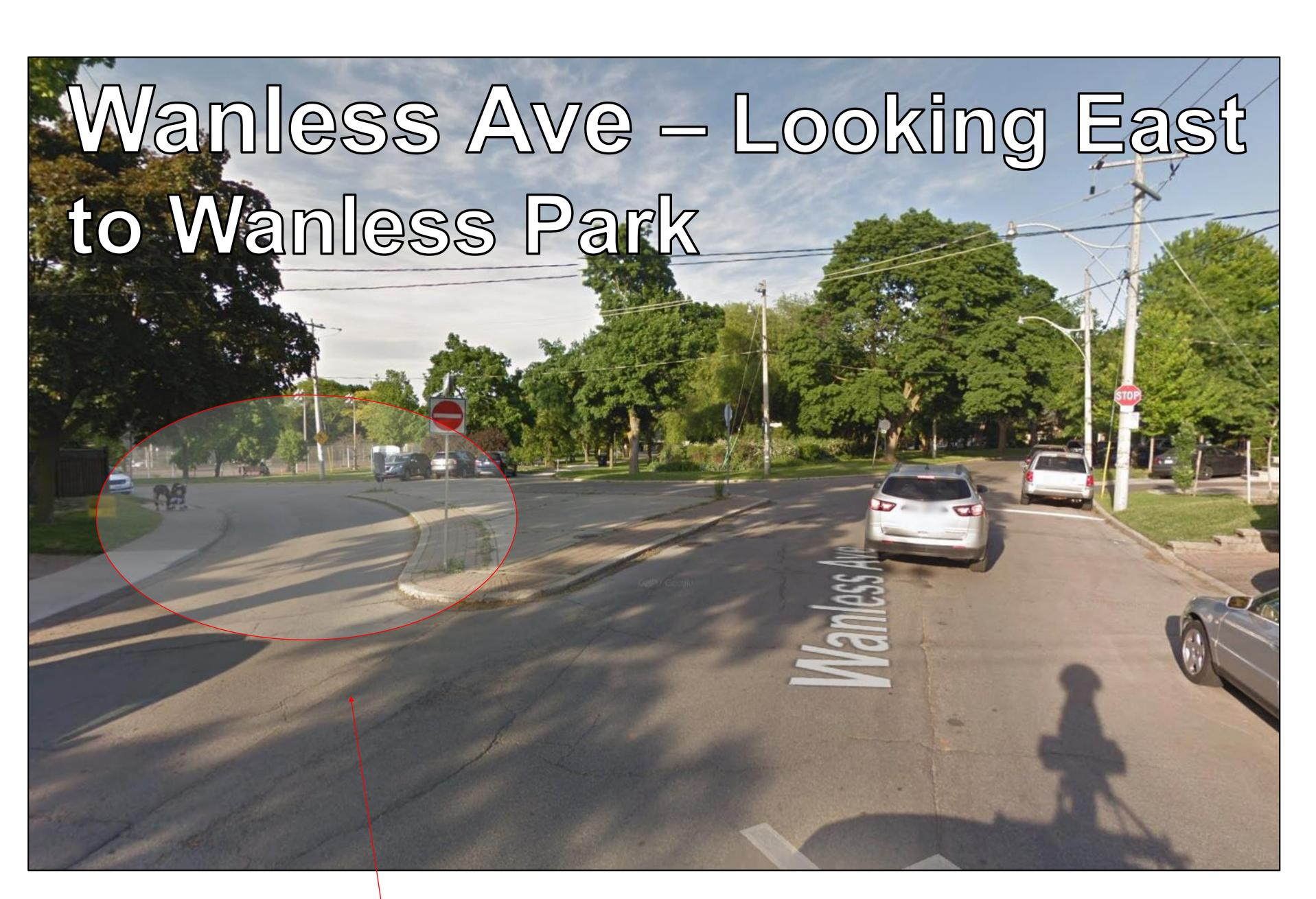


Project Background

- Local residents identified a desire to beautify the traffic island at Wanless & Kappele as part of the City's Neighbourhood Improvement program
- City staff reviewed the site and identified an approach for safety improvements
- A conceptual design was developed brought forward to residents
- Construction will begin in Summer 2018



Right-Turn Channel



Pedestrian crossing at right-turn channel



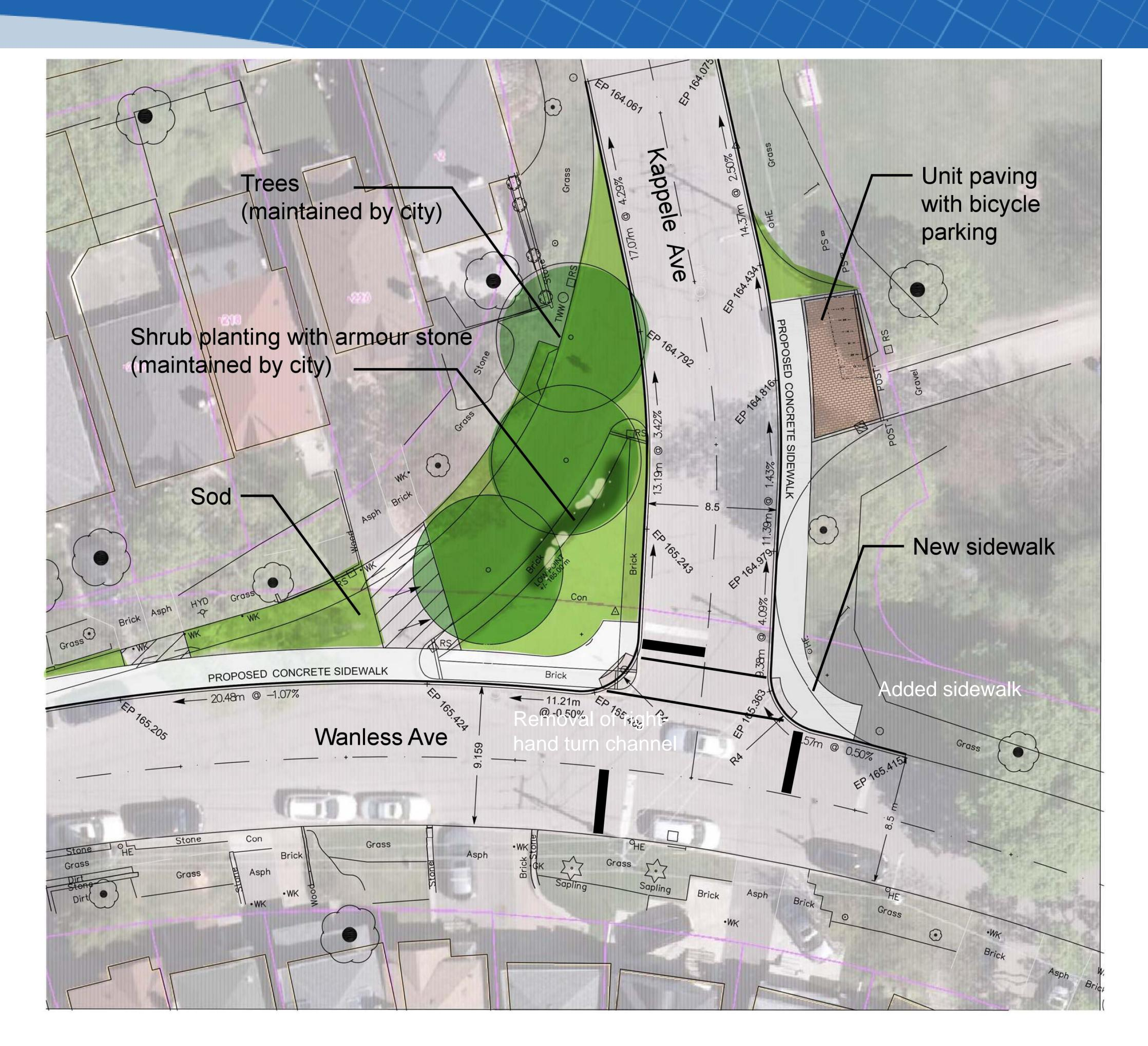




What We Heard

- Desire to improve pedestrian safety at the intersection
- Green spaces are important to the community
- Improving the look and feel of the intersection is desired
- Intersection is a key route to two neighbourhood schools and park
- Ensure stormwater is managed and does not impact private property







Intersection Safety Improvements

Intersection Safety Improvements are part of the City's Vision Zero Road Safety Plan which aims to eliminate collisions that result in death and serious injury. Projects may include the following:

- Reducing intersection corner radii
- Removing right turn channels
- Updating signal timing
- Realigning intersections to narrow crossing points
- Lane width and lane configuration adjustments
- Streetscaping or enhancements to improve the public realm







Intersection Safety Improvements

Intersection safety improvements provide a number of benefits, including:

- Reduced crossing distances for pedestrians
- Improved sight lines for motorists and pedestrians
- Reduced vehicle speeds
- Increased sidewalk widths and pedestrian waiting areas at corners
- Increased space for better placement of transit stops and furnishings
- Opportunities to improve the surrounding public space
- Opportunities to incorporate or improve cycling infrastructure
- Improved accessibility and user experience for all pedestrians



Wanless Avenue & Kappele Avenue

Intersection Reconfiguration Involves:

- Removing the southbound right-turn channel
- Re-aligning the pedestrian crossing points for improved sight lines and crossing distances
- Adding a sidewalk connection to the park entrance
- Improving the public realm (wider sidewalks, tree planting, bicycle parking)
- Reducing corner radii



Construction Information

- In order to complete the work in a safe manner, there will be temporary sidewalk restrictions on the west side of Kappele Avenue and the north side of Wanless Avenue
- Only the right-hand turn lane will be closed to vehicles
- Parking will be temporarily restricted on within the construction area
- Construction is expected to take 6 8 weeks to complete with additional time for landscaping
- More detail will be provided in the Construction Notice, 2 weeks before construction




Next Steps



May 2018

- Meeting with residents
- Present recommended design and gather any additional feedback



May - June

- Review comments received after public event; incorporate and necessary design changes
- Finalize Design and Issue Tender



Summer 2018

- •Issue construction notices and detailed construction information
- •Start construction 6-8 weeks with additional time for landscaping

