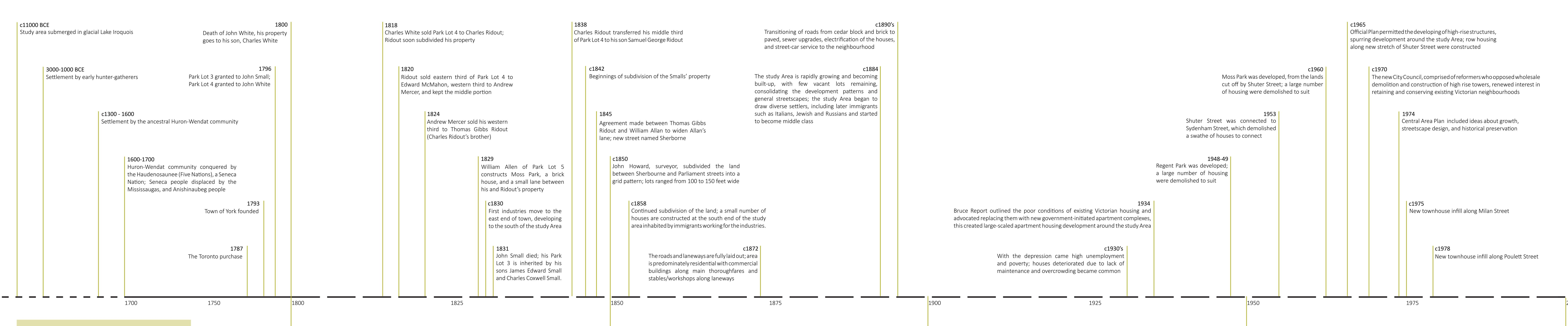
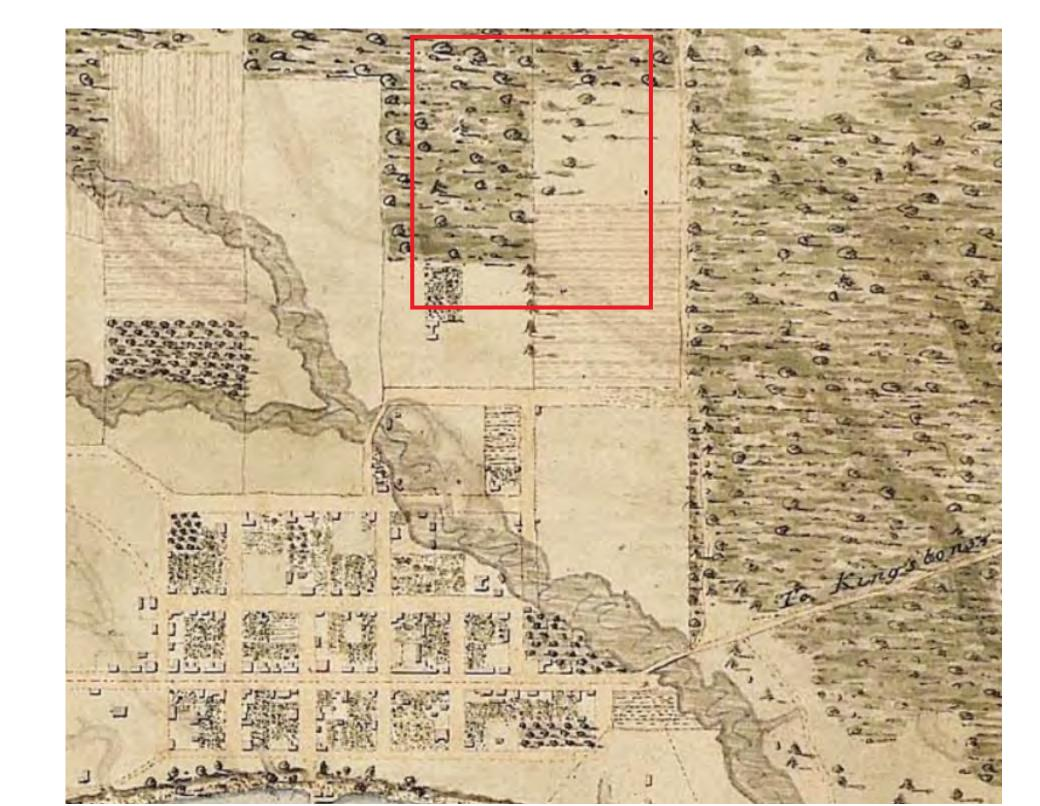
## Historic Timeline



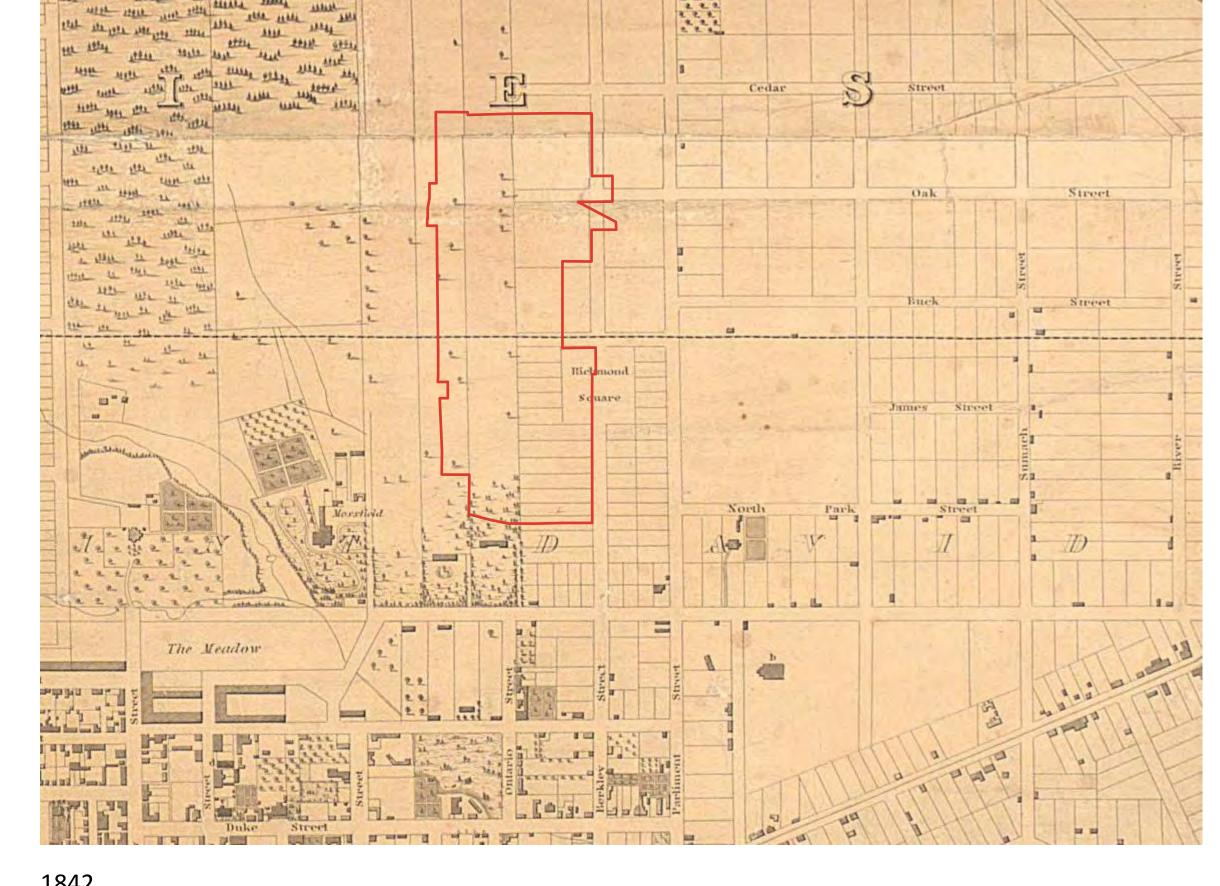
## **HAVE YOUR SAY:**

- 1. What are the stories of your neighbourhood that we need to know to understand it?
- 2. What are the most important people or events in your neighbourhoods past that we should know about?

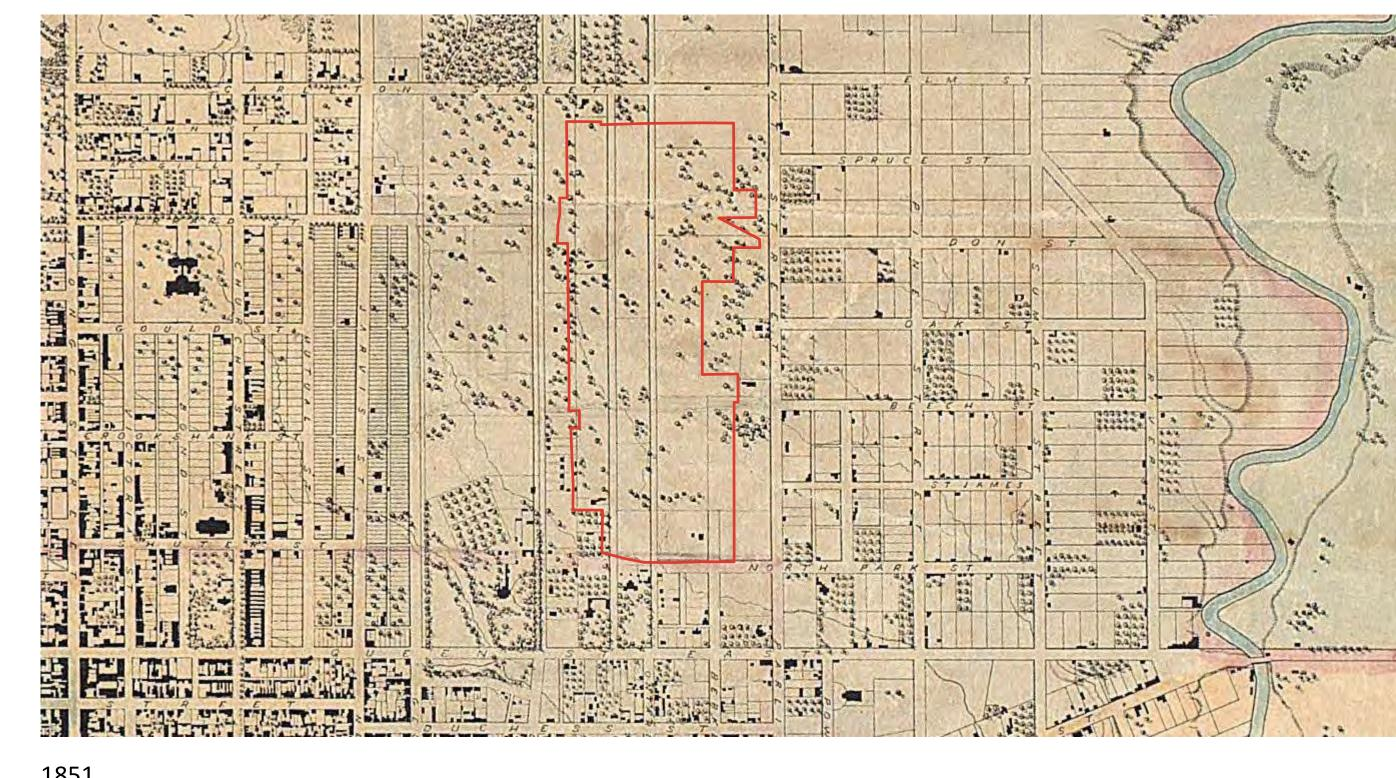
ADD YOUR STORIES TO THE CABBAGETOWN SOUTHWEST HISTORIC TIMELINE



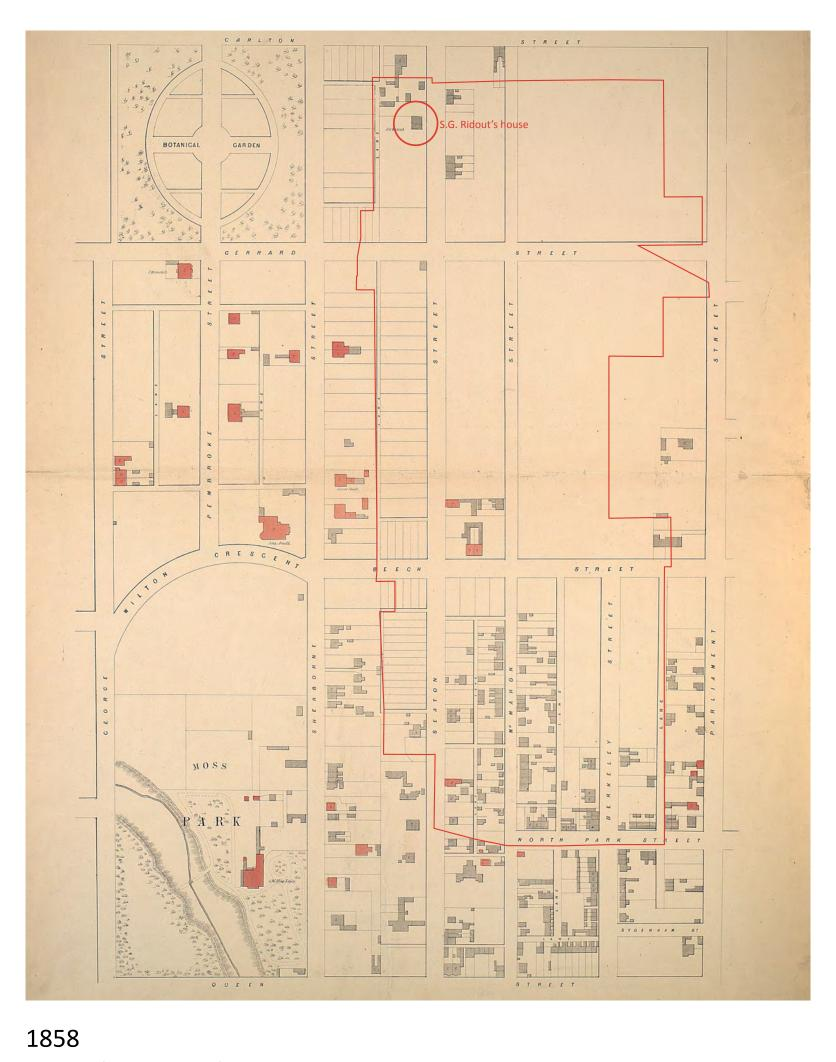
Plan of York, Philpott; red outlines approximate southern portion of study area (map does not extend further upwards)



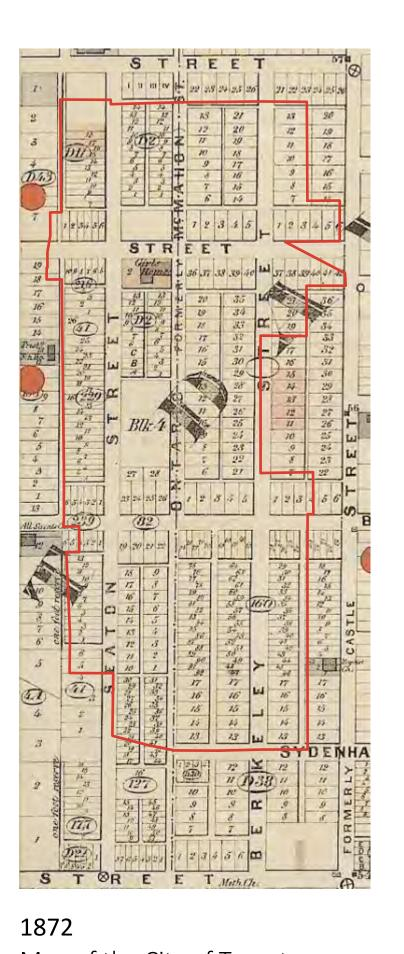
Topographical Plan, Cane; red outline is approximately the study area



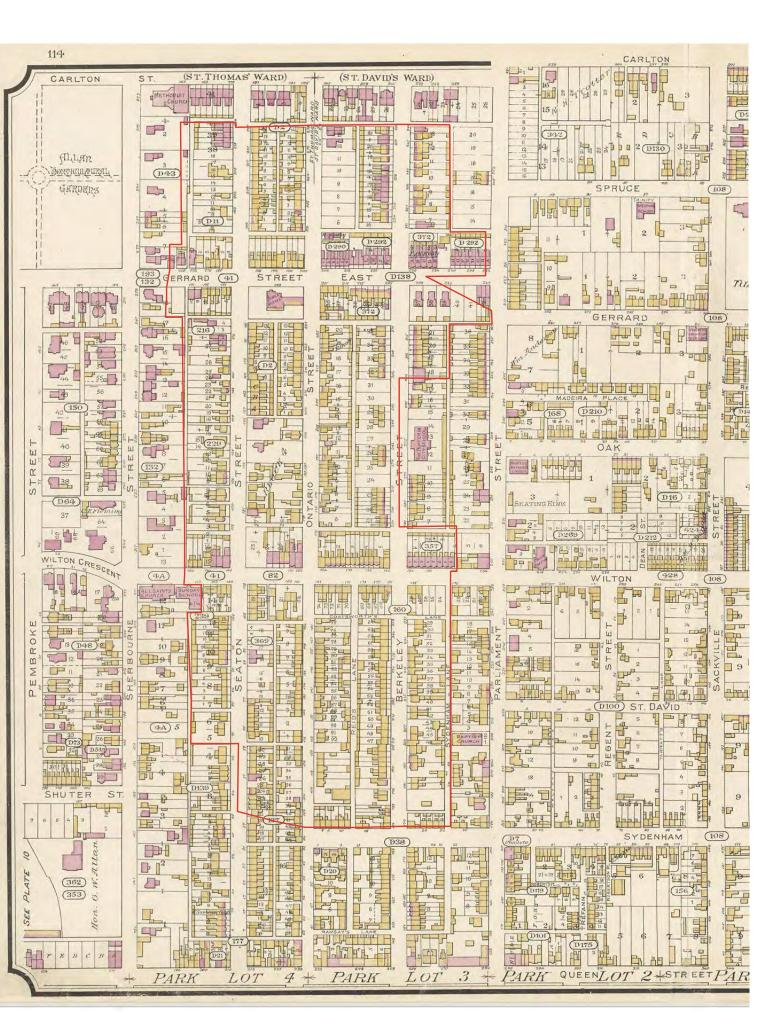
Topographical Plan of the City of Toronto, Fleming; red outline is approximately the study area



Atlas of the City of Toronto and Vicinities, Boulton; red outline is approximately the study area



Map of the City of Toronto, Wadsworth & Unwin; red outline is approximately the



Fire Insurance Map, Goad; red outline is approximately the study area



underwent upgrades. Photo taken July 3, 1939.

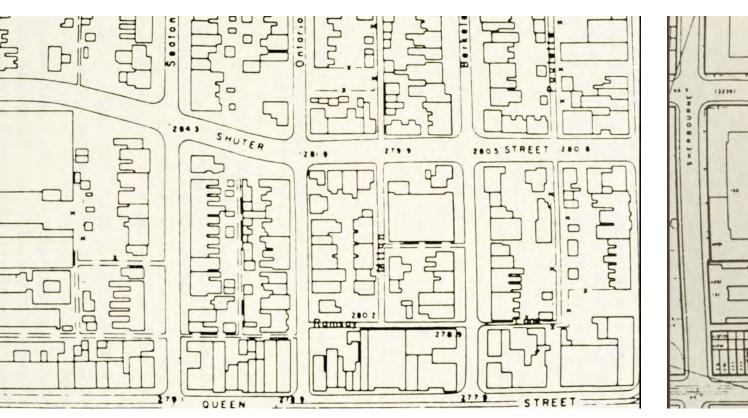


7-11 Milan Street, Toronto Archives. These houses

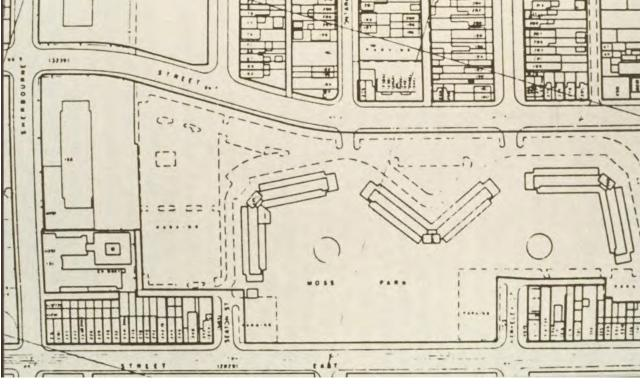
underwent upgrades. Photo taken August 21, 1939.

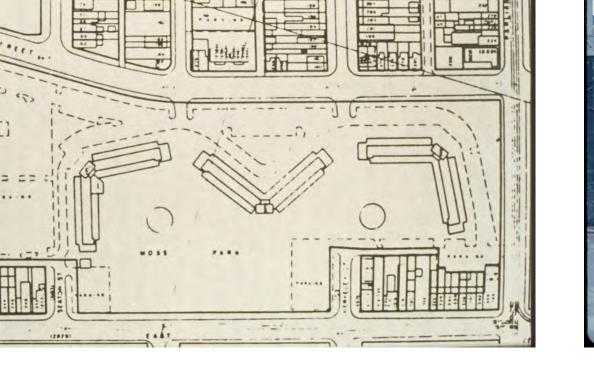


Looking east on Sydenham Street, Toronto Archives.




Map of Moss Park prior to development, Toronto Archives





Map of Moss Park after development, Toronto Archives



On Milan Street, Looking south, Toronto Archives



