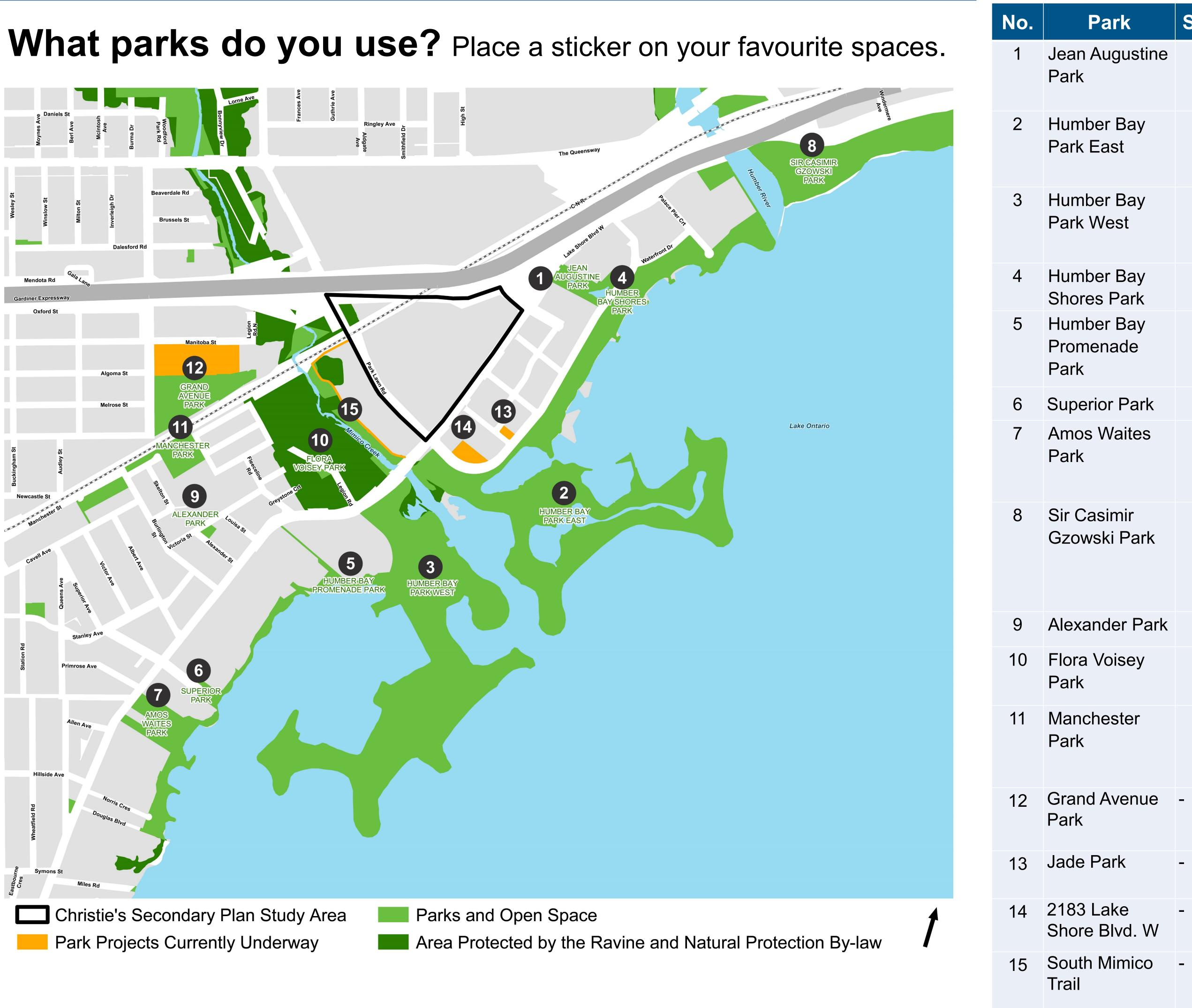
Parks & Open Space **Existing Conditions**



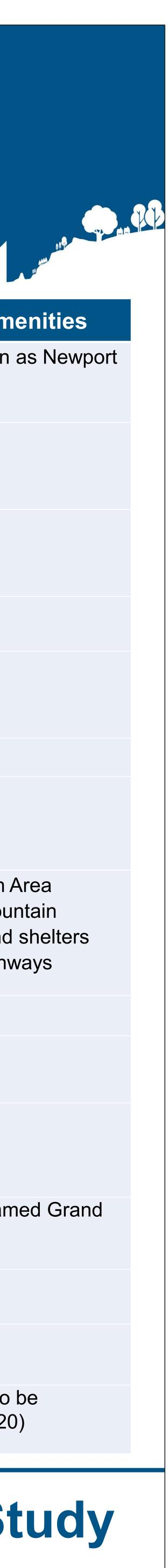
TORONTO

| Park | Size (m ²) | Outdoor Recreation | on Facilities/Am |
|---------------------------------|------------------------|---|--|
| lean Augustine Park | 8,053 | PathwaysOrnamental fountain | Note: Also known Beach Park |
| Humber Bay Park East | 206,893 | FieldhousePathways and trailsPicnic area | WashroomsGarden |
| Humber Bay Park West | 258,221 | TrailsWashroomsDog Off-Leash Area | |
| Humber Bay Shores Park | 73,577 | Garden (butterfly habitat) | |
| Humber Bay Promenade Park | 8,527 | TrailsShade structureOrnamental fountains | |
| Superior Park | 3,910 | • Trail | |
| Amos Waites Park | 14,485 | Outdoor poolSplash padTable tennis | PathwaysWashrooms |
| Sir Casimir Gzowski Park | 128,784 | Playground Wading pool Fieldhouse Fitness equipment area | Dog Off-Leash / Ornamental four Picnic area and Trails and path |
| Alexander Park | 1,049 | Playground | |
| Flora Voisey Park | 724 | PlaygroundShade structure | |
| Manchester Park | 23,271 | Tennis courtsPlaygroundPathways | |
| Grand Avenue Park | - | - | Note: To be renan Manitoba Park |
| ade Park | - | _ | |

Note: (Phase 1 to be completed in 2020)

Christie's Planning Study

-



30 x 40" Cutline to fit foam core panels

Parks & Open Space Recreation Facilities Inventory

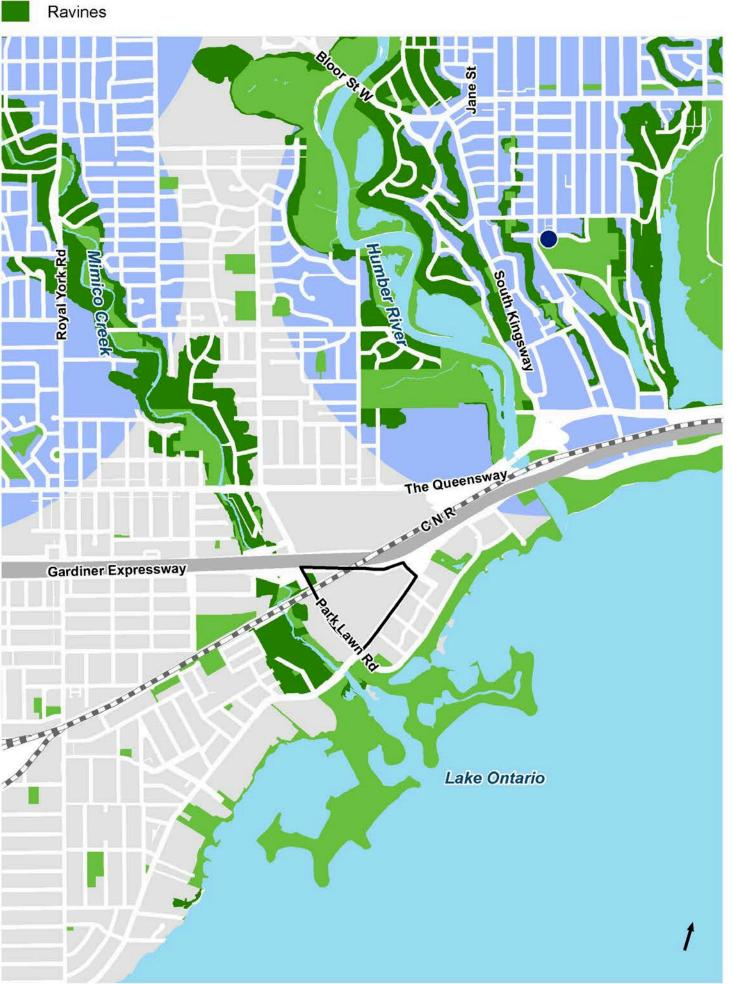


TORONTO

Indoor Pools

Christie's Secondary Plan Study Area 🛛 🔵 Indoor Pool Parks

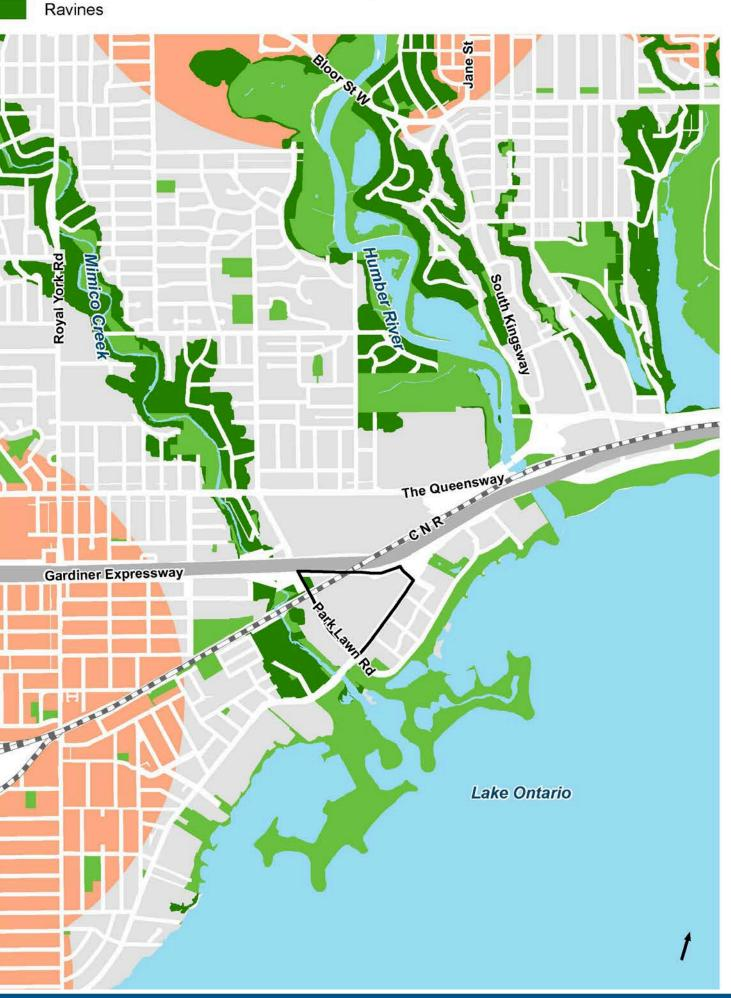
Area Within 2 km of an Indoor Pool



Basketball Courts

Christie's Secondary Plan Study Area 🛛 🗧 Basketball Court Parks

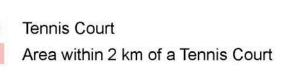
Area within 2 km of a Basketball Court

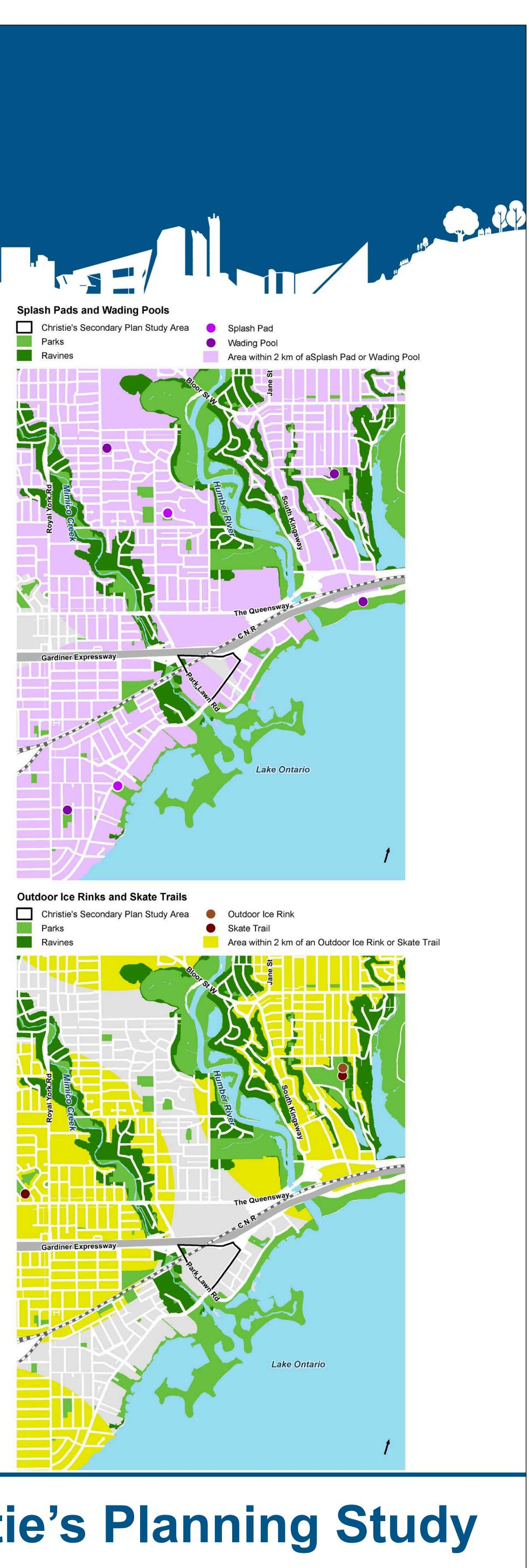


Outdoor Pools









Christie's Planning Study

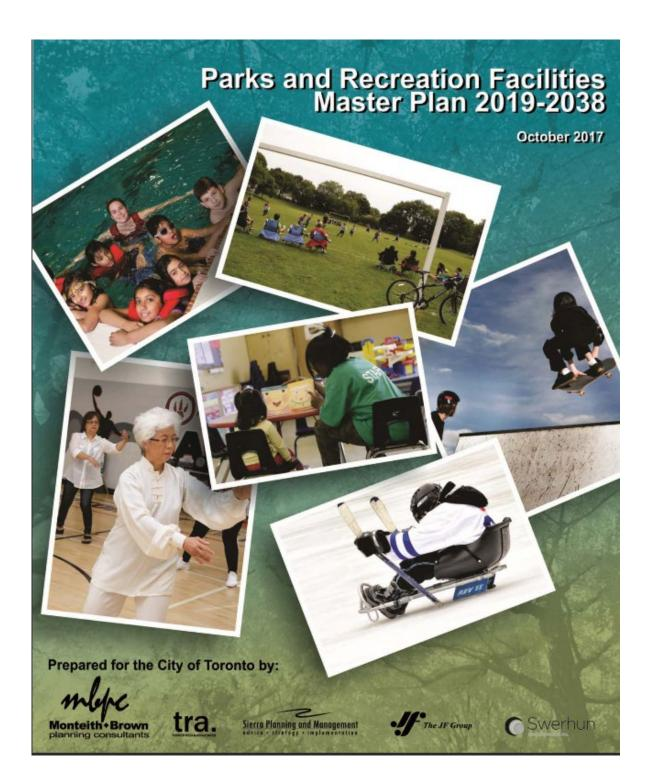
30 x 40" Cutline to fit foam core panel

Parks & Open Space **Guiding Principles**

KEY DIRECTIONS

- 1. Identifying preferred locations for future parks and other open spaces such as Privately-Owned Publicly Accessible Spaces (POPS)
- 2. Determining park sizes
- 3. Prioritizing park amenities and recreation facilities to serve the community and address recreation gaps and growth-related needs

FACILITIES MASTER PLAN



Planning for new recreation facilities in future parks within the study area will be guided by the Parks and **Recreation Facilities Master** Plan (FMP), a 20-year plan for new recreation facilities across the city, based on the principles of quality, sustainability, innovation, and equity.

TORONTO




CELEBRATE NATURAL HERITAGE

The study area is uniquely positioned in close proximity to Lake Ontario, Mimico Creek, and the Humber Valley. Future park and open space design, programming, and vistas will highlight and connect the area's beautiful natural heritage.



CREATE DIVERSE OPEN SPACES

Different types of open spaces, such as pocket parks, urban plazas, and wide sidewalks, will be incorporated within the study area. These spaces will provide opportunities for activation, arts and culture, seating, and gathering spaces.



CREATE CONNECTIONS

Support seamless mobility and active lifestyles through a system of interconnected green spaces within and to and from the study area.



CREATE ACTIVE + PLAY SPACES

Parks and open spaces in the study area will provide opportunities for more active recreation and play for all ages and abilities throughout the year.




Christie's Planning Study



30 x 40" Cutline to fit foam core panel

Parks & Open Space Feedback

WHAT KIND OF PARK AMENITIES WOULD YOU LIKE TO SEE? Please use a sticker to indicate on what you want.



Playground



Exercise Equipment



Multi-Use Trail





TORONTO







Toboggan Hill


Gathering Space



Skate Spot



Skating Trail



Open Space







Christie's Planning Study

30 x 40" Cutline to fit foam core panel