

# Appendix D Community Meeting 3 Survey Results

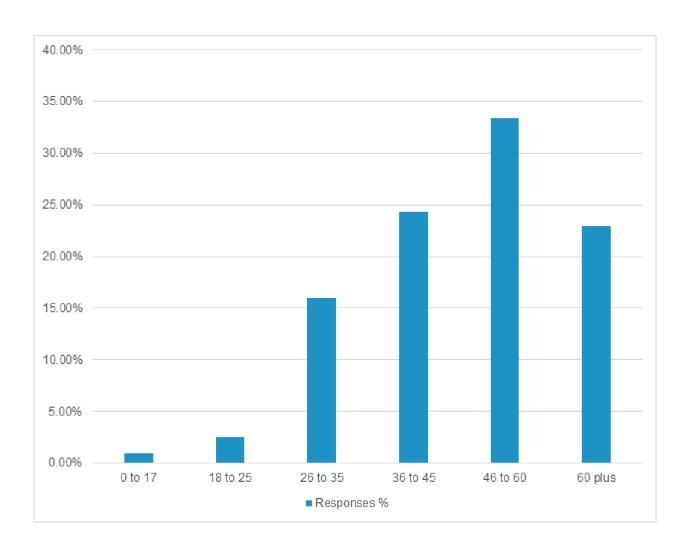




### **Q** 03.Age

Answered 2480

Skipped 47



Answer Choices	Responses %	Responses #
0 to 17	0.97%	24
18 to 25	2.50%	62
26 to 35	15.93%	395
36 to 45	24.31%	603
46 to 60	33.35%	827
60 plus	22.94%	569

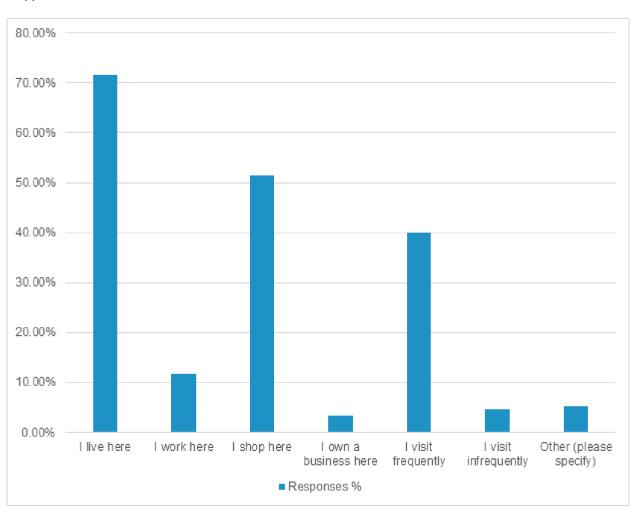
**Appendix D: Community Meeting 3 Survey Results** 



## **Q** 04. Select your relationship to Danforth Avenue

Answered 2499

Skipped 28



Answer Choices	Responses %	Responses #
I live here	71.55%	1788
I work here	11.76%	294
I shop here	51.42%	1285
I own a business here	3.40%	85
I visit frequently	40.02%	1000
I visit infrequently	4.56%	114
Other (please specify)	5.32%	133

Respondents	Response Date	Other (please specify)	Tags
	·	Pre-covid I use Danforth to get to	Ŭ
1	Jan 23 2021 11:49 AM	downtown on my bike	n/a
		use the subway and often stop for	
2	Jan 23 2021 11:33 AM	food/coffee	n/a
3	Jan 21 2021 06:25 PM	I cross it frequently to visit my son	n/a
4	Jan 21 2021 04:25 PM	I live 10mins away	n/a
5	Jan 21 2021 04:15 PM	I bike AND drive here!	n/a
		I travel along Danforth to get to and	
6	Jan 20 2021 08:09 PM	from other parts of the city.	n/a
		I commute (cycling) along it to	
7	Jan 20 2021 11:23 AM	downtown	n/a
		I use Danforth for commuting by	
8	Jan 19 2021 08:28 AM	bicycle and driving	n/a
9	Jan 19 2021 08:11 AM	Work nearby	n/a
10	Jan 18 2021 05:10 PM	I ride there for exercise	n/a
11	Jan 18 2021 01:17 PM	I commute here	n/a
		I visit much less now with the new	
		format. It feels unsafe now to me -	
		people exit parked cars into live	
		traffic and into live bike lanes,	
		patios on the road feels	
		uncomfortable, propane heaters,	
		etc. I actively have changed my	
		shopping habits. I used Danforth	
	1 17 0004 44 00 DM	more now for commuting out east	,
	Jan 17 2021 11:09 PM	to Scarborough to shop.	n/a
	Jan 14 2021 07:31 PM	Visit family and go to restaurants	n/a
14	Jan 14 2021 03:18 PM	Walk on Danforth	n/a
4.5	lam 40 0004 00:00 DM	It's one of the defining areas of	-1-
	Jan 13 2021 08:08 PM	Toronto	n/a
	Jan 12 2021 09:29 AM		n/a
17	Jan 12 2021 09:25 AM	I cycle here	n/a
40	lon 11 2021 06:27 DM	Dental, doctor offices on the	n/o
	Jan 11 2021 06:37 PM	danforth	n/a
19	Jan 11 2021 06:11 PM	kids go to school here	n/a
20	Jan 11 2021 03:15 PM	I drive on it on my way to other	n/a
20	Jan 11 2021 03.13 PM	places I take frequent walks along The	II/a
		Danforth during warm weather	
		months; much less so during cold,	
21	Jan 11 2021 01:15 PM	inclement weather months	n/a
	Jan 11 2021 12:44 PM	I own my childhood home.	n/a
	Jan 10 2021 11:32 PM	Resident of area 40-plus years	n/a
	Jan 10 2021 77:32 FM	I live nearby	n/a
24	0411 10 2021 01.14 F W	I IIVO IICAIDY	11/4

Respondents	Response Date	Other (please specify)	Tags
25	Jan 10 2021 03:34 PM	I grew up here as well	n/a
26	Jan 10 2021 02:21 PM	I would like to move there	n/a
		I live in riverdale (just south of	
27	Jan 10 2021 09:14 AM	danforth avenue)	n/a
28	Jan 07 2021 04:58 PM	Family owns a business here.	n/a
		I live in the area as well, 5 streets	
29	Jan 05 2021 05:42 PM	south of	n/a
		I often drive on Danforth to get to	
30	Jan 05 2021 02:19 PM	places that are not on Danforth	n/a
31	Jan 05 2021 09:34 AM	Visit restaurants weekly	n/a
32	Jan 05 2021 12:28 AM	I cycle here	n/a
		I walk here and visit restaurants	
33	Jan 04 2021 10:48 PM	here.	n/a
		I use to have a business that	
34	Jan 04 2021 07:04 PM	catered to Playter area clients	n/a
		Daughter goes to school at	
35	Jan 04 2021 06:55 PM	1.7	n/a
		I live on Broadview just south of	
36	Jan 04 2021 06:14 PM	Danforth and this is my village.	n/a
		Frequent the mosque on Danforth	,
	Jan 04 2021 05:58 PM		n/a
	Jan 04 2021 05:37 PM	,	n/a
39	Jan 04 2021 05:22 PM	Laneway housing	n/a
40		It's a neighbourhood of socially	,
	Jan 04 2021 05:01 PM	signifigant design	n/a
	Jan 04 2021 04:51 PM	Live close by	n/a
42	Jan 04 2021 04:46 PM		n/a
40	Ion 04 2024 04:46 DM	I live and work 3 blocks north of	2/2
	Jan 04 2021 04:16 PM		n/a
44	Jan 04 2021 04:13 PM	,	n/a
AE	Jan 04 2021 04:11 PM	WALK/JOG IT AT LEAST ONCE A DAY, OFTEN MORE./	n/a
	Jan 04 2021 04:11 PM	I live nearby	n/a
	Jan 04 2021 07:03 AM	Visit friends and take kids to sports	n/a
47	Jan 04 2021 07.03 AW	visit menus and take kids to sports	II/a
		Used to live there, but I commute	
48	Jan 03 2021 08:05 PM	and hang out on Danforth frequently	n/a
	Jan 03 2021 05:40 PM	I live close by	n/a
	Jan 03 2021 12:57 PM	commuting	n/a
	Jan 03 2021 12:17 PM	I use it to get around the city	n/a
		Ride my bike, fitness because of	
52	Jan 03 2021 09:15 AM	bike lanes	n/a
	Jan 03 2021 06:49 AM	I live very close!	n/a
	Jan 02 2021 10:27 PM	I eat here	n/a
		1 /10.0	· <del></del>

Respondents	Response Date	Other (please specify)	Tags
	·	I deliver on a bike downtown	
55	Jan 02 2021 09:09 PM	(including Danforth)	n/a
		I used to live there / still have a	
56	Jan 02 2021 07:53 PM	mailbox there	n/a
57	Jan 02 2021 06:49 PM	Hoping to move to this area soon	n/a
58	Jan 02 2021 04:16 PM	I live 1 block from the Danforth	n/a
59	Jan 02 2021 04:12 PM	I used to work here	n/a
60	Jan 02 2021 02:54 PM	i bike there	n/a
61	Jan 02 2021 10:22 AM	I travel along Danforth Ave. often	n/a
62	Jan 02 2021 09:29 AM	Get	n/a
63	Jan 01 2021 11:54 AM	i dine here	n/a
64	Jan 01 2021 08:36 AM	I live nearby	n/a
		with the bike lanes, I have used it	
65	Dec 31 2020 03:38 AM	to travel longer distances	n/a
		I cycle, walk, run and drive here	n/a
67	Dec 30 2020 12:41 PM	Banking	n/a
68	Dec 29 2020 10:30 AM	I cycle for recreation/leisure here	n/a
69	Dec 29 2020 10:15 AM	I visit frequently in summer months	n/a
		Meet friends and explore the	_
	Dec 29 2020 09:49 AM	neighbourhood	n/a
71	Dec 29 2020 09:32 AM		n/a
	D 04 0000 40 00 DM	I am temporarily living here for 3	,
72	Dec 24 2020 12:32 PM	months	n/a
70	Dan 00 0000 40:44 DM	When I say "I live here" I mean I	
13	Dec 20 2020 10:11 PM	live near the Danforth.	n/a
7.4	Dec 19 2020 09:49 PM	Love the Danforth! Grateful to live	n/a
		I ride along it as a commuter	n/a
73	Dec 10 2020 07.49 FW	I live right near Danforth Avenue: it	II/a
76	Dec 15 2020 02:23 PM	is an artery into the city for me.	n/a
70	230 TO 2020 02.20 T W	I lead public space improvement	1114
77	Dec 12 2020 02:28 PM	projects here	n/a
• •	Dec 12 2020 02:20 1 111	I use to shop and eat there until the	1,7 4
		mess you made of it with	
		dangerous bike lanes and traffic. I	
		won't spend a penny on the	
78	Dec 12 2020 09:18 AM	Danforth Now.	n/a
79	Dec 12 2020 08:49 AM	I live within walking distance	n/a
80	Dec 12 2020 04:53 AM	I live on Riverdale Ave	n/a
		Live very close to the neighborhood	n/a
		I live nearby	n/a
83	Dec 11 2020 10:38 AM	I live nearby	n/a

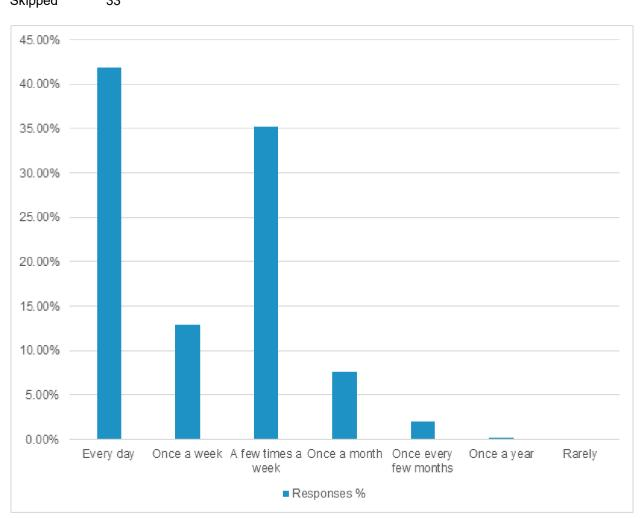
Respondents	Response Date	Other (please specify)	Tags
84	Dec 10 2020 05:25 PM	Own Land	n/a
		Lived on one way streets running	
85	Dec 10 2020 04:09 PM	to/from Danforth since the 70's	n/a
		I use to live in the Victoria Park and	
86	Dec 10 2020 03:14 PM	Danforth area and miss it!	n/a
		It's my main street, don't mess it up	
87	Dec 10 2020 02:48 PM	!	n/a
		I live in the Beaches and go on and	
88	Dec 10 2020 12:30 PM	<u> </u>	n/a
		I do not own a car and use car	
		sharing infrequently. I prefer to	
	Dec 10 2020 09:56 AM	cycle.	n/a
90	Dec 10 2020 09:31 AM		n/a
	<b>D</b>	I cycle, walk, and commute/drive	,
91	Dec 09 2020 06:00 PM		n/a
	<b>D</b> 00 0000 0 / / 0 =	still own former home 2 blocks from	,
	Dec 09 2020 04:12 PM		n/a
		I used to visit frequently	n/a
94	Dec 07 2020 04:32 PM		n/a
	D 07 0000 04 40 D14	one of my transporation routes	,
95	Dec 07 2020 01:49 PM	, , ,	n/a
	D 07.0000 44.50 AM	I live close by and take Danforth to	,
	Dec 07 2020 11:56 AM	0	n/a
	Dec 07 2020 11:14 AM		n/a
		Go to school near there	n/a
	Dec 07 2020 09:41 AM	-	n/a
100	Dec 06 2020 07:22 PM		n/a
404	D 00 0000 44.45 AM	I bike along Danforth and shop	
	Dec 06 2020 11:45 AM		n/a
102	Dec 06 2020 08:46 AM	_	n/a
400	Doc 05 2020 11:27 AM	I recreation here, in other words,	n/a
103	Dec 05 2020 11:37 AM	walk, play, etc. Health care and wellness	II/a
104	Dec 05 2020 11:37 AM		n/a
	Dec 05 2020 11:37 AM  Dec 05 2020 10:38 AM	• •	n/a
	Dec 05 2020 10.36 AM	,	n/a
	Dec 04 2020 10:09 PM	3 3	n/a
107	Dec 04 2020 10.08 FIVI	l've had a lifelong fascination with	III,a
102	Dec 04 2020 09:16 PM		n/a
100	DCC 04 2020 03. 10 FW	I help organize community events	ı ı, a
100	Dec 04 2020 08:30 PM		n/a
	Dec 04 2020 07:42 PM		n/a
	Dec 04 2020 07:42 PM	,	n/a
111	DCC 04 2020 07.00 PW	Toyole field every day.	11/4

Respondents	Response Date	Other (please specify)	Tags
		I walk and bike throughout all	
112	Dec 04 2020 06:55 PM	Toronto	n/a
113	Dec 04 2020 06:11 PM	I live and own a business close by	n/a
114	Dec 04 2020 06:08 PM	walk here	n/a
115	Dec 04 2020 06:05 PM	My son lives there	n/a
	Dec 04 2020 12:21 PM		n/a
	Dec 03 2020 09:23 PM	,	n/a
118	Dec 03 2020 06:23 PM	I live close but not on the Danforth	n/a
119	Dec 03 2020 05:02 PM	My church is on Danforth	n/a
		I live south and work North and	
	Dec 03 2020 01:48 PM	, ,	n/a
121	Dec 03 2020 12:58 PM	, ,	n/a
		Represent Local Property and	
122	Dec 03 2020 12:28 PM	Building Owner	n/a
400		My church community is there; I will	,
	Dec 03 2020 11:18 AM	0	n/a
	Dec 03 2020 09:39 AM		n/a
125	Dec 03 2020 08:55 AM	, ,	n/a
		I have many friends in the	
400	Dag 02 2020 06:27 DM	neighbourhood & I love the	2/2
120	Dec 02 2020 06:37 PM		n/a
407	Dec 02 2020 01:54 PM	It's my crosstown route to the upper core.	n/a
		I own a business on Gerrard E	n/a
	Dec 01 2020 09:46 PM	My kid goes to school there	n/a
123	Dec 01 2020 09.401 W	I live in the community near the	II/a
130	Dec 01 2020 08:13 PM	Danforth; Pape and O'Connor	n/a
	Dec 01 2020 07:40 PM	Live nearby.	n/a
	Dec 01 2020 06:49 PM		n/a
	Dec 01 2020 04:51 PM		n/a
100	D00 01 2020 07.011 W	Toominate nore:	11,4



# Q 05. How often do you travel to the Danforth?

Answered 2494 Skipped 33

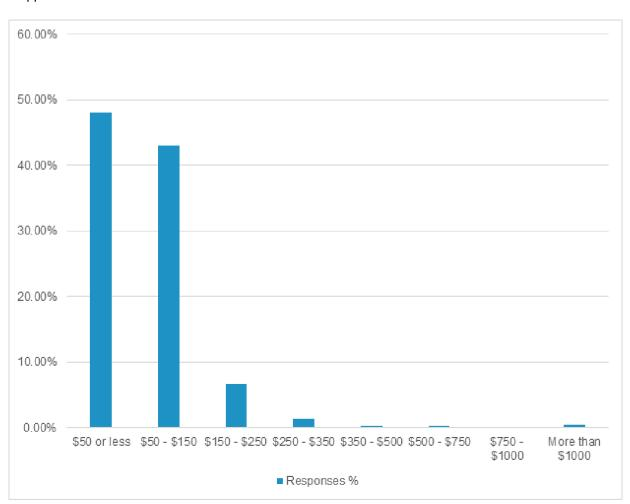


Answer Choices	Responses %	Responses #
Every day	41.86%	1044
Once a week	12.95%	323
A few times a week	35.20%	878
Once a month	7.66%	191
Once every few months	2.04%	51
Once a year	0.16%	4
Rarely	0.12%	3



# Q 06. When you visit Danforth Avenue, how much do you tend to spend on average?

Answered 2471 Skipped 56



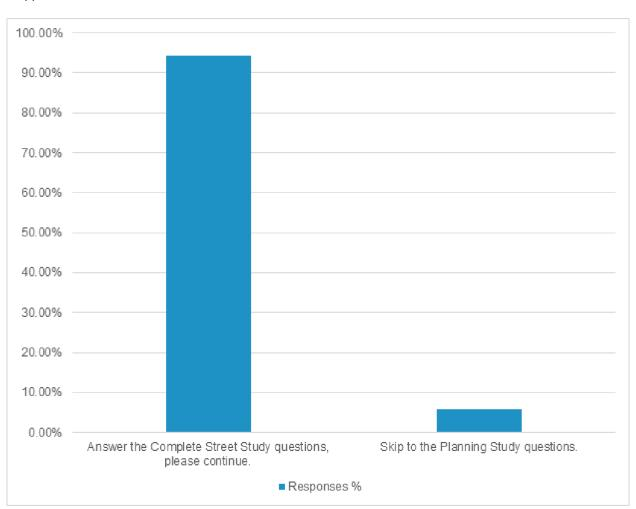
Answer Choices	Responses %	Responses #
\$50 or less	48.00%	1186
\$50 - \$150	43.06%	1064
\$150 - \$250	6.68%	165
\$250 - \$350	1.34%	33
\$350 - \$500	0.28%	7
\$500 - \$750	0.20%	5
\$750 - \$1000	0.08%	2
More than \$1000	0.36%	9



#### Q 07.1 would like to...

Answered 2419

Skipped 108

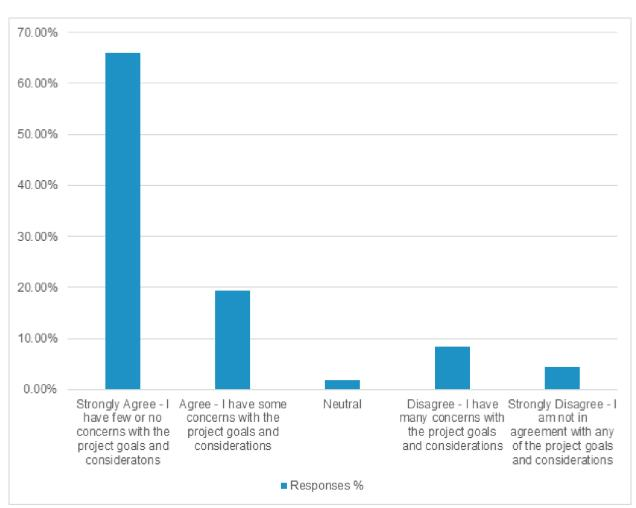


Answer Choices	Responses %	Responses #
Answer the Complete Street Study questions, please		
continue.	94.21%	2279
Skip to the Planning Study questions.	5.79%	140



# Q 08.Please state your overall agreement with the project goals

Answered 2263 Skipped 264



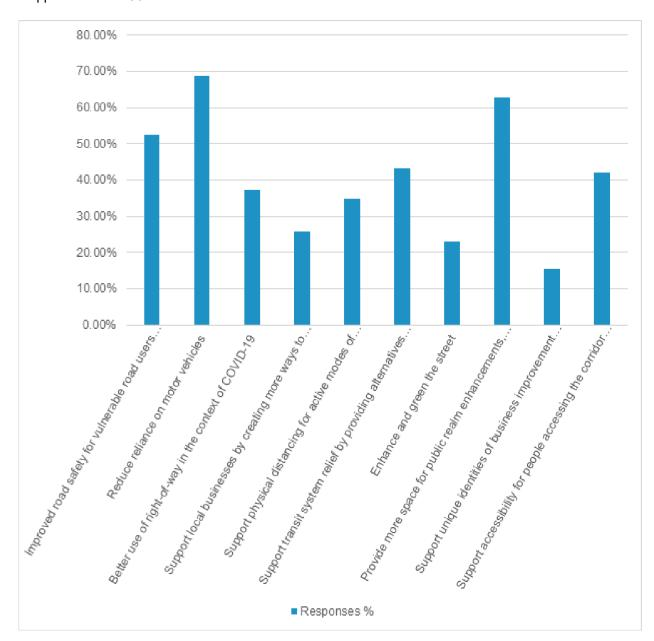
Answer Choices	Responses %	Responses #
Strongly Agree - I have few or no concerns with the project goals and consideratons	65.89%	1491
Agree - I have some concerns with the project goals and considerations	19.27%	436
Neutral	1.94%	44
Disagree - I have many concerns with the project goals and considerations	8.44%	191
Strongly Disagree - I am not in agreement with any of the project goals and considerations	4.46%	101



# Q 09. Which goals and considerations do you not agree with?

Check all that apply.

Answered 271 Skipped 2256







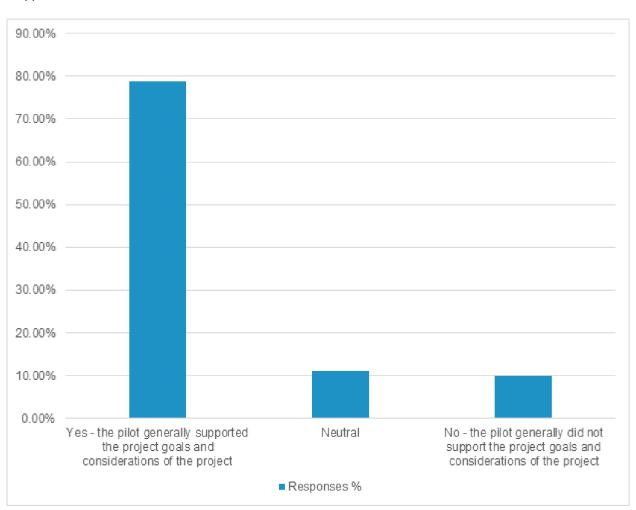
#### **Community Meeting 3 Survey Results**

Answer Choices	Responses %	Responses #
Improved road safety for vulnerable road users (including people walking and cycling)	52.40%	142
Reduce reliance on motor vehicles	68.63%	186
Better use of right-of-way in the context of COVID-19	37.27%	101
Support local businesses by creating more ways to access the shops, outdoor seating opportunities, and main street appeal/beautification.	25.83%	70
Support physical distancing for active modes of transportation	34.69%	94
Support transit system relief by providing alternatives for walking and cycling	43.17%	117
Enhance and green the street	22.88%	62
Provide more space for public realm enhancements, Bike Share, bike parking	62.73%	170
Support unique identities of business improvement areas along the corridor	15.50%	42
Support accessibility for people accessing the corridor by walking, cycling and by motor vehicle	42.07%	114



# Q 10.In your opinion, did the pilot support the project goals and considerations of the project?

Answered 2240 Skipped 287



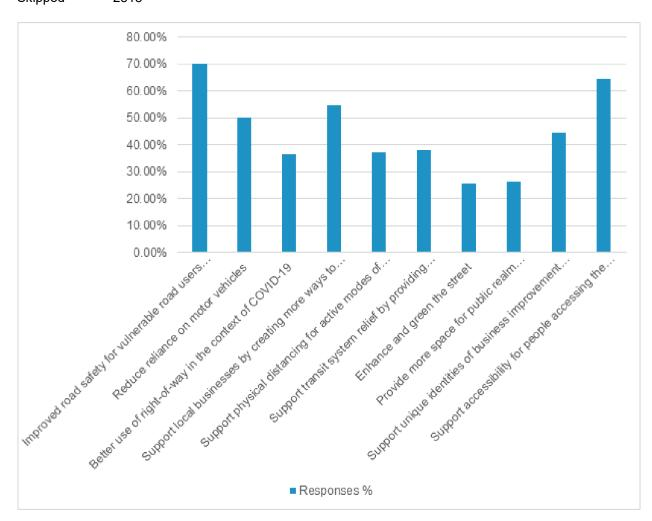
Answer Choices	Responses %	Responses #
Yes - the pilot generally supported the project goals and considerations of the project	78.79%	1765
Neutral	11.21%	251
No - the pilot generally did not support the project goals and considerations of the project	10.00%	224



# Q 11. Which goals and considerations do you feel were not supported by the pilot?

Check all that apply

Answered 214 Skipped 2313







#### **Community Meeting 3 Survey Results**

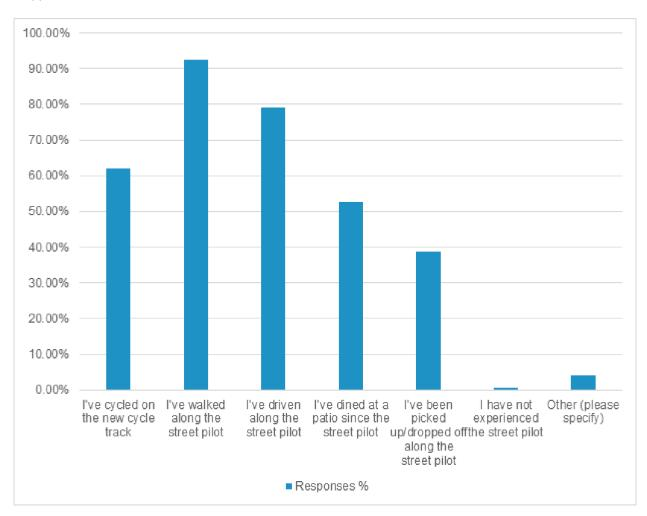
Answer Choices	Responses %	Responses #
Improved road safety for vulnerable road users (including people walking and cycling)	70.09%	150
Reduce reliance on motor vehicles	50.00%	107
Better use of right-of-way in the context of COVID-19	36.45%	78
Support local businesses by creating more ways to access the shops, outdoor seating opportunities, and main street appeal/beautification.	54.67%	117
Support physical distancing for active modes of transportation	37.38%	80
Support transit system relief by providing alternatives for walking and cycling	37.85%	81
Enhance and green the street	25.70%	55
Provide more space for public realm enhancements, Bike Share, bike parking	26.17%	56
Support unique identities of business improvement areas along the corridor	44.39%	95
Support accessibility for people accessing the corridor by walking, cycling and by motor vehicle	64.49%	138



### Q 12. How have you experienced the new pilot?

(Select all that apply)

Answered 2185 Skipped 342



Answer Choices	Responses %	Responses #
I've cycled on the new cycle track	62.01%	1355
I've walked along the street pilot	92.45%	2020
I've driven along the street pilot	79.13%	1729
I've dined at a patio since the street pilot	52.68%	1151
I've been picked up/dropped off along the		
street pilot	38.81%	848
I have not experienced the street pilot	0.55%	12
Other (please specify)	4.12%	90

Respondents	Response Date	Other (please specify)	Tags
		,,,,,,,,,,,,,,,,,,,,,,,,,,,,,,,,,,,,,,,	- <b>3</b> -
		Took TTC when there was a subway	
1	Jan 22 2021 04:33 PM	stoppage - what a nightmare!	n/a
		I have been the driver for a disabled	
2	Jan 22 2021 04:08 PM	person.	n/a
		I've pushed a stroller along the street	
3	Jan 22 2021 12:33 AM	pilot	n/a
		I run in/on the new cycle track in 'off-	,
4	Jan 21 2021 11:49 AM	peak' hours	n/a
5	Jan 19 2021 10:29 PM	Very Early Morning Runs using cycle lanes to run, as necessary to allow for pedestrians walking on sidewalk to pass easily . always important but v. important now bc of spacing for covid.	n/a
	Jan 13 2021 10.23 1 W	I've shopped at stores along the	TI/A
6	Jan 19 2021 07:52 PM	street pilot	n/a
	Jan 18 2021 05:13 PM	I've shopped on the street pilot	n/a
8	Jan 18 2021 05:06 PM	I also gotten my car beat up for being in a live bike lane. Loved the damage!	n/a
9	Jan 18 2021 12:58 PM	The whole thing is an obstacle course.	n/a
		Would have cycled, but I sold my bike several years ago because it wasn't	
10	Jan 18 2021 09:45 AM	safe at the time!	n/a
44	Jan 15 2021 11:34 AM	I would have dined if it hadn't been for COVID.	n/a
	Jan 14 2021 07:33 PM	Bought items from stores	n/a
	Jan 12 2021 12:13 PM	I run along the Danfortgh	n/a
10	0411 12 2021 12.101 101	I've enjoyed the beauty of the	П/Ц
14	Jan 12 2021 09:36 AM	greenery and the street art	n/a
	Jan 11 2021 09:49 PM	Shopped	n/a
	Jan 11 2021 08:32 PM	I have shopped	n/a
17	Jan 11 2021 07:24 PM	I've parked along the street pilot	n/a
40	Law 44 0004 00 40 DM	I've avoided the Danforth. Traffic slows to a crawl, parking is a nightmare and take my life in my hands trying to get in and out of my car, while parked, with cars going by inches from my door. Not safe	
	Jan 11 2021 06:42 PM	AT.ALL.	n/a
	Jan 11 2021 04:01 PM	Shopping	n/a
20	Jan 11 2021 03:23 PM	I've parked along the street piolot	n/a

Respondents	Response Date	Other (please specify)	Tags
		Important to focus on supporting local	
21	Jan 10 2021 11:41 PM	businesses	n/a
22	2 Jan 10 2021 09:41 AM	I have shopped	n/a
23	Jan 09 2021 08:19 PM	I drive an electric scooter/ebike	n/a
		I've shopped in businesses along the	
24	Jan 09 2021 07:33 PM	street pilot	n/a
		I've worked as a server on a curb side	
	Jan 09 2021 01:04 PM	patio	n/a
	Jan 08 2021 10:39 AM	Bought take out and groceries	n/a
27	Jan 08 2021 09:09 AM	shopped	n/a
		I've sat in the Algonquin chairs in an	
28	Jan 07 2021 02:04 AM	extended sidewalk.	n/a
29	Jan 05 2021 05:49 PM	This supposed te,porary think is now going to be a permanent thing as I imaging it would. You have deliberately increased congestion along Danforth as part of the City of Toronto Traffic congestion promotion plan, and have increased congestion on my street as welland now there are regular drivers going the wrong way along my street (one-way) and I feel this 'project' is going to be used as another excuse to gouge residents on proiperty taxes, as it seems everything city hall does these days	n/a
		I have also walked parallel to street pilot, via the route of parkinglots and parks above the subway line, which is useful for neighborhood residents to be aware of during such events as	
30	Jan 05 2021 09:43 AM	Taste of the Danforth.	n/a
		crossing Danforth between	
	I 04 0004 00 47 D: 1	intersections seems safer as its	
	Jan 04 2021 09:47 PM	shorter	n/a
32	2 Jan 04 2021 08:35 PM	Parked and shopped	n/a
		i've parked and shipped along the	,
	Jan 04 2021 06:49 PM	street pilot	n/a
34	Jan 04 2021 06:22 PM	No	n/a
	L I 04 0004 04 50 514	I have dropped others off and picked	/ -
	Jan 04 2021 04:59 PM	them up along the street pilot	n/a
36	Jan 04 2021 04:29 PM	I've shopped along the street project	n/a
37	Jan 04 2021 04:22 PM	Seen emergency vehicles stuck and couldn't get through many times	n/a

Respondents	Response Date	Other (please specify)	Tags
38	Jan 04 2021 04:08 PM	shopped	n/a
39	Jan 04 2021 02:45 PM	Have run the corridor	n/a
		With cars bumper to bumper, I would	
40	Jan 04 2021 02:37 PM	not dine there again.	n/a
41	Jan 04 2021 10:50 AM	I have shopped along the street pilot	n/a
		Please stop strangling city traffic and disencouraging people from getting around town. Started with a few lanes, seems there won't be contentment till you shut down all the roads. The current actions of city council are completely unacceptable. There also aren't enough responses to the questions you are asking. It's very one sided. Council had it on their mind and they are doing every thing including phoney research to support those ambitions. Shame on it all. Can't believe my taxes pay for this sort of idiocy. Unreal, just	
42	Jan 04 2021 10:25 AM	unbelievable.	n/a
43	Jan 03 2021 09:38 PM	I have gotten take out and eaten on the patios. Due to covid, have not experienced full service restaurant patios	n/a
44	Jan 03 2021 12:58 AM	I	n/a
45	Jan 02 2021 08:00 PM	This project does not address in any way individuals with accessibility issues and the questions asked are skewed to get a positive response	n/a
46	Jan 02 2021 10:31 AM	I have watched emergency vehicles struggle to pass traffic due to unnecessary parking lanes	n/a
47	′ Jan 01 2021 07:43 PM	Trying to cross the street, I've almost been hit by a cyclist who now thi k they have the right of way in any situation & aren't afraid to voice aggressively thier opinion on thier right of way.	n/a
48	Dec 30 2020 04:51 PM	where ignorance is blessed its foully to be wise	n/a

Respondents	Response Date	Other (please specify)	Tags
40	Dec 30 2020 02:15 PM	I have not cycled on the cycle track yet (just moved here a few months ago) but the availability of separated cycle tracks is one of the main reasons I decided to move to this area so I could cycle to work downtown once the office opens again. I moved to Toronto from Denmark where separated cycle tracks are everywhere. I think it's extremely important for the future and highly support this initiative.	n/a
-10	DC0 00 2020 02.10 1 W	traffic is a mess and there are hardly	II/U
	Dec 30 2020 01:14 PM	any bikes in winter	n/a
51	Dec 30 2020 11:42 AM	I enjoyed the closed street festivals.	n/a
52	Dec 30 2020 11:27 AM	Very Dangerous idea, parked vehicles on the pilot streets will get damaged by other motorists too narrow one lane each direction, business are being impacted and closing, very Dangerous for cyclists when vehicles make right turns.  Takes 2-3 times longer to go along the danforth than it used too, this will discourage people to come down and shop or dine. Also danger to Snow removal equipment during significant snow accumulations snow plows can be damaged when cement blocks can be accidentally hit, the whole thing was a very bad idea thats my opinion and the opinions of other businesses owners too.	n/a
	Dec 29 2020 12:49 PM	I enjoy and benefit from the changes every day, and I hope they will be maintained after the pandemic finally leaves us. The community is so much stronger and safer now, especially for older pedestrians and cyclists like me.	n/a
54	Dec 18 2020 11:13 AM	Dangerous with the bike lanes	n/a
55	Dec 17 2020 11:47 AM	My husband bikes along it instead of TTC as before COVID. Much safer now!	n/a

Respondents	Response Date	Other (please specify)	Tags
56	Dec 15 2020 09:50 PM	I've shopped along the street pilot	n/a
		I've shopped at stores along the	
57	Dec 14 2020 11:52 AM	street pilot	n/a
58	Dec 13 2020 06:33 PM	Shopped and went to dentist	n/a
		The cyclists are the biggest	
59	Dec 12 2020 11:18 AM	Distraction	n/a
60	Dec 12 2020 09:21 AM	Hate it, I don't go near the Danforth	n/a
61	Dec 11 2020 08:29 PM	I've parked along the street pilot	n/a
		I have almost killed a couple cyclists	
62	Dec 11 2020 08:07 PM	as I couldn't see them while turning.	n/a
63	Dec 11 2020 07:49 PM	I have driven up take out food	n/a
		I have had wine and coffee along the	
64	Dec 11 2020 11:32 AM	street	n/a
		almost been run down by speeding	
	Dec 10 2020 05:42 PM	cyclists	n/a
66	Dec 10 2020 03:16 PM	Soon to visit.	n/a
		Traffic backed because of losing a	
	Dec 10 2020 05:04 AM	lane	n/a
	Dec 07 2020 09:47 AM	I have parked on the street pilot	n/a
69	Dec 07 2020 07:36 AM	I avoided the area completely	n/a
	D 000000000000000000000000000000000000	We believe our strip benefitted from	,
70	Dec 06 2020 07:03 PM	increased foot and bike traffic	n/a
	D 00 0000 00 50 DM	I've shopped at stores, with mask and	,
	Dec 06 2020 02:53 PM	not lingering inside.	n/a
72	Dec 06 2020 11:34 AM	I work along it	n/a
		Picked up food from restaurants,	
		exposed to people on both sidewalk	
72	Dec 05 2020 02:39 PM	and street patios. With inadequate social distancing.	n/a
73	DGC 00 2020 02.38 F W	Picked up curbside from stores; tried	11/4
		to load groceries into cab while	
		crossing bicycle lane to do do so	
		because of pilot arrangement. Some	
		cyclists do not exercise any caution	
74	Dec 05 2020 11:43 AM	re: pedestrians.	n/a
		I have enjoyed the new liveliness of	
		the Danforth, even within the context	
75	Dec 05 2020 11:29 AM	of Covid.	n/a
		I have, as a predestination, been	
76	Dec 04 2020 07:44 PM	almost run down by cyclists	n/a
		I am tempted to bike for the first time	
77	Dec 04 2020 06:11 PM	but haven't yet	n/a
		I've parked and shopped on the street	
78	Dec 04 2020 09:13 AM	pilot	n/a

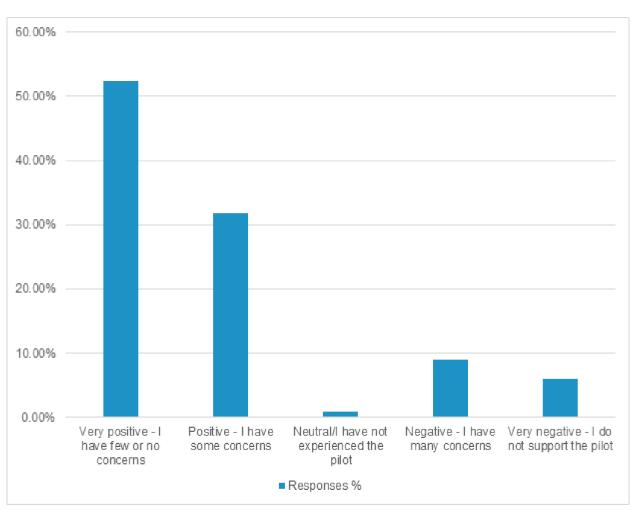
### Danforth Study - Community Meeting 3 Survey

Respondents	Response Date	Other (please specify)	Tags
		I am disabled and have had to find	
		alternative businesses off the	
		Danforth as the parking was so	
	Dec 03 2020 08:52 PM	severely limited for disabled persons	n/a
80	Dec 03 2020 06:04 PM	I live off the street	n/a
		I have tried to access stores along	
8′	Dec 02 2020 03:11 PM	the street pilot	n/a
		avioding danforth because of bike	
82	Dec 02 2020 02:13 PM	lanes	n/a
		I arrived via the cycle tracks to go to a	
83	Dec 02 2020 01:58 PM	back patio.	n/a
		Stuck in traffic and giving off more	
84	Dec 02 2020 11:14 AM	emisions	n/a
		I have parked, shopped and loaded	
8	Dec 01 2020 09:01 PM	my car with parcels	n/a
86	Dec 01 2020 08:21 PM	I have parked along the street.	n/a
87	7 Dec 01 2020 07:58 PM	ridden as passenger	n/a
		Been staying away from the Danforth	
88	Dec 01 2020 07:50 PM	since the pilot project started	n/a
		I have used takeout from various	
89	Dec 01 2020 06:24 PM	restaurants	n/a
		I've almost been knocked over by	
90	Dec 01 2020 02:04 PM	cyclists	n/a



### Q 13. What is your overall experience of the pilot?

Answered 2185 Skipped 342



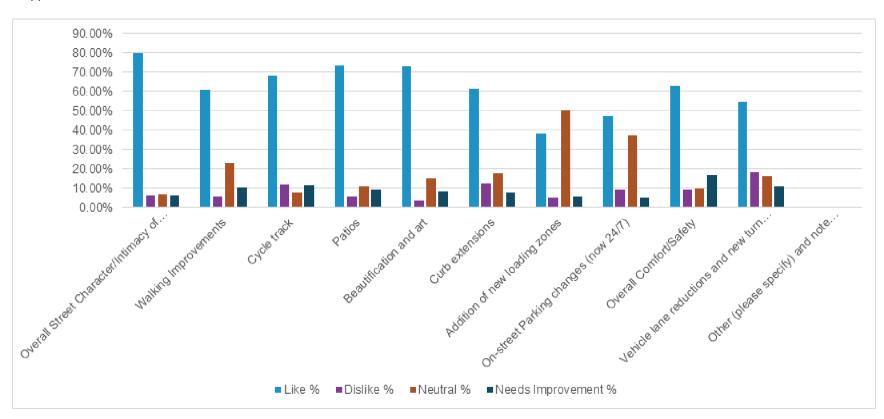
Answer Choices	Responses %	Responses #
Very positive - I have few or no concerns	52.36%	1144
Positive - I have some concerns	31.81%	695
Neutral/I have not experienced the pilot	0.87%	19
Negative - I have many concerns	8.97%	196
Very negative - I do not support the pilot	6.00%	131



#### Q 14. Please let us know what you thoughts on the following pilot elements:

The pilot allowed the City to test the installation of complete street elements on the Danforth Avenue. Getting the community's feedback on what they liked or did not like will help us refine the pilot for the future.

Answered 2143 Skipped 384







#### **Community Meeting 3 Survey Results**

		"	Dislike	Dislike	Neutral	Neutral	Needs Improvement	Needs Improvement	
Answer	Like %	Like #	%	#	%	#	%	#	Total
Overall Street									
Character/Intimacy of the street	80.09%	1693	6.39%	135	7.05%	149	6.48%	137	2114
Walking	00.0970	1093	0.3970	133	7.0576	149	0.40 /0	137	2114
Improvements	60.88%	1284	5.83%	123	22.85%	482	10.43%	220	2109
Cycle track	68.08%	1427	12.26%	257	7.97%	167	11.69%	245	2096
Patios Page 1	73.70%	1522	5.81%	120	11.19%	231	9.30%	192	2065
Beautification and	72.86%	1511	3.56%	74	15.40%	220	0.100/	170	2079
art		1514				320	8.18%		2078
Curb extensions	61.49%	1260	12.59%	258	17.91%	367	8.00%	164	2049
Addition of new	00.400/	770	E 4E0/	444	FO FOO/	4000	E 000/	400	0007
loading zones	38.10%	776	5.45%	111	50.56%	1030	5.89%	120	2037
On-street Parking	47 500/	005	0.600/	100	27 520/	770	E 2E0/	111	2072
changes (now 24/7)	47.52%	985	9.60%	199	37.53%	778	5.35%	111	2073
Overall	63.28%	1308	9.58%	100	10.11%	209	17.020/	252	2067
Comfort/Safety Vehicle lane	03.20%	1300	9.56%	198	10.11%	209	17.03%	352	2067
reductions and new									
turn lanes	54.60%	1139	18.50%	386	16.06%	335	10.83%	226	2086
Other (please	J <del>-1</del> .00 /0	1100	10.5070	300	10.0070	000	10.0370	220	2000
specify) and note									
whether you liked									
or disliked it.	n/a	n/a	n/a	n/a	n/a	n/a	n/a	n/a	480

Respondents Respon	se Date	disliked it.	Tags
		Serious issues with congestion along Danforth and lots of	
1 Jan 24 2	2021 11:29 PM	traffic on local streets due to reduction of lanes on	n/a
<b>2</b> Jan 24 2	2021 05:23 PM	I liked the curb extensions for pedestrian safety, but	n/a
<b>3</b> Jan 24 2	2021 04:35 PM	some of the intersections need more protection. Still feels	n/a
<b>4</b> Jan 24 2	2021 12:42 PM	The turns need safer crossings of the bike lanes	n/a
	2021 11:32 AM	don't like cars/trucks blocking/parking in the bicycle lanes	n/a
		The bike lanes are great but the design is a bit dangerous	
		with pedestrians who are unaware of changes jumping	
<b>6</b> Jan 23 2	2021 07:14 PM	right into the lane to j-walk and the lane design itself being	n/a
		I fought the Danforth felt chaotic. I really really hate trying	
<b>7</b> Jan 22 2	2021 04:08 PM	to get in and out of my car when there's traffic so close.	n/a
	2021 03:15 PM	The concrete separators were not very safe for cyclists	n/a
	2021 10:24 AM	Opening doors on cars is dangerous now, but unavoidable	n/a
		Crossing the bike lanes is worse than crossing the street.	
		This is new to Danforth and is not intuitive. Cyclists have	
		been extremely rude. Dislike. Not enough room to get into	
<b>10</b> Jan 21 2	2021 11:53 PM	and out of a vehicle safely. Dislike. Congestion when	n/a
		Traffic has become a very prevalent problem, especially at	
		the intersection of Broadview and Danforth. Often, there	
<b>11</b> Jan 21 2	2021 09:42 PM	are street cars that back up the whole intersection, which	n/a
		The reduction of street parking due to exaggerated	
		'space' for the buses and around corners is WAY too	
		much, takes away from parking. 2. Reduction of lanes to	
		one each way is a JOKE for traffic flow. You need to AT	
		LEAST have 2 lanes in the direction of rush hourtraffic	
		now is at a standstill from about Coxwell to Dawes every	
		evening rush hour, and all the way to Broadview	
		eastbound in the morning rush. Such a stress for	
<b>12</b> Jan 21 2	2021 04:27 PM	drivers/waste of gas/waste of time! WHY CAN'T YOU	n/a
		Dislike the oversized standards at side street	
<b>13</b> Jan 21 2	2021 01:59 PM	intersections. Far to small for emergency vehicles when	n/a
		I am a paramedic and have experienced how bad it is to	
		drive an emergency vehicle along the Danforth. The new	
<b>14</b> Jan 21 2	2021 01:49 PM	changes make it dangerous and very difficult to manage	n/a
		I want to reinforce that the street feels much calmer and	
		safer. There used to be way too much speeding,	
<b>15</b> Jan 20 2	2021 08:34 PM	especially further east on the Danforth. It's safer for	n/a
		A key issue has been enforcement of the cycle track right	
		of way and curb extensions. Encroachment has occured in	
<b>16</b> Jan 20 2	2021 02:07 PM	many locations causing conflicts between bickes,	n/a
<b>17</b> Jan 20 2	2021 11:44 AM	No room for emergency vehicles	n/a
		Clearer signage and beautification should be a priority for	
<b>18</b> Jan 20 2	2021 07:32 AM	2021. The project is amazing and visitors to the area	n/a
		very little space to get in and out of car on passenger side	
		beside bike lane - can be very dangerous for biker. dislike.	
		No access to curb for wheel-trans users/other disabled	
<b>19</b> Jan 19 2	2021 09:03 PM	road users unless at the beginning and end of blocks -	n/a
		• • •	

Respondents	Response Date	disliked it.	Tags
		Need more and permanent curb extensions. Raised bus	
		stops like on Sherbourne. Enable restaurants close to bus	
20	Jan 19 2021 07:52 PM	stops to have patios too. Make the patios permanent and	n/a
		While the additional patios and cycling lane are good, I'm	
		concerned about havin gonly 1 driving lane in each	
		direction, which will be a problem once population	
	Jan 19 2021 09:57 AM	intensifies (doubles) - even if not everyone drives, for the	n/a
22	Jan 19 2021 09:09 AM	there are some areas where it is difficult to see bikes	n/a
		Dislike positioning of planters so close to side streets for	
		turning cars. Worried about snow covering so many	
23	Jan 18 2021 07:08 PM	obstacles. Worried that winter time parking and walking to	n/a
		Needs to extend cycling infrastructure farther east. Also	,
24	Jan 18 2021 07:00 PM	need to increase cycle safety to the stretch between	n/a
		I feel a lot of people fail to realize that there is in fact a	
0.5	I 40 0004 00:05 DM	seperate bike lane. Pedestrians tend to walk within the	
25	Jan 18 2021 06:35 PM	bike. I've had a few instances where i almost ran into	n/a
		Toronto is not Miami. It is cold 5-6 months out of the year, so rewarding cyclists to the detriment of vehicles &	
26	Jan 18 2021 05:41 PM	business is not warrented.	n/a
	Jan 18 2021 05:06 PM	I would reconsider the overall size of the bike lanes.	n/a
	Jan 18 2021 12:58 PM	I would say start with a new plan	n/a
20	0411 10 2021 12.30 1 W	The street doesn't feel like a highway anymore. If feels	II/a
29	Jan 18 2021 12:19 PM	like what a Main Street should be.	n/a
	Gail 10 2021 12:10 1 W	the garden blocks sometimes move to the cycle lane and	11/4
		would have to move around them. maybe have a heavier	
30	Jan 18 2021 11:35 AM	base?	n/a
		With reduced vehicle traffic the Danforth is a mess, when	
		we get back to normal it will force cars on to back streets.	
31	Jan 18 2021 09:53 AM	The bikes are bad for walker too.	n/a
		Appreciate the painted areas on the street, bike lanes, etc.	
		but there's too much visual information– angled lines	
		designating parking butting-up to graphic designs on the	
32	Jan 16 2021 11:39 PM	street. Love the idea but it's too visually distracting.	n/a

Respondents	Response Date	disliked it.	Tags
		The focus on building outdoor patios for wealthy	
		consumers and neighbourhood tourists to go drink \$15	
		beers outside, instead of infrastructure that supports	
		marginalized, low income, disabled, and homeless	
		residents who actually live in this neighbourhood is	
		dissapointing: the city is ticketing people sleeping on the	
		street, kicking them out of their spots, stealing their tents	
		and possessions, and making it illegal to camp in tents	
		outside, while also spending millions of dollars on building	
		tents outside so rich people can eat lobster. As a lifelong	
		resident of danforth, I would MUCH rather have to	
		sidestep or move out of the way because there is a	
		homeless person sleeping on the street, than move out of	
		the way of rich outdoor diners. The prioritization of outdoor	
		dining and simutaneously criminzalization of outdoor	
33	Jan 16 2021 01:18 PM	camping is disgusting.	n/a
		Dislike the zig-zagging of the bike lanes. Prefer straighter	
	Jan 16 2021 10:10 AM	lanes	n/a
35	Jan 15 2021 02:24 PM	The urban design was good. I loved the patios	n/a
		I live on MORTIMER Ave and the traffic has been pushed	
		north to my street but I understand the need for these	
36	Jan 15 2021 02:18 PM	types of improvements on the Danforth.	n/a
		Cycle lanes were not wide enough. Making it unsafe to	
37	Jan 15 2021 01:12 PM	pass slow cyclists, and creating bottlenecks.	n/a
		The only thing I disliked about the improvements was that	
		they felt temporary and a bit flimsy. Robust changes to the	
		street would be amazing. Id be interested to know if	
		reducing parking (maybe more of a loading/10 min lane)	
		to make the streets more people friendly would be even	
		better. Even when we drive along danforth, we prefer to	
38	Jan 15 2021 11:34 AM	park in a lot or on a side street.	n/a
		Still lots of cars parking in bike lane areas where there	
		isn't a physical blockade. Huge improvement from before	
	45 0004 00 50 414	though! Pedestrians crossing the street and into bike	,
	Jan 15 2021 08:53 AM	lanes needs some additional education.	n/a
40	Jan 14 2021 06:57 PM	TRAFFIC CHAOS!!!	n/a
		Llavad this finally was have a made mainth a who and facility	
		I loved this -finally we have a real neighbourhood feeling	
		on the Danforth!! Design issues that can be solved: When	
		biking I had problems with planters jutting out and having	
		to zig-zag, and cars turning right when driving I'm	
		paranoid about cyclists as I find it hard to see them. The	
		bike lane could be improved to a more permanent	
		structure (up from the car lanes) so it's easier to see	
		cyclists and cyclist have a stronger presence and will be better able to maneouvre. Also Patios/restaurants: the	
44	Jan 14 2021 05:05 PM		n/a
41	Jan 14 2021 05:05 PM	sunbrellas hang over bikelanes and can create a hazard	n/a

Respondents	Response Date	disliked it.	Tags
40	Jan 44 2024 02:52 DM	I disliked that the improvements end at Dawes. We need better pedestrian and cycling facilities all the way to Victoria Park Ave (and beyond). Danforth Ave continues into Scarborough. This is a racial and equity issue. Residents and business east of Victoria Park Ave deserve and should benefit from the same improvements. I know there has been a study for this section in the past, and this current study is much more comprehensive, so things learned here should be considered and implemented to east of Victoria Park Ave. Please work with Gary Crawford, convince that man using the result of this study, to build a case as to why he should make this happen in	
	Jan 14 2021 03:52 PM	2021 on part of Danforth Ave in his ward.	n/a
	Jan 14 2021 03:47 PM	Less cars, more space  I just want to say I LOVVVVVEEEEE the new bike lanes	n/a
	Jan 14 2021 03:30 PM Jan 13 2021 07:46 PM	and feeling safer biking to work!!!  The pilot project was more pedestrian and storefront business friendly, but this did narrow the road lane. Not sure if much can be done about this trade off.	n/a n/a
	Jan 13 2021 07:46 PM	Bike lanes need to be straight. Weirdly curvy	n/a
	Jan 13 2021 09:44 AM	My big issue with walking is that planters take up a large portion of available sidewalk, making the additional space somewhat superfluous as there are bottleneck situations quite often.	n/a
48	Jan 12 2021 09:00 PM	I love the bike lanes! Especially that they are separated from traffic by the beautiful flower planters. Would love to bike to restaurants and enjoy the patios in the summer	n/a
49	Jan 12 2021 06:32 PM	One thing I am concerned about on this street is that vehicles have the right to turn right on Pape/Danforth when traffic light is red. I have personally experienced being cut off by drivers multiple times. I've also seen near misses where the vehicle almost hit someone and one incident where a driver was in an accident. it's busy street with many pedestrians and drivers seem to think they have the right of way even when the walk signal is on.	n/a
50	Jan 12 2021 12:13 PM	The Danforth still seems dedicated to cars, not pedestrians	n/a
51	Jan 12 2021 10:09 AM	confusion between bikers, pedestrians, and cars due to lack of visibility	n/a
52	Jan 12 2021 09:54 AM	More street furniture and spaces like the Alexander Square	n/a

Respondents Response Date	disliked it.	Tags
<b>53</b> Jan 12 2021 09:36 AM	Just need to continue to work on the safety of cyclists at intersections with the new cycle lane situation being confusing at times for drivers (or even if not confusing it's still something driver's can forget about so need to further improve this perhaps with even bigger more prominent signs and more caution signs for the cyclists as well).	n/a
	I think the temporary nature of the pilot limited the amount of investment (private and public) in infrastructure and beautification, but that should be addressed if made permanent. My biggest concern was that there weren't many improvements from a pedestrian perspective - in fact it would be worse given higher anticipated visitors/residents. For example, the numerous patios and vegetable stands are fantastic and make for a lively street, but there create pinch points for pedestrians (especially those with barriers to accessibility). Sidewalks would ideally be widened in the long run, and at the very lease	
<b>54</b> Jan 12 2021 09:34 AM	new cycling rings/mail boxes/etc should be repositioned.  Turning without lights onto danforth and off of danforth is	n/a
<b>55</b> Jan 11 2021 11:26 PM	much more unsafe as you have pedestrian and fast moving cycling traffic to watch for. I dislike the fact that turning is much more difficult and unsafe.	n/a
FO Law 44 0004 00:40 FM	Strongly dislike-The crossing at side streets to access Danforth by Car, too dangerous for pedestrians and Cyclists, one has no visibility to either Cyclists or on	
<b>56</b> Jan 11 2021 09:49 PM <b>57</b> Jan 11 2021 09:17 PM	coming traffic Driving was backloged.	n/a n/a
58 Jan 11 2021 08:32 PM	Some good points but now open drivers door is quite dangerous for driver and other vehicles as well as passenger door into fast bicycles. Loading zones too big and loss of parking. Right turn lanes are totally unnecessary and waste badly needed parking. Street patio in front of regular patio overcrowds the narrow sidewalk with servers and customers coming, going and waiting.	n/a
<b>59</b> Jan 11 2021 08:26 PM	I think accessibility needs to be a consideration. In many cases, patios and store displays take up a large amount of the sidewalk, making it quite inaccessible for those using wheelchairs, walkers, etc. There needs to be a maintenance of an adequate right-of-way (while maintaining patios and the bike lanes as crucial elements) – maybe this means narrowing the driving lanes to also	n/a
39 Jan 11 2021 08:20 PM	encourage cars to drive more slowly.  Generally liked changes, although space for walking has	11/a
<b>60</b> Jan 11 2021 08:24 PM	been reduced and is a bit congested	n/a

Respondents   Response Date	disliked it.	Tags
	Both the parking and bike lanes really narrow traffic lanes	
<b>61</b> Jan 11 2021 08:20 PM	on some stretches. Maybe we just need smaller cars	n/a
<b>62</b> Jan 11 2021 07:55 PM	Not enough left turn lanes	n/a
<b>63</b> Jan 11 2021 06:43 PM	Need accessibility parking at regular intervals	n/a
	When driving and making a right turn off Danforth the	
	vision to check for on-coming cyclists was often	
<b>64</b> Jan 11 2021 06:41 PM	obstructed or difficult. Hi	n/a
	I love the cycle lanes, they are my favorite way to travel. I	
	do worry at some intersections that cars turning left may	
<b>65</b> Jan 11 2021 06:16 PM	not see cyclists until it is too late	n/a
	it was a bit confusing. in the height of the summer there	
	was a lot going on- graphics and planters and patios. I	
	generally liked it and thought is was biting off a lot. but it	
<b>66</b> Jan 11 2021 05:35 PM	was too busy for SD for COVID	n/a
<b>67</b> Jan 11 2021 05:01 PM	It is very visually busy on the street, feels very crowded	n/a
	I think the bike lanes are great but can be dangerous to	
	cars turning right. There is potential for blind spots and	
	cyclists being hit when they have a green light and a car	
<b>68</b> Jan 11 2021 03:59 PM	going in the same direction takes a right turn.	n/a
	Sight lines need improvement. A bit too much stuff	
<b>69</b> Jan 11 2021 03:28 PM	distracting to drivers and looks generally cluttered.	n/a
<b>70</b> Jan 11 2021 03:23 PM	Both the driving lanes and the parking are too narrow	n/a
	Not clear if 24/7 parking would mean paid parking 24/7. If	
	so, that would would make it inaccessible and	,
71 Jan 11 2021 01:31 PM	unaffordable to many who must drive to The Danforth	n/a
	very hard to make a right turn in a vehicle or walking to	
	prevent being it by a bicyle. hard to see everyone is	
70 Law 44 0004 40:40 DM	moving so quickly maybe bike should stop at all streets	
<b>72</b> Jan 11 2021 12:48 PM	intersection or introduce HUGE yield or slow down signs	n/a
	I really enjoyed having the cycling lanes because it felt	
72 lon 11 2021 00:50 AM	safer as a cyclist biking in the area. However, I feel that	2/2
73 Jan 11 2021 08:59 AM	the sidewalks could use more space for pedestrians.	n/a
<b>74</b> Jan 10 2021 11:41 PM	We don't go on bike lanes for sportin some cases last	nlo
74 Jan 10 2021 11.41 PW	fall, it was necessary to get by obstructions.  Walking space is challenging in some sections.	n/a
	Specifically Logan and Danforth on the north east side by	
	the fruit markets. Impossible to get around with the old bike	
<b>75</b> Jan 10 2021 04:37 PM	post stands the spill out of the vegetables etc.	n/a
73 Sail 10 2021 04.57 1 W	Overall the Pilot has significantly improved the overall	II/a
	experience of the danforth. I would be very disheartened	
	if, at the conclusion of the Pilot, the cycle track and	
<b>76</b> Jan 10 2021 03:37 PM	extended patios were removed.	n/a
0 0 0 0 0 0 0 0 0 0 0 0 0 0 0 0 0 0 0	It is still not well enough protected for cyclists. Cars cutting	11/U
	me off wherever they could and parking or stopping in the	
<b>77</b> Jan 10 2021 12:59 PM	bike lane. trians	n/a
<b>78</b> Jan 10 2021 11:55 AM	Really hard to turn onto Danforth from side streets	n/a
70 Can 10 2021 11.00 / W	intering hard to tarm onto barnorum nom onto outooto	. I/ G

Respondents	Response Date	disliked it.	Tags
		I love the beautification of the art! Because of the bike	
		lanes right beside patios, especially with Covid, I chose	
		not to sit where people were biking past me and breathing	
		heavy or walking and talking on the other side. Did not	
		feel safe. Traffic has intensified, even with Covid. I feel if this project would have come about when people were	
		going to work daily etc. pre Covid the traffic would be a	
		nightmare. Our family had to come up with alternate	
		routes, driving further so contributing more pollution when	
		we needed to drive. Personally, although I've cycled on	
		Danforth I find it too busy so prefer quieter, less busy	
79	Jan 10 2021 09:41 AM	streets to commute on.	n/a
		Vehicle lane reductions=a lot more traffic on the side	
80	Jan 10 2021 07:53 AM	streets, where people LIVE. It is unbearable.	n/a
		the main goal seems to specify increased safety and	
04	Jan 09 2021 08:19 PM	enjoyment, yet significantly increased the danger (esp for ebikes)	n/a
01	Jan 09 2021 00.19 FW	When in a vehicle turning across bike lanes (right hand	11/a
82	Jan 09 2021 08:19 PM	turns) visibility of cyclists is a challenge	n/a
		should reduce vehicle traffic much more, no vehicles on	
83	Jan 09 2021 04:26 PM	weekends at all!	n/a
		Pedestrian crossing was more.dangerous because bikes	
		didn't yield to pedestrians since they thought they had	
		absolute right of way. I was nearly hit twice. Very bad	,
84	Jan 09 2021 01:50 PM	experience.	n/a
		Concerns for cyclists' safety when making right turns.  Distance of bike lane from traffic lane makes it difficult to	
85	Jan 09 2021 12:24 PM	see oncoming cyclists when making right turn.	n/a
	0011 00 2021 12.211 101	The extra parking/delivery reduces visibility and makes it	II/G
86	Jan 09 2021 12:23 PM	dangerous for pedestrians	n/a
		New turn lanes are not evident. Street parking is	
		dangerous when drivers are opening the doors directly	
87	Jan 09 2021 07:51 AM	into oncoming traffic.	n/a
		I really love the extension of the restaurants and less	
00	In 00 0004 44.45 DM	traffic. On Queen patio was too close to traffic but not on	- 1-
88	Jan 08 2021 11:45 PM	The Danforth.i really feel a real European flavour.  I love that there are bike lanes now! However they are a	n/a
89	Jan 08 2021 07:10 PM	bit twisty and turny and somewhat cramped sometimes	n/a
	Jan 08 2021 04:20 PM	1	n/a
	Jan 08 2021 11:37 AM	Speed of bikes intersecting with pedestrians	n/a
		I love the whole projects as a whole but do not like that the	
		bikes waive in and out as it's confusing for bikers and	
		pedestrian. I find on many occasions pedestrians standing	
92	Jan 08 2021 09:49 AM	on the bike lane.	n/a
	In 00 0004 00 44 444	It is spectacular in every way! Better for cyclists, better for	- /-
93	Jan 08 2021 09:41 AM	drivers, better for pedestrians. More please!!	n/a

Respondents	Response Date	disliked it.	Tags
		it was crowded, noisy, didn't allow for pedestrians to	
		distance with patios on the sidewalks, pedestrians had to	
		cross bike lanes to cross the street which was dangerous,	
		cyclists didn't obey rules of the road. This was clearly	
		designed for businesses and not pedestrians. People with	
94	Jan 08 2021 09:09 AM	mobility issues/devices were really screwed over	n/a
		I feel the road has become alot less safer for both cars	
		and bicycles. We have 6 minths with snow on the ground	
		which limits the bicycle users. Alot of wasted space for 6	
95	Jan 07 2021 05:34 PM	months	n/a
		When helping elderly person out of car & to their walker,	
		they were exposed to cyclists zipping by and if felt	
96	Jan 07 2021 05:02 PM	dangerous.	n/a
		Year round prioritizing of bikes and bike lanes, extremely	
97	Jan 07 2021 02:11 PM	bag ideas	n/a
00		Like the feel of the area being quieter due to lane	,
98	Jan 07 2021 11:59 AM	reduction. Slower traffic.	n/a
		I have concerns about the ability of motorists when	
00	Law 07 0004 44:40 AM	making turns and intersections without stop lights to see	
99	Jan 07 2021 11:48 AM	cyclists in the cycle track.	n/a
		The bike lanes made accessing the Danforth and	
100	Jan 07 2021 10:24 AM	downtown Toronto easier and safer. I greatly appreciated their addition to the Danforth.	n/a
100	Jan 07 2021 10.24 AW	Difficult to see bike lane cyclists when making a right hand	11/a
101	Jan 06 2021 11:00 PM	turn and parked cars are close to the intersection	n/a
101	3411 00 2021 11.00 1 W	The radius on turning lanes (turning right) isn't	II/a
102	Jan 06 2021 08:37 PM	comfortable and needs some adjustments to the angles	n/a
	Jan 06 2021 06:45 PM	Disliked bike lanes	n/a
100	0011 00 2021 00.10 1 W	I wonder about dangerous driving onto Danforth from	11/4
104	Jan 06 2021 05:41 PM	sidestreets, due to obstructed sightlines	n/a
101	04.1.00 2021 00.1111 111	I wish the cycle track didn't have to weave around the	117 CA
		patios! It was difficult to manage with a child in my cargo	
105	Jan 06 2021 05:40 PM	bike.	n/a
		the amount of blind spots is unreal, turning right is a	
106	Jan 06 2021 01:17 PM	HUGE HAZARD to bikers/drivers/pedestrians.	n/a
	Jan 06 2021 10:02 AM	It's wonderful in all respects!	n/a
		The patios can feel unsafe given the proximity to the road.	
		I'm not sure what the solution is, but just acknowledging a	
		primary issue of safety and a secondary issue of	
108	Jan 06 2021 09:06 AM	pollutants.	n/a
		not safe for getting out of vehicle for either the driver or	
109	Jan 06 2021 01:11 AM	passenger	n/a

Respondents	Response Date	disliked it.	Tags
		This road is a key access to cross to the center of the city and the DVP. When covid is over there will be chaos with people trying to access the bridge. Along Danforth where people need to turn into large store parking lots, traffic is	
	Jan 05 2021 09:11 PM	backed up because of cars trying to turn right.	n/a
111	Jan 05 2021 08:03 PM	thought it worked well	n/a
112	Jan 05 2021 07:05 PM	Bike lanes are barely used compared to the need of cars. Dislike the dedication of main city thoroughfare lanes to cyclists. Should have used a more underutilized corridor like dundas.	n/a
112	Jan 05 2021 06:11 PM	When I cycle, I notice that driver's and pedestrians are not yet aware of new bike lanes, which causes safety concerns.	n/a
113	Jan 05 2021 00.11 FW	The delays in traffic due to limited left and right hand	II/a
114	Jan 05 2021 06:04 PM	turning lanes slows down traffic	n/a
	Jan 05 2021 05:49 PM	I said above. Waste of time and money when the city is supposedly short of funds using CV-19 as an excuse, and so using this 'improvement' to gouge local residents on our already ecxessive and dishonest property taxes. That is what this is all about, and you know it.	n/a
	Jan 05 2021 04:45 PM	this project created a major, enormous traffic jam all day long along danforth street now it is a nightmare to drive. car have permanently being 100% of time in a constant traffic jam while bikelines are barely used	n/a
117	Jan 05 2021 04:43 PM	Reduction of noise from traffic east of Pape, and especially east of Greenwood needs attention.	n/a
118	Jan 05 2021 03:45 PM	poor visibility on right hand turns easy to miss a biker with cars obstructing view.	n/a
119	Jan 05 2021 03:11 PM	Having the car/bike/parking space well-defined generally improved driving and turning on Danforth.	n/a
120	Jan 05 2021 02:54 PM	I am not sure if it should be going all the way to Victoria Park. This may improve in time, but I feel it is more likely to get support if going only to Donlands. I noticed that is around where the bustle stopped and the traffic started.	n/a
	Jan 05 2021 02:26 PM	Re: parking (dislike) - number of parking spaces is fewer and placing - in some places only on one side of the street may (I believe will) negatively impact drivers/car passengers with mobility issues.	n/a
122	Jan 05 2021 02:15 PM	feels so much safer cycling and walking	n/a
123	Jan 05 2021 02:09 PM	I haven't noticed: The change to 24/7 parking seems good, but does that mean you still have to pay for parking even in the middle of the night?	n/a
124	Jan 05 2021 01:01 PM	There need to be more seating areas for seniors such as the beautiful courtyard at Carrot Common.	n/a

Respondents Response Date	disliked it.	Tags
<b>125</b> Jan 05 2021 12:29 PM	There doesn't seem to be any reduction in the number personal motor cars. They are just slower and closer together. A lot of them cut through side streets like Oakcrest Ave and Stephenson so they can speed faster.	n/a
<b>126</b> Jan 05 2021 11:58 AM	The curb extensions and parking make it very difficult to turn right from the Danforth and have visibility to bicycles. Even if you come to a full stop it is almost impossible to see if a bike is coming so you have to go and hope they will stop. When turning right or left onto the Danforth from a side street, you cannot see oncoming traffic from the Danforth without your car blocking the bike lanes. If it is busy, you could end up blocking the lane for a few minutes and disrupting bike traffic.  when driving, there are many visual distractions due to	n/a
<b>127</b> Jan 05 2021 10:56 AM	increased need for safety barriers.	n/a
<b>128</b> Jan 05 2021 10:40 AM	Bike lanes have to jig around patios. dislike. Flower planter bins get pushed out of place. too tight for bikes.	n/a
<b>129</b> Jan 05 2021 10:10 AM	Found it dangerous turning onto and off of the danforth due to order of traffic eg. onto the Danforth looking out for peds, bikes, parked cars then moving cars. I dislike what you have done and no longer walk or cycle along the Danforth and I live one block north. You have ruined my experience of the street. I only drive short stints if I need to and the driving experience is now horrible and I dread it even though I only drive when absolutely necessary. Sometime I drive completely out of my way to avoid the Danforth. I dislike the speed bumps you have now installed all over the neighbourhood streets. You cannot drive the speed limit of 30. This is safety overboard.	n/a
Jan UO ZUZ I TU. TU AIVI	drive the speed limit of 30. This is safety overboard.	II/a

Respondents	Response Date	disliked it.	Tags
130	Jan 05 2021 10:00 AM	The Danforth is now a nightmare. I avoid it when driving, as do other drivers. We are now congesting side streets since it is no longer drivable. What is going to happen when people return to work? Especially during rush hour. Driving on the Danforth now feels like rush hour 24/7. There is no future thought being put in place. The planners are planning as if the pandemic is the future state for good. Safe cycling is needed, but cars are needed too. Not everyone walks, bikes or takes the TTC to get around the city. I want to move out of my neighbourhood because I've now been punished for choosing to drive my car. I cannot cycle to work, it is too far and there are no shower facilities to clean off the sweat from cycling. It's also not feasible for me to take the TTC everywhere. But since the Danforth now only caters to cyclists (many who don't follow traffic laws) I now have to take side streets to get anywhere in a reasonable amount of time. I doubt that the people who live on these side streets are happy that their street has now become a thoroughfare. But like I said the planners only care about the cyclists. This is the new Toronto: Hate cars, but lots of love to bicyles.	n/a
	Jan 05 2021 09:38 AM	The bicycle lane became a bit of a dodgy proposition; bikes and e-bikes whizzed along with near collisions with pedestrians crossing from their cars to the sidewalk. Bicycles, e-bikes and e-scooters need to be managed more effectively re: vehicles speeds and pedestrian safety.	n/a
132	Jan 05 2021 12:27 AM	Love bike lanes! For first time I now bike in winter	n/a
133	Jan 05 2021 12:08 AM	The atmosphere on the Danforth has changed for the better - it feels more like a village, more European and has a buzz - like and love it!	n/a
134	Jan 04 2021 11:37 PM	Vehicle turn lanes need improved markings/signage to better delineate them and people need to NOT STOP THEIR VEHICLES in spaces designated for turning/cyclists. I have seen far too many careless and inconsiderate drivers 'dropping off' or stopping which creates a nasty bottleneck at corner & intersections.	n/a
135	Jan 04 2021 11:15 PM	I disliked cycling lane and reduse of parking space on danforth ave while cycle lane has very less use in winter time and because of cycle lane too much traffic always most of day	n/a
		the curving bike lanes were confusing at first, but I got	,
	Jan 04 2021 09:47 PM	used to them.	n/a
137	Jan 04 2021 09:46 PM	Dislike "right-hook" bicycle infrastructure	n/a

Respondents   Response Date	disliked it.	Tags
	making right turns is dangerous. There are often no sight lines and the bikes assume no responsibility to ensure their own safety and others. All they seem to be good at is honking. There is too much going on to drive safely, so I avoid the street pretty much. I walk the subway c I t and	
138 Jan 04 2021 09:	· ,	n/a
<b>139</b> Jan 04 2021 08:	In principle, I think the idea and design behind the changes is commendable. As a cyclist and pedestrian along that stretch of road between Danforth and Jones I have concerns because patios and pedestrians have moved closer to cyclists and cars and it's sensory overload. I've almost hit pedestrians who forget to check the bike lane and I've had to reroute around delivery trucks and personnel who forget to check the bike lane. Cyclists get sandwiched in the middle. Also, drivers are more frustrated with the reduction in lanes and so cars are swerving wildly putting everyone at risk. I'm actually more nervous biking along the lanes than I was before they	n/a
<b>140</b> Jan 04 2021 08:	,	n/a
<b>141</b> Jan 04 2021 07:	Pedestrians crossing between lights are stepping into bike lanes without looking. Super dangerous.  I generally like the improvements. I feel it could go further, especially with respect to beautification. For eg., I like the	n/a
<b>142</b> Jan 04 2021 07:	·	n/a
<b>143</b> Jan 04 2021 07:	It was so great cycling on the Danforth this summer. I felt SO much safer.	n/a
444 lon 04 2024 07:	I love the bike lane. But there is serious danger w pedestrians j walking into it. Needs to have bars or something to limit people from walking into it. Additionally, cars turning in and out of narrow driveways and at some lights cannot see cyclists due to sometimes illegal parking beyond where they're allowed and in some places legal	n/a
144 Jan 04 2021 07:	Love the new improvements, but cyclists and people exiting their vehicles have daily almost-accidents. Drivers	n/a
145 Jan 04 2021 07:	I feel as a driver that it's difficult to see behind me, in my passenger mirror, if a cyclist is coming behind me, when I	n/a n/a
147 Jan 04 2021 06:	Narrow parking which makes it difficult to get in/out of your	n/a

Respondents	Response Date	disliked it.	Tags
		Need to find a way to slow down bicycles and get them to	
		stop at stop signs. Also add more place to securely lock	
148	Jan 04 2021 06:27 PM	up bikes	n/a
		I find it frustrating to drive on the Danforth. Too much	
		traffic in the single lane. I always shoopt up to Mortimer	
149	Jan 04 2021 06:18 PM	and take it across to Wodbine to visit my daughter	n/a
		I like that the bikes are safely behind parked cars. I walk	
450	lan 04 2024 05.57 DM	and drive and as a driver I felt safer with the cyclists	n/a
150	Jan 04 2021 05:57 PM	having their own lane. I would hate to hit a cyclist!	n/a
		The city failed to update the parking app so it's not	
		possible to pay for parking during rush hour etc. It's really	
		quite silly. 2nd: the parking signs no longer have the	
		number required fore the parking app - I have to find the	
151	Jan 04 2021 05:42 PM	machine where it is usually posted. again rather silly.	n/a
		I think there has to be an adaptation of the new street	,
	Jan 04 2021 05:40 PM	design for all and that it will take time.	n/a
153	Jan 04 2021 05:38 PM	Speeding bikes and careless bike riders are a problem	n/a
		Bikes lanes are dangerous for bikers as well as getting in and out of cars for both drivers and passenger sides. I'm all for bike lanes but not on Danforth. There are alternate	
		streets east and west that bike lanes can be used. NOT EVERYONE CAN AND ABLE TO RIDE BIKES. THEIR	
		ONLY WSY OF ACCESSING THE Danforth is by car.	
		Unsafe getting out of parking a parked car. Lanes are too	
		Barron on the drivers side and I nearly got ran over by a	
		bike. No bike lanes on major streets like Danforth. I might	
		add the cyclist are very dangerous- no regard for	
154	Jan 04 2021 05:37 PM	pedestrians.	n/a
		The major improvement that I would like to see would be	
155	Jan 04 2021 05:31 PM	more parking off the Danforth, or better yet, underground.	n/a
		It is ver hard for a car to turn onto a street when there are	
		those extensions if there is another car getting off the	
156	Jan 04 2021 05:27 PM	street. Impossible and dangerous	n/a
		Bike lanes are dangerous for turning cars. Hard to see	
4.55	L 04 0004 05:00 DM	bikes.Planters do not provide soil or space for trees.as is,	1 -
157	Jan 04 2021 05:26 PM	take up space with little value	n/a

Respondents Response	Date	disliked it.	Tags
450 Jan 04 2020		Everything you did was wrong - Emergency Vehicles cannot get through in a timely fashion. Made it unsafe for bicycle riders and pedestrians and reason being is when passengers getting out of vehicles I have seen over 20 people get hit by bicyles and no excess for disabled people getting dropped off. Most small business not getting the same amount of business as before. Was at Monarch meeting and majority of people there were against this project and you did not allow people to speak (10 mins was bullshit). Also the by-laws have certain	
<b>158</b> Jan 04 202 <sup>2</sup>		measurements for roads and you have not abided by them Calling them cycling lanes is a misnomer. These have	n/a
<b>159</b> Jan 04 202		become highways for e-bikes delivery food at 35 kmh. Very unsafe for everyone!	n/a
100 Jan 04 202		I'm fine with these changes to support local restaurants and other businesses during covid. I'm concerned about what I perceive as the reduction in driving and parking space, and drop-off areas (if I take an Uber) especially if this is intended to be a permanent change. Parking has often been very tight here, especially with the subway-related parking reduction at Chester. I don't have the	II/ G
<b>160</b> Jan 04 202		option of walking or cycling to this location.  Street driving is very slow due to inconsistent enforcement of double parkers and lack of right turn lanes. If you live in Riverdale, this is problematic because there are not a lot of east west routes south of the Danforth (Gerrard is the nearest main road). Commuting cyclists often ride quickly and do not yield to pedestrians. Auto drivers are actually more considerate in that regard. Can't we implement and enforce a speed limit for cyclists so children don't get hit? Walking space has not changed at all since the pilot began although you state that is one of your plans	n/a
<b>161</b> Jan 04 202		objectives. There are problems with pedestrians wandering into the	n/a
<b>162</b> Jan 04 202	1 04:59 PM	bike lane without looking.  The paint encourages cars to park closer to the traffic lane rather than closer to the curb. When opening driver side	n/a
<b>163</b> Jan 04 202		doors this seems dangerous.	n/a
164 Jan 04 2027 165 Jan 04 2027	1 04:55 PM	Need specific accessible parking spots. Even if on side streets I specifically do not like the myriad of cycle protection posts along the on-road cycle route. I realize these are an important safety feature, especially for night time, but they detract from the character of the streetscape that other elements are enhancing.	n/a n/a
<b>166</b> Jan 04 202	1 04:54 PM	Again, dangerous for pedestrians and confusing for drivers	n/a

Respondents Response	Date	disliked it.	Tags
		Am concerned in the winter that the snow between the	
		parking space and the bicyle lane means 2 heaps of snow	
		for one to manoeuvre over. I have bad knees and am	
<b>167</b> Jan 04 202	21 04:53 PM	very nervous about this	n/a
		As a driver its now almost too many things to watch out	
		for. Also too much traffic was diverted up to Mortimer Ave.	
		from the Danforth, now too busy and many speeders and	
		trucks which should not be on the road at all, posted no	
<b>168</b> Jan 04 202	21 04:45 PM	truck signs.	n/a
		I find driving feels slower but also feels safe and more	
		controled. There are some areas where turing vehicals	
<b>169</b> Jan 04 202	21 04:44 PM	cause problems	n/a
		You don't need the poles when turning right on streets	
		such as Logan. Take them all away. Ugly and I've seen	
470   04 000	04 04 00 DM	cars hit them. Not enough parking now. Can't drop	,
<b>170</b> Jan 04 202	21 04:33 PM	people off	n/a
474 lan 04 202	04 04:00 DM	I like that it finally happened immediately after years of	2/2
<b>171</b> Jan 04 202	21 04.29 PW	mediocre dickering.	n/a
		Need to make sure it's still safe and healthy to walk on the sidewalks (physical distancing between pedestrians,	
		around patios, etc). Also, pedestrians entering into	
		bikelanes to cross the street, access cars, or avoid crowds	
		is very dangerous. There needs to be better signage or	
		separation, people just seem to walk willy nilly into the	
<b>172</b> Jan 04 202	21 04·28 PM	bike lanes.	n/a
172 0411 0 1 202	21 0 1.20 1 W	and laries.	11/4
		Need more turn lanes or no turns. Also bicycles are	
		extremely unsafe for pedestrians as they blow through the	
		intersections. Patio and extensions into sidewalks have	
		forced congestion amongst pedestrians Should reduce	
		torn lanes and make no turns. Worry for emergency	
<b>173</b> Jan 04 202	21 04:28 PM	vehicles that need to travel through this corridor.	n/a
<b>174</b> Jan 04 202	21 04:26 PM	Limited parking for ease of shopping when can't walk	n/a
		Need more room for pedestrians, the patios take up too	
<b>175</b> Jan 04 202	21 04:25 PM	much of the sidewalk space.	n/a
		You really have to be aware driving that you look before	
		turning as there are so many things you could hit. It will	
		hopefully slow traffic as otherwise it is dangerous. Also I	
<b>176</b> Jan 04 202	21 04:24 PM	think it will push traffic onto other streets.	n/a
		Some markers in cycle lanes and at corners were badly	
<b>177</b> Jan 04 202	21 04:23 PM	placed	n/a
		Car traffic often congested as many not taking TTC due to	
		Covid. Bike lanes rarely used during the week. Bikers	
4	24 04 46 514	ignoring yellow traffic lights often. Pedestrians still	,
178 Jan 04 202		crossing street in the middle but ignoring bike lanes.	n/a
179 Jan 04 202		reduction to one lane much improves traffic flow (like)	n/a
180 Jan 04 202		Traffic signal timing needs to be improved.	n/a
<b>181</b> Jan 04 202	21 U4.11 PIVI	Would like even more patios	n/a

Respondents Response Date	disliked it.	Tags
	Lots of potential but may need to give some thought to	
<b>182</b> Jan 04 2021 04:11 PM	improving access for special needs	n/a
	I like the extended patios, however, I'm still concerned	
	about their safety as other neighbourhoods have	,
<b>183</b> Jan 04 2021 04:09 PM	experiences with cars driving into the barriers.	n/a
494 lon 04 2024 04:00 DM	I am just concerned about the speed of some of the	2/2
<b>184</b> Jan 04 2021 04:09 PM	ebikes and courier bikes on the bike lanes There are not a lot of people using the bike lanes - the	n/a
	parking is brutal- it's hard to get in and out of your parked	
	car when there is no space to do so and the increased	
	one lane traffic. I also live on Gerrard and the traffic on	
	Gerrard has increased substantially with people trying to	
<b>185</b> Jan 04 2021 03:58 PM	avoid the Danforth.	n/a
	With COVID I don't think the businesses should have had	
	their parking taken away in front of their places of	
<b>186</b> Jan 04 2021 03:41 PM	business. The art is ugly. How much did that cost?	n/a
	None of the changes accomplish their goals but the	
<b>187</b> Jan 04 2021 03:34 PM	opposite. You are making everything worse.	n/a
100 lon 04 2021 02:11 DM	There need to be clearer warnings/deterrences to	n/o
188 Jan 04 2021 03:11 PM 189 Jan 04 2021 03:02 PM	pedestrians who cross the cycle track.  Accessibility for parking - dislike, needs improvement	n/a n/a
Jan 04 2021 03.02 FW	All seems to be working well. Have seen some abuse of	II/a
	cycle track with scooters weaving into and out of back into	
<b>190</b> Jan 04 2021 02:45 PM	car traffic to move around cyclists.	n/a
	Parking in some areas are so close to the road, that it is	
	dangerous to exit your car. No thought taken for the	
<b>191</b> Jan 04 2021 02:37 PM	handicapped!	n/a
100 L 04 0004 00 04 DM		,
<b>192</b> Jan 04 2021 02:01 PM	Challenging to turn out of some streets due to bike lanes.	n/a
	The bike lanes are infringed on farr too frequently by patios and planters, making a ride along the Danforth a	
	very zig-zag process. Passing other bike sis difficult and	
	there's little-to-no-enforcement of vehicles parking in the	
	bike lanes, making passing parked vehicles even mor	
<b>193</b> Jan 04 2021 12:16 PM	edangerous than before the lanes were installed.	n/a
	Fantastic ideas and implementation, just need more re-	
<b>194</b> Jan 04 2021 11:47 AM	education on certain features.	n/a
	miss the centre lane. it made pedestrian crossing mid-	
<b>195</b> Jan 04 2021 11:36 AM	block much safer	n/a
	The bike lanes are not safe for anybody. You cant get out	
	of your car-because you are in live traffic. I use to go to the danforth once a week and now I never. The last time I	
	was there I was in a shop and thier shelves were empty-	
	When I asked why the proprietor of the store told me	
	delivery trucks cant get to her. Why would you do this on	
<b>196</b> Jan 04 2021 10:48 AM	the Danforth -a terrible mistake.	n/a
100 Jan. 0 1 202 1 101 10 7 101		, =

Respondents	Response Date	disliked it.	Tags
		There are not enough curb separations. Curbs are seemingly on only 80% of the route. Cars stop in the bike lanes wherever there is no curb. The bus stops should	
197	Jan 04 2021 10:46 AM	be in the live car lane, and NOT in the bike lane.	n/a
198	Jan 04 2021 10:29 AM	The new planters that mark the boundary between bike and vehicle lanes should be made more visible. The narrow vehicle lanes are now bordered by dark and difficult-to-see planters.	n/a
100	Jan 04 2021 10:25 AM	There are no o real responses here for people who are not in support of these bike lanes. I cycled on the city for years and could not understand these changes to the roads, even then. Will not be in this city long with this continuance.	n/a
		This is a massive improvement and has greatly added to the character and safetyu of the Danforth. However, in Toronto-planned bike lanes there is still work to be done to protect cyclists and pedestrians at intersections where	
200	Jan 04 2021 09:02 AM	often only green paint is used.	n/a
201	Jan 04 2021 07:51 AM	Right hand turn lanes at major intersections needs major improvements  The new infrastructure is great, but drivers need more.	n/a
202	Jan 04 2021 07:06 AM	The new infrastructure is great, but drivers need more education and enforcement as they still park in bike lanes and turn right without checking for cyclists!	n/a
203	Jan 03 2021 09:38 PM	Many restaurant patios spill out into the pedestrian sidewalk. There is a lack of enforcement around cars stopping/parking/ cutting in to the bike lanes.	n/a
204	Jan 03 2021 09:32 PM	Overall, I like everything. I just wanted to provide feedback on the driver blind spots. I am both a driver and cyclist and I've noticed that when driving my car it's difficult to see cyclists in the bike lane when making a right turn off Danforth into the south and North streets if there are many parked cars. It seems to be a bit of a blind spot. I tend to just proceed very slowly (when driving) because it's not always possible to see oncoming cyclists until you're halfway through the bike lane. This concerns me both as a driver and cyclist. I don't know if a possible solution might be mirrors or sensor lights?	n/a
	Jan 03 2021 09:21 PM	barriers/reflective stands look too cluttered-dislike	n/a
		I do like all of the improvements, I just think several of the changes need to go much farther (i.e. more permanent	
206	Jan 03 2021 09:07 PM	and better quality)	n/a

Respondents	Response Date	disliked it.	Tags
		While the general idea and goals are great the	
		engineering and implementation is a joke. Every	
		intersection is designed different, i.e. turn radius are	
		inconsistent and too narrow for the speed limit. Markup is	
		generally inconsistent and colours vary along the	
		Danforth. Countries like the Netherlands and Germany	
		have set a standard for safe and efficient bike lane	
		designs. Why can't we just replicate best practices? Why	
		can't the bike lanes be on a side road that would be much	
		quieter for everyone involved? Traffic on the Danforth	
207	Jan 03 2021 08:14 PM	could still be calmed with the pilot measures.	n/a
201	0011 00 2021 00.141 W	No lanes for emergency vehicles to respond quickly.	1 I/ G
		Motorists cannot see beautiful shop windows because of	
		proximity to parking from only driving lane; lose potential	
208	Jan 03 2021 07:54 PM	customers.	n/a
200	Jan 03 2021 07.54 FW	Customers.	II/a
		Vou need to see if there is someway to improve right turns	
		You need to see if there is someway to improve right turns on the side streets serves bigyels lanes. Also you need to	
		on the side streets across bicycle lanes. Also you need to eliminate the Killzone at right turns at major intersections	
		,	
		where the car should yield to the bicycle. The safe design	
		is where there is a right turn lane tight to the right curb and	
200	L 00 0004 07 54 DM	bicycles must pass on the left just like the provincial road	,
209	Jan 03 2021 07:51 PM	rules require on every other road in the province.	n/a
		parking in rush hour is great - lets me access stores when	,
210	Jan 03 2021 07:48 PM	I am in my car - which is rush hour	n/a
		Traffic is almost incredibly backed up how both ways.	,
	Jan 03 2021 07:45 PM	Turns at Main are awfully designed.	n/a
212	Jan 03 2021 03:00 PM	Some sections of the sidewalk may need to be widened	n/a
		still some turning lanes that are dangerous to cyclists. still	
		seeing cars parking illegally in bike lane at pape and	
		danforth. seeing pedestrians blindly walking into the bike	
		lanes. and cars from perpendicular streets are creeping	
213	Jan 03 2021 10:52 AM	into the bike lanes to make turns	n/a
		Traffic congestion has increased exponentially especially	
214	Jan 03 2021 10:18 AM	from Woodbine to Dawes	n/a
		Very dangerous for getting in and out of your car from	
		street parking spaces. The traffic congestion is terrible	
215	Jan 03 2021 09:00 AM	now that it's been restricted to one lane.	n/a
		Reduced sidewalk space makes it impossible to social	
216	Jan 03 2021 06:17 AM	distance	n/a
		We can improve the bump outs by making them concrete	
		and moulded to fit in with the aesthetic of the existing	
217	Jan 02 2021 11:51 PM	sidewalks	n/a
		Overall, really like! There is a new intimacy when you stroll	
		the Danforth, but I found some bottlenecks. Aslo, there is	
		woom for more pedestrian education to enter the cycle	
218	Jan 02 2021 10:35 PM	track with care.	n/a

Respondents	Response Date	disliked it.	Tags
219	Jan 02 2021 10:28 PM	There needs to be something done about people having issues turning left travelling eastbound at main.	n/a
220	Jan 02 2021 10:03 PM	Vehicle lane reduction needs SIGNIFICANT improvement im writing it twice because that's how important i feel it is	n/a
221	Jan 02 2021 09:30 PM	More enforcement regarding illegal parking needed I didn't notice the curb extensions, on-street parking (now	n/a
222	Jan 02 2021 09:13 PM	24/7), loading zones.	n/a
223	Jan 02 2021 08:00 PM	See above	n/a
224	Jan 02 2021 07:03 PM	Loved it. Hope it is here to stay!	n/a
		Re: walking improvements - on many occasions I have been cycling in the new lane and encountered pedestrians meandering and walking, holding up my commute, because there's less space on the sidewalk. Overall, I really dig the changes, but I think there should be some oversight when it comes to pedestrians being stupid, wandering into a bike lane while cyclists are travelling quickly with the potential to crash into pedestrians at high	
225	Jan 02 2021 04:22 PM	speeds.	n/a
		Sidewalks continue to be congested around patios. Especially problematic with COVID. I often moved into the bike lane to a avoid people, creating a hazard for cyclists. Pedestrians and people leaving their parked cars often step into the bike lane without looking: this is a hazard. Bike lane is not wide enough for passing, which is a good	
226	Jan 02 2021 04:20 PM	thing.	n/a
	Jan 02 2021 02:57 PM	Planters with plants going into the bikelane were a bit annoying when cycling, but could easily be fixed with better positioning	n/a
228	Jan 02 2021 02:56 PM	Better ability for customers to bike to my store	n/a
229	Jan 02 2021 02:23 PM	Changing Danforth from two lanes to one lane will cause more traffic and conjugation overall. Hardly any parking on the Danforth. Bike lanes are are not in use from November to April 6 months out of year! No one is riding their bikes in winter time	n/a
230	Jan 02 2021 12:09 PM	Dislike reduced parking spots. When exiting the vehicle but be really careful of bikes and cars. Cyclist are going to fast now and are rude.	n/a
231	Jan 02 2021 11:37 AM	Disliked the bike lanes.	n/a
232	Jan 02 2021 10:31 AM	Lane reduction and overuse of designated parking areas has led to an increase in congestion and vehicle pollution.  New bicycle lanes are not used for 7 months out of the	n/a
233	Jan 02 2021 10:17 AM	year. The sacrifices made significantly outweigh the ability for bicycles to use the road in the new manner compared to how they could use the roads prior	n/a

Respondents	Response Date	disliked it.	Tags
		With the new parking lane / bike lane setup, why did the	
		city not also draw lines to implement how cars should	
		park? I often see many cars spaced way too far apart and	
		thus taking more spots away for parking. People do not	
		know how to park on their own and often just eyeball it	
		whereas if lines were drawn per car, it would vastly	
234	Jan 01 2021 10:55 PM	increase the parking	n/a
		The fact you have taken a main East/West artery through	
		the city & taken it down to 1 lane each way has done	
		nothing but add to congestion, smog & road rage incidents	
235	Jan 01 2021 07:43 PM	to a very new high. I strongly dislike this entire idea.	n/a
		I'm not sure what can be done, but many cars parked in	
236	Jan 01 2021 03:09 PM	the bike lane for loading/unloading which was dangerous	n/a
		Need to find ways to improve traffic flow. Cars turning	
		right almost anywhere along Danforth cause significant	
		back ups. Dedicated right turn space and signals will	
237	Jan 01 2021 01:15 PM	make the street safer for pedestrians	n/a
		This project is a complete mess and a war on cars, I	
238	Jan 01 2021 01:14 PM	completely disagree with this socialist initiative.	n/a
		With the bike lanes, and patios, it has become very	
		dangerous for pedestrians. I am considering staying away	
239	Jan 01 2021 11:44 AM	from business on danforth	n/a
		physical distancing on sidewalk, especially when patios	
240	Dec 31 2020 12:38 PM	were open was impossible to maintain	n/a
		Every few blocks we need a public square where	
		neighbours can congregate, eat, drink, kids can play. The	
		narrow corridors created by the pilot program are an	
241	Dec 31 2020 09:41 AM	improvement, but they are, nevertheless, narrow corridors.	n/a
242	Dec 31 2020 03:40 AM	much improved, more pleasant streetscape	n/a
		vehicles parking in or blocking bike lanes; not yielding to	
243	Dec 30 2020 05:37 PM	bikes	n/a
		paint and our children's toy in place of proper	
		transportation and parking ,supporting business you	
244	Dec 30 2020 04:51 PM	should be shamed	n/a
		I am both a biker and drive a vehicle. I appreciate the	
		design which helps to keep people (esp those walking and	
245	Dec 30 2020 04:14 PM	riding bikes) safe.	n/a
		It is now less safely for all, pedestrians, cyclists and cars.	
		Very dangerous turning on trying to cross the street by	
246	Dec 30 2020 03:45 PM	any mode.	n/a
		Between Donlands and Greenwood is still unattractive, not	
		comfortable to walk, stores need to improve their facing,	
		there are 3 religious buildings and a funeral home yet	
		absolutely no seating for the exiting congregation to sit	
247	Dec 30 2020 03:41 PM	down after exiting.	n/a

Respondents   Response Date	te	disliked it.	Tags
		it's a little more dangerous crossing the street as its hard	
		to see bikes coming. Also when I am on bike, passenger	
<b>248</b> Dec 30 2020 0	1:36 PM	side doors opening on cars without looking	n/a
<b>249</b> Dec 30 2020 0	1:14 PM	bike lanes should be removed each winter	n/a
<b>250</b> Dec 30 2020 1	2:07 PM	hard to see cyclists in the bike lanes when turning right off danforth onto side streets	n/a
<b>251</b> Dec 30 2020 1	1:27 AM	As stated previously very Dangerous project, and will destroy business ultimately	n/a
<b>252</b> Dec 30 2020 0	9:49 AM	Just the way bicklanes are curved, and restaurants have their tables in the middle of the road, is rediculous. Keep the buck lane straight and take the table back to sidewalks. Please.	n/a
<b>253</b> Dec 30 2020 0	7:57 AM	I don't like restaurant tables and planters on the street. Too many obstacles on the street. Bike lane should be straight. It's an obstacle coarse. And it is a very narrow bike lane. The bike lane should be protected. All the paint and tiles on the street are distracting. And slippery!	n/a
		This entire survey seems to be skewed toward commenting on the goals of the project. The problem IS "THE GOALS". Generally the changes, for those of us that live in the area, have made the Danforth less accessible, less livable, more dangerous. All for what? a few cyclists!? I notice that none of the picture show what the street looks like now in the middle of the winter! At this point in the survey there is also no mention of what effect the changes have had on the side streets that branch off the Danforth more traffic, congestion,	
<b>254</b> Dec 29 2020 0		more noise, etc.	n/a
255 Dec 29 2020 0 256 Dec 29 2020 1		more dedicated handicap parking along Danforth.  I feel much safer as a pedestrian on the Danforth every day. I bought a bike over the summer partly due to the pilot changes. I can cycle the Danforth for shopping now with much less fear of an accident. The traffic flow control helps pedestrians in a noticeable improvement, especially those of us who are slower walkers while crossing Danforth.	n/a
		Went from one of the city's worst major arterials to one of the best. Should be repeated on every retail strip in the	
<b>257</b> Dec 29 2020 1	1:57 AM	city.	n/a
<b>258</b> Dec 29 2020 1	1:48 AM	for now (covid 19) patios and curbside dining took over the walking area had to navigate off the sidewalk no social distancing possible  Better signage or other tactics at streets to find drivers	n/a
<b>259</b> Dec 29 2020 1	1·01 ΔM	approaching Danforth to look at bike lane traffic first and to not obstruct the path. Second: better monitoring for cars blocking lanes, less predatory ticketing on side streets with their complicated monthly parking rules.	n/a
200 20 2020 1		and the state of t	, .

Respondents	Response Date	disliked it.	Tags
260	Dec 29 2020 10:54 AM	Still a problem for cyclists going straight and cars turning right	n/a
261	Dec 29 2020 10:04 AM	The pop outs for patios create blind spots when combined in some places - large planters - especially eastbound along south side of the street. On a couple trips - I have noticed planters that have been purposefully spilled/knocked over blocking half width of lane.	n/a
262	Dec 29 2020 09:55 AM	Cars turning and crossing cycle lane without seeing cyclist - happened to me frequently using the Danforth bike lane	n/a
	Dec 29 2020 09:51 AM	Public education on safety needed - as a cyclist, too often pedestrians stepped blindly into the lane without looking for bike traffic	
		Still too much parking and some areas where pedestrian	n/a
	Dec 29 2020 09:20 AM Dec 29 2020 09:19 AM	and cyclist safety are not sufficiently considered in design.  I see very little difference in driving speed. It is no slower than before. But I still prefer cycling or walking	n/a n/a
	Dec 24 2020 12:34 PM	Vehicle traffic seems to move as well or better than before. Cycling community may benefit from PSAs that they also need to slow down when in a busy area	n/a
267	Dec 20 2020 07:53 PM	The vehicle lane reductions is most inefficient change to the neighborhood. The traffic continuously jammed. If you want to create 2 bike lanes. You should get rid of parking on the entire street and leave 2 lanes of traffic on Danforth. The sitting on sidewalk idea is too dangerous. The one lane left is so narrow that is not drivable. Every time I drive on Danforth, I need to remind myself, I should avoid this street. Why can't you block off the central business district at night and allow a night market every night for people to stroll. No one live around the CBD. No one would be bothered by the blocked off streets. Danforth is a major street for the locals moving east and west of the neighborhood. This new change is a total pain to negotiate. The 2 bike lanes are very dangerous for bikers and drivers. Bikers don't obey traffic rules, there are no tickets for them. They put everyone's life in danger. The way Danforth was worked totally fine. You should create stop people from driving into the neighborhood and people take the subway instead. There is no need for parking on Danforth at all,	n/a
	Dec 19 2020 02:16 PM	Accessibility for mobility devices more room for curb access and Stopgaps, etc. This is good!	n/a
	Dec 18 2020 04:51 PM	The flex poles on corner radii are an accident waiting to happen. Many larger vehicles must cross the centerline in order to turn from side streets on to Danforth. Having them at all is ridiculous	n/a
200	_ 33 .3 <u>_ 20</u> _ 0 0 1.0 1 1 W		,

Respondents	Response Date	disliked it.	Tags
270	Dec 18 2020 01:41 PM	crossing street between controlled corners requires more diligence	n/a
271	Dec 17 2020 06:44 PM	It makes Danforth prettier. It looks like a lively street, before it was a cars first sort of road now its a people first road.	n/a
272	Dec 17 2020 04:07 PM	pedestrians weren't clear on the new bike lanes, thus people stood in them or crossed through them despite cycling traffic	n/a
	Dec 15 2020 09:50 PM	Intersections: can be improved still to protect cyclists and pedestrians (see Dutch Intersection design)	n/a
274	Dec 15 2020 03:00 PM	Overall I Really liked it. I think it would be very helpful to have some sinage to instruct cyclists to slow-down and for pedestrians to step out with care	n/a
	Dec 15 2020 02:06 PM	cyclists not obeying lights! over flow parking on side streets parking illegally	n/a
		Some planters were misplaced near the bike lane and at times obstructing the bike lane. It is nice to bike along but at times the business of the danforth can be distracting	
	Dec 15 2020 11:37 AM	and a slightly misplaced planter can be dangerous.	n/a
277	Dec 14 2020 08:08 AM	DO NOT LIKE BIKE LANES	n/a
278	Dec 13 2020 09:38 PM	This makes sense in the summer and during COVID but in the winter the bike lanes are a waste	n/a
		Bike lanes should be summer only. Not enough room to park You have to wait for traffic to pass before opening your car door. Not to mention getting a child or the elderly out of the car. The Danforth is not wide enough to	
279	Dec 13 2020 09:11 PM	have bike lanes.	n/a
200	Dec 13 2020 03:42 PM	HUGE tailbacks in the single drive lane while cars turn left or right, especially near Main St. Cars blocking intersections while in the tailback. Cyclists riding in the parking lane instead of their own lane and then running red lights. Trucks trying to make right turns at 90% because of narrow streets and new painted corners and barrier sticks. What will happen to this new system when deep snow falls? Where will it be piled by the snowploughs? How can people with limited mobility being dropped off (at the physiotherapist, for example)make it across barriers and windrows?	n/a
	Dec 13 2020 03:42 PM	The changes have improved the Danforth tremendously.	n/a
	Dec 13 2020 09:56 AM	Really liked finally having advanced greens and turn lanes at Danforth and Pape - long overdue!  Garbage disposal bins create a mess. fills to fast.	n/a
283	Dec 13 2020 03:16 AM	openings too small. people throw garbage all around. better off without current street disposal bins	n/a

Respondents	Response Date	disliked it.	Tags
		I live on the Danforth and my window faces the street. As a result, I've seen drivers cut off those on bikes time and time again (dislike!), with one vivid example sticking in my mind where the person on their bike tried to brake when the car swerved into the lane to make a right turn: they weren't able to brake fast enough and slammed into the passenger door of the car. Drivers need to pay way closer attention (and remember they do NOT have priority while making a turn) and cyclists (like myself) need to slow down and not bike over 20 kmph when using the lane. It's a great amenity, but the shared aspect means slower	
284	Dec 12 2020 08:31 PM	speeds are necessary from all users to keep it safe.	n/a
		I am in theory in favour of bikes on the streets. However, As a blind person, I am nervous about their presence and their tendancy to run lights. I wish there was some way of insuring they knew what they are doing and obey rules. When they break them they need to be held accountable. Also, I like the patios but it is important they	
285	Dec 12 2020 02:59 PM	don't block the sidewalks for those in wheelchairs.	n/a
	Dec 12 2020 02:34 PM Dec 12 2020 02:22 PM	It would be a good idea to have a small buffer between the patios and the bike lanes - items from the patios sometimes encroached on the bike lane  I worry that some passenger will open a door and step out and get hit by a cyclist	n/a n/a
	Dec 12 2020 01:43 PM	Need ev charging stations	n/a
289	Dec 12 2020 01:28 PM	It has created an unsafe situation for cars turning of Danforth, pedestrians crossing bike paths and increases traffic congestion - which will be even worse post Covid.  Loading zones need to me marked on street, too many parking spots were lost compared to before ie Danforth	n/a
290	Dec 12 2020 11:33 AM	south side east of Carlaw,	n/a
	Dec 12 2020 11:18 AM	These sake me lanes are out-of-control cyclist never stop almost ran you over and think they have the right of way When I cross the street cars usually stop but cyclist do not	
	D 40 0000 44 04 454	Glad to have protected bike lanes and don't like the way	
	Dec 12 2020 11:01 AM	that they curve in and out around patios.	n/a
	Dec 12 2020 10:51 AM  Dec 12 2020 09:35 AM	Like I like the project very much, but I have noticed that when it's necessary for me to drive, because of the lane reductions, driving now feels slightly LESS safe than it did before, and the driving lanes very narrow. I am not sure what the solution is. Cycling certainly feels safer than before, and the protected bike lanes are a huge improvement.	n/a n/a

Respondents Response Date	disliked it.	Tags
	I love it as a pedestrian. It's awful as a driver. It takes an	
	extra 5-10 minutes to get out of the neighbourhood most	
<b>295</b> Dec 12 2020 09:17 AM	times of the day due to increased traffic congestion.	n/a
	Car traffic is stifling. It is no longer a viable commute route	.
<b>296</b> Dec 12 2020 08:37 AM	in a car only a destination.	n/a
	Would like to see uniformity between BIAs. Same	
	planters, same light posts, same trees, clean up damage	
<b>297</b> Dec 12 2020 08:24 AM	promptly, remove dangling electrical outlets (get rid of them all together!)	n/a
297 Dec 12 2020 00.24 AW	Need ro make right turn lanes over bike lanes consistent	II/a
	throughout city. Can't have mishmash where you get in	
	bike lane to turn in some cases and in other you turn	
<b>298</b> Dec 12 2020 07:51 AM	across bike lane.	n/a
<b>299</b> Dec 12 2020 06:35 AM	Very little planning for people with disabilities	n/a
<b>300</b> Dec 11 2020 11:00 PM	Love the energy of the street.	n/a
	There should be more crosswalks across Danforth, there	
	is too much vehicular traffic to cross safely and most	
<b>301</b> Dec 11 2020 10:40 PM	people just jaywalk	n/a
	Complete garbage waste of money. Very seriously	
200 Dec 11 2020 00:21 DM	considering moving out of the neighborhood if this is what	n/a
302 Dec 11 2020 09:21 PM	the future plan is going to be.	n/a
	I like that the cars are forced to drive slower. Even though	
	I drive, I feel many drivers are too aggressive and weren't	
<b>303</b> Dec 11 2020 09:02 PM	sharing the road safely with people cycling and walking	n/a
	Getting out of your car is dangerous. When you arrive at	
	a corner to make a turn, it is very difficult to see bicycles	
<b>304</b> Dec 11 2020 08:42 PM	and sometimes pedestrians approaching.	n/a
	Parking spaces are too narrow. No room for kids/strollers,	
	wheelchairs, etc. Kids were tripping over the barriers.	
005 Dec 44 2020 00:20 DM	Bikes were not waiting when they saw us getting out, even	/
<b>305</b> Dec 11 2020 08:29 PM <b>306</b> Dec 11 2020 08:12 PM	though they had more than enough time to stop.	n/a n/a
300 Dec 11 2020 00.12 FW	Think it is an amazing improvement!! Well done!!  The bikes lane and reduced parking have caused major	11/4
	traffic and pollution. It's impaired visibility when making	
	turns. When walking I have a hard time seeing if a bike is	
	coming on the new path. I find it very dangerous. I've	
<b>307</b> Dec 11 2020 08:12 PM	almost been hit several times.	n/a
	When there is busy traffic in both directions, I can't	
<b>308</b> Dec 11 2020 08:10 PM	imagine how emergency vehicles will get down the street	n/a
	The idea is good but very poorly thought out and	
	executed. More dangerous for all and not healthy for	
200 Dec 44 2020 00:07 DM	diners. This has been executed in the lowest use of the	2/0
<b>309</b> Dec 11 2020 08:07 PM	Danforth ever and it doesn't work.	n/a

Respondents Response Date	disliked it.	Tags
<b>310</b> Dec 11 2020 08:06 PM	I was scared of hitting a cyclist when driving- turning on to the side streets and the cyclists appear out of now where- maybe cyclist lights?	n/a
	Driving is awful. Parking is awful. There have been several times I've not found parking and gone elsewhere. I've almost been hit by bikes crossing the street. It's hard to open the car door. I ate once on a road side patio and it was not positive. Bikes, cars and people walking made it	
<b>311</b> Dec 11 2020 07:59 PM	very uncomfortable. I	n/a
<b>312</b> Dec 11 2020 12:36 PM	liked isn't a strong enough word for the new cycle tracks, they are fantastic	n/a
<b>313</b> Dec 11 2020 09:32 AM	All this was a huge improvement. Made the stret much more vibrant. Please continue next year.	n/a
<b>314</b> Dec 10 2020 09:57 PM	I believe they fixed the very dangerous blind turns for bicycles. This was a problem at first.	n/a
<b>315</b> Dec 10 2020 05:42 PM	concern about emergency vehicle response times being twice the time with lane reductions - also speeding/light-running bikes are a danger to us seniors who can't outrun them at the stop signs/lights	n/a
<b>316</b> Dec 10 2020 02:55 PM	The cycle track shouldn't be beside the sidewalk, it's dangerous for pedestrians. The parking should be beside the curb for maximum pedestrian safety. This design is compromised against walkers on the sidewalk.	n/a
<b>317</b> Dec 10 2020 01:01 PM	Making turns off (in a vehicle) of Danforth is more hazardous because you have to inch pass parked cars to check the bike lane. Cyclists tend to travel very quickly along the lanes and because there are curves (due to extended patios) it slows down traffic somewhat.	n/a

Respondents   Response Date	disliked it.	Tags
	Generally, I'm ok with an attempted transformation. Some	
	issues that I experience or come to mind: cars/bikes don't	
	know what to do for right hand turns (who has the right of	
	way and under what circumstances), I feel like pedestrians	
	crossing the street in right hand turn scenarios are more	
	at risk with this design; the design is a decent use of	
	space in good weather, but, space such as cycle lanes,	
	outdoor seating is wasted in bad weather; how does snow	
	removal work; sidewalks are so cluttered, they become	
	obstacle courses for pedestrians, rather than fulfill their	
	primary function, which is walking (often with items like	
	strollers, deliver carts, wagons, animals, etc); this is an	
	integrated system where each type of traveller has rights if	
	you will and responsibilitiesin my experience/view, the	
	majority of vehicles and pedestrians follow rights and	
	responsibilities, while a small minority of cyclists follow	
	them, especially responsibilities (in my view the City has	
	failed abysmally (sp?) to have cyclists meet their	
	responsibilities, this has to change for this type off	
	approach to work towards its peak; the City seems to	
	ignore that public transit is nowhere near good enough to	
	reduce vehicle travel, that people use vehicles to carry	
	things they can't carry walking (groceries as one	
	example), that there is an increase in home delivery for on	
	line purchases and this seems likely to increase traffic,	
	that local neighbourhoods don't have everything or even	
	most things that people want and the very real possibility	
	of negative impacts to businesses and neighbourhoods if	
<b>318</b> Dec 10 2020 12:56 PM	others can't easily get to them (primarily in vehicles). On	n/a
	the element of safety is a big concern - NO one is safe	
<b>319</b> Dec 10 2020 10:54 AM	with this layout.	n/a
	the public space must be thinking for the use of	
	pedestrians, since we are the protagonists of the city. I	
	consider the change that Danforth has undergone to be	
	positive since it allows us to better explore the area and	
<b>320</b> Dec 10 2020 09:43 AM	have a safe appropriation of the space.	n/a
	I've lived here for 6 years a s even with Covid it was the	
<b>321</b> Dec 10 2020 09:38 AM	most vibrant it's ever felt!	n/a
<b>322</b> Dec 10 2020 05:04 AM	Electric scooters and bikes flying at high speeds	n/a
<b>323</b> Dec 09 2020 10:06 AM	Traffic has slowed down which is GREAT!	n/a
<b>324</b> Dec 08 2020 07:53 PM	I thought it was great!	n/a
	There is way too much visual noise on the Danforth and	
	its very confusing/dangerous. Especially for people of low	
325 Dec 08 2020 07:08 PM	mobility and people with disabilities	n/a
	I found that the way the bike lines curved/turned at certain	
	points dangerous. It also increases the challenges of	
	making a right turn in a car- I am afraid I will not see	
<b>326</b> Dec 08 2020 04:04 PM	bikers. I dont have immediate solutions.	n/a
<b>327</b> Dec 08 2020 03:38 PM	SAFETY CONCERN FOR CYCLISTS	n/a

Respondents Response Date	disliked it.	Tags
	This is a concern for drivers. Crossing bike lanes while	
	turning, in particular turning right, is somewhat confusing	
	and, consequently, worrisome. There need to be clear	
328 Dec 08 2020 03:33 PM	rules and clear definitions of rights-of-way.	n/a
	The city could work on traffic light timing to help the flow of traffic along Danforth, as well as dedicated turn signals	
	to help the flow in pinch points, and perpendicular streets (	
<b>329</b> Dec 08 2020 10:52 AM	aka Pape to Danforth both east and westbound)	n/a
020 Dec 00 2020 10.02 / ((V)	With the bike lanes and now cars parked out on the road,	II/G
<b>330</b> Dec 08 2020 10:50 AM	crossing Danforth is very very dangerous.	n/a
	I asked a question at the previous meeting about driving a	
	person with both a physical disability and a cognitive	
<b>331</b> Dec 07 2020 08:19 PM	impairment to the Danforth for a meal.	n/a
	Accessibility was not taken into consideration to many	
<b>332</b> Dec 07 2020 07:46 PM	road blocks from parking to the sidewalk	n/a
	While I understand the rationale and support improved cycling infrastructure I was never in favour of the Bloor-Danforth cycle lane. These lanes should be on quiet	
	streets. 1) there are still some pinch points for pedestrians and they should have priority of cyclists. 2) air quality has deteriorated with more slow moving/stopped vehicles 3) while most cyclists are careful, too many still go to fast and pay insufficient attention to pedestrians - I have experienced more near misses since the protected lanes have been installed. Maybe drivers will adapt, but reduced	
<b>333</b> Dec 07 2020 05:22 PM	speeds and stalled traffic have increased incidences of aggressive driving	n/a
333 Dec 07 2020 03.22 PM	Visibility of cyclists is dome inter obscured by planters	11/4
<b>334</b> Dec 07 2020 05:09 PM	making it difficult to turn right in a car	n/a
201 200 01 2020 00:00 1 111	bike lanes should be permanent to improve safety of	117 4
<b>335</b> Dec 07 2020 04:53 PM	cyclists and increase local foot traffic to shops	n/a
	Patios should be on sidewalk level instead on street (need	
<b>336</b> Dec 07 2020 04:53 PM	to extend the sidewalk)	n/a
<b>337</b> Dec 07 2020 04:15 PM	Would like more places to park/lock my bike.	n/a
<b>338</b> Dec 07 2020 01:53 PM	still quite dense and sometimes hard to navigate the sidewalk and bike lanes, esp in the context of covid and drivers parking in bike lanes. compromised feel and safety	n/a
339 Dec 07 2020 12:58 PM	Accessibility: needs improvement	n/a
<b>340</b> Dec 07 2020 12:06 PM	The pilot is a big reason for me to avoid the Danforth	n/a
	Parking should not be allowed on Danforth. One lane for	
<b>341</b> Dec 07 2020 11:38 AM	car traffic is not enough	n/a
<b>342</b> Dec 07 2020 10:40 AM	LOVE that I feel safer cycling!	n/a
<b>343</b> Dec 07 2020 10:40 AM	Have escape points for cyclists in case there is something in the way	n/a

Respondents	Response Date	disliked it.	Tags
		The sections where the cycle lanes are not protected	
		constantly have cars parked in them and sometimes	
344	Dec 07 2020 10:35 AM	dangerously.	n/a
		Unprotected bike lanes at intersections - dislike - cars are	
345	Dec 07 2020 10:22 AM	often pulled over in the bike lane near intersections	n/a
		multiple instances with pedestrians and drivers NOT	
346	Dec 07 2020 10:05 AM	respecting cycle lanes. Parking in non-parking spots.	n/a
		As a Dutch born Canadian I feel like riding my bike in	
	Dec 07 2020 09:47 AM	Amsterdam	n/a
348	Dec 07 2020 09:03 AM	MORE GREENERY liked very much!	n/a
		The bile laws bare made it automobile difficult to up to the	
		The bike lanes have made it extremely difficult to go to the	
		Danforth now. It has made driving very slow and very	
		dangerous now especially for cyclists. There are far too	
		many visual distractions now and there are fewer parking spaces. The bike lanes are used 6 months of the year	
		and drivers now suffer for 12 months because of these	
		lanes. It's just too unfair. I don't believe for one moment	
		that the bike lanes will lessen the load on transit. This	
		certainly shouldn't be a concern at all during Covid	
		because the streetcars are completely empty. The way	
		the cars are now parked out on the street away from the	
		curb has made it really hard to see cyclists and I have	
		almost hit them several times. This is a terrible idea. The	
		Danforth is not a place for bike lanes. I'm all for improving	
		opportunities for small business and looking for ways to	
		improve access and enjoyment but the bike lanes are a	
		total nightmare. My shopping on the Danforth has	
		definitely decreased since the changes. There are also	
		no places at all to drop off someone very quickly or pick	
		someone up. Like all issues nowadays, this is sadly a	
		polarizing issue between left and right. The left owns	
349	Dec 07 2020 08:55 AM	council so this gets rammed through - not fair.	n/a
		cycling lane is dangerous with pedestrians and cars.	,
	Dec 07 2020 08:03 AM	somehow need to create greater visibility to cyclist	n/a
351	Dec 06 2020 09:55 PM	The patio areas extended. Do this every year!	n/a
		Feel that when driving there are a lot of blind spots -	
252	Dec 06 2020 08:39 PM	harder to see pedestrians and cyclists. Especially when	n/o
352	Dec 06 2020 06.39 PW	turning right.  I've lived here for 15 years and love this area, and all of	n/a
		the integrated changes made it so much better. Really	
		transformed the neighbourhood for the better, because	
		the changes were not done separately, but with a whole	
353	Dec 06 2020 08:14 PM	vision in mind.	n/a
	200 00 2020 00. IT I W	Safety - I am concerned about the ability of	11/4
354	Dec 06 2020 03:06 PM	fire/ambulance/police to travel quickly	n/a
304			, 🐱

Respondents   Response Date	disliked it.	Tags
<b>355</b> Dec 06 2020 02:46 PM	The new cycle lanes introduced a hazard for those unaware or unfamiliar with cyclists between cars and the sidewalk. Saw many near hits.	n/a
	Needs more green space and trees in general. Also some areas like greenwood and danforth are not anchor areas yet and act as a through way. This area needs more gentrification, low rise developments to keep people in the	
<b>356</b> Dec 06 2020 02:42 PM <b>357</b> Dec 06 2020 02:32 PM	area and attract business development	n/a
357 Dec 06 2020 02:32 PM	Some turns across bike lanes dangerous  The cycle track should be double as wide so that cyclists	n/a
<b>358</b> Dec 06 2020 02:00 PM	can pass each other!	n/a
<b>359</b> Dec 06 2020 01:16 PM	Do we really need the on street parking?	n/a
<b>360</b> Dec 06 2020 11:47 AM	Cars are confused and as a pedestrian, it makes me concerned about my safety	n/a
<b>361</b> Dec 06 2020 11:09 AM	Bike lanes are amazing. Although dangerous if cars or pedestrians not paying attention.	n/a
<b>362</b> Dec 06 2020 11:07 AM	I often have to jump back to avoid getting hit by a cyclist. They don't seem to understand that traffic laws apply to them. They plan is nice in theory, but it makes things too goof for cyclists if they don't feel the need to stop for pedestrians.	n/a
<b>363</b> Dec 06 2020 10:27 AM	Please make this permanent!	n/a
<b>364</b> Dec 06 2020 08:49 AM	I would like to see more enforcement around cars parking in the bike lane. It's usually a delivery but it forces us out into a single lane of car traffic which is unsafe	n/a
<b>365</b> Dec 06 2020 05:09 AM	•The push by developers 'to increase density'. Am aware that behind this matter there exists a hidden agenda by developers to buy out homeowners of small cottages along Craven Rd. For the purpose of building three-stories high houses (to replace the cottages) on the block (east side) between Dundas Street East and Lower Gerrard East going north on Craven Road. •This wouldby force—involve cutting all the 100-year-old+ Manitoba Maple trees that line Craven Road bet. Dundas Street East & Lower Gerrard Street East.	n/a
	Also aware, however, that those who drive are less happy and concerned once the snow piles up. All is about patience and respect for each other, slowing down a bit	
<b>366</b> Dec 05 2020 11:43 PM	for greater safety and learning to adapt by everyone!	n/a
<b>367</b> Dec 05 2020 06:39 PM	Confusing and dangerous trying to cross the street on foot. Too much confusion. Need more trees.  The new bike lanes and older pedestrians often don't mix	n/a
<b>368</b> Dec 05 2020 05:37 PM	well.	n/a
<b>369</b> Dec 05 2020 05:28 PM	There should be more bicycle parking	n/a

Respondents	Response Date	disliked it.	Tags
		The barriers at intersections are really dangerous and	
		pointless. Turning right where plastic barriers is really	
370	Dec 05 2020 04:26 PM	dangerous and I have no idea the point	n/a
		Cycle track - the planter boxes could get pushed into the	
371	Dec 05 2020 03:29 PM	lane, and this did happen, making it unsafe.	n/a
372	Dec 05 2020 02:59 PM	Needs more trees!	n/a
		bike lanes unsafe because cars can't see bikes behind parked cars. Patio on both the street and sidewalk leaving less than 6 feet between patios for pedestrians to walk. Traffic is terrible. Parking is terrible, there are	
		additional parking spot at night when they aren't needed	
373	Dec 05 2020 02:39 PM	but less parking during the day when it is needed.	n/a
374	Dec 05 2020 01:40 PM	need to maintain adequate service for pass through vehicle traffic	n/a
375	Dec 05 2020 01:31 PM	Left turns off side streets onto Danforth challenging	n/a
		Speeding cyclists are as dangerous as cars. Some store	
376	Dec 05 2020 01:20 PM	patios are way too wide.	n/a
377	Dec 05 2020 01:05 PM	Interaction between cyclists and cars can be very dangerous when the bikes are going very fast because of the right of way created by the bike lanes. For example a car turning, coming out of a side street can be confronted by a bike that was far away and couldn't be seen when the car driver started to turn. The speed of the bikes is great for them but could put them in danger from the cars. I suspect some pedestrians could be having issues with speedy bikessuddenly 'appearing' because of their speed.	n/a
	D 05 0000 40 50 DM	Single lane traffic creates notably incrased gridlock	,
378	Dec 05 2020 12:56 PM	conditions	n/a
070	Doo 05 2020 44:40 AM	Bike lanes should be on streets that are not on main streets. If there was an ambulance, it would be difficult for them to get to the place on time. Also, our winters are harsh and does not allow, for bike use, during the winter months. Most store their bikes. Also, more senors use cars, not bikes. So decreasing the parking for them, you eliminated or decreased their time coming to the Danforth to visit and shop. If you look at the patios, you will notice that most customers are ones that drive down, they have families and friends, that do not bike down. So eliminating the parking, you have eliminated the number of times	n/o
3/9	Dec 05 2020 11:48 AM	these people get together on the Danforth rsev Foot traffic on the Danforth became worse — social	n/a
380	Dec 05 2020 10:49 AM	distancing on the sidewalk became impossible in parts.	n/a

You have created a hostile and unsafe road, for driving and turning. The barriers are so far out that a car almost ends up in oncoming traffic. You have not thought of people with handicaps, and this is covid, many are trying to use their cars or have physical disabilities and not everyone bikes. You have killed business on Danforth, not one cyclist stops and goes into a store. You have high speed lanes for bikes that are on either side of pedestrians or people trying to get out of a car, its dangerous and worst of all your access from the curb goes right into the bike lane with bikers who are reckless and moving quickly. You have created high density traffic that did not exist and have pushed cars into the surrounding neighbourhood and the patios on the road have only compounded the problem. I do not know how you have removed so many parking spots that people with physical disabilities or elderty people would use but you think bikes are more important- its a human rights violation to have been this biased. Also everyone in the area says the same thing trying to turn off of Danforth is terrifying, you have oncoming cars, then pedestrians, then a bike lane, its a lot to look out for and some of the movement is hidden and nothing is at the same time. The way this is set up, there will be serious injuries or a fatality and it will be due to the alleged design of this horror show.  We all have to learn to be cautious when turning off Danforth (cars) or going straight no bike past cars but it is a major improvement!  Jaba Dec 05 2020 08:44 AM Lanes are now extremely narrow to drive in Liked that the overall feel of the pilot made the street feel welcoming, community spirited. A European fell where people could feel comfortable to sit and chat and enjoy people watching  Could be even better but totally moving in the right direction.  Also Dec 05 2020 05:09 AM Traffic light and right hand turns - disikle anes  Traffic light and right hand turns - disikle  Traffic light and right hand turns - disikle  There was nothing	Respondents	Response Date	disliked it.	Tags
and turning. The barriers are so far out that a car almost ends up in oncoming traffic. You have not thought of people with handicaps, and this is covid, many are trying to use their cars or have physical disabilities and not everyone bikes. You have killed business on Danforth, not one cyclist stops and goes into a store. You have high speed lanes for bikes that are on either side of pedestrians or people trying to get out of a car, its dangerous and worst of all your access from the curb goes right into the bike lane with bikers who are reckless and moving quickly. You have created high density traffic that did not exist and have pushed cars into the surrounding neighbourhood and the patios on the road have only compounded the problem. I do not know how you have removed so many parking spots that people with physical disabilities or elderly people would use but you think bikes are more important- its a human rights violation to have been this biased. Also everyone in the area says the same thing trying to turn off of Danforth is terrifying, you have oncoming cars, then pedestrians, then a bike lane, its al tot to look out for and some of the movement is hidden and nothing is at the same time. The way this is set up, there will be serious injuries or a fatality and it will be due to the alleged design of this horror show. We all have to learn to be cautious when turning off Danforth (cars) or going straight on bike past cars but it is a major improvement!  Lanes are now extremely narrow to drive in Liked that the overall feel of the pilot made the street feel welcoming, community spirited. A European fell where people could feel comfortable to sit and chat and enjoy people watching  Could be even better but totally moving in the right direction.  1/a  1/a  1/b  1/a  1/b  1/a  1/b  1/a  1/a				
a bike lane, its a lot to look out for and some of the movement is hidden and nothing is at the same time. The way this is set up, there will be serious injuries or a fatality and it will be due to the alleged design of this horror show. We all have to learn to be cautious when turning off Danforth (cars ) or going straight on bike past cars but it is a major improvement!  383 Dec 05 2020 08:44 AM  Lanes are now extremely narrow to drive in Liked that the overall feel of the pilot made the street feel welcoming, community spirited. A European fell where people could feel comfortable to sit and chat and enjoy people watching  Could be even better but totally moving in the right direction.  385 Dec 05 2020 07:31 AM 386 Dec 05 2020 07:31 AM 387 Dec 05 2020 07:18 AM 387 Dec 05 2020 05:57 AM  Traffic light and right hand turns - dislike the bike lanes slow traffic, especially at some corners where there is only one lane and drivers are trying to turn For me it seems a 'busy streetscape visually' with curbs, patios, planters, posts, signs. Overstimulating.  There was nothing wrong with the street. It was perfect before. Stop wasting our money.  Pedestrians were being dropped off by cars right beside the patios and bolting across the bike lane without any consideration for the cyclists. It was mayhem at busy			You have created a hostile and unsafe road, for driving and turning. The barriers are so far out that a car almost ends up in oncoming traffic. You have not thought of people with handicaps, and this is covid, many are trying to use their cars or have physical disabilities and not everyone bikes. You have killed business on Danforth, not one cyclist stops and goes into a store. You have high speed lanes for bikes that are on either side of pedestrians or people trying to get out of a car, its dangerous and worst of all your access from the curb goes right into the bike lane with bikers who are reckless and moving quickly. You have created high density traffic that did not exist and have pushed cars into the surrounding neighbourhood and the patios on the road have only compounded the problem. I do not know how you have removed so many parking spots that people with physical disabilities or elderly people would use but you think bikes are more important- its a human rights violation to have been this biased. Also everyone in the area says the same thing trying to turn off of Danforth is	
We all have to learn to be cautious when turning off Danforth (cars ) or going straight on bike past cars but it is a major improvement!  383 Dec 05 2020 08:44 AM Lanes are now extremely narrow to drive in Liked that the overall feel of the pilot made the street feel welcoming, community spirited. A European fell where people could feel comfortable to sit and chat and enjoy people watching Could be even better but totally moving in the right direction.  385 Dec 05 2020 07:31 AM Public education needed on installation of bike lanes n/a 387 Dec 05 2020 05:57 AM Traffic light and right hand turns - dislike the bike lanes slow traffic, especially at some corners where there is only one lane and drivers are trying to turn For me it seems a 'busy streetscape visually' with curbs, patios, planters, posts, signs. Overstimulating.  There was nothing wrong with the street. It was perfect before. Stop wasting our money.  Pedestrians were being dropped off by cars right beside the patios and bolting across the bike lane without any consideration for the cyclists. It was mayhem at busy			a bike lane, its a lot to look out for and some of the movement is hidden and nothing is at the same time. The way this is set up, there will be serious injuries or a fatality	
382 Dec 05 2020 08:46 AM a major improvement! n/a  383 Dec 05 2020 08:44 AM Lanes are now extremely narrow to drive in  Liked that the overall feel of the pilot made the street feel welcoming, community spirited. A European fell where people could feel comfortable to sit and chat and enjoy people watching  Could be even better but totally moving in the right direction.  385 Dec 05 2020 07:31 AM Public education needed on installation of bike lanes n/a  387 Dec 05 2020 05:57 AM Traffic light and right hand turns - dislike n/a  the bike lanes slow traffic, especially at some corners where there is only one lane and drivers are trying to turn For me it seems a 'busy streetscape visually' with curbs, patios, planters, posts, signs. Overstimulating.  389 Dec 04 2020 11:58 PM Pedestrians were being dropped off by cars right beside the patios and bolting across the bike lane without any consideration for the cyclists. It was mayhem at busy	381	Dec 05 2020 09:11 AM	We all have to learn to be cautious when turning off	n/a
Dec 05 2020 08:44 AM  Lanes are now extremely narrow to drive in  Liked that the overall feel of the pilot made the street feel welcoming, community spirited. A European fell where people could feel comfortable to sit and chat and enjoy people watching  Could be even better but totally moving in the right direction.  7/4  7/5  7/6  7/6  7/7  7/8  7/8  7/8  7/8  7/8	000	D 05 0000 00.40 AM		
Liked that the overall feel of the pilot made the street feel welcoming, community spirited. A European fell where people could feel comfortable to sit and chat and enjoy people watching n/a  385 Dec 05 2020 07:31 AM direction. n/a  386 Dec 05 2020 07:18 AM Public education needed on installation of bike lanes n/a  387 Dec 05 2020 05:57 AM Traffic light and right hand turns - dislike n/a  the bike lanes slow traffic, especially at some corners where there is only one lane and drivers are trying to turn For me it seems a 'busy streetscape visually' with curbs, patios, planters, posts, signs. Overstimulating. n/a  There was nothing wrong with the street. It was perfect before. Stop wasting our money.  Pedestrians were being dropped off by cars right beside the patios and bolting across the bike lane without any consideration for the cyclists. It was mayhem at busy			•	
Could be even better but totally moving in the right direction.  386 Dec 05 2020 07:18 AM Public education needed on installation of bike lanes n/a  387 Dec 05 2020 05:57 AM Traffic light and right hand turns - dislike n/a  the bike lanes slow traffic, especially at some corners where there is only one lane and drivers are trying to turn for me it seems a 'busy streetscape visually' with curbs, patios, planters, posts, signs. Overstimulating.  There was nothing wrong with the street. It was perfect before. Stop wasting our money.  Pedestrians were being dropped off by cars right beside the patios and bolting across the bike lane without any consideration for the cyclists. It was mayhem at busy	303	Dec 03 2020 08.44 AW	Liked that the overall feel of the pilot made the street feel welcoming, community spirited. A European fell where	II/a
386 Dec 05 2020 07:18 AM  Public education needed on installation of bike lanes  7/4  387 Dec 05 2020 05:57 AM  Traffic light and right hand turns - dislike  7/4  Traffic light and right hand turns - dislike  7/4  The bike lanes slow traffic, especially at some corners  7/5  Where there is only one lane and drivers are trying to turn  7/6  For me it seems a 'busy streetscape visually' with curbs,  7/6  Patient of the bike lanes  7/6  7/7  7/8  7/8  7/8  7/8  7/8  7/8	384	Dec 05 2020 08:01 AM		n/a
Traffic light and right hand turns - dislike the bike lanes slow traffic, especially at some corners where there is only one lane and drivers are trying to turn For me it seems a 'busy streetscape visually' with curbs, patios, planters, posts, signs. Overstimulating. There was nothing wrong with the street. It was perfect before. Stop wasting our money.  Pedestrians were being dropped off by cars right beside the patios and bolting across the bike lane without any consideration for the cyclists. It was mayhem at busy				
the bike lanes slow traffic, especially at some corners where there is only one lane and drivers are trying to turn For me it seems a 'busy streetscape visually' with curbs, patios, planters, posts, signs. Overstimulating.  There was nothing wrong with the street. It was perfect before. Stop wasting our money.  Pedestrians were being dropped off by cars right beside the patios and bolting across the bike lane without any consideration for the cyclists. It was mayhem at busy				
For me it seems a 'busy streetscape visually' with curbs, patios, planters, posts, signs. Overstimulating.  There was nothing wrong with the street. It was perfect before. Stop wasting our money.  Pedestrians were being dropped off by cars right beside the patios and bolting across the bike lane without any consideration for the cyclists. It was mayhem at busy			the bike lanes slow traffic, especially at some corners	n/a
389 Dec 05 2020 05:09 AM patios, planters, posts, signs. Overstimulating. n/a There was nothing wrong with the street. It was perfect before. Stop wasting our money. n/a Pedestrians were being dropped off by cars right beside the patios and bolting across the bike lane without any consideration for the cyclists. It was mayhem at busy	388	Dec 05 2020 05:39 AM	, , ,	n/a
390 Dec 04 2020 11:58 PM before. Stop wasting our money.  Pedestrians were being dropped off by cars right beside the patios and bolting across the bike lane without any consideration for the cyclists. It was mayhem at busy	389	Dec 05 2020 05:09 AM	patios, planters, posts, signs. Overstimulating.	n/a
the patios and bolting across the bike lane without any consideration for the cyclists. It was mayhem at busy	390	Dec 04 2020 11:58 PM	before. Stop wasting our money.	n/a
	391	Dec 04 2020 11:36 PM	the patios and bolting across the bike lane without any consideration for the cyclists. It was mayhem at busy	n/a

Respondents Response Date	disliked it.	Tags
	Mostly my dislikes involve the bike lanes whicjh made	
	walking more hazardous, turning on or off Danforth more	
	dangerous. Weather walking or driving the bikes we're	
<b>392</b> Dec 04 2020 11:19 PM	going too fast and not slowing at side streets.	n/a
	1. Patios: eating on the street is not so appealing; if the	
	current street patio areas can be made to look more like	
	patios they will attract more customers. 2. Turning across	
	bike lanes: it is extremely difficult to see if there is an	
	oncoming bike when i turn from Danforth onto my street	
<b>393</b> Dec 04 2020 11:10 PM	(Gough).	n/a
	As a pedestrian and a senior, Danforth is now far too	
	complicated. I dread the day when covid allows us to	
	return to a normal way of life, and the drive downtown is	
<b>394</b> Dec 04 2020 10:55 PM	restricted to the pace of a bicycle.	n/a
	The driving lane is a bit narrow to allow passengers	
	(especiallythise with kids / needing assistance) to exit	
	vehicle without disrupting traffic (which may or may not	
<b>395</b> Dec 04 2020 09:40 PM	slow down)	n/a
	I like that it has slowed traffic a bit, even though I drive a	
<b>396</b> Dec 04 2020 09:19 PM	car, too	n/a
	As a pedestrian I had a hard time trying to cross the street	
<b>397</b> Dec 04 2020 09:19 PM	not at a lighted intersection	n/a
398 Dec 04 2020 09:02 PM	Having parking outside of bike lanes is stupid.	n/a
	The speed of traffic overall slows down and the whole	
	neighbourhood is much more pleasant to be in, no longer	
<b>399</b> Dec 04 2020 08:41 PM	feels like it's the side of a highway	n/a
	The on-street patios made the bike lanes slow and	
	narrow. Also, as a driver I found parking extended too	
	close to intersections made it difficult to see cyclists	
	approaching from behind parked cars when trying to turn	
<b>400</b> Dec 04 2020 08:34 PM	right.	n/a
<b>401</b> Dec 04 2020 08:22 PM	Vehicle turning right can't see bicycles	n/a
	Bike lanes are not safe. Cars cannot see the bikes coming	
	along. Single lane traffic causes congestion and it now	
<b>402</b> Dec 04 2020 08:19 PM	takes much longer to travel.	n/a
	The redesign is trying to do too many things and satisfy	
	too many stakeholders and not satisfying any of them.	
5 04 0000 00 40 514	Every group feels they are entitled and have priority	,
<b>403</b> Dec 04 2020 08:16 PM	creating tension. Your going to have to choose	n/a
	If you are driving towards the danforth and trying to make	
	a left turn onto the danforth from a smal side street (eg.	
	Jackman Ave) there's a blind spot from the blocked cars.	
	You can't make a left without pulling all the way out to the	
	street and blocking the bike lane. The nose of your car	
10.4 Day 04.0000.00.45 D14	sticks into the westbound lane without being able to see if	
<b>404</b> Dec 04 2020 08:15 PM	a car is coming.	n/a
<b>405</b> Dec 04 2020 08:14 PM	Cluttered and confusing but objectives are good	n/a

Respondents	Response Date	disliked it.	Tags
406	Dec 04 2020 08:03 PM	Lack of or unsigned Pick up drop off off areas for taxis, food deliveries.	n/a
407	Dec 04 2020 08:02 PM	Like the bike lanes but they are not easily visible to drivers	n/a
	Dec 04 2020 07:35 PM Dec 04 2020 07:12 PM	Disabled people using canes, walkers, or other mobility issues should be allowed to be dropped at stores or restaurants.  some patio areas take up valuable pedestrian space	n/a
	Dec 04 2020 07:12 FM	The sidelines for vehicles turning onto side streets or into parking lots is extremely dangerous	n/a
412	Dec 04 2020 07:02 PM Dec 04 2020 06:51 PM Dec 04 2020 06:49 PM	I think the sidewalk cafes should be located at the curbside of the sidewalk, as in some places where snow removal and road safety are always required.  Right turn? I saw a car hit a cyckistv  Remove the parking	n/a n/a n/a
414	Dec 04 2020 06:36 PM	The traffic is terrible and make me want to avoid the Danforth now.	n/a
415	Dec 04 2020 06:31 PM	Disliked hugely, witnessed 3 people hit in first month, unmitigated disaster with no community consultation until now!	n/a
416	Dec 04 2020 06:30 PM	The bike lines and patios were confusing. Overall there are so many new painted areas and guides, it's cartoonishly complicated. Having the patios sticking out in the street made the bike lanes full of weird turns. Perhaps the bike lanes could have waited until after the pandemic. Although they were pretty great. Hmmm. I'm hopeful that once the pandemic is over, the bike lanes can be straight again, and a lot of the signs and guides can be taken down.	n/a
		Cycle track is not safe, I am a cyclist and I am still not	
	Dec 04 2020 06:29 PM	supportive of it  The cyclist lanes are among the most dangerous I have ridden on in the city. it is incredibly difficult for cyclist to see motorist and vice versa when approaching an intersection and too many people park/stand/cross the bike land without any consideration for cyclists. on top of this, the traffic is terrible now. the only positive are the patios, which was not enough of a benefit for all the	n/a
418	Dec 04 2020 06:27 PM	downside. change the roads back, safe for everyone.  The mix of the bike lane, parking and extended curbs make it very difficult to turn corners safely when driving.  Also, less on street parking encourages people to park illegally on residential streets with little enforcement by	n/a
419	Dec 04 2020 06:23 PM	police to deter this activity.  Lack of natural materials on sidewalks, patios and curbs	n/a
420	Dec 04 2020 06:20 PM	(brick, stone). Overall present look is "cheap" and uninspired.	n/a

Respondents	Response Date	disliked it.	Tags
		Consider softening corners of planter boxes beside bike	
		lanes. Could lead to serious injury colliding with a corner	
421	Dec 04 2020 06:18 PM	of a metal box.	n/a
		Need more benches for people to rest at along the	
422	Dec 04 2020 06:14 PM	Danforth.	n/a
		I found the patios in some areas completed crowded the	
		sidewalk particularly where several restaurants are next	
		to each other. Patrons and wait staff were constantly	
423	Dec 04 2020 06:14 PM	blocking the sidewalk.	n/a
		when driving making R hand turns crossing cycle lanes	
424	Dec 04 2020 06:13 PM	can be nerve racking	n/a
425	Dec 04 2020 06:13 PM	Bike lanes	n/a
		Dislike types of cycles allowed on cycle track, need	
		enforcement similar to vehicles and motorcycles - very	
		concerned about e-bikes/e-motorcycles (disregard speed	
		limits, major accident waiting to happen) and extremely	
		poor cyclist behavior (all types) on cycle lane (pedestrians	
426	Dec 04 2020 06:10 PM	are disregarded or derided if on track).	n/a
		As a driver, cyclist and walker the last point on whether	
		one "likes" reduced lanes is neutral, i appreciate it in the	
		context of the improvement but on it's own im neutral as	
		more lanes are easier for vehicular mobility. This quedtion	
		may need additional prompts to contextualize in future	
427	Dec 04 2020 06:06 PM	surveys	n/a
		As a driver - the road was too chaotic. Too many	
		distractions, difficult to drive and park with people dashing	
		into the street from all different directions. Often can't see	
		jaywalkers coming out between the cars. Also hard to load	
		passenger side given the proximity to bike lanes. Patios	
		on the road felt unsafe - too much bike/car traffic. Bike	
		lane was great thoughbut the patios on the road also	
	D 04 0000 00 00 D14	made navigating the bike lane, as well as passing and	,
428	Dec 04 2020 02:22 PM	being passed by bikes a challenge.	n/a
400	D 04 0000 40 05 DM	Solid waste/merchants could be more careful about pulling	,
429	Dec 04 2020 12:25 PM	waste bins off bikelane	n/a
		I haliava that there about ha lass monthing and that the	
400	Dec 04 0000 40:00 AA4	I believe that there should be less parking and that the	n/o
430	Dec 04 2020 10:32 AM	sidewalk should be rebuilt to high standard of landscaping	n/a
		It is difficult to turn from a side street onto Danforth	
404	D = 0.4.0000 07:44 AM	without blocking a bike lane and ensuring cars on	
431	Dec 04 2020 07:44 AM	Danforth can see you.	n/a
400	Dog 04 2020 02:27 AM	I do have a few concerns about turning issues for cars	n/o
	Dec 04 2020 03:37 AM	and safety for cyclists	n/a
433	Dec 03 2020 11:57 PM	It was a lot to squeeze in all at once.	n/a
		Cycle track design meant some right turning cars had to	
40.4	Dog 02 2020 40:24 DM	do so nearly blind if cars were illegally parked in a no	n/o
434	Dec 03 2020 10:34 PM	stopping zone. I saw this happen twice.	n/a

Respondents Response Date	disliked it.	Tags
	Don't drive and would love to see more focus on increased	
	accessibility for disabled residents, and more focus on	
<b>435</b> Dec 03 2020 08:49 PM	cycling and pedestrians	n/a
	Curb extensions make it extremely difficult to see bikes as	
	you have to look behind you to turn right. Also forces cars	
<b>436</b> Dec 03 2020 08:48 PM	turning right into oncoming traffic on side streets.	n/a
	somebody will be hit, injured or killed exiting their car into	
<b>437</b> Dec 03 2020 07:32 PM	a live lane of traffic. there is no room.	n/a
	As someone who lives very close to the Danforth I have	
	concerns about increased traffic and parking on the	
<b>438</b> Dec 03 2020 06:19 PM	sidestreets	n/a
	re: the cycle tracks - sometimes the path would get narrow	
	and windy which I found difficult to navigate, I'd have to	
<b>439</b> Dec 03 2020 06:18 PM	slow down very suddenly to maneuver through.	n/a
	Try having a disability and parking on the street. First	
	there is nowhere now and second it's a death trap to open	
440 Dan 02 2020 00:04 DM	your door into moving traffic with any kind of walking aid. I	
<b>440</b> Dec 03 2020 06:04 PM	drive to Scarborough now.	n/a
<b>441</b> Dec 03 2020 05:34 PM	Right turns are very dangerous on the blocks that have parking. The bikes are whizzing by	n/a
441 Dec 03 2020 05.34 PW	There's no ling enough social distance on the Danforth	II/a
	with the bike lanes and patios. I constantly have to step	
	out on to the bike lane to maintain distance from those not	
	wearing masks. The timing of this project could not have	
<b>442</b> Dec 03 2020 05:24 PM	been worse.	n/a
742 B 00 00 2020 00.2 1 1 W	The planter boxes needs to be removed as it obstructs	11/4
	visibility for the drivers turning right for cyclist on the bike	
<b>443</b> Dec 03 2020 05:12 PM	lanes. Also it a hazard for the cyclists as well.	n/a
444 Dec 03 2020 01:23 PM	safety: like	n/a
	Because of the patios and street furniture these is less	
	walking space for pedestrians, which is a bit of a	
	drawback in times of coronavirus. However, I've noticed	
	many people wearing masks while walking along the	
<b>445</b> Dec 03 2020 01:01 PM	Danforth, which helps to make it feel safer.	n/a
<b>446</b> Dec 03 2020 12:58 PM	Sinage can use improvements	n/a
	Car doors opening into single they lane is terrible.	
	Concrete blocks on street covered by snow and you can't	
	see them until you hit. Bollards on corners sticking out	
	where garbage and delivery trucks can't wait turn without	
<b>447</b> Dec 03 2020 12:41 PM	running them over while trying to stay in single lane.	n/a
	Having the bike lanes next to the sidewalkso that drivers	
	don't have to cross it to park, and so that you don't get	,
<b>448</b> Dec 03 2020 10:05 AM	doored while cyclingI liked	n/a
110 D 00 0000 00 11 111	Turning right when driving is tricky because I'm not used	,
<b>449</b> Dec 03 2020 09:41 AM	to bikes.	n/a
450 Dec 02 2020 00:57 AM	Loved everything has made it much more pleasant as a	n/o
<b>450</b> Dec 03 2020 08:57 AM	parent managing young children daily on the Danforth	n/a

Respondents	Response Date	disliked it.	Tags
		It was impossible to travel efficiently by car due to having	
		only one lane to traverse and no space to make a left turn	
		or try to parallel park while in a live lane. There are also	
		way too many physical obstacles and visual distractions	
451	Dec 02 2020 11:45 PM	on the actual roads.	n/a
		I wish the cycle tracks were wider as I have a cargo bike	
452	Dec 02 2020 06:39 PM	but overall the 'feel' of the streetscape is calm & safe!	n/a
		Much more difficult to walk for shopping. Have to cross	
		multiuse lanes now and need eyes in the back of your	
		head to stay safe. There is NO thought put into dropping	
		off and picking up older people from a car. The curb and	
453	Dec 02 2020 05:59 PM	active bike lanes make it very dangerous.	n/a
454	Dec 02 2020 05:03 PM	Sidewalks too crowded for pedestrians	n/a
		Planters block line of sight for drivers turning right	
455	Dec 02 2020 05:00 PM	into/across the cycle path - very bad	n/a
		As a senior, I find it impossible now to deal with all the	
		possible ways in which I can injure or maim someone no	
456	Dec 02 2020 03:11 PM	matter how careful my husband and I are.	n/a
457	Dec 02 2020 02:13 PM	dislike the new bike lanes and how congested it is	n/a
		Protected Intersections are needed - review sighlines for	
458	Dec 02 2020 01:58 PM		n/a
459	Dec 02 2020 01:01 PM	It was much nicer and more beautiful	n/a
		Specifically for the cycle track, there is little to no	
		enforcement when vehicles are parking in the lanes. A	
460	Dec 02 2020 11:47 AM	daily issue.	n/a
		Cant park safely, open door into bike lane one side and	
		traffice on the other side. No parking spost ever open	
		when I go, go around the block several times. Drive	
		downtown now extra 15 min add to the emisions, No	
		space to drop my sons handycap girlfriend missing leg on	
461	Dec 02 2020 11:14 AM	crutchces	n/a
		Bump-outs in the cycle track to accommodate patios are a	
462	Dec 02 2020 11:02 AM	problem for cycling but I like the patios too!	n/a
		The only issue I have is the number of drivers that are still	
		able to enter the cycle track, especially where concrete	
		dividers end. It is very frustrating and dangerous having to	
		manoeuvre around cars that park or pull in where they	
463	Dec 02 2020 11:01 AM	shouldn't.	n/a
		My concern with the lane reduction and enhanced parking	
		allowance is that the first may lead to increased	
		congestion and pollution while the second doesn't really	
464	Dec 02 2020 10:36 AM	encourage transit use.	n/a
		Need more protection for cyclists and walkers at Arundel	
		and Danforth. Cars stop and block the street to go to Tim	
465	Dec 02 2020 09:43 AM	Horton's. Its a problem.	n/a
		I LOVE the bike lanes, I cycle to work every day! (from	
466	Dec 02 2020 09:02 AM	coxwell and danforth to college elizabeth	n/a

Respondents	Response Date	disliked it.	Tags
		Love, love, love how beautiful and inviting the	
467	Dec 01 2020 10:54 PM	improvements made the street look and feel	n/a
400	D 04 0000 40 40 DM	The entire design is not attractive and it is unsafe for motorists, cyclists and walkers. Driving on the street is dangerous. Turning right onto side streets is dangerous. Getting out of a parked car is dangerous. The patios on	
468	Dec 01 2020 10:18 PM	the roAd and all the urns, etc are hazardous.	n/a
		I do not like the loss of a right turn on a red at many of the intersections (specifically Pape, Jones, Main intersections). I do not support the solid line. Traffic bottlenecks at the intersection as a result of a car turning right and having to wait for the light to turn green, then not moving because the car then has to wait for the pedestrian to cross or the cyclist to ride through his/her blind spot to go through the intersection. There are other areas in the City with dotted lines over the bike lanes at intersections to allow cars to turn right on a red. Seeing as everyone has to stop at a red light anyway, why not have	
469	Dec 01 2020 09:01 PM	the dotted lines?	n/a
470 [	Dec 01 2020 08:27 PM	Traffic congestion is bad. Your fitting a lot of major moving parts into a small areait's confusing and dangerous? My shopping habits are changing from Danforth to Laird Drive between Millwood and Eglinton.	n/a
471	Dec 01 2020 08:15 PM	bike lanes are narrow. Hazard to cyclist and pedestrians should be on street side of parking if anywhere	n/a
	Dec 01 2020 08:13 PM	Dislike width of on-street parking	n/a
	Dec 01 2020 08:12 PM	changes created greater barriers for disabled persons	n/a
	Dec 01 2020 06:24 PM	Like how it has moderated traffic speeds	n/a
475	Dec 01 2020 06:17 PM	Danforth bike lanes have caused severe traffic congestion and should be removed	n/a
	Dec 01 2020 05:20 PM	Adding the new bike lanes enhances this neighbourhood	n/a
	Dec 01 2020 04:48 PM  Dec 01 2020 04:41 PM	Less parking would be preferred along the entire stretch.  There needs to be better barriers between the driving lanes and cycle track. Drivers continually pull over and stop in the cycle lane JUST BEFORE OR AFTER turning lanes and designated parking areas. Drivers also pull into cycle lanes instead of staying in their designated turning lane.	n/a n/a
		There is no RIGHT turn lane eastbound at Main, and that backs up the one lane of traffic in the middle of the day,	
	Dec 01 2020 03:56 PM	usually to Woodbine, sometime further west.	n/a
480	Dec 01 2020 02:24 PM	Really liked the addition of planters.	n/a



## Q 15.Do you have suggestions for additional ways to evaluate the project?

Answered 819 Skipped 1708

Respondents	Response Date	Responses	Tags
	Jan 25 2021 12:21 PM	Keep the bike lanes from broadview to Dawes	n/a
		Aesthetics - comparing 2019 vs 2020 images of	
		the street on Google Street View is a reminder of	
		just how much was gained in ambiance of the	
		street with the addition of the patio space in the	
		summer. The quality of the street design is a public	
		benefit that should be given greater focus, treated	
		like the creation of new park space. □	
		Given the uniqueness of the Danforth restaurant	
		strip, the presence of the subway, and the large	
		number of east/west alternative roads in the east	
		end (most of which lack the same density of	
		storefronts) car travel times and congestion should	
		NOT be emphasized in evaluating the success of	
		this program. This is written from the perspective of	
2	Jan 24 2021 11:46 PM	someone who drives the strip regularly for grocery	n/a
		Monitor congestion at key intersection such as	
		Main and Danforth and amount of traffic shifted to	
3	Jan 24 2021 11:29 PM	local residential streets.	n/a
4	Jan 24 2021 05:25 PM	Social media scan of posts related to the Danforth	n/a
		on street counters for bike riders, Make it easy to	
		survey people who use the street by using stickers	
		on the road, have volunteers asking people who	
5	Jan 24 2021 04:38 PM	walk or ride by to answer questions	n/a
		I don't know what the metric would be, but is there	
		an environmental criteria that could be used. Ex.	
		reduction in CO2 emission for those cycling instead	
		of driving now that it's safer to do so. □	
		Congestion would lead to an increase in emissions	
		that might support better traffic light flow through	
	Jan 24 2021 04:19 PM	the areas.	n/a
7	Jan 24 2021 01:47 PM	How many cars the pilot takes off the road.	n/a
		sales) as a proxy for demand to live in the	
		neighbourhood	
		2. Commercial rent cost changes as a proxy for	
		business desire to be in the neighbourhood ☐  3. Pedestrian/cyclist congestion changes (not just	
		motor vehicle)	
R	Jan 24 2021 12:44 PM	4. Bike parking (not just car parking)	n/a
	Jan 24 2021 12:44 PM	e-bikes(!) are going where they shouldn't	n/a
9	OGIT ZT ZOZ I TT.OO AW	Consideration of the low-income renters on this	11/4
		strip, how will this project affect the cost of	
10	Jan 23 2021 01:47 PM	renting/living in their neighbourhood?	n/a
10	0411 20 202 1 0 1.47 F W	Tomang/living in their heighbourhood:	11/0

Respondents Resp	onse Date	Responses	Tags
		it is completely inappropriate and grossly	
		misleading to make any comparison using COVID-	
		era data! Wait until we are back to normal before	
		we can make any meaningful data comparisons.	
		One measure to add is visibility of vehicles, cyclists	
		and pedestrians, at about 75 meters distance,	
		given that lack of visibility is the biggest direct	
		cause of accidents, second only to not paying	
		attention and poor judgement/decisions.	
		Another metric would be the number and	
		magnitude of travel delays resulting from	
		disruptions to smooth traffic flow caused by accidents, bad weather, TTC problems,	
		constructions, etc. We need two lanes each way on arterial roads to help cope with these	
		eventualities. Another metric would be the impact	
		on emergency service response times. □	
		In your evaluations please be sure to include	
		people in Wards 19 & 20 who drive on the	
		Danforth. I get a strong impression from the	
		community meetings that Danforth drivers are	
		disproportionally under-respresented in the data	
		collection process. □	
		As far as pedestrian enjoyment goes, you could	
		measure the amount of sidewalk pinch-points	
		where the available sidewalk is less that 3 meters	
		wide. There are a lot of these and are my biggest	
		complaint about the Danforth. Also measure the	
<b>11</b> Jan 2	2 2021 05:28 PM	width and quality of snow removal on the	n/a
		Meaningful consultation of disabled people.	
		Consultation of this population is rarely done	
<b>12</b> Jan 2	2 2021 04:10 PM	meaningfully.	n/a
		Safety: perceived safety rating by cyclists and	
		pedestrians ( patio umbrellas have fallen or blown	
	0.0004.04.55.75	onto the cycling lane. Pedestrians forget there is a	,
<b>13</b> Jan 2	2 2021 01:00 PM	cycling lane and walk on it too often/without looking.	n/a
		Loading unloading not permitted across Danforth,	
		businesses should have arranged small trucks at	
		the back side. This may reduce near	
		misses/increase safety of the residential neighbor	
44 lass 0	0 0004 40.05 444	hoods, increase Tourist attraction of this this	n/c
14 Jan 2	2 2021 10:35 AM	historic Danforth!	n/a
		Vehicle speed on side streets the anger level and	
45 lon 2	2 2021 10:25 AM	speed of commuters bypassing Danforth (e.g. on	n/o
<b>13</b> Jan 2	Z ZUZ I 1U.Z3 AIVI	Strathmore) has greatly increased	n/a

Respondents	Response Date	Responses	Tags
		- Travel time should be measured for cyclists, not	
		just cars.□	
16	Jan 22 2021 12:37 AM	- Estimate the impact on GHG emissions.	n/a
17	Jan 21 2021 09:14 PM	Cyclist count during winter months	n/a
		1. BIKE LANE SUCCESS: Counters for the number	
		of bikes, especially on Woodbine which are a BIG	
		FAIL. Need to admit it and fix it - put it elsewhere	
		and keep Woodbine an artery for traffic to the	
		Lakeshore, which is logically and practically IS! 2.	
40	In 04 0004 04:04 DM	Check flow of traffic due to traffic signal	
18	Jan 21 2021 04:31 PM	synchronization/timing. KEEP TRAFFIC MOVING!	n/a
40	Jan 21 2021 04:29 PM	Need to factor COVID realities into the study	2/2
19	Jan 21 2021 04:29 PM	numbers -traffic is lower, businesses closed.	n/a
20	Jan 21 2021 02:02 PM	Where the 3 emergency services consulted for road allowances and access?	n/a
20	Jan 21 2021 02.02 FW		11/a
		Please ask the 3 emergency services that work in the area about their concerns. Police, Fire and	
21	Jan 21 2021 01:52 PM	Ambulance.	n/a
41	0411 Z 1 Z 0 Z 1 0 1.3 Z 1 1VI	Citizen Safety Sentiment - do pedestrians feel	11/a
		safe? If we only measure deaths and collisions, I	
		am afraid that we will wait until we meet a certain	
22	Jan 21 2021 01:40 PM	threshold of deaths and/or accidents.	n/a
		Traffic needs to be evaluated in real conditions, not	
		covid ones. The traffic causes lots of noise and	
		pollution at my house and even during covid it was	
23	Jan 21 2021 08:17 AM	way worst.	n/a
		-Environment and health impacts (related to	
		increased walking and cycling, reduced vehicular	
		use)□	
		-Social and community benefits □	
		-Equity (e.g. user data? Anecdotally more families,	
0.4	1 00 0004 00 00 DM	people of colour, women and kids using bike lanes -	,
24	Jan 20 2021 09:22 PM	this is also related to safety)	n/a
		Lucyld definitely like to see the pilot extended as	
		I would definitely like to see the pilot extended as far as east as possible, certainly past Victoria Park.	
		This is primarily for reasons of safety but I believe it	
25	Jan 20 2021 08:35 PM	will also have a positive economic impact.	n/a
23	04/1 20 202 1 00.00 1 IVI	Bicycle travel speed. The single lane slows down	11/4
		faster cyclists, is there a way to accommodate all	
26	Jan 20 2021 03:16 PM	cyclists?	n/a
		· · · · · · · · · · · · · · · · · · ·	

Respondents	Response Date	Responses	Tags
		I think you need to look closely at the cycle path. its dangerous for all. Pedestrians and drivers don't pay enough attention, and cyclists go through at breakneck speeds - accidents waiting to happen on	
21	Jan 20 2021 03:06 PM	all sides.  Unauthorized movement, vandalism and obstruction of Street elements (eg. planters, bollards, curbs, pation umbrellas etc.)□  Conflict of transportation modes (eg. encroachment	n/a
28	Jan 20 2021 02:14 PM	of vehicles into bike lane).	n/a
29	Jan 20 2021 11:17 AM	No	n/a
30	Jan 20 2021 11:15 AM	Cameras to show issues with safety and the bike lanes. safety of pedestrians, cyclists and drivers.	n/a
31	Jan 19 2021 10:34 PM	1)Human Rights and Equity Impact - allows more life on street so safer for older people or those with mobility issues to walk at later/earlier hours; it is cheaper to bike or walk than take ttc, so giving travel options that consider options for lower incomes; □ 2) health equity impact - allows for biking as physical exercise, takes people out of cars and gets them to move by walking/biking; general neighbourhood feel of people on streets and safety in numbers on the street allows for warm, community feeling which gives a sense of wellbeing□	n/a
31	0411 13 2021 10.0 <del>4</del> 1 W	Motor vehicle travel time should not be a	11/a
32	Jan 19 2021 10:29 PM	consideration - drivers have to accept whatever impact sharing the road more equitably has	n/a
33	Jan 19 2021 09:20 PM	What about winter snow removal during after heavy storms? How will that happen?	n/a
34	Jan 19 2021 09:04 PM	Feedback from wheeltrans users and drivers who must drop-off/pick-up from locations along Danforth Stop weighting vehicular drive time the same as personal safety and neighbourhood vibrancy; I	n/a
35	Jan 19 2021 08:53 PM	can't believe the City is still doing this time to get with the 21st-century.	n/a
36	Jan 19 2021 07:55 PM	Ensure that parking measures include evaluation of adjacent off-street Green P parking capacity and usage.	n/a

Respondents Response Date	Responses	Tags
	Main to Dawes section should look at travel time	
	for buses. Ways to offset any adverse impact such	
	as advance green for buses making the south to	
	east turn from Main to Danforth. Also, physically	
	blocking left turns from Danforth to the unsignalled	
	drive way at Main Square and the left from	
<b>37</b> Jan 19 2021 05:32 PM	Barrington to Danforth.	n/a
	How the street connects to the rest of the city, i.e.	
	can I ride my bike there on existing bike	
	infrastructure along other routes or is this an oasis	
<b>38</b> Jan 19 2021 02:36 PM	in a desert of paved car dominant roads	n/a
	It's a major street its main focus should be on easy	
	of traffic for vehicles first. □	
	Danforth is considered by many as a main artery	
	into the downtown core, by reducing speeds and	
	lanes to 1 each way you're going to cause more	
	traffic and congestion, which in turn becomes	
	pollution and noise for businesses and patrons of	
<b>39</b> Jan 19 2021 02:19 PM	the Danforth.	n/a
<b>40</b> Jan 19 2021 01:21 PM	Impact on carbon emissions	n/a
<b>41</b> Jan 19 2021 08:36 AM	No	n/a
<b>42</b> Jan 19 2021 12:02 AM	Neighborhood satisfaction	n/a
	Allow this online survey to collect reasons why the	
	design needs improvement, which it does not. The	
	protected cycle track too frequently loses all	
	protection from fast moving motor traffic, especially	
	at major intersections where most needed.	
	Sometimes it is for bus stops even though there is	
	a subway line directly underground and buses only	
	run overnight, other times there is no reason at all.	
	I saw many children on tricycles behind their	
	parents inches away from speeding traffic or right	
	turning vehicles and nothing to protect them. Bus	
	stops are an insufficient reason to remove all	
	protection at intersections even if they were not	
	only overnight: raise the pavement if necessary or	
<b>43</b> Jan 18 2021 10:44 PM	move the cycle track inward.	n/a
	Would love to see better intersection protection for	
	cycles (bump outs, islands, etc.)□	
	Extend pilot to the east, I live on Victoria Park and	
	would love to be able to bike safely in both	
<b>44</b> Jan 18 2021 08:59 PM	directions.	n/a

Respondents Response Date	Responses	Tags
	Inclusivity, or who uses the street is important. For example, cycling infrastructure in this city is predominantly NOT built for families. One of the things that really stood out for me was the number of kids that I saw cycling the Danforth. Build safe cycling infrastructure and you provide something new, i.e. inclusive cycling opportunities, that didn't exist before. Please stop planning and evaluating as if the only cycling client is a 30 yr old white male with no dependants or need to trip chain. An excellent metric would be to not just count the	
<b>45</b> Jan 18 2021 07:24 PM	number of cyclists, but also % of women & youth.	n/a
<b>46</b> Jan 18 2021 07:10 PM	Impact on traffic. Not encouraging bikes to use Cosburn Ave which is much wider and less busy.  A very in-depth economic study should be the	n/a
<b>47</b> Jan 18 2021 05:41 PM	priority.  Public Health impacts (which are different than traffic safety impacts) specifically, how the changes affect public's ability to physically distance from each other and to dine outside with reduced	n/a
<b>48</b> Jan 18 2021 05:15 PM	risk of viral transmission occrurring.	n/a
<b>49</b> Jan 18 2021 05:09 PM	Mode share change□ Traffic noise impact□ □	n/a
	The city failed miserably for seniors, business and	
<b>50</b> Jan 18 2021 05:07 PM	deliveries with the bike lanes.	n/a
51 Jan 18 2021 03:33 PM	Needs to be extended!	n/a
52 Jan 18 2021 02:31 PM  53 Jan 18 2021 01:32 PM	Social media perception (eg number hashtag mentions, photos shared, articles written); desirability of area for new businesses to locate (eg new high value businesses opened, perception from landlords); CO2 reductions; Number of trips converted to active modes of transport	n/a n/a
<b>54</b> Jan 18 2021 01:32 PM	Safety can also be gauged through public perception ☐ Careful with economic impact as COVID has greatly impacted businesses Emergency Service Vehicle travel at a slow rate of	n/a
1 40 0001 10 70 711	speed because now, you have taken one lane out	,
55 Jan 18 2021 12:59 PM	and have increased traffice on Danforth.	n/a
<b>56</b> Jan 18 2021 11:35 AM	not at the moment	n/a

Respondents	Response Date	Responses	Tags
respondents	Response Bate	residents reaction to the change □	rugo
		П	
57	Jan 18 2021 10:49 AM		n/a
		Move the bike lanes to another street, there are to	
		many pedestrians on the Danforth and I have	
		witnessed multiple near misses with bikes and	
		pedestrians. In Vancouver they do it right, please	
		look at how they do it. The best example was the	
58	Jan 18 2021 09:58 AM	off broadway bike route.	n/a
59	Jan 18 2021 09:49 AM	Local resident support	n/a
		TTC: how often does the subway line close down	
		for emergencies, repairs, ice storm type events and	
		you get a high number of buses that must run on	
60	Jan 17 2021 11:10 PM	Danforth?	n/a
		cycling safety; type of cyclist (protected lanes much	
		safer for families and less experienced cyclists);	
		distance travelled by cyclists (now possible to ride	
	Jan 17 2021 03:42 PM	safely to bloor west)	n/a
62	Jan 17 2021 10:42 AM	Air quality readings	n/a
		litter/refuse □	,
63	Jan 17 2021 09:07 AM	vandalism and crime	n/a
		Local crime stats – do 'peopled' sidewalks	
0.4	1 40 0004 44 40 DM	[increase of patio dining/drinking] reduce petty	,
64	Jan 16 2021 11:42 PM	crime in the area.	n/a
		Aesthetic Appeal	
		Some stores need visual improvement- inside and outside □	
65	Jan 16 2021 09:37 PM	Some stores look as if they have hygienic issues	n/a
	Jan 16 2021 06:02 PM	accessibility	n/a
	0411 10 2021 00.021 W	Bicycle flow. There are still problems with vehicles	TI/G
67	Jan 16 2021 03:38 PM	taking right turns across bicycle traffic.	n/a
	Jan 16 2021 01:36 PM	No	n/a
	0411 10 202 1 0 1100 1 111	Make consultations accessible to more people	1.17 G
		other than affluent educated elite individuals and	
		businesses who have the political and technical	
69	Jan 16 2021 01:20 PM	know how to navigate zoom meetings.	n/a
70	Jan 16 2021 11:47 AM	Rank safety highest	n/a
		Quality of life, Evaluation of hope and pride to live	
71	Jan 16 2021 08:40 AM	in a city that Prioritizes Health, active living	n/a
72	Jan 15 2021 08:09 PM	Keep as much green space	n/a
73	Jan 15 2021 07:02 PM	Long term climate implications, carbon reductions.	n/a
74	Jan 15 2021 02:38 PM	Biker safer — how are cyclists doing with this	n/a

Respondents	Response Date	Responses	Tags
	Jan 15 2021 02:20 PM	Surveys of business owners should be included in Level of Support. ☐ Comparisons to previous studies for count volumes	n/a
		The motor vehicle traffic congestion having its separate criteria is foolish. It giving too much weighting and importance to vehicles while overall improvements (provided by bike lanes) are only a measure and not a criteria. Please include a criteria	
	Jan 15 2021 12:19 PM	for active transport congestion and safety.	n/a
	Jan 15 2021 11:35 AM	Public transit numbers.	n/a
	Jan 15 2021 10:44 AM	Add a cycling meter to the danforth :)  Perhaps traffic violations? A hopeful decrease in	n/a ,
79	Jan 15 2021 08:56 AM	speeding on Danforth and/or parking tickets?  Does this provide positive value to future generations? Evaluate this as though you were 20-30 years in the future looking back at the decisions	n/a
80	Jan 15 2021 08:15 AM	being made, regardless of Covid.  The bike lanes are very narrow and the curbs and parked cars block us in so its impossible to pass one another without jutting into traffic and then no	n/a
81	Jan 14 2021 11:01 PM	way to get back in for a block  Continue to speak with people who have different accessibility needs and use mobility devices to	n/a
82	Jan 14 2021 07:35 PM	ensure everything is accessible	n/a
83	Jan 14 2021 06:04 PM	No	n/a
84	Jan 14 2021 05:46 PM	Pollution and sound levels along the Danforth. If data is available, compare before and after	n/a
85	Jan 14 2021 05:05 PM	esthetics and beautification of a main street	n/a
86	Jan 14 2021 04:43 PM	frequency of visit - people who maybe didn't go to danforth as often could be asked if they increased their visits due to any of the changes during the pilot   safety was mentioned in a previous part of the survey, perhaps crime rates could be considered (though, with covid, i'm not sure how accurate that would be)	n/a

Respondents	Response Date	Responses	Tags
		Please give some consideration to racial inequity. i.e., the people near Victoria Park are of lower income, have a higher population of newcomers, and work in precarious jobs. This NIA also	
		deserves to reap the benefits of safe streets that protect vulnerable road users. Evaluation should consider the longterm, and not superficial metrics such as 'motorists travel times were delayed by 45 seconds." It is not everyone motorists right to travel	
		freely without delay in this part of the City of Toronto. This is an urban area. Other forms of	
	Jan 14 2021 03:57 PM	transportation must also be given prominence.	n/a
	Jan 14 2021 03:55 PM	Health impact, air pollution	n/a
89	Jan 14 2021 03:54 PM	NA	n/a
90	Jan 14 2021 03:54 PM	I believe Parking is a low priority concern and should not be used to evaluate. It's about creating a vibrant community, not space for cars.	n/a
	Jan 14 2021 12:37 PM	There is no data for businesses that leave or go out of business	n/a
	Jan 13 2021 07:51 PM	In my opinion, the City of Toronto needs to encourage densification along the Danforth strip, both residential (in particular) and commercial, and at least a few blocks North and South of the road. This is particularly appropriate because it is the main subway corridor as well. I suspect that many of the project's goals would make more sense in the context of a longer term plan towards densification.	n/a
93	Jan 13 2021 03:28 PM	It's created a maze of complications for drivers along what is a major thoroughfare in Toronto. It won't be long before a few people get killed because it's incredibly difficult to see bikers. Toronto is so filled with traffic, to take a main street and REDUCE lanes when we have an inefficient and lacking transit system is one of the worst ideas I've seen in years. patios right next to the road are awful. It feels like a mess of ideas. Really disappointed in this.	n/a
94	Jan 13 2021 10:10 AM	Environmental Impact	n/a
95	Jan 13 2021 09:47 AM	Pedestrian consultation. Walking is my main mode of transportation and I used to walk over 8k every day to get to and from work, often using the Danforth. There are lots of things that can still be improved	n/a

Respondents	Response Date	Responses	Tags
		1. Pollution count along the road since so many	
		cars are jammed on the Danforth bumper to	
		bumper, moving slowly and constantly	
		start/stopping, emitting carbon dioxide. 2. Resident	
		satisfaction on streets north of Danforth where car	
		traffic has increased. 3. Amount of time/minutes a	
		driver stops the forward movement of ALL traffic so	
		that they can try to park into an available parking	,
96	Jan 13 2021 09:35 AM	space	n/a
		Decibel levelsthe noise of stunt cars and	
		motorcycles has become noticeable louder and it	
0.7	lon 12 2021 00:21 AM	would great to have some data on the current	n/a
	Jan 13 2021 08:31 AM	levels.	n/a
	Jan 13 2021 04:40 AM	No	n/a
99	Jan 12 2021 09:59 PM	add ecological impact reducing carbon usage	n/a
		I worry that travel times for cars will be prioritized	
		over the safety of cyclists. As a cyclist I plan to do much more shopping and dining on danforth but	
		not if the bike lanes are reduced or removed,	
		without the bike lanes I would not travel along	
		Danforth anywhere near as often. I wish there were	
		more questions/methods for evaluating these	
100	Jan 12 2021 09:05 PM	aspects.	n/a
		It might be interesting/useful to get data from local	
		businesses over time. Do the changes in the	
		streetscape improve or diminish the success of	
101	Jan 12 2021 06:46 PM	local business?	n/a
		Under safety - should look, esp. between	
		Broadview and Pape, the need for pedestrians to	
		go on to the street or into bike lanes because of	
		sidewalk congestion from merchant's stands,	
102	Jan 12 2021 04:28 PM	patios etc.	n/a
		I would like to see increased future building	
		densities, increased heights, reductions in parking	
		requirements for future higher density projects,	
		especially at major intersection nodes and at flagship corners such as Broadview and Danforth.	
		We need to drastically intensify the prominance of	
		node corner sites close to TTC stations, allow for	
		double or triple the height and density at these	
		areas.	
103	Jan 12 2021 04:10 PM	Try to support flagship developments.	n/a
		7 11 5 1	

Respondents	Response Date	Responses	Tags
		The project should be evaluated through direct	
		observation and by interviewing those that live and	
104	Jan 12 2021 12:31 PM	work on the Danforth.	n/a
		Number of new businesses opening up vs how	
		many have closed- desirable area□	
		Unusual time so difficult to compare to previous	
		stats but can perhaps be compared to other areas	
105	Jan 12 2021 12:20 PM	of the city.	n/a
106	Jan 12 2021 12:13 PM	None	n/a
		I think it needs more time. There were some pretty	
107	Jan 12 2021 11:39 AM	radical changes for drivers.	n/a
		Not sure if this fits here, in regards to safety,	
		finding ways to prevent right turning vehicles from	
108	Jan 12 2021 11:10 AM	crossing the cycle lane unsafely.	n/a
		Greenhouse gas emissions. Is this better or worse	
109	Jan 12 2021 09:38 AM	for our environment.	n/a
		Pedestrian accessibility, bike parking or any other	
		implications from increase bike traffic (maybe you'll	
110	Jan 12 2021 09:37 AM	need to retime lights, bike boxes, etc)	n/a
		Impact on pedestrian, cyclist and vehicle traffic	
		during construction on Danforth. Increasing # of	
		condominiums being built in study area. reduces	
		traffic flow, impacts pedestrians and cyclists. is	
		there a way to reduce impact of these construction	
111	Jan 12 2021 09:30 AM	projects on traffic flow?	n/a
		Safety should include pedestrian crossing options,	
		as there are new considerations for crossing with	
112	Jan 12 2021 09:21 AM	bike lanes.	n/a
113	Jan 12 2021 12:12 AM	None	n/a
		Environmental impact, in terms of supporting low-	
114	Jan 11 2021 10:17 PM	impact transportation, should be considered.	n/a
		There has to be a better interplay with Cyclists and	
		drivers, maybe official lights, visibility to cyclists is	
		severely limited by the distance put between the	
		side walk Bike lane and parking before one gets to	
		the main road when entering Danforth from a side	
115	Jan 11 2021 09:55 PM	street	n/a
		Safety on the streetcrime stoppers. Vigilance on	
116	Jan 11 2021 09:39 PM	the street police presence.	n/a
		Safety - there are blind spots for drivers turning	
		onto Danforth from side streets. Also, motorists	
		and cyclists must watch for each other because I	
		noticed cyclists are riding faster along the safe bike	
		lanes must remember that bicycles won't "win" if	
117	Jan 11 2021 09:23 PM	they collide with a motor vehicle.	n/a

Respondents	Response Date	Responses	Tags
118	Jan 11 2021 09:20 PM	No	n/a
		Travel time on alternative routes, Mortimer is	
119	Jan 11 2021 09:19 PM	busier, travel time on buses.	n/a
120	Jan 11 2021 08:39 PM	Survey side street homes for more and faster traffic dangers.	n/a
121	Jan 11 2021 08:28 PM	Noise and air pollution (reduction in driving may result in less noise pollution, and is the air quality improved in a measurable way?)	n/a
122	Jan 11 2021 08:21 PM	No, the above look good enough to me.	n/a
123	Jan 11 2021 08:14 PM	Would have been helpful to measure impact on local businesses pre- and post- but will be impossible due to COVID-19.	n/a
124	Jan 11 2021 08:13 PM	can you measure bike and pedestrian safety? Looks like you are just looking at collisions. But how did walkers and bikers feel about safety?	n/a
125	Jan 11 2021 08:13 PM	Consider risk associated with left turns onto Danforth Ave (e.g., turning east from Arundel). It's a T intersection that is not controlled by lights. A driver is blind to oncoming traffic. Cyclists tend not to very understanding to vehicles that have to crawl out over the bike lane to check for oncoming traffic (heading in a westward direction to avoid a MVA).	n/a
126	Jan 11 2021 08:04 PM	air quality due to idling vehicles	n/a
	Jan 11 2021 07:52 PM	Consider total number of available parking spaces (vs. just increased hours of availability)	n/a
128	Jan 11 2021 07:38 PM	No	n/a
129	Jan 11 2021 07:31 PM	Assessment of delays at key intersections (pape, coxwell/woodbine)	n/a
130	Jan 11 2021 07:27 PM	Keeping the street sunny for warmth when walking and on patios to keep people out longer	n/a
131	Jan 11 2021 07:22 PM	Safety of pedestrians crossing the bike lanes to access store. I saw at least 3 elderly people hit by bikes due to speed of the bikes and pedestrian not looking the right way.	n/a

Respondents	Response Date	Responses	Tags
rtooponaonto	Trooponeo Buto		rago
		Was this survey also supposed to evaluate the	
		partial shutdown/calming of streets like Monarch	
		Park Avenue, Sammon Ave., etc. If so, it fails to do	
		so. In my view, those shutdowns were only partially	
		successful. My experience was that these calming	
		experiments worked for the streets that were	
		calmed but displaced traffic onto other streets. In	
		my instance Monarch Park traffic was clearly	
		displaced on to Parkmount Road. If traffic calming	
400	1 44 0004 07 47 DN4	is to recur then it would be useful install traffic	,
	Jan 11 2021 07:17 PM	counters on affected parallel streets.	n/a
	Jan 11 2021 06:42 PM	Ya, kill it.	n/a
	Jan 11 2021 06:23 PM	Publicly available secure WiFi	n/a
135	Jan 11 2021 06:22 PM	Would be interested in near-miss data	n/a
		restrict cars making left turns at certain	
		intersections, e.g. Danforth and Rhodes - cyclists are left vulnerable when cars speed through gaps	
136	Jan 11 2021 06:20 PM	in traffic.	n/a
130	Jan 11 2021 00.20 FW	increase in volume along parallel/alternate routes,	II/a
137	Jan 11 2021 06:16 PM	including safety data.	n/a
	Jan 11 2021 05:01 PM	No	n/a
100	0411 11 2021 00.011 W	Not jut counting cycling traffic but also the travel	II/G
139	Jan 11 2021 04:04 PM	time and sense of safety (or lack of it).	n/a
		India control of control (or mark or my)	.,,
		not sure of feasibility, but would there be way to	
		calculate or represent in some way GHG emissions	
		resulting from increased cycling use would be	
		helpful (if possible, totally understand how that may	
140	Jan 11 2021 03:39 PM	be too complex to represent statistically)	n/a
		SURVEYS NEED MORE EMPHASIS ON	
		AESTHETICS EVERYTHING IS VERY	,
141	Jan 11 2021 03:31 PM	CLUTTERED.	n/a
		Planning for post-pandemic times shouldn't be	
		based on travel times and parking load/demand	
		this will all change once everything opens and	
		people go back to work.□	
		Should also evaluate traffic congestion on parallel	
142	Jan 11 2021 03:28 PM	streets - e.g. Gerrard, Cosburn	n/a
174	54.1 11 202 1 00.20 1 W	January Cooperin	, u

Respondents	Response Date	Responses	Tags
		You most definitely have to include required	
		COVID health & safety precautions as a key	
		variable in your safety considerations Physical	
		distancing is near impossible on the sidewalks	
		along the stretch of The Danforth that my husband	
		and I frequent most regularly [btwn Woodbine &	
		Jones] for our walks: with the sidewalk patios	
		extended; lineups outside of stores/businesses;	
		congested seating and gatherings outside of	
		businesses - with still far too many un-masked	
		[realizing too that you can't eat or drink or smoke	
		with a mask on] AND at such congestion points	
		there isn't the option to step away to maintain	
		physical distancing -into the bike lane or closer to	
		the storefront, because of planter pots or there just isn't any room or option to walk around. Frankly	
		with so much congestion and users of the	
		sidewalk, particularly those who are not wearing	
		masks, I don't feel safe. I feel more exposed to	
143	Jan 11 2021 01:57 PM	contracting COVID	n/a
	Jan 11 2021 12:26 PM	N/a	n/a
	Jan 11 2021 09:00 AM	N/A	n/a
		Pedestrains safety. To reconsider pedestrian lane	
146	Jan 10 2021 07:18 PM	between broadview and LCBO shop.	n/a
147	Jan 10 2021 05:11 PM	Cultural/Art impact	n/a
148	Jan 10 2021 03:41 PM	No - this appears to be comprehensive.	n/a
	Jan 10 2021 03:16 PM	No.	n/a
150	Jan 10 2021 01:01 PM	Bicycle safety	n/a
		Talk to crossing guards to get a true sense of the	
		flow of traffic. Pay them a 'focus-group' fee for their	
		time & opinions. These people spend a lot of time	
		trying to keep intersections safe. They see	
		challenges drivers, cyclists & pedestrians face.	
		Experienced CSAs can offer valuable insights into challenges & benefits. People on the frontline like	
		this see day-to-day & can compare the before &	
151	Jan 10 2021 12:08 PM	after reality.	n/a
	Jan 10 2021 12:02 PM	Reduction in car use to address climate change.	n/a
132	Jan 10 2021 12.02 1 1VI	I'm not sure how you'd track it but it would be	.,,
		useful to know how many people changed their	
		transport plans from private car to transit or bike as	
153	Jan 10 2021 11:23 AM	result of the changes.	n/a
		•	

Respondents	Response Date	Responses	Tags
		Look at heaviest congestion areas to improve	
		traffic flow, look at different times of day and look	
		to improve traffic lights to allow better flow. Look at vulnerability of people trying to get out of their	
		parked car on Danforth, and the cyclists either	
		being hit or running into someone getting out of	
		their vehicle on the passenger side of a parked car.	
		I personally search for parking on a side street	
		because of this, making it more difficult to shop on	
154	Jan 10 2021 09:50 AM	the Danforth when I need to drive.	n/a
		While there may be lots of complaints about	
		vehicle congestion, as both a driver and biker, I	
		urge the city to continue to add safe bike lanes as you have done on the Dandorth. As a family, we	
		want to bike more but the Cory lacks safe bike	
		paths that allow us to use this as way to get around	
		vs as a short excursion to the ravines. We would	
		definitely bike much more if we weren't so worried	
		about safety because of a lack of dedicated bike	
155	Jan 10 2021 09:19 AM	lanes.	n/a
		1. Impact on amarganay reanance times	
		<ol> <li>Impact on emergency response times □</li> <li>Impact on travel time when subway closes and</li> </ol>	
		busses are needed on Line 2	
156	Jan 10 2021 08:47 AM	3. Snow removal of all lanes and sidewalks in winter	n/a
		Reducing traffic on the Danforth means more traffic	
		on the residential streets. It is impossible to social	
		distance on my own street because there are	
		always cars/trucks passing both ways. I appreciate	
		the effort to make the Danforth more user friendly, but it has been done to the detriment of the people	
157	Jan 10 2021 07:58 AM	that live in the community.	n/a
		it does seem, as usual with the council, that e-	
		bikes are never integrated into any planning,	
		except as something to discourage or exclude,	
4	L 00 0004 00 04 DM	which goes against green initiatives, and the safety	
158	Jan 09 2021 08:21 PM	of users local business satisfaction level□	n/a
159	Jan 09 2021 08:05 PM	residents satisfaction level	n/a
133	00.00 1 W	Toolaging dationagin lovel	11/ C
		you note congestion and I wonder if	
		ambience/smog from crawling traffic while siting on	
		sidewalk patio can be assessed I even wonder if	
400	Inn 00 0004 07:54 DM	pedestrians should walk between patio table and	
160	Jan 09 2021 07:54 PM	biccyle rather than between restaurant and diners	n/a

## Danforth Study - Community Meeting 3 Survey

Respondents	Response Date	Responses	Tags
161	Jan 09 2021 07:54 PM	Is the Danforth more liveable.	n/a
162	Jan 09 2021 06:05 PM	No	n/a
		How will you adjust data for covid? If not for covid,	
		foot traffic would have been much higher and	
163	Jan 09 2021 04:28 PM	restaurant patio frequency, for example.	n/a
		Perception of safety for cyclists. Mood	
164	Jan 09 2021 03:51 PM	enhancement too.	n/a
165	Jan 09 2021 03:06 PM	Extend study period past COVID disruptions	n/a
166	Jan 09 2021 01:59 PM	no	n/a
		Moniting cycle peak times and use. Safety data for	
167	Jan 09 2021 01:54 PM	pedestrians and cyclists : pre and post	n/a
		Driving on Danforth between Greenwood and	
		Broadview is now gridlock. Making a right or left	
		turn is dangerious due to bike lanes hidden behind	
		parked cars. I recommend moving bike lanes to	
	Jan 09 2021 01:30 PM	streets above below danforth.	n/a
169	Jan 09 2021 01:11 PM	Environmental impact (need more green space)	n/a
		Remove the parking along the Danforth. It is	
		dangerous due to reduced visibility for drivers. Also	
170	Jan 09 2021 12:24 PM	more art and planters would help.	n/a
		Include cyclist travel time if you are considering	
		motorist travel time. Both are humans, both should	
		be considered or disregard motorists travel time	
	Jan 09 2021 11:11 AM	entirely.	n/a
172	Jan 09 2021 09:51 AM	No	n/a

Respondents Response Date	Posnonsos	Tags
Respondents Response Date	Responses I ne picycle lanes are still quite unsare. I live at	rays
	Main and Danforth and I bike to and from work in	
	the downtown core every day. Biking from Main to	
	Broadview regularly, I almost always encounter a	
	car about to hit me, or a car parked in the bike lane	
	that forces me onto the vehicle lane where	
	drivers then get mad at me. I've been pushed onto	
	the sidewalk by cars making right hand turns. I've	
	had people swing passenger doors open, nearly	
	dooring me. And the scariest part is that they are	
	never remorseful or apologetic. They yell at cyclists	
	to get out of the way. I've also had an increasing	
	number of drivers roll down their windows to yell at	
	me to get off the road (while I'm in the bikelane)	
	and then drive away.□	
	There's also always cars parked directly outside	
	the Firkin, blocking the bike lane. I know without fail	
	that I will always have to reroute into the vehicle	
	lane when I get to the Firkin.□	
	There would to be better enforcement of drivers	
	There needs to be better enforcement of drivers	
	improperly using the bike lane for parking, opening	
	doors without checking for cyclists, and the generally threatening behaviour of some drivers.	
	There should also be larger, more solid barriers	
	between the vehicle and bike lanes similar to the	
	permanent, fixes flower boxes on Adelaide and	
<b>173</b> Jan 09 2021 09:12 AM	Richmond.	n/a
110 Gail 66 2621 66112 7 avi	Does it works in all seasons? Is at being monitors	11/ C4
<b>174</b> Jan 08 2021 11:13 PM	for repairs, jostling of equipment?	n/a
	Congestion in bike lanes - is there any? As a new,	
	cautious cyclist, I like to take my time and	
	sometimes it's hard for others to pass me when	
<b>175</b> Jan 08 2021 07:12 PM	things get twisty/narrow	n/a
	Accessibility for those with disabilities such as	
<b>176</b> Jan 08 2021 06:39 PM	mobility devices or visual impairment	n/a
<b>177</b> Jan 08 2021 04:31 PM	No	n/a
	I would love to see visible bike counters to see for	
	myself but also allow others to see how many	
<b>178</b> Jan 08 2021 02:35 PM	people are using the bike lanes.	n/a
<b>179</b> Jan 08 2021 02:30 PM	No	n/a
	Safety should include bicycle safety - accidents,	
	collision data etc. Between bikes and cars, bikes	
	and pedestrians, bikes and intimate objects, bikes	
<b>180</b> Jan 08 2021 01:54 PM	and other bikes.	n/a

Respondents	Response Date	Responses	Tags
		Further evaluation of bike speeds impacting	
		pedestrians and bicyclists attention to stop	
181	Jan 08 2021 11:41 AM	signs/lights.	n/a
		How do we evaluate green space? We know that	
		engaging with green space provides mental health	
		benefits, and the aesthetic benefits could entice	
		more people to come to the Danforth but I don't	
		see that component addressed in the evaluation.	
		Maybe an index of happiness? Maybe a simple	
		question of whether or not people noticed or saw	
182	Jan 08 2021 11:31 AM	value in green space?	n/a
183	Jan 08 2021 10:22 AM	Emergency vehicle impacts	n/a
		talk to people, take us out for a stroll, collision	
184	Jan 08 2021 09:10 AM	data/near miss not enough at intersections.	n/a
		Number of bikes on lanes. Crime rates (more	
185	Jan 07 2021 08:55 PM	people out).	n/a
		Take a look at the number of accidents that have	
		increased. Ask store owners for sales data. I	
		personaly now stop going to stores on yhe danforth	
		if there is an alternative option. I hate coming to the	
		danforth. The only people benefitting are cyclists	.
186	Jan 07 2021 05:36 PM	(for 6 months in the year)	n/a
		Yes, car terrific flow also whether the community	
187	Jan 07 2021 02:12 PM	actually wants this	n/a
		Explore patio options onto some side streets where	
400	In 07 0004 40:04 DM	business locations are close to the corner of the	
	Jan 07 2021 12:01 PM	Danforth.	n/a
189	Jan 07 2021 11:48 AM	No	n/a
		Number of vehicles using residential streets to	
400	Jan 07 2021 11:37 AM	bypass the Danforth (eg: to get to Broadview)	n/a
	Jan 07 2021 11:37 AM	because of lane restrictions (eg: Hampton Ave)	n/a n/a
191	Jan 07 2021 11.20 AN	too many cars on the road	II/a
		I think accessibility needs to be looked at more. I live the patios but a few restaurants have used so	
		much of the sidewalk along with curbside that there	
		was barely room to walk by. Very difficult for	
		mobility devices and impossible to follow physical	
192	Jan 07 2021 07:57 AM	distancing.	n/a
	Jan 07 2021 07:07 AM	No	n/a
193	CALL OF ZOZ LOZ.OO AIVI	The above is fine but there in no transparency in	11/4
194	Jan 07 2021 12:53 AM	the data	n/a
137	54.1.07 2021 12.00 / NVI	ino data	. I/ G

Respondents	Response Date	Responses	Tags
		It's hard to evaluate traffic patterns during covid.	
		Danforth isn't congested now but could be	
		significantly congested when people return to work	
195	Jan 06 2021 11:01 PM	and lanes reduced. Suggest re-assessing then	n/a
		Pedestrian traffic accidents should be included	
		under safety, pedestrian crossing at intermediate	
400	I 00 0004 00-40 DM	areas of the road (ie not at defined crosswalks),	/ -
	Jan 06 2021 08:40 PM	noise levels (traffic calming results),	n/a
197	Jan 06 2021 08:16 PM	Nove signage to help falls know that padactrians	n/a
		More signage to help folks know that pedestrians, bicycles and cars are sharing the streetscape.	
		Also, electrical bikes that look like motorcycles	
198	Jan 06 2021 04:22 PM	should have to be in the car lane.	n/a
	Jan 06 2021 03:44 PM	Business prosperity	n/a
100	0011 00 2021 00:111 W	I love the bike lanes, but also find that it's often	III/G
		slow to cycle on them because some riders move	
		very slowly on them, and there are few areas that	
		are wide of safe enough to pass, which may impact	
200	Jan 06 2021 01:59 PM	the rider count.	n/a
		Safety of pedestrians: Only thing I've noticed as a	
		pedestrian crossing the street was it was a little	
		more tricky having now to look for car traffic, plus	
201	Jan 06 2021 01:30 PM	bikers traffic, and cars trying to park.	n/a
		The bike lanes are not the best design. blind spots	
		when turning right (e.g., ellerbeck). businesses	
		have not seen any supposed improvement due to	
		the bike lanes. Traffic is a nightmare as we are	
202	Jan 06 2021 01:19 PM	now down to one lane in many areas so if someone wants to turn left, it stops traffic.	n/a
	Jan 06 2021 12:06 PM	No	n/a
200	0411 00 2021 12:00 1 W	Love, love, love this project. Cycled several times a	II/G
		day from Greenwood to the west end and I have	
		never felt safer. The patios and night life, even	
204	Jan 06 2021 11:11 AM	during covid, were very authentic.	n/a
205	Jan 06 2021 10:55 AM	Accessibility for people with disabilities	n/a
		We should take into consideration both the	
		children, elderly, and disabled. They all take longer	
		crossing the street, and there are times the	
		children cannot even be seen to by motorists or	
	Jan 06 2021 09:52 AM	bicyclists.	n/a
207	Jan 06 2021 09:09 AM	Air quality measurements.	n/a

Respondents	Response Date	Responses	Tags
		how so much parking has been eliminated, bad for	Ĭ
		businesses□	
		Congestion on the Danforth is horrible!	
		only one lane makes no sense for the main east	,
208	Jan 06 2021 01:16 AM	west thrufair.	n/a
		Emergency vehicle accessis there enough space	
000	I 00 0004 40 E4 AM	for "civilian" vehicles to get out of the way without	1-
	Jan 06 2021 12:51 AM	harming cyclists?	n/a
210	Jan 06 2021 12:00 AM	More frequent and safe street crossing	n/a
		I would like to see if the changes had any impact	
		on the side streets related to the following: safety,	
		congestion / traffic flow, parking availability. Note: I	
		live on Marlow Ave and since the changes were	
		made I have seen (perceived) increase in the	
		number of vehicles travelling down the street.	
		There has also been an increase of cars travelling	
		the wrong way (Marlow is a one-way street). This	
		may be a result of an increase in delivery vehicles	
211	Jan 05 2021 10:41 PM	and construction vehicles due to COVID.	n/a
		Pedestrian and vehicle counts should note where	
		possible who is walking and cycling along Danforth	
		compared to before. The experience of safety	
		walking and riding a bike is different by age and	
242	Jan 05 2021 10:26 PM	gender, and should seek to provide a safe travel	n/o
212	Jan 05 2021 10:26 PW	environment for all.	n/a
212	Jan 05 2021 09:15 PM	improving parking on side streets for residents by allowing parking pads for non electric vehicles	n/a
213	Jan 05 2021 09.15 FW	Winter snow clearing activities. Where is all the	II/a
214	Jan 05 2021 09:13 PM	snow gong to go.	n/a
217	0011 00 2021 00.10 1 W	may change after pandemic ?increased car	II/G
215	Jan 05 2021 08:03 PM	volumes	n/a
	Jan 05 2021 07:07 PM	Tupe of collision and damage or injury.	n/a
		Are you tracking accidents of all types? Bicycle	
		speeds are routinely excessive and disregard	
		pedestrians who are now running a gauntlet of	
		single car traffic and speeding bicycles on both	
		sides. Bicycle traffic is completely uncontrolled and	
		unmonitored. The bicycle lanes are dark and	
		difficult to see oncoming traffic. □	
		How do you capture opinions and comments of	,
217	Jan 05 2021 06:59 PM	those who now avoid the confusion zone?	n/a

Respondents	Response Date	Responses	Tags
		I wish planner or local counselor get experience to drive between Coxwell to Daws Road. its really painful, spending everyday 20 mints extra for just 1.5km. You guys are punishing driveers all day	
218	Jan 05 2021 06:27 PM	long.	n/a
219	Jan 05 2021 06:13 PM	TTC count volume - pedestrians getting on/off along Danforth.	n/a
220	Jan 05 2021 05:50 PM	Scrap this waste of money and put the street back to what it was, there were no cnages needed.	n/a
221	Jan 05 2021 04:47 PM	cars are being totally disregarded here. in a steadily growing city we need to expand streets given more space to cars and flowing traffic and this project does exactly the opposite.	n/a
222	Jan 05 2021 04:45 PM	Noise. Makes a big difference to the pedestrian experience and whether we gravitate to spending time on the street.	n/a
223	Jan 05 2021 03:46 PM	no	n/a
224	Jan 05 2021 03:25 PM	TPS data for parking/moving violations in the corridor and the adjacent street network prior to and during the pilot.	n/a
	Jan 05 2021 03:18 PM	Put the bikes on the side streets keep priority on Danforth for cars.   We want want cars on the main thoroughfares not pushing them on residential streets. Vice versa for bikes.   Pushing cars off the main streets is STUPID and DANGEROUS	n/a
226	Jan 05 2021 03:01 PM	No	n/a
227	Jan 05 2021 02:55 PM	Customer entry data - eg, how many people are entering the stores.	n/a
228	Jan 05 2021 02:29 PM	Impact on those with mobility problems - e.g. how far will they have to walk from available parking to their destination? Has any thought been given to designated accessible parking spots per block?	n/a
229	Jan 05 2021 01:02 PM	I can't think of any	n/a
230	Jan 05 2021 12:47 PM	You have omitted elderly and disable people from the evaluation completely.	n/a

Respondents	Response Date	Responses	Tags
231	Jan 05 2021 12:46 PM	Emergency vehicles have a hard time getting through (how long before the city gets sued because the ambulance or fire truck could not get to destination on time?, the majority of cyclists do not use the bike to go to work, they just want to have a bike ride (THEY DO NOT RESPECT THE RULES OF THE ROAD, THEY THINK THEY HAVE RIGHT OF WAY ALL THE TIME) they could in a much safer way have their bike ride in the parks. this pilot project is causing more congestion, more carbon monoxide more chaos.	n/a
	Jan 05 2021 11:58 AM	as a driver and a pedestrian, I observe numerous drivers running red lights every day. although this is not specifically connected to the re-design, i would like to see more red cameras installed to monitor the safety at intersections	n/a
233	Jan 05 2021 11:01 AM	This list is missing the sociocultural benefits associated with a genuine effort at a complete streets project. Public perception/support isn't as useful a criteria as an actual assessment of the social and cultural impacts a project like this can produce.	n/a
234	Jan 05 2021 10:58 AM	you seem to have covered it all □	n/a
235	Jan 05 2021 10:35 AM	Economic Impact: Of community as a whole, residential and business. Positive and negative affects to homes, schools (increased traffic coming and going including, but not exclusively, the count volumes). Increased community policing and community outreach, involvement etc.	n/a

Respondents	Response Date	Responses	Tags
236	Jan 05 2021 10:33 AM	1. Provide traffic data from past 5 years to 2019. How has it increased, changed? Data from 2020 is only relevant if we live in a pandemic. 2. Get feedback from people who visit the Danforth (so may not be on your mailing lists?). You may have to actually wait until the pandemic is in the past. 3. I think you should measure how you are actually listening to the community, because I do not believe you are. You have a political agenda. Do more individualized surveys such as: consideration of alternate routes for bike lanes and do a survey.  4. The Danforth is home and a neighbourhood for many of us. Please explain how you can develop it into a dense corridor and maintain it as a neighbourhood? How can you fit all the growth bikes, cars and pedestrians with the same concrete square footage? So we need to see these numbers because outside of COVID, the Danforth is already pretty busy and you seem to want to cram more into an already full area.	n/a
237	Jan 05 2021 10:26 AM	You do not evaluate the reason why a person might need to or have to use a vehicle. You believe you can remove this need by adding bike lanes and creating dangerous pedestrian pathways	n/a
238	Jan 05 2021 10:02 AM	No. I just hope there's honesty in reporting the measures. Not sure I have confidence that the truth will be reported. The agenda here is to support cycling, not cars, vs harmony between the 2.	n/a
239	Jan 05 2021 09:50 AM	Impact to adjacent street network is important, as where I live has during the time I have lived here, become more of a secondary arterial commuter route to downtown than a residential street. My husband often jokes that its time to get out and toss that brightly colored giant beach ball back and forth across the street to put some fear into those drivers And how come all the parking is on our side of the street and never on the north side of the street? But that's not technically the project	n/a

Respondents Respon	se Date	Responses	Tags
		Put it back the way it was. The road is too narrow	
		for your plans to work. A driver opened his door from a parked position while exiting and blocked	
<b>240</b> Jan 05 2	2021 09:07 AM	traffic while he ambled across the street. The opened door extended into the traffic lane way.	n/a
		evaluate the fact that the Danforth is very busy and a one way in either direction if frustrating for drivers	
		and more so for emergency vehicles - drivers have no where to go when emergency vehicles are	
<b>241</b> Jan 05 2	2021 08:25 AM	approaching.	n/a
<b>242</b> Jan 05 2	2021 07:09 AM	Pollution/ exhaust level reduction	n/a
242 lon 05 0	2021 01:03 AM	City bylaw protection of Danforth building character from new condofication and chain stores.	n/a
<b>243</b> Jan 05 2	2021 01.03 AW	Observations of winter maintenance: snow	II/a
		removal; keeping planters correctly positioned	
		(reposition if pushed askew/knocked into cycle	
<b>244</b> Jan 05 2	2021 12:34 AM	path)	n/a
		The problem is that because Danforth Ave is a major E-W artery, people from as far away as	
		Oshawa and Oakville are probably impacted by	
		what happens to it as much as those living in close	
		proximity to the street. For example, I live in	
		Etobicoke but I only come into Toronto when	
		necessary because traffic planners have effectively discouraged the use of cars. I prefer shopping,	
		dining, etc. in Mississauga. My neighbors do	
		likewise. However, our opinions are rarely sought	
	2021 12:32 AM	for central Toronto issues.	n/a
<b>246</b> Jan 05 2	2021 12:09 AM	No	n/a
		On Broadview added to car congestion already	
		created by streetcars trying to get into Broadview	
		station. Left lane blocked due to backed up	
		streetcars at Briadview and Danforth and left curb	
		lane blocked due to CafeTo. What is worse, the	
		patio seating beside Off The Hook and Dutchpot restos were rarely used. Added substantial traffic	
<b>247</b> Jan 04 2	2021 11:37 PM	congestion for no logical reason. Very frustrating.	n/a
	2021 11:09 PM	No	n/a
<b>249</b> Jan 04 2	2021 10:52 PM	no	n/a

Respondents	Response Date	Responses	Tags
		The sidewalk is a mess of cement tree surrounds,	
		plant pots, bins , poles/interruptions so in this	
		climate no way to be 6 ft apart. It's a danger in-	
	Jan 04 2021 10:22 PM	terms of tripping over things	n/a
	Jan 04 2021 10:06 PM	No	n/a
252	Jan 04 2021 10:02 PM	No	n/a
		subway ridership.	
		Economic impact data needs to be qualified by	
	Jan 04 2021 09:55 PM	Covid lock-down regulations	n/a
254	Jan 04 2021 09:26 PM	No	n/a
		All data collected now is pretty much meaningless	,
255	Jan 04 2021 09:24 PM	because of COVID-19 impacts.	n/a
0.00		2020 was an atypical year (at least, I hope it was).	,
	Jan 04 2021 09:11 PM	Can the evaluation not continue for longer?	n/a
257	Jan 04 2021 08:40 PM	No	n/a
		I think you would need to take into account that the	
050	I 04 2024 00:24 DM	project was done during a pandemic so spending	/
258	Jan 04 2021 08:31 PM	comparisons would be skewed.	n/a
		How is it affecting driving behaviours - are the busy	
250	Jan 04 2021 08:27 PM	time busier? Environmental impacts is also	n/a
259	Jan 04 2021 00.21 FW	important  Dinor behaviour. De people really want to be	11/4
		Diner behaviour. Do people really want to be seated on the road beside the cyclist lane and	
		closer to vehicle exhausts. Where do people sit if	
260	Jan 04 2021 08:25 PM	given a choice?	n/a
	Jan 04 2021 08:10 PM	N/A	n/a
201	0411 0 1 202 1 00.10 1 101	Traffic congestion - the pandemic has greatly	π,α
		reduced traffic - need to have this continue to see	
262	Jan 04 2021 08:09 PM	post pandemic affects.	n/a
	Jan 04 2021 07:57 PM	Building capacity needs to increase considerably	n/a
	Jan 04 2021 07:55 PM	Environmental impact (I.e. green space addition)	n/a
		This is not a suggestion for another evaluation	
		criteria but just a comment: the measures you are	
		going to collect (traffic count, travel time etc.) will	
		be skewed because of Covid. By all means, go	
		ahead and measure these things, but also consider	
		remeasuring them in 2022 or whenever things have	
265	Jan 04 2021 07:34 PM	returned to normal.	n/a
		- interviewing business owners on the Danforth; as	
		much as I love the bike lanes, I would hate for	
	Jan 04 2021 07:29 PM	them to kill businesses.	n/a
267	Jan 04 2021 07:24 PM	no	n/a
		a comparison with alternate transit, i.e. subway,	
		with motor vehicle transit time.	
268	Jan 04 2021 07:24 PM	the car should no longer be "king"	n/a

Respondents	Response Date	Responses	Tags
	Jan 04 2021 07:21 PM	Bike accidents	n/a
270	Jan 04 2021 07:15 PM	Speak to business owners.	n/a
		clearly outline peoples driveways on streets like	
		Jackman so people don't park there, with visible	
		signs and warnings. (Like paint on the curb where	
271	Jan 04 2021 07:11 PM	the driveway is.)	n/a
272	Jan 04 2021 07:08 PM	Please make bike lanes permanent	n/a
		In the count volumes consider how reduced the	
		cycling traffic is during winter months. I have been	
		on many streets with new bikes lanes with zero	
		cyclists and traffic jams because the extra space	
		for cars has been converted to bike lanes that are	
	Jan 04 2021 07:02 PM	empty. It is extremely frustrating.	n/a
274	Jan 04 2021 06:50 PM	resident surveys	n/a
		Providing enough parking to support local	
	Jan 04 2021 06:40 PM	businesses from beyond walking distance.	n/a
276	Jan 04 2021 06:38 PM	Pedestrian safety	n/a
		Visual pollution/overstimulation of senses	
	Jan 04 2021 06:34 PM	impacting safety	n/a
278	Jan 04 2021 06:26 PM	Had to get used to it as a driver but still liked it.	n/a
		When I bicycle, I find that the bike lane is often	
		used by cars when they want to stop. sometimes it	
		is to drop off or pick up passengers, sometimes it	
		is to jump out to a store. This happens even when	
		there is a parking spot a few steps away. SO I	
		suggest a survey of bicyclists who use the lane,	
		not just counting our numbers. That survey should	
		ask about how often the lane is blocked. AND, ask	
270	Jan 04 2021 06:22 PM	how often cyclists find that ebikes are on the path, when they should not be.	n/a
213	Jan 04 2021 00.22 FW	Words written on street for right hand turns, "WAIT	II/a
		FOR CYCLISTS'. Saw too many people right turn	
280	Jan 04 2021 06:18 PM	into cyclists.	n/a
200	0411 0 1 202 1 00.10 1 W	Don't listen to impatient drivers. This is much	TI/G
		calmer and if they're in such a rush, many of them	
281	Jan 04 2021 05:58 PM	could take the subway.	n/a
		Evaluate traffic signal lights, current timing used	
		and if improvements needed, or might be tested.	
		Broadview Danforth intersection always seems	
282	Jan 04 2021 05:56 PM	problematic	n/a
	Jan 04 2021 05:54 PM	No.	n/a
		Parking has become of course sacrificed and is	
284	Jan 04 2021 05:50 PM	now a very big problem!	n/a

Respondents	Response Date	Responses	Tags
		Accessibility needs especially Wheel Trans and the	
205	I 04 0004 05 40 DM	elderly - also cars avoiding area so local	1
285	Jan 04 2021 05:48 PM	businesses suffer I think more consideration of drivers should be	n/a
286	Jan 04 2021 05:43 PM	taken into account.	n/a
	Jan 04 2021 05:41 PM	I think more off-street or underground parking would improve safety, reduce traffic congestion (you can figure out how to evaluate that!) and improve travel times, improve public perception and level of support (if we can get cars off the Danforth and out of sight), improve the economic impact and increase customer spending data, and would obviously reduce the demand for parking on the Danforth itself.	n/a
201	0411 0 1 202 1 00.11 1 111	It is hard to evaluate when there is so much	11/4
288	Jan 04 2021 05:37 PM	reduced traffic every way with many people working from home and trying not to be out and about.	n/a
280	Jan 04 2021 05:27 PM	Take the bike lanes out and put the Danforth back to the way it was - Traffic has doubled due to vehicles not being able to get through etc. Street was not wide enough to do this - maybe put your money back into subways underground and do a better job at listening to the people that were in the meeting - don't have people from other areas come in to promote your personal agenda. Also think about disabled people - it took a long time (since the 80s) to get them access and now you have taken it away	n/a
	Jan 04 2021 05:27 PM	Air quality and noise should be monitored as well.	n/a
	Jan 04 2021 05:18 PM	My one concern is the bike lane and interaction with vehicles that are turning. With the bike lanes, bikes zoom through intersections with side streets, despite the fact that they really should slow down and consider other vehicles. I must admit to being	
291	Jan 04 2021 00.10 PM	nervous both when I drive and when I ride my bike. Safety of vehicles being able to turn onto and out	n/a
292	Jan 04 2021 05:16 PM	of side streets with	n/a

Respondents	Response Date	Responses	Tags
Respondents	response Date	I don't really care about a cyclist count for the Danforth. It would have been better off to add cycling lanes on Mortimer than encourage cycling commuters to speed through a destination neighborhood and endanger families. The real gain from the pilot is in the beautification of the area and additional patio space for small businesses which can use all they help they can. In that regards, you should include patio seats or patio visitors in your Danforth Count volumes.   It doesn't make sense to me that you include travel time as a measure for improvement. It's way slower now because of these changes.	Idgs
293	Jan 04 2021 05:15 PM		n/a
		A way for people to report if they could not find parking and so left the area - e.g., an online survey with a simple link to it posted at all parking	
294	Jan 04 2021 05:13 PM	locations.	n/a
295	Jan 04 2021 05:08 PM	Would like to see if criteria is weighted, e.g., pedestrian and cyclist safety given more weight than travel time.	n/a
	Jan 04 2021 05:07 PM	patio usage. Dining feedback	n/a
	Jan 04 2021 05:07 PM	no	n/a
298	Jan 04 2021 05:06 PM	Emergency vehicle access.	n/a
	Jan 04 2021 05:05 PM	Get data from cops who should be handing out tickets to eBike riders in the bike lanes; get data from emergency services about how they manoeuvre around cars that cannot pull over (because there are parked cars, cyclists and patios preventing them from doing so); ask drivers how they negotiate a right hand side-street turn when there is a tall car blocking their view of the bike lane; interview pedestrians about cyclists who cycle too fast, ignore stop lights and don't signal.	n/a
	Jan 04 2021 05:04 PM	No	n/a
301	Jan 04 2021 05:03 PM	no	n/a
302	Jan 04 2021 05:03 PM	The project has already failed across many of the criteria cited.	n/a

Respondents	Response Date	Responses	Tags
, too join a on to	nooponoo Duto		I a g c
		Part of the benefit of street cafes is the experience	
		of sitting, enjoying the day. So in addition to	
		spending, measures of how many 'seat-hours' were	
303	Jan 04 2021 05:02 PM	experienced by visitors would be helpful.	n/a
		Perhaps at the peripheral of this data but important	
		is collecting data on how many families versus individuals are using the streetscape. For example,	
		individuals are using the streetscape. For example, individuals = short stay and less spending versus	
		larger families who tend to linger and perhaps	
304	Jan 04 2021 05:00 PM	spend more money and time.	n/a
		Covid case rate changes vs streets that were not	
		completed/enhanced, to estimate if it helped	
		reduce covid spread compared to if it hadn't been	
		upgraded. Business \$ changes vs streets that	
		were not completed/enhanced, to see if it's drawing	
		business from other neighborhoods (like Mount	
305	Jan 04 2021 04:58 PM	Pleasant village for example) (i realize this is difficult data to obtain)	n/a
303	Jan 04 2021 04.30 FW	the traffic lights between Pape and Coxwell are not	II/a
306	Jan 04 2021 04:54 PM	in synch	n/a
	04.1 0 1 202 1 0 110 1 1 111	Bike Share station use count perhaps?□	117 04
307	Jan 04 2021 04:54 PM		n/a
		Stop using people with vested interests to observe	
		in situation usage of the street, and look at different times and days. City Councillors, Store Owners,	
		City Engineers, etc. should back off and set-up a	
308	Jan 04 2021 04:48 PM	group of neighbours to look and observe.	n/a
	Jan 04 2021 04:47 PM	No	n/a
		Should study new traffic flows diverted to other	
		roads, eg. Mortimer Ave. This way you can	
		measure impact to other parts of the community	
310	Jan 04 2021 04:46 PM	and not just the pilot street Danforth.	n/a
		I'm concerned about the validity of data collected	
		during lock downs and/or restricted periods. I think	
311	Jan 04 2021 04:46 PM	the data collection should be postponed or reassessed after street activity returns to normal.	n/a
311	0411 0 1 202 1 07.70 1 W	Perhaps Danforth is too narrow for all that is trying	11/4
312	Jan 04 2021 04:45 PM	to be accomplished.	n/a
313	Jan 04 2021 04:44 PM	no	n/a
		Pedestian + vehicle incidents, cycle + vehicle	
314	Jan 04 2021 04:44 PM	incidents	n/a

Respondents	Response Date	Responses	Tags
rtoopondonto	Ttooponeo Dato		rago
		There were a LOT of near misses (perhaps actual	
		collisions?) between cars etc. turning onto or off	
315	Jan 04 2021 04:42 PM	Danforth and not seeing cyclists. It has to be safer.	n/a
316	Jan 04 2021 04:40 PM	Perception and/or feedback from cyclist.	n/a
317	Jan 04 2021 04:39 PM	no	n/a
		What do business owners think. They are the ones	
		attracting people to the area and give the	
		neighbourhood the character. The goals of the	
318	Jan 04 2021 04:37 PM	project do not incorporate their needs.	n/a
		I do not think there should be cycle lanes on	
		Danforth. Cyclist do not follow the rules of the road	
319	Jan 04 2021 04:36 PM	so they are putting everyone's safety in jeopardy.	n/a
320	Jan 04 2021 04:34 PM	Take all the sticks down. Add more parking spaces	n/a
		Difficult to compare economic data before and after	
321	Jan 04 2021 04:30 PM	because of COVID.	n/a
		Measurement of the "quality of life" (not just in	
		economic terms) on an urban street where many	
		different activities and modes of transportation co-	
322	Jan 04 2021 04:28 PM	exist. That is "the street life" of the Danforth	n/a
		I would like to keep with the old town village feel of	
		the community. Don't like the modern artwork. We	
		want to make this a unique destination, not a	
323	Jan 04 2021 04:28 PM	modern area.	n/a
		When there's a truck unloading at Danforth and	
		Woodbine, it blocks the turn lane southbound.	
004	1 04 0004 04 40 DM	Trucks should not be allowed to unload at this	,
	Jan 04 2021 04:19 PM	location. Go around the corner!	n/a
325	Jan 04 2021 04:18 PM	slower traffic would ensure safey	n/a
		Safety should include an evaluation of the effect of	
		cyclists travelling the wrong way down the cycle	
000	1 04 0004 04 40 DM	lanes, and methods that could be used to minimize	,
	Jan 04 2021 04:18 PM	it.	n/a
327	Jan 04 2021 04:17 PM	cycle dooring count	n/a
		I think you need to work on the crossings and	
		lights. Some are okay, some are too long (i.e.	
		carlaw & playter), that then builds up traffic on the	
200	Ion 04 2024 04:46 DM	Danforth needlessly, and also gets pedestrians	n/o
328	Jan 04 2021 04:16 PM	crossing out of sync.	n/a

Respondents	Response Date	Responses	Tags
		This was a gigantic waste of taxpayers' money.	
		The Danforth was wide enough as it was and could	
		accommodate heavy traffic and cyclists at the	
		same time. What has been created is a mess and	
		the other arterial roads are now picking up the	
		heavy traffic jams being crossed on Danforth	
329	Jan 04 2021 04:15 PM	Avenue	n/a
		Increased congestion stopping people from using	
		the danforth the new traffic problems stop people	
330	Jan 04 2021 04:14 PM	from going to the danforth	n/a
331	Jan 04 2021 04:13 PM	no	n/a
	Jan 04 2021 04:13 PM	no	n/a
	64.1 6 1 262 1 6 11 16 1 III	TTC usage at applicable stations - while	11/ 04
		biking/walking is helpful to access the Danforth, it	
		would be helpful to see if there's a correlation	
		between TTC usage and foot traffic to the area in a	
		time where most people are afraid to use the TTC.	
		Reduced parking may not be as helpful if most	
		people opt to access the Danforth via their	
333	Jan 04 2021 04:13 PM	personal vehicles rather than public transit.	n/a
	Jan 04 2021 04:13 PM	No	n/a
	Jan 04 2021 04:13 PM	Aesthetics!	n/a
000	0411 041 2021 04:10 1 W	Vacancy rate of businesses versus other similar	11/4
336	Jan 04 2021 04:11 PM	commercial strips	n/a
	04110112021011111111	Interviewing business owners would also be	117 04
337	Jan 04 2021 04:09 PM	important if not implied above.	n/a
		You need to look at the surrounding areas (i.e.	
		other main through ways) that are affected.	
338	Jan 04 2021 04:00 PM	Mortimer, Cosburn, Gerrard, Kingston Rd. etc.	n/a
		Customer visit counts per business before and	
		after implementation. Economic impact is	
		important as we would like to see successful	
		businesses. The weighting of the economic impact	
339	Jan 04 2021 03:50 PM	should be more than other effects.	n/a
		Yes. If it ain't broke don't fix it. Danforth was not	
340	Jan 04 2021 03:36 PM	broken before but it is now.	n/a
341	Jan 04 2021 03:29 PM	Speed on side streets	n/a
		Environmental impact (from encouraging more	
342	Jan 04 2021 03:25 PM	walking and cycling)	n/a
		Those of us who live in neighbourhood need to be	
		able to get out of the area and get to work	
		despite the city's hate of cars they do help	
343	Jan 04 2021 03:18 PM	generate the income that pays bureaucrat salaries	n/a
		1 7	

Respondents	Response Date	Responses	Tags
rtoopondento	Tree portee Butt	- Trooponoco	rugo
		I feel like many near miss collisions between	
		pedestrians and cyclists are not being counted.	
		How are these being captured? Have you directly	
		surveyed cyclists and pedestrian users about this?	
		Are you capturing emergency vehicle response	
344	Jan 04 2021 03:14 PM	times?	n/a
		impartial transparent camera counts □	
		impartial surveys of drivers, cyclists, business	
		owners and residents within a determined radius of	
345	Jan 04 2021 03:08 PM	Danforth	n/a
0.0		I would imagine it is hard to measure some of	,
		these because of the effect that covid measures	
		have on the stats. I can't think of any other	
346	Jan 04 2021 02:46 PM	measures to take into account.	n/a
		Making right hand turns onto a side street, makes	
		you go into the other lane. If a car is coming out of	
		the side street, you are blocked from making the	
347	Jan 04 2021 02:44 PM	turn.	n/a
		I recommend an assessment of impacts on	
		accessibility, particularly since the parking is no	
348	Jan 04 2021 01:59 PM	longer along the curb, for those with disabilities.	n/a
		Measure traffic volumes and speeds on parallel	
349	Jan 04 2021 12:51 PM	and adjacent streets	n/a
		- changes in # of tickets given for blocking bike	
		lanes□	
		- injury/death toll for cyclists, e-bike users,	
		pedestrians and other vulnerable road/sidewalk	
350	Jan 04 2021 12:18 PM	users	n/a
		Beyond total counts of users by transportation	
		mode, measuring use by seniors, children and	
		youth, disabled people, tenants without cars in the	
351	Jan 04 2021 11:48 AM	greater Danforth area, etc etc	n/a
		Listen to your constituents!!! The Cycle committees	
		have gotten way too strong-there needs to be	
352	Jan 04 2021 10:49 AM	mediation.	n/a
		Criteria: Diversity□	
		Measures: Proactive efforts to make the area	
		welcoming to varied demographic groups (age,	
353	Jan 04 2021 10:33 AM	ethno-cultural affiliation, race, sexuality, etc.)	n/a
354	Jan 04 2021 10:26 AM	Stop shutting down roads. Get rid of the bike lanes	n/a

Respondents	Response Date	Responses	Tags
		Need to review/revisit new turning lanes in some	
		locations. Pavement markings could be improved.	
	Jan 04 2021 10:11 AM	Travel time by car has definitely been impacted.	n/a
356	Jan 04 2021 09:52 AM	No	n/a
		A. Count the number of people crossing the street	
		at non-intersections to determine addition of cross-	
		walks to further increase safety.	
		B. Motor-vehicle count/travel time is incomplete metric. Subway provides alternative to motor-	
		vehicle access. Possibly count people enter/exit	
357	Jan 04 2021 09:41 AM	subways, and compare to volumes back in 2018.	n/a
	0411011202110011171111	Why is Safety only one category? All of the other	11704
		categories are vehicle-centric. Safety of non-	
		vehicle traffic is much too important to be lumped	
358	Jan 04 2021 09:03 AM	into one category.	n/a
		The intersection of Danforth and Broadview is still	
		over crowded and treacherous - for cars, bikes and	
359	Jan 04 2021 08:10 AM	people.	n/a
		Air quality analysis, measuring pollutants such as	
		ozone, nitrogen oxides, and volatile organic	
		compounds. Ideally there would be a baseline from	
		before the pilot - not sure if one exists - but a comparable street with no bike lanes/enhanced	
		pedestrian infrastructure could be used as a	
360	Jan 04 2021 07:11 AM	comparison.	n/a
		Measure air quality to see if there is reduced toxic	
361	Jan 04 2021 12:22 AM	gas emissions.	n/a
		use trucks, buses of all sizes to determine proper	
		lane changes, right/ left turns, streets HAVE TO BE	
		WIDE ENOUGH for EMS VECHICLES TO PASS	
362	Jan 03 2021 10:37 PM	AND HANDLE SAFELY.	n/a
	1 00 0004 40 40 DM	Fix the right turn setup.for the cycle track, it's	,
363	Jan 03 2021 10:16 PM	dangerous	n/a
264	Jan 03 2021 09:49 PM	Less bike lanes. For those with disabilities it is difficult to get out of your car into an active lane.	n/a
304	Jan 05 2021 09.49 FW	Economic impact is a tough metric to use given the	11/a
365	Jan 03 2021 09:24 PM	current Covid 19 situation.	n/a
303	53.1. 00 202 1 00.2 1 1 W	Remove all the bike lanes. Bicycles should NOT be	. ι, α
366	Jan 03 2021 09:17 PM	allowed on the streets.	n/a
		It will be extremely hard to evaluate during COVID	
367	Jan 03 2021 09:07 PM	lockdown. Consider extending the pilot.	n/a

Respondents	Response Date	Responses	Tags
rtoopondonto	Trooponeo Buto	Being it's a corridor with many store fronts, it has	lago
		become difficult for vendors to deliver product to	
		businesses. Also with bike lanes added, first	
		response has a difficult time getting through the	
368	Jan 03 2021 08:41 PM	congested areas to save people	n/a
		Traffic data will not be accurate, as we have	
		reduced traffic due to Covid, city council should not	
		consider making this project permanent until Covid	
		is mostly gone and people start working in their	
		offices again, so we can assess what congestion is	
369	Jan 03 2021 08:22 PM	like during rush hour	n/a
		Track data from taxi and ride share companies	
		regarding drop offs and pick ups. Providing space	,
370	Jan 03 2021 08:22 PM	for this to happen safely is important	n/a
		How about cancelling the project altogether. Leave	,
371	Jan 03 2021 08:20 PM	the danforth alone!	n/a
270	lon 02 2024 00:40 DM	The street is for cars not chairs and tables and	n/a
3/2	Jan 03 2021 08:18 PM	plants	n/a
		Regarding the safety aspect I believe this needs to consider all data available and specifically look into	
		new types of accidents (I.e. street crossing is	
		potentially more dangerous as pedestrians	
		squeeze through gaps between parked cars, e	
373	Jan 03 2021 08:16 PM	bikes and scooters on bike lanes, etc.)	n/a
0.0		Woodbine and Danforth is home to a Fire Station	,
		and an Ambulance station and is close to a major	
		hospital. Slowing traffic for these local responders	
		slows treatment and fire protection. Monitor speed	
		and distance for emergency vehicles this should	
374	Jan 03 2021 08:01 PM	be possible to obtain.	n/a
		Climate change mitigation and resiliency; support	
		of public health goals (active residents); number of	
375	Jan 03 2021 07:57 PM	induced bicycle trips	n/a
		I suggest you get rid of bike lanes that will only be	
		used for part of the year. Also 24 hr parking has	
		created havoc at rush hour. Removing two driving	
0=0	In 00 0004 07:55 DM	lanes during the rush has been the worst thing	
	Jan 03 2021 07:55 PM	down to the danforth	n/a
3//	Jan 03 2021 07:52 PM	No. It seems to be very comprehensive.  All needs to be assessed as trends - bike data will	n/a
270	lan 03 2024 07:52 DM		n/o
3/8	Jan 03 2021 07:52 PM	grow over time.	n/a
370	Jan 03 2021 07:46 PM	Air quality due to twice as much idling while waiting to move along.	n/a
3/3	Jan 03 202 1 07.40 FIVI	to move along.	11/4

Respondents	Response Date	Responses	Tags
rtoopondonto	rtooponee Buto	Survey residents not just by this survey□	rago
		Accessibility- people with mobility issues had	
380	Jan 03 2021 07:13 PM	trouble getting out of cars	n/a
381	Jan 03 2021 04:49 PM	Nothing I can think of	n/a
382	Jan 03 2021 01:29 PM	Increase beautification	n/a
		How many accidents there have been since the	
383	Jan 03 2021 11:43 AM	newest measures in place. I've witnessed many	n/a
384	Jan 03 2021 11:23 AM	Not sure how these will be measured.	n/a
385	Jan 03 2021 11:00 AM	only issue with economic impact would be the high rate on the Danforth in combination with the economic impact of COVID, therefore possibly seeing a higher number of store closures than in other areas.	n/a
386	Jan 03 2021 10:19 AM	No	n/a
387	Jan 03 2021 09:23 AM	Yes, my business was doing okay during the pandemic, until these bike lanes. People hate coming here from afar. I myself have stopped using a massage therapist on danforth because it is a stress to find parking.	n/a
388	Jan 03 2021 09:18 AM	No	n/a
389	Jan 03 2021 09:05 AM	Environmental impact ie. co2 emission reduction.	n/a
390	Jan 02 2021 10:37 PM	No, these criteria seem comprehensive	n/a
391	Jan 02 2021 10:36 PM	Pedestrian congestion	n/a
		carbon accounting and reduction in GHG	
392	Jan 02 2021 10:30 PM	emissions, if any	n/a
393	Jan 02 2021 10:29 PM	No	n/a
39 <i>4</i>	Jan 02 2021 10:04 PM	Perhaps actually involving the people who use the road and live in the area with a subcommittee group like that of second exits held for the TTC.   More collaboration and less bullying by BIA on businesses	n/a
004	0411 02 2021 10.011 W	Safety/ collision data must prioritize safety data for	11/4
395	Jan 02 2021 09:50 PM	pedestrians and cyclists.	n/a
	Jan 02 2021 09:31 PM	Reduction in car traffic, accidents and pollution	n/a
	Jan 02 2021 08:28 PM	Community building - does the street design highlight or symbolize the neighbourhoods on Danforth?	n/a
037	J J. 202   JJ. 20   141	Accessibility impact.	,α
398	Jan 02 2021 08:16 PM	Cyclist behaviour at intersections.	n/a
399	Jan 02 2021 08:01 PM	Yes asks questions to get a well rounded and non bias response	n/a
	Jan 02 2021 07:50 PM	More street questionaries with pedestrians and cyclists	n/a
401	Jan 02 2021 07:37 PM	Use curbs more for safer separation.	n/a

Respondents	Response Date	Responses	Tags
		Definition of safety. I've been biking and watched	
		patio furniture blow on to bike lanes. Very	
		dangerous and needs to be improved by business	
402	Jan 02 2021 07:05 PM	owners.	n/a
		Get rid of it, bikers do not follow the rules of the	
		road and in turn put them self in danger of getting	
		hit by a car. Also it has created so much more	
403	Jan 02 2021 06:06 PM	congestion in an already busy street	n/a
		Environmental impact - less pollution as people	
404	Jan 02 2021 03:00 PM	walk and cycle instead of using cars!	n/a
		How well this project links to other across the city	
		to create a network, also how the project effects	
405	Jan 02 2021 02:58 PM	the environment	n/a
		Remove the bike lanes they are not safe and	
406	Jan 02 2021 02:03 PM	bikers are now less visible then before	n/a
		Remove the god forbidden bike □	
	Jan 02 2021 12:44 PM	Lanes	n/a
408	Jan 02 2021 11:54 AM	No	n/a
		Share the results of the actual business owners	
		and people that use Danforth to commute. Can't	
	Jan 02 2021 11:38 AM	keep catering to cyclists only.	n/a
410	Jan 02 2021 11:37 AM	Remove the bike lanes	n/a
		While I fully support green transportation like	
		cycling, it would have been better to establish a	
		bike lane network connecting the danforth but on	
		side streets maybe one block north.	
		The bike lanes do not get used enough through the	
		winter to have them permanently on the Danforth.   There are far too many parking spaces, especially	
111	Jan 02 2021 10:36 AM	in areas with less retail development.	n/a
711	Jan 02 2021 10.30 AW	No bike lanes! Dangerous causing accidents	II/a
/12	Jan 02 2021 10:20 AM	already	n/a
	Jan 02 2021 10:20 AM	N/A	n/a
713	0411 02 2021 10.17 AW	Yes, count the number of bikes. There are hardly	II/a
414	Jan 02 2021 08:26 AM	any	n/a
	Jan 01 2021 07:45 PM	Travel times through this corridor by motorists.	n/a
713	Jan 01 2021 07.431 W	Study traffic movement once everyone is back to	II/a
		work. If the ttc subway has a closure, danforth ave	
		will be gridlocked. Additionally, with all the snow	
		you now have only 1 usable lane to drive on one of	
416	Jan 01 2021 07:17 PM	the busiest roads of eastern toronto.	n/a
		Impact on local businesses- maybe a survey with	., =-
417	Jan 01 2021 06:34 PM	owners	n/a
		· · · · · · · · · · · · · · · · · · ·	.,

Respondents	Response Date	Responses	Tags
Too portuonito	noo ponoo Duto	Making sure that safety includes bike accidents. □	1 4 9 0
		Some way to determine how many more people	
		cycled or cycled more often once the bike lanes	
418	Jan 01 2021 03:11 PM	were added	n/a
		Update the planters. They look dated. Also try to	
		find ways to encourage development. Too many	
		store fronts are seemingly abandoned (even before	
419	Jan 01 2021 01:17 PM	COVID) or are poorly maintained.	n/a
		Yeah, stop looking for votes from the cyclist losers	
		around town and listen to everybody in your	
420	Jan 01 2021 01:16 PM	community.	n/a
421	Jan 01 2021 11:45 AM	What do we do about decrepit storefronts.	n/a
		Experience of business owners. □	
422	Jan 01 2021 11:40 AM	Vacancy rate for businesses/retail spaces.	n/a
423	Dec 31 2020 03:42 PM	No	n/a
		Pls consider increase volume of pedestrian traffic	
		as more important consideration than impact on	
424	Dec 31 2020 02:36 PM	vehicles	n/a
		While traffic reduction on Danforth was obviously a	
		metric, the uptick of traffic to Gerrard and other	
		streets north of the danforth should be factored in.	
425	Dec 31 2020 02:25 PM	More trucks seem to be using Gerrard now	n/a
		Ask first responders, such as fire, paramedics and	
		police whether they were able to get through	
		severely reduced lanes to respond to incident.	
400	D 04 0000 40 44 DM	Motorists have no second lane to get out of way of	1-
426	Dec 31 2020 12:41 PM	emergency vehicles	n/a
407	Dag 04 0000 44.47 AM	Spillover of traffic and parking on to adjoining side	
	Dec 31 2020 11:17 AM	streets	n/a
	Dec 31 2020 10:08 AM	Return visits versus new visits	n/a
429	Dec 31 2020 08:53 AM	people's happiness?	n/a
		The bike lanes were quite narrow with some sharp	
420	Dec 31 2020 08:24 AM	turns, I would prefer it if the bike lanes were	n/a
430	Dec 31 2020 00.24 AW	straight on the outside of the patios.	II/a
		Full evaluation of the project cannot be completed	
		until the city is in a post covid reality. Traffic times	
		pre covid cannot be compared to the times during	
431	Dec 30 2020 09:18 PM	the pilot and reduced use during covid.	n/a
701	D00 00 2020 00.10 1 W	The phot and reduced doe during covid.	11/4

Respondents	Response Date	Responses	Tags
	Dec 30 2020 08:32 PM	We need to create more space for people to enjoy the neighbourhood through public squares. Those little park cats are always empty and it's distressing that planners keep putting them in. Thank of Barcelona style squares where people can sit at a restaurant table, Or on a bench or watch kids on the playground. You have to give people reasons to congregate. The park at Sturgis dead zones because there is no people watching, nothing like stores or restaurants to draw people. And if folks	n/a
	Dec 30 2020 08.32 PM	want nature they will go to a real park.  None, this is very thorough.	n/a
	Dec 30 2020 06:12 PM	Temperature during summer. The scientific literature shows that green spaces and increased greens (planters, trees, parks, etc) reduce the urban heat island effect, which is an important predictor of air quality. It would be great to measure the environmental impacts of the current greenspaces on the Danforth, in order to potentially plan to add more.	n/a
		Emergency vehicle response time (a few spots that may make it difficult for vehicles to pull over to	
	Dec 30 2020 05:50 PM  Dec 30 2020 05:45 PM	make way for emergency vehicles)  Impact on public transit use i.e. the subway. *Note: the pandemic may have interfered with the prospect of harvesting any relevant data in this regard.	n/a n/a
437	Dec 30 2020 05:29 PM	Travel time much slower along Danforth; NO policing of bike lanes/bike trafficas a result bike riders dis obey traffic rules constantly (ie. running through intersections); cars park illegally much more than previously making turning more difficult;	n/a
//20	Dec 30 2020 05:22 PM	more bikeshare□	n/a
	Dec 30 2020 04:59 PM	who asked for the goals of the project and was that a unanimous decision of the people in our ward and why is their not a consensus on this type of change	n/a

Respondents	Response Date	Responses	Tags
		I think it is important to weigh these criteria. For	
		example I know that the economic impact is a	
		criteria to consider, but I feel that the safety issue is	
		paramount for me. I cannot believe that we still	
		have the number of deaths of pedestrians and	
		cyclists in this city. It is completely unacceptable.	
		For this reason I would think that safety and the	
		perception and experiences of the most vulnerable	
		users (pedestrians and cyclists) should be given	
440	Dec 30 2020 04:19 PM	greater weight than other criteria.	n/a
	D 000000000000000000000000000000000000	Degree to which this normalises climate friendly	,
441	Dec 30 2020 04:09 PM	transportation attitudes and behaviours.	n/a
		Impact on cycling behaviour - e.g. does it help	
4.10	D 00 0000 04 00 B14	increase year-round cycling? Increase of children	
442	Dec 30 2020 04:02 PM	and families cycling? etc.	n/a
440	D 00 0000 00 E4 DM	? I think the Bollards should be BRIGHT colour -	/ -
443	Dec 30 2020 03:54 PM	NOT white	n/a
		Pictures of the Danforth between Donlands and	
		Greenwood of "before" and " after" the city	
111	Dec 30 2020 03:48 PM	improvements to study if the business owners are	n/a
444	Dec 30 2020 03.46 PW	participating or just ignoring the whole effort.  Ease to access businesses (i.e. less parking, more	II/a
		traffic congestion due to one lane driving, more	
		crowded to walk along due to extended patios,	
445	Dec 30 2020 02:13 PM	more cars parking on side streets, etc)	n/a
440	D00 00 2020 02.10 1 W	Feel that potential collisions between cyclists &	11/4
446	Dec 30 2020 01:59 PM	pedestrians is being overlooked.	n/a
		count the ratio of cars to bikes at various times of	,
447	Dec 30 2020 01:15 PM	the day and year and act accordingly	n/a
	Dec 30 2020 01:13 PM	convivial environment	n/a
	Dec 30 2020 12:50 PM	Not at this time	n/a
		Remove the new configuration you have killed the	- 11 - 1
450	Dec 30 2020 12:27 PM	Danforth	n/a
		Quality of experience for frequent pedestrians	
451	Dec 30 2020 11:42 AM	along Danforth	n/a
		Take a drive up and down as I do every day, this is	
		a common sense concept, the danforth has traffic	
		all day till the evening. Parallel parking is	
		horrendous the chances of hitting the drivers side	
		door while leaving your vehicle has gone up by a	
		10 fold, or being hit by a vehicle while trying to	
		enter your parked vehicle on the danforth is very	
		high, and also cyclists are in danger as well	
452	Dec 30 2020 11:32 AM	especially when vehicles need to make a right turn.	n/a

	Response Date	Responses	Tags
453	Dec 30 2020 09:50 AM	Just remove the tables out of streets. Thank you.	n/a
		I saw so many accidents with people tripping over new almost invisible curbs placed on the street. It was really hard to cycle with the planters and tables on the street. The bike lanes should be straight.   Planters and tables should not be on the street.	
454	Dec 30 2020 08:01 AM	It was too much like an obstacle coarse with all the random things all over the street. □  The tile mosaics and the paint only look good for a	n/a
	Dec 30 2020 08.01 AM	few days. They are slippery.  Quality of life impact to the residents of the area.  For example, it is very difficult to get to my doctors' offices now. Have to orbit forever to find parking and then when I do getting in and out of the car is harrowing possibility of getting hit by cars on one side and cyclists on the other!	n/a
	Dec 29 2020 04:37 PM	Equity considerations - are more vulnerable or low-income people able to access Danforth safely because they are not at risk of being hurt cycling or walking?	n/a
457	Dec 29 2020 03:07 PM	As a local resident who used to shop frequently at the stores I now completely avoid the area unless I am picking up one small bag of groceries. You are taking your life in your hands to park near any of the new bike lanes and I don't know how people with children are able to get them safely in and out of car seats. I also walk up there several times a day but for larger purchases or in winter I will be going elsewhere. I don't see tat many cyclists stopping and shoppping - if any at all. Not sure this supports our local small businesses	n/a

Respondents	Response Date	Responses	Tags
respondents	ncoponise bate	Trees portises	rags
		I am concerned that drivers, who are more	
		numerous, will discourage and criticize the	
		beautiful efforts the city has made, and these	
		improvements will be withdrawn. Please keep in	
		mind that an aging population overall, and young	
		families in the neighbourhood, rely on the Danforth	
		business district every day for shopping,	
		entertainment and restaurants. We travel by foot	
		and by bicycle or stroller, and we spend almost all	
		our discretionary income on the Danforth. I guess	
		I'm asking you to weight your evaluation on the	
		needs of the surrounding community, rather than	
		on the more numerous drivers who use the	
		Danforth primarily as an east-west freeway through	
		the city. Your project has VASTLY IMPROVED our	
		safety, our sense of security, our community spirit,	
		[recently flagging after the shootings], our pride in	
		our neighbourhood. I urge you to make these	
		changes permanent. I know you must conduct a	
		fair evaluation, and listen to all sides, including the	
		drivers and commuters and business owners. I	
		guess I'm just asking you to listen to the rest of us	
		too. Happy people don't complete evaluations as	
		often as grumpy people. Believe me, we are out	
450	D 00 0000 40 EE DM	here.	
458	Dec 29 2020 12:55 PM		n/a
450 [	Dan 20 2020 42:44 DM	ask non car people □	2/2
459	Dec 29 2020 12:14 PM	It's just mute that the City still agustes mater vahials	n/a
		It's just nuts that the City still equates motor vehicle	
		drive time with considerations like personal safety,	
		climate change mitigation, and beautification elements. They should not be weighed against	
		each other equally; it's time Toronto drags	
		Transportation Services into the 21st-century and	
		leaves the '50s mentality behind (and I say that as	
		someone who primarily drives a car through the	
460	Dec 29 2020 11:59 AM	Danforth).	n/a
	Dec 29 2020 11:48 AM	Survey targetting local business owners	n/a
	Dec 29 2020 11:15 AM	nope	n/a
		Due to COVID economic impact comparison might	
463 [	Dec 29 2020 10:46 AM	be challenging.	n/a
	Dec 29 2020 09:57 AM	No other suggestions	n/a

Respondents	Response Date	Responses	Tags
rtoopondonto	rtooponee Duto	The one major issue with constructing bike paths in	rago
		this manner is that pedestrians often walk into the	
		bike lane without checking it. This can be quite	
		dangerous for cyclists. Creating visual cues or	
		something to limit these interactions would be	
465	Dec 29 2020 09:25 AM	helpful.	n/a
466	Dec 29 2020 09:21 AM	Air quality and noise	n/a
		-Travel time for cyclists as compared to previously	
		required side street routes to destinations	
	D 00 0000 40 00 DM	-Surveys asking about anxiety experienced by	
467	Dec 28 2020 12:06 PM	cyclists relative to before the cycle tracks	n/a
		I think there needs to be assessment now in	
		support of making it safer during Covid, but also	
		once people are back to regular routines. E.g. Now	
		it is great for people to be able to take bike instead of transit for local trips and those in essential	
		services, but I also think there will be a significant	
		increase in cycling for those in office jobs once	
468	Dec 27 2020 11:43 AM	they return.	n/a
400	D00 27 2020 11.10 7 W	What consideration was made for Emergency	TI/ CI
		vehicles to get through since there is no lane to	
469	Dec 26 2020 10:25 AM	allow them to get by.	n/a
	Dec 24 2020 12:36 PM	no.	n/a
		Need to evaluate traffic volume and speeds on	
		adjacent streets. I have noticed increases to both,	
		with motorists now using Browning, Fulton to	
		bypass the Danforth due to lane restrictions and	
471	Dec 24 2020 11:38 AM	increased travel times on the Danforth.	n/a
		No. A total waste of tax payers money. The result	
		spoke for itself. No one enjoy this new change.	
		Please remove the parking lane and put 2 driving	
	Dec 20 2020 07:56 PM	lanes back on Danforth.	n/a
473	Dec 20 2020 06:34 PM	No	n/a
		Public complaints received by city re potential	
		conflict between cyclists, pedestrians & drivers	
		post-transformation. From what I observed, it was	
		a bit confusing re where/how to park & where to	
474	Dec 19 2020 10:02 PM	pay. Need clear instructions/signage to mitigate	n/a
4/4	DEC 18 2020 10.02 PM	future confusion, stress & conflict, Physical accessibility considerations / Ability to	11/4
		support, enhance, and sustain local businesses /	
		Emphasis on cultural diversity / Effects on	
475	Dec 19 2020 02:21 PM	biodiversity and environmental impacts	n/a
	Dec 18 2020 02:50 PM	Survey cyclists along the Danforth	n/a
4/0	DGC 10 2020 02.00 FW	Carvey cyclists along the Daniorth	1 1/ a

Respondents	Response Date	Responses	Tags
		Remove the bike lanes on Danforth and put them	90
		on another street that is not a already congested	
477	Dec 18 2020 11:15 AM	road way	n/a
478	Dec 17 2020 10:01 PM	TTC gate counts - change in transit users	n/a
479	Dec 17 2020 07:51 PM	No	n/a
		Air quality (particulate) etc. related to human	
		health. Just today a girl in London Eng. died and	
		the cause on the death certificate was cited as "air	
		pollution". First time ever. □	
		Tree cover would be another.□	
480	Dec 16 2020 08:16 PM	Noise levels is another health related metric.	n/a
		health impact: what added benefits are there for	
	Dec 15 2020 09:51 PM	active transit being improved?	n/a
482	Dec 14 2020 11:01 PM	noise	n/a
		1) air quality monitoring - does the single lane,	
		traffic calming, etc impact air quality by making	
		cars less efficient?	
		2) on a larger scale, how will this project and the	
		new developments in the portlands and unilever sites, the Ontario line, and the Eastern Ave transit	
		hub interact? Especially regarding traffic and transit	
		on Broadview	
483	Dec 14 2020 09:57 PM	on Broadview	n/a
		1. Bike counters. □	
		2. Also "reduced travel speed" increases the safety	
		metric, but, also increases travel time. From my	
		perspective, a slightly increased travel time to	
		make the street safer isnt even a "trade off": it's the	
484	Dec 14 2020 08:39 PM	point.	n/a
485	Dec 14 2020 11:37 AM	No	n/a
486	Dec 14 2020 08:53 AM	no	n/a
		BIKE LANES ARE A HAZARD AND DO NOT , DO	
		NOT MAKE IT EASY FOR RESIDENTS IN THE	
		AREA TO SHOP LOCAL. O ONE GETS OFF	
		THEIR BIKE YO SHOP THE STORES. CAN'T	
407	D 44 0000 00 40 AM	PARK AND ALSO E BIKES ARE A HAZARD IN	,
487	Dec 14 2020 08:10 AM	THAT LANE - GOING SOOO FAST	n/a
		Public perception should also involve people who live within 1km of the Danforth. The local	
100	Dec 13 2020 09:01 PM	neighbourhood should be canvassed.	n/a
	Dec 13 2020 09:01 PM	none	n/a
409	Dec 13 2020 07.43 FM	TIONE	II/a

Respondents	Response Date	Responses	Tags
490	Dec 13 2020 03:18 PM	- In measuring the public perception, distinguish between the views of the local population and visitors. □ - The estimate of the economic impact should not be assigned too much weight as it will be impossible to control for all relevant other explanations (impact of COVID, comparator areas may not be truly comparable, etc; I'm an economics professor and have expertise in these kinds of studies).□ - the focus on motor vehicle traffic time ignores the time (and health) gain experienced by cyclists.□ - please include air quality measurements□	n/a
491	Dec 13 2020 01:33 PM	Safety: Apply to bike lanes independent of vehicle lanes; travel speeds in bike lanes should be posted and enforced; rationale for allowing motorized vehicles (scooters, wheel chairs) on bike lanes lampact to Adjacent & Congestion: include Mortimer, Gerrard and Dundas re vehicles Economic & Curbside Demands: Survey business owners re customer experience	n/a
492	Dec 13 2020 03:17 AM	Benefit to residents and merchants	n/a
493	Dec 12 2020 09:38 PM	More data collected from local business.	n/a
494	Dec 12 2020 09:11 PM	Nice to know the how the image of Danforth among non-residents is affected. Could affect property values, prestige of the area.  Have the team at Maximum City do a version of their KidSoore analysis on the corridor!	n/a
495	Dec 12 2020 08:35 PM	their KidScore analysis on the corridor! (as a complement to the intercept surveys)	n/a
	Dec 12 2020 03:05 PM	Yes, Absolutely insure that people with various disabilities have full access to the side walks street crossings patios restaurants and shops along this route. WE live here too. With the greater noise that is happening, I am finding it very hard to here the sound locators designed to show me where the sound signals are to turn on the chirps. IN fact it is so bad that I have to find the locators before I can here the click they make. This need to be attended tofor safety prand access purposes. YOu can litterally fall off the sidewalk looking for it.	n/a

Respondents	Response Date	Responses	Tags
		Time-based count volumes, to evaluate modal	
497	Dec 12 2020 02:36 PM	share at different times of day anf night	n/a
		If there is any green infrastructure, I think a	
		measure of stormwater management could be	
498	Dec 12 2020 02:24 PM	interesting/insightful.	n/a
499	Dec 12 2020 02:13 PM	get rid of it	n/a
		Include an assessment of how the city is	
500	Dec 12 2020 01:45 PM	addressing needs for EV charging stations.	n/a
		This will need to be evaluated Post covid, once	
501	Dec 12 2020 01:29 PM	traffic is back to normal.	n/a
502	Dec 12 2020 01:25 PM	No	n/a
503	Dec 12 2020 12:08 PM	Intercept surveys for customer of other businesses	n/a
		You have to do something about the cyclist I've	
		seen people hit almost all the time while the cars	
504	Dec 12 2020 11:19 AM	are slow and safe	n/a
505	Dec 12 2020 10:51 AM	No	n/a
506	Dec 12 2020 10:47 AM	I am seeing way too many bikes on the sidewalks.	n/a
507	Dec 12 2020 09:36 AM	No	n/a
508	Dec 12 2020 09:31 AM	not at the moment	n/a
		Covid has changed people's mobility choices and	
509	Dec 12 2020 09:24 AM	habits. This should be accounted for.	n/a
510	Dec 12 2020 09:22 AM	get rid of it, it's ruining the Danforth	n/a
511	Dec 12 2020 08:50 AM	no	n/a
		Consistency in beautification design. From the art	
		to the tubs of plants does it look like it all is of a	
512	Dec 12 2020 08:41 AM	piece?	n/a
		Count number of cyclists still riding on sidewalks	
		even though they have separated bike lanes on	
		both sides of the street. Ask them why they're still	
513	Dec 12 2020 07:54 AM	riding on sidewalks.	n/a
		People's normal patterns for use of the Danforth	
	D 40 0000 07 00 434	are not typical during the pandemic - should repeat	1
	Dec 12 2020 07:03 AM	and evaluate next year	n/a
515	Dec 12 2020 06:36 AM	People with disabilities	n/a
F40	Dan 40 0000 40:00 444	Safety - bicycle visibility to cars turning on to side	- /-
516	Dec 12 2020 12:00 AM	streets	n/a
F.A.=	Dec 44 0000 44:04 DM	Include cycling travel time, not just motor vehicle	m/=
517	Dec 11 2020 11:01 PM	travelling time.	n/a
		Winter may change workability of the project. This	
		project needs to be integrated with the Broadview	
E40	Doc 11 2020 10:15 DM	plan in order to create a people friendly	n/o
518	Dec 11 2020 10:15 PM	atmosphere.	n/a

Respondents	Response Date	Responses	Tags
	Dec 11 2020 09:49 PM  Dec 11 2020 09:46 PM	Accessibility and safety of passengers of vehicles Accessibility for road workers, emergency vehicles Consideration for bad weather, including winter cold, rain and snow removal  One of the problems I encountered was almost being run over when walking across a bike lane a couple of times. Maybe there should be a way to make this process safer.	n/a n/a
521	Dec 11 2020 09:28 PM	How much money you have lost by making people with cars inconvienced for free loading cyclists. If they are willing to pay for the road changes that is one thing. But they do not need to take priority. I know you bend over backwards for the cyclist lobby group. But they do not need to ruin the best city within Toronto. They can easily and more fairly use non-main streets. Cyclists have no money to pay for goods at local stores. A horrible project that doesn't reflect the values of today's society. I have been cutoff by cyclist at least once a week since implementing these privalaged bike lane users. I am disabled and this situation is ten times worse than it was before. Where are the rights of disabled accessible wheel chair people. Just another area inconsiderately built. Time for a change in politics or politicians if that's what it takes. Get the bikes on the back roads.	n/a
522	Dec 11 2020 09:20 PM	Speak with more people with physical disabilities  The city fought a restaurant for adding an accessibility ramp saying it hinders pedestrians  Putting patios in the middle of the sidewalk is  amazing obstinate we have to deal with because  profits matter more than people with Disabilities	n/a
	Dec 11 2020 09:13 PM	something about the "feel" how having the Destination Danforth/ complete streets changes the overall welcoming-ness, wanting to linger/browse (in a post-covid world); invites one to enjoy the ambience. Q14 is too limited Y-N. Should ask as a scale. I'd say the evaluation measures need a bit more thought (but I'm out of brainpower on a Friday night to offer it).	n/a

Respondents	Response Date	Responses	Tags
		Speed reduction. Drivers were crazy during rush	
524	Dec 11 2020 09:03 PM	our when 2 lanes open.	n/a
		Disability advocates need a say, as curbside drop	
525	Dec 11 2020 08:56 PM	off/pick up has changed.	n/a
526	Dec 11 2020 08:45 PM	Bicycles just roar through intersections and they are not very visible. There is not enough room to get out of the driver side I have an accessibility permit and it is dangerous getting out of a car. When passengers are getting out of the car, they must be very careful to avoid oncoming bicycles.	n/a
		Vision cars turning onto the Danforth need to go into the bike lane path in order to see past the parked cars at oncoming traffic. I've had bicyclists yell at me and bang my car for blocking them. It's not safe at all. □  Walkability for pedestrians between the restaurants and the patios. I've had servers yell at me as I walked by saying I was in their way. Pedestrians who are walking should have the right-of-way over servers coming out of restaurants and customers walking back and forth from their patio/street seating to the restaurant. I don't like sitting on the street as the cars drive by. It's dangerous and the barriers are not safe enough. At the same time I don't like those planters, especially when I am riding my bike. Some bicyclists are rude and ride in the wrong lanes to pass by leisure riders. It's	
527	Dec 11 2020 08:35 PM	dangerous!	n/a
528	Dec 11 2020 08:33 PM	Frequency of customer visits.	n/a
529	Dec 11 2020 08:30 PM	Ambience, overall appearance, esthetics, welcoming vibe (one thing) □	n/a
530	Dec 11 2020 08:25 PM	I live on Hazelwood traffic on my street has increased people speeding to avoid danforth.  Actually caused my wife to get in accident in front of my house	n/a
	Dec 11 2020 08:17 PM	Scrap it.	n/a
		·	

Respondents	Response Date	Responses	Tags
		It must be compared to normal pre SARs Cov2	10.90
		times for all the criteria above. But have any	
		studies been done in 2019? Pollution with slower	
		traffic should be measured. Parallel arteries	
		should also be studied. The traffic must have gone	
		somewhere. How do the residents feel about this	
		change. How will you plow this messy road that	
		winds all over the place? Do your city residents	
	D 44 0000 00 47 DM	enjoy all their arteries being jeopardized? Are they	,
532	Dec 11 2020 08:17 PM	efficient for road travel?	n/a
		I love the project but as an occasional driver	
500	D 44 0000 00 47 DM	through the area I found it quite difficult to see	
533	Dec 11 2020 08:17 PM	bikes coming a quite stressful.	n/a
		Take in to account reduced traffic and pedestrian	
		volumes during covid-19. Once covid-19 is under	
E24	Dec 11 2020 08:15 PM	control and we are back to normal, the volumes will	nlo
334	Dec 11 2020 00.13 FW	increase significantly Strict fines for both vehicles & pedestrians who	n/a
535	Dec 11 2020 08:14 PM	abuse or disobey parking, bike lanes, etc.	n/a
333	DCC 11 2020 00.141 W	abuse of disobey parking, blike laries, etc.	11/a
536	Dec 11 2020 08:00 PM	The traffic is awful. I live here. I drive and it's awful.	n/a
		Safety should include being able to safely physical	
537	Dec 11 2020 07:50 PM	distance	n/a
		Observation of occupation of restaurant patios and	
		sidewalk benches. Lively patios are one of the key	
		attractions on the Danforth.□	
		Observation of occupation of bike parking facilities	
		on the Danforth. Are people cycling to Danforth as a destination, or just cycling through?□	
		a destination, or just cycling tillought:	
		Observation of snow clearing on sidewalk and in	
		bike lanes, and changes in use of sidewalk and	
538	Dec 11 2020 03:34 PM	bike lanes in relation to presence of snow or not.	n/a
		people's reactions to the design of the cycle tracks	
		and how much safer a cyclist now feels □	
539	Dec 11 2020 12:38 PM	·	n/a
		Amount of business gained or lost by business	
		types. I know it is difficult to measure during a	
540	Dec 11 2020 11:34 AM	pandemic.	n/a
= 4.4	Dec 44 0000 44 00 444	Consider evaluating according to international	
541	Dec 11 2020 11:28 AM	standard Vision Zero objectives and best practices.	n/a

would like to see collision data that includes cyclists especially Placemaking. The design should create memorable, high quality public spaces that are somewhat unique to this part of the city.  Confusion over which e-vehicles (bikes, scooters, boards) are allowed in bike lanes, and car lanes.  1) Pedestrian traffic volume and congestion should be evaluated (particularly on garbage days and when patios are open).  2) I'm concerned about the safety of the patios on the street. You need a measure to analyze this. be sure to include winter counts/data, using only the Summer data gives false impression of the "Quality of Space"!  10 Dec 10 2020 04:16 PM Bikes drive too fast - speed bumps  Expand the width of the sidewalk so people don't always have to walk in single file.  yes, you must monitor more local streets than just 'minor adjacent intersections' because drivers will find a way around the delays and around your 'adjacent intersections'. Also you must monitor travel times not only at rush hours but also on weekends and evenings. There is no point whatsoever adding parking 24/7 as a benefit because no one uses overnight parking, this is a joke!  10 Dec 10 2020 03:08 PM Motor vehicle traffic congestion is chronic with these implementations. Emergency vehicles are unable to move through in a timely fashion.	Respondents	Response Date	Responses	Tags
Placemaking. The design should create memorable, high quality public spaces that are somewhat unique to this part of the city.  Confusion over which e-vehicles (bikes, scooters, boards) are allowed in bike lanes, and car lanes.  1) Pedestrian traffic volume and congestion should be evaluated (particularly on garbage days and when patios are open).  2) I'm concerned about the safety of the patios on the street. You need a measure to analyze this. be sure to include winter counts/data, using only the Summer data gives false impression of the "Quality of Space"!  546 Dec 10 2020 05:45 PM Bikes drive too fast - speed bumps n/a  Expand the width of the sidewalk so people don't always have to walk in single file. yes, you must monitor more local streets than just 'minor adjacent intersections' because drivers will find a way around the delays and around your 'adjacent intersections'. Also you must monitor travel times not only at rush hours but also on weekends and evenings. There is no point whatsoever adding parking 24/7 as a benefit because no one uses overnight parking, this is a joke!  549 Dec 10 2020 03:08 PM Motor vehicle traffic congestion is chronic with these implementations. Emergency vehicles are unable to move through in a timely fashion.				
memorable, high quality public spaces that are somewhat unique to this part of the city.  Confusion over which e-vehicles (bikes, scooters, boards) are allowed in bike lanes, and car lanes.  1) Pedestrian traffic volume and congestion should be evaluated (particularly on garbage days and when patios are open). □  2) I'm concerned about the safety of the patios on the street. You need a measure to analyze this. be sure to include winter counts/data, using only the Summer data gives false impression of the "Quality of Space"!  546 Dec 10 2020 05:45 PM "Quality of Space"!  547 Dec 10 2020 04:16 PM Bikes drive too fast - speed bumps n/a  Expand the width of the sidewalk so people don't always have to walk in single file.  yes, you must monitor more local streets than just 'minor adjacent intersections' because drivers will find a way around the delays and around your 'adjacent intersections'. Also you must monitor travel times not only at rush hours but also on weekends and evenings. There is no point whatsoever adding parking 24/7 as a benefit because no one uses overnight parking, this is a joke! □  549 Dec 10 2020 03:08 PM  Motor vehicle traffic congestion is chronic with these implementations. Emergency vehicles are unable to move through in a timely fashion.	542	Dec 11 2020 10:42 AM	cyclists especially	n/a
somewhat unique to this part of the city.  Confusion over which e-vehicles (bikes, scooters, boards) are allowed in bike lanes, and car lanes.  1) Pedestrian traffic volume and congestion should be evaluated (particularly on garbage days and when patios are open).  2) I'm concerned about the safety of the patios on the street. You need a measure to analyze this. be sure to include winter counts/data, using only the Summer data gives false impression of the  "Quality of Space"!  548 Dec 10 2020 03:22 PM  Bikes drive too fast - speed bumps  7/a Payand the width of the sidewalk so people don't always have to walk in single file.  yes, you must monitor more local streets than just 'minor adjacent intersections' because drivers will find a way around the delays and around your 'adjacent intersections'. Also you must monitor travel times not only at rush hours but also on weekends and evenings. There is no point whatsoever adding parking 24/7 as a benefit because no one uses overnight parking, this is a joke!  549 Dec 10 2020 03:08 PM  Motor vehicle traffic congestion is chronic with these implementations. Emergency vehicles are unable to move through in a timely fashion.			Placemaking. The design should create	
Confusion over which e-vehicles (bikes, scooters, boards) are allowed in bike lanes, and car lanes.  1) Pedestrian traffic volume and congestion should be evaluated (particularly on garbage days and when patios are open).  2) I'm concerned about the safety of the patios on the street. You need a measure to analyze this.  be sure to include winter counts/data, using only the Summer data gives false impression of the "Quality of Space"!  546 Dec 10 2020 05:45 PM "Quality of Space"!  547 Dec 10 2020 04:16 PM Bikes drive too fast - speed bumps  Expand the width of the sidewalk so people don't always have to walk in single file.  yes, you must monitor more local streets than just 'minor adjacent intersections' because drivers will find a way around the delays and around your 'adjacent intersections'. Also you must monitor travel times not only at rush hours but also on weekends and evenings. There is no point whatsoever adding parking 24/7 as a benefit because no one uses overnight parking, this is a joke!  549 Dec 10 2020 03:08 PM  Motor vehicle traffic congestion is chronic with these implementations. Emergency vehicles are unable to move through in a timely fashion.			memorable, high quality public spaces that are	
boards) are allowed in bike lanes, and car lanes.  1) Pedestrian traffic volume and congestion should be evaluated (particularly on garbage days and when patios are open). □ 2) I'm concerned about the safety of the patios on the street. You need a measure to analyze this.  be sure to include winter counts/data, using only the Summer data gives false impression of the "Quality of Space"!  10 2020 05:45 PM Bikes drive too fast - speed bumps n/a  11 Expand the width of the sidewalk so people don't always have to walk in single file.  12 yes, you must monitor more local streets than just 'minor adjacent intersections' because drivers will find a way around the delays and around your 'adjacent intersections'. Also you must monitor travel times not only at rush hours but also on weekends and evenings. There is no point whatsoever adding parking 24/7 as a benefit because no one uses overnight parking, this is a joke! □  13 Dec 10 2020 03:08 PM  14 Motor vehicle traffic congestion is chronic with these implementations. Emergency vehicles are unable to move through in a timely fashion.	543	Dec 10 2020 09:28 PM	somewhat unique to this part of the city.	n/a
boards) are allowed in bike lanes, and car lanes.  1) Pedestrian traffic volume and congestion should be evaluated (particularly on garbage days and when patios are open). □ 2) I'm concerned about the safety of the patios on the street. You need a measure to analyze this.  be sure to include winter counts/data, using only the Summer data gives false impression of the "Quality of Space"!  10 2020 05:45 PM Bikes drive too fast - speed bumps n/a  11 Expand the width of the sidewalk so people don't always have to walk in single file.  12 yes, you must monitor more local streets than just 'minor adjacent intersections' because drivers will find a way around the delays and around your 'adjacent intersections'. Also you must monitor travel times not only at rush hours but also on weekends and evenings. There is no point whatsoever adding parking 24/7 as a benefit because no one uses overnight parking, this is a joke! □  13 Dec 10 2020 03:08 PM  14 Motor vehicle traffic congestion is chronic with these implementations. Emergency vehicles are unable to move through in a timely fashion.				
1) Pedestrian traffic volume and congestion should be evaluated (particularly on garbage days and when patios are open). □ 2) I'm concerned about the safety of the patios on the street. You need a measure to analyze this. be sure to include winter counts/data, using only the Summer data gives false impression of the "Quality of Space"!  546 Dec 10 2020 05:45 PM "Quality of Space"!  547 Dec 10 2020 04:16 PM Bikes drive too fast - speed bumps n/a  Expand the width of the sidewalk so people don't always have to walk in single file.  yes, you must monitor more local streets than just 'minor adjacent intersections' Also you must monitor travel times not only at rush hours but also on weekends and evenings. There is no point whatsoever adding parking 24/7 as a benefit because no one uses overnight parking, this is a joke! □  Motor vehicle traffic congestion is chronic with these implementations. Emergency vehicles are unable to move through in a timely fashion.				
be evaluated (particularly on garbage days and when patios are open). □ 2) I'm concerned about the safety of the patios on the street. You need a measure to analyze this. n/a be sure to include winter counts/data, using only the Summer data gives false impression of the "Quality of Space"!  10 2020 04:16 PM Bikes drive too fast - speed bumps Expand the width of the sidewalk so people don't always have to walk in single file.  10 2020 03:22 PM yes, you must monitor more local streets than just minor adjacent intersections' because drivers will find a way around the delays and around your adjacent intersections'. Also you must monitor travel times not only at rush hours but also on weekends and evenings. There is no point whatsoever adding parking 24/7 as a benefit because no one uses overnight parking, this is a joke! □  10 2020 03:08 PM Motor vehicle traffic congestion is chronic with these implementations. Emergency vehicles are unable to move through in a timely fashion.	544	Dec 10 2020 08:07 PM	,	n/a
when patios are open).□ 2) I'm concerned about the safety of the patios on the street. You need a measure to analyze this.  be sure to include winter counts/data, using only the Summer data gives false impression of the "Quality of Space"!  n/a  be c 10 2020 05:45 PM Bikes drive too fast - speed bumps Expand the width of the sidewalk so people don't always have to walk in single file.  yes, you must monitor more local streets than just 'minor adjacent intersections' because drivers will find a way around the delays and around your 'adjacent intersections'. Also you must monitor travel times not only at rush hours but also on weekends and evenings. There is no point whatsoever adding parking 24/7 as a benefit because no one uses overnight parking, this is a joke!□  be 10 2020 03:08 PM  Motor vehicle traffic congestion is chronic with these implementations. Emergency vehicles are unable to move through in a timely fashion.			,	
2) I'm concerned about the safety of the patios on the street. You need a measure to analyze this.  be sure to include winter counts/data, using only the Summer data gives false impression of the "Quality of Space"!  n/a  546 Dec 10 2020 05:45 PM "Quality of Space"!  be sure to include winter counts/data, using only the Summer data gives false impression of the "Quality of Space"!  n/a  Expand the width of the sidewalk so people don't always have to walk in single file.  yes, you must monitor more local streets than just 'minor adjacent intersections' because drivers will find a way around the delays and around your 'adjacent intersections'. Also you must monitor travel times not only at rush hours but also on weekends and evenings. There is no point whatsoever adding parking 24/7 as a benefit because no one uses overnight parking, this is a joke!  549 Dec 10 2020 03:08 PM Motor vehicle traffic congestion is chronic with these implementations. Emergency vehicles are unable to move through in a timely fashion.  n/a			\.	
the street. You need a measure to analyze this.  be sure to include winter counts/data, using only the Summer data gives false impression of the  "Quality of Space"!  n/a  be sure 10 2020 05:45 PM  "Quality of Space"!  bikes drive too fast - speed bumps  Expand the width of the sidewalk so people don't always have to walk in single file.  yes, you must monitor more local streets than just 'minor adjacent intersections' because drivers will find a way around the delays and around your 'adjacent intersections'. Also you must monitor travel times not only at rush hours but also on weekends and evenings. There is no point whatsoever adding parking 24/7 as a benefit because no one uses overnight parking, this is a joke!  549 Dec 10 2020 03:08 PM  Motor vehicle traffic congestion is chronic with these implementations. Emergency vehicles are unable to move through in a timely fashion.  n/a			· · · ·	
be sure to include winter counts/data, using only the Summer data gives false impression of the "Quality of Space"! n/a  547 Dec 10 2020 04:16 PM Bikes drive too fast - speed bumps n/a  Expand the width of the sidewalk so people don't always have to walk in single file. yes, you must monitor more local streets than just 'minor adjacent intersections' because drivers will find a way around the delays and around your 'adjacent intersections'. Also you must monitor travel times not only at rush hours but also on weekends and evenings. There is no point whatsoever adding parking 24/7 as a benefit because no one uses overnight parking, this is a joke!  549 Dec 10 2020 03:08 PM Motor vehicle traffic congestion is chronic with these implementations. Emergency vehicles are unable to move through in a timely fashion.			·	,
the Summer data gives false impression of the  "Quality of Space"!  "Dec 10 2020 04:16 PM  Bikes drive too fast - speed bumps  Expand the width of the sidewalk so people don't  always have to walk in single file.  "Yes, you must monitor more local streets than just 'minor adjacent intersections' because drivers will find a way around the delays and around your 'adjacent intersections'. Also you must monitor travel times not only at rush hours but also on weekends and evenings. There is no point whatsoever adding parking 24/7 as a benefit because no one uses overnight parking, this is a joke!  Motor vehicle traffic congestion is chronic with these implementations. Emergency vehicles are unable to move through in a timely fashion.  "/a  "/a  "/a  "/a  "/a	545	Dec 10 2020 06:22 PM	•	n/a
546 Dec 10 2020 05:45 PM "Quality of Space"! n/a  547 Dec 10 2020 04:16 PM Bikes drive too fast - speed bumps n/a  Expand the width of the sidewalk so people don't always have to walk in single file.  yes, you must monitor more local streets than just 'minor adjacent intersections' because drivers will find a way around the delays and around your 'adjacent intersections'. Also you must monitor travel times not only at rush hours but also on weekends and evenings. There is no point whatsoever adding parking 24/7 as a benefit because no one uses overnight parking, this is a joke!□  549 Dec 10 2020 03:08 PM Motor vehicle traffic congestion is chronic with these implementations. Emergency vehicles are unable to move through in a timely fashion. n/a				
547 Dec 10 2020 04:16 PM  Bikes drive too fast - speed bumps  Expand the width of the sidewalk so people don't always have to walk in single file.  yes, you must monitor more local streets than just 'minor adjacent intersections' because drivers will find a way around the delays and around your 'adjacent intersections'. Also you must monitor travel times not only at rush hours but also on weekends and evenings. There is no point whatsoever adding parking 24/7 as a benefit because no one uses overnight parking, this is a joke!□  549 Dec 10 2020 03:08 PM  Motor vehicle traffic congestion is chronic with these implementations. Emergency vehicles are unable to move through in a timely fashion.  n/a	- 40	D 40 0000 05 45 DM	· · · · · · · · · · · · · · · · · · ·	,
Expand the width of the sidewalk so people don't always have to walk in single file.  yes, you must monitor more local streets than just 'minor adjacent intersections' because drivers will find a way around the delays and around your 'adjacent intersections'. Also you must monitor travel times not only at rush hours but also on weekends and evenings. There is no point whatsoever adding parking 24/7 as a benefit because no one uses overnight parking, this is a joke!  549 Dec 10 2020 03:08 PM  Motor vehicle traffic congestion is chronic with these implementations. Emergency vehicles are unable to move through in a timely fashion.  n/a			•	
always have to walk in single file.  yes, you must monitor more local streets than just 'minor adjacent intersections' because drivers will find a way around the delays and around your 'adjacent intersections'. Also you must monitor travel times not only at rush hours but also on weekends and evenings. There is no point whatsoever adding parking 24/7 as a benefit because no one uses overnight parking, this is a joke!  549 Dec 10 2020 03:08 PM  Motor vehicle traffic congestion is chronic with these implementations. Emergency vehicles are unable to move through in a timely fashion.  n/a	547	Dec 10 2020 04:16 PM		n/a
yes, you must monitor more local streets than just 'minor adjacent intersections' because drivers will find a way around the delays and around your 'adjacent intersections'. Also you must monitor travel times not only at rush hours but also on weekends and evenings. There is no point whatsoever adding parking 24/7 as a benefit because no one uses overnight parking, this is a joke!□  1549 Dec 10 2020 03:08 PM  Motor vehicle traffic congestion is chronic with these implementations. Emergency vehicles are unable to move through in a timely fashion.  Na	<b>=</b> 40	D 40 0000 00 00 DM		,
'minor adjacent intersections' because drivers will find a way around the delays and around your 'adjacent intersections'. Also you must monitor travel times not only at rush hours but also on weekends and evenings. There is no point whatsoever adding parking 24/7 as a benefit because no one uses overnight parking, this is a joke! □  The provided HTML representation of the provided HTML	548	Dec 10 2020 03:22 PM		n/a
find a way around the delays and around your 'adjacent intersections'. Also you must monitor travel times not only at rush hours but also on weekends and evenings. There is no point whatsoever adding parking 24/7 as a benefit because no one uses overnight parking, this is a joke!  549 Dec 10 2020 03:08 PM  Motor vehicle traffic congestion is chronic with these implementations. Emergency vehicles are unable to move through in a timely fashion.  n/a				
'adjacent intersections'. Also you must monitor travel times not only at rush hours but also on weekends and evenings. There is no point whatsoever adding parking 24/7 as a benefit because no one uses overnight parking, this is a joke!□  549 Dec 10 2020 03:08 PM  Motor vehicle traffic congestion is chronic with these implementations. Emergency vehicles are unable to move through in a timely fashion.  n/a			•	
travel times not only at rush hours but also on weekends and evenings. There is no point whatsoever adding parking 24/7 as a benefit because no one uses overnight parking, this is a joke!□  549 Dec 10 2020 03:08 PM  Motor vehicle traffic congestion is chronic with these implementations. Emergency vehicles are unable to move through in a timely fashion.  n/a				
weekends and evenings. There is no point whatsoever adding parking 24/7 as a benefit because no one uses overnight parking, this is a joke!□  Motor vehicle traffic congestion is chronic with these implementations. Emergency vehicles are unable to move through in a timely fashion.  n/a			· ·	
whatsoever adding parking 24/7 as a benefit because no one uses overnight parking, this is a joke!□  549 Dec 10 2020 03:08 PM  Motor vehicle traffic congestion is chronic with these implementations. Emergency vehicles are unable to move through in a timely fashion.  n/a			The state of the s	
because no one uses overnight parking, this is a joke!□  10 2020 03:08 PM  10 Motor vehicle traffic congestion is chronic with these implementations. Emergency vehicles are unable to move through in a timely fashion.  10 2020 02:53 PM  10 2020 02:53 PM			- · · · · · · · · · · · · · · · · · · ·	
joke!□  Motor vehicle traffic congestion is chronic with these implementations. Emergency vehicles are unable to move through in a timely fashion.  n/a			<b>.</b>	
549 Dec 10 2020 03:08 PM  Motor vehicle traffic congestion is chronic with these implementations. Emergency vehicles are unable to move through in a timely fashion.  n/a				
Motor vehicle traffic congestion is chronic with these implementations. Emergency vehicles are unable to move through in a timely fashion.  Motor vehicle traffic congestion is chronic with these implementations. Emergency vehicles are unable to move through in a timely fashion.	549	Dec 10 2020 03:08 PM		n/a
these implementations. Emergency vehicles are unable to move through in a timely fashion.			Motor vehicle traffic congestion is chronic with	
550 Dec 10 2020 02:53 PM unable to move through in a timely fashion. n/a			_	
The Danforth is a major artery for the City of	550	Dec 10 2020 02:53 PM		n/a
The Danielli is a major aftery for the Oity of			The Danforth is a major artery for the City of	
Toronto. The reduction to 1 lane only either			· · · · · · · · · · · · · · · · · · ·	
direction has made it much more stressful during			direction has made it much more stressful during	
covid to go and get your essentials and back home			covid to go and get your essentials and back home	
quickly. Once covid is over, the congestion will only			quickly. Once covid is over, the congestion will only	
be worse. There needs to be a better solution			be worse. There needs to be a better solution	
where we can have 2 lanes for each traffic			where we can have 2 lanes for each traffic	
<b>551</b> Dec 10 2020 01:21 PM direction. n/a	551	Dec 10 2020 01:21 PM	direction.	n/a

Respondents	Response Date	Responses	Tags
		I would think the city would monitor subway and	
		bus transit use along the corridor, to see if there's	
		any change. □	
		I presume these measures will be done for each	
552	Dec 10 2020 01:04 PM	season.	n/a
		The bike lanes are not well laid out. There are not	
		wide enough and too many turns which lead to	
553	Dec 10 2020 12:02 PM	cyclists crashing into things.	n/a
554	Dec 10 2020 11:48 AM	no	n/a
		further study to improve pedestrian safety from	
555	Dec 10 2020 10:09 AM	Main to Vic Park on Danforth Street	n/a
		generate green corridors that create a division	
	Dec 10 2020 09:44 AM	between the street and the sidewalk.	n/a
557	Dec 10 2020 09:40 AM	Community acceptance.	n/a
558	Dec 10 2020 05:05 AM	Danforth needs 4 lanes for commuters.	n/a
		Parking enforcement needs to focus more on	
		stepped up enforcement for cars parking illegally &	
		blocking bike lanes and smokers outside	
559	Dec 09 2020 06:08 PM	cafes/bars blocking pedestrians on the sidewalk.	n/a
		The project improved, I think, both community feel	
		and quality of life. These 2 are hard to evaluate.	
		But please recognize that the data you are	
		capturing represent one point in time, continue to	
560	Dec 09 2020 05:50 PM	capture data beyond once cycle of the pilot.	n/a
		to make it more pedestrians, cyclists and non-	
		drivers friendly. Danforth is such a close-knit	
		community, so in order to increase that feelings,	
		you should promote more diners, cyclists and	
	Dec 09 2020 04:35 PM	pedestrians friendly events	n/a
	Dec 09 2020 04:29 PM	safety needs to include pedestrian safety	n/a
	Dec 09 2020 11:18 AM	no	n/a
564	Dec 09 2020 11:08 AM	None at present	n/a
		Average distance between pedestrians on sidewalk	
		(are they able to maintain 6ft distance?) Near miss	
	Dec 09 2020 03:14 AM	analysis along entire cycle track.	n/a
566	Dec 08 2020 10:23 PM	No	n/a
	D 00 0000 00	You should survey the actual businesses impacted	,
567	Dec 08 2020 08:59 PM	by this and get their view on potential improvements	n/a
		in the count data, account for underrepresented	
		populations (ie: did the bike lanes make it more	
	D 00 0000 07 00 7::	accessible for more women to bike because they	,
568	Dec 08 2020 07:36 PM	felt safer? etc)	n/a

Respondents Response Date	Responses	Tags
<b>569</b> Dec 08 2020 07:1	Stop aloowing CYCLE TO to dominate this project. Its all slanted to their wants and needs. This project is insane. There was NOTHING wrong with the	n/a
<b>570</b> Dec 08 2020 06:3	traffic when covis is over - ypu can not yake away one lane and thibk it won't affect us. Shovelled down our throats under covid- shame on mayor tory and paula fletcher - we will remember at	n/a
<b>571</b> Dec 08 2020 04:0	no-other than it might be helpful to break out spending broadly by type of business (ie restaurant	n/a
<b>572</b> Dec 08 2020 03:4	change is super difficult with the vehicles and signage or something more cleaver could be improved for increased safety.	n/a
<b>573</b> Dec 08 2020 03:4		n/a
<b>574</b> Dec 08 2020 03:3	Evaluate changes in volumes of visitors to the Danforth and Danforth businesses regardless of amount spent. ☐  Compare amount spent at Danforth businesses compared to similar period in previous years.	n/a
	Listen to actual constituents. I find these planning initiatives use surveys and consultation events only because they must. They're never actually followed and whatever the city wants to do will be done - no matter what is said. If it doesn't fit within the cycling lobby's agenda, it doesn't happen. I've stopped going to the Danforth because it's a pain to navigate and no where to park. Not everyone can cycle and transit is a disaster. Just like Woodbine, traffic is being pushed to community side streets,	
<b>575</b> Dec 08 2020 03:3	· ·	n/a
<b>576</b> Dec 08 2020 03:1	3	n/a

Respondents	Response Date	Responses	Tags
	Dec 08 2020 01:29 PM	To visit and shop on Danforth has been significantly impacted at Woodbine Avenue where I frequent most. It is almost impossible to do short term visits/curbside pick ups. Most especially needed right now. Could be alleviated with 10-15 free short term parking areas on both east and west bound lanes between Woodbine and East	n/a
511	Dec 06 2020 01.29 PW	Lynn. Turn over in business along the corridor, while	II/a
578	Dec 08 2020 10:54 AM	adjusting for Covid	n/a
579	Dec 08 2020 10:53 AM	As I said earlier, the bike lanes and now cars parked so awkwardly on the road, makes it very difficult to see oncoming cars and then, when you get to the other side, you must make sure to avoid the bike lanes because the bloody stupid cyclists will come whizzing by and mow you over if you happen to be there. When you have the sun in your eyes, you can't see and this new set up is a death trap. It's a DEATHwaiting to happen.	n/a
580	Dec 08 2020 10:09 AM	Effect on neighboring streets - traffic has just moved off Danforth to other residential streets. I did not see any studies being done.	n/a
581	Dec 08 2020 01:36 AM	Public perception fails to take into account the support from the local residents and business owners. Just random surveys of pedestrians and diners completely neglects the *local* impression. Further, economic impact fails to differentiate between data for national/international concerns vs. local family-run businesses.	n/a
	Dec 07 2020 08:24 PM	You need to think about accommodating people with both a cognitive impairment and a walking disability use a walker or canes not a wheel chair. These people are not accommodated as drop offs. Also they need to be unloaded safely without encroaching on the cycling lane. They should be unloaded a curb level.	n/a
	Dec 07 2020 07:49 PM	More consideration needs to be taken for people with mobility issues instead of making it more accessible it became a hindrance. Cyclists need more road and safety training when riding on the road. They don't seem  To understand pedestrians have the right of way	n/a
		and the state of t	., .,

Respondents	Response Date	Responses	Tags
		Deprioritize travel time for motor vehicles - it is	
584	Dec 07 2020 07:49 PM	counter to most of the other goals.	n/a
	Dec 07 2020 07:15 PM Dec 07 2020 05:24 PM	I have seen an increase in the number of vehicles using my street - Langford Avenue - because there is a right-turn lane directing vehicles up the street. This has had a negative effect on my neighbourhood as it makes it more dangerous for the many children who play on the street. Please remove the dedicated right-turn lane to Langford. Unfortunately I have no further ideas.	n/a n/a
200	200 01 2020 00.211 W	Sincitalities, That's no faithful ideas.	.,, \
587	Dec 07 2020 05:23 PM	Speak to drivers specifically. I purchase most of my food on the Danforth at grocery stores and restaurants. Parking has been seriously diminished, and many times now I can not find a place to park, and therefore have had to leave the Danforth and head to No Frills on Gerrard that has parking. And visibility is seriously compromised when making right hand turns off The Danforth. Views are obstructed by the planters, and cyclists refuse to even slow down as we inch forward trying to see if the lane is clear, stopping traffic behind us as there is now only one lane. With winter coming, cyclists will decrease in number, and visibility will worsen. Other cities with climates like ours have removable bike lanes, to make room for snow, and the increase in cars as the number of cyclists will dwindle to a trickle over the next 5 months. And yet cyclists have this lane In Toronto all year round, even though they pay no taxes to use it. All of the tax is paid by drivers but drivers are the only bad guys. Help! Please consider removing them in the winter.	n/a
588	Dec 07 2020 04:54 PM	traffic to family owned local shops vs. chain stores	n/a
589	Dec 07 2020 04:54 PM	Customer spending data on mom and pop stores vs big box stores/chains	n/a
		I don't know how to say this but i think i am more	
590	Dec 07 2020 02:14 PM	likely to have a collision with a pedestrian when riding a bike, but less likely to get killed by a car.	n/a
		3 since, said loos intoly to got himod by a ball.	,

Respondents Response Date Responses  I would like to know more about to covid will be factored into the	Tags
to covid will be factored into the	•
	•
have changed dramatically in w	•
impact the conclusions of the e	`
working from home and no long	•
591 Dec 07 2020 01:54 PM along the danforth so would rec	
592 Dec 07 2020 01:00 PM Livability score for residents	n/a
<b>593</b> Dec 07 2020 11:38 AM no	n/a
<b>594</b> Dec 07 2020 11:26 AM NO	n/a
<b>595</b> Dec 07 2020 11:18 AM travel time for cyclists	n/a
<b>596</b> Dec 07 2020 10:49 AM Not at this time	n/a
Have escape points for cyclists	
are things in the way, better vie	•
drivers at intersections, and ren	•
look before stepping into the bil	,
lanes with escape points would	
<b>597</b> Dec 07 2020 10:43 AM time and escape points for cycli	•
598 Dec 07 2020 10:40 AM No	n/a
599 Dec 07 2020 10:36 AM How would you account for the	
A total reevaluation will be nece	•
restrictions are lifted because the	•
area will change radically and the	
600 Dec 07 2020 10:27 AM during the pandemic will not be	
Physical distance is hard when narrows for patios and vag/fruit	
Count cars pulled over in the bi	
number is significant, add physi	
<b>602</b> Dec 07 2020 10:25 AM sections of the bike lanes.	n/a
The only things that matter are	
603 Dec 07 2020 10:06 AM into the City's commitment to V	- I
604 Dec 07 2020 09:48 AM I am very satisfied the way it is	
Beautification - appeal, cleanlin	
605 Dec 07 2020 09:25 AM signage	n/a
This needs to be evaluated in the	
as well. Cycling volume is way	
times naturally and the impacts	•
606 Dec 07 2020 08:57 AM driving is substantial all year.	n/a
<b>607</b> Dec 07 2020 06:27 AM not at this time	n/a
Increase in business income or	
restaurants and shops □	
Increase in patrons □	
608 Dec 07 2020 02:19 AM Increase in seats for restaurant	n/a
<b>609</b> Dec 06 2020 09:56 PM Carbon reduction	n/a

Respondents	Response Date	Responses	Tags
	Dec 06 2020 08:39 PM	No	n/a
		Number of people contracting COVID-19 in the	
611	Dec 06 2020 08:34 PM	study area as per contact tracing.	n/a
		Consider making it easier for drivers, which will	
612	Dec 06 2020 08:23 PM	result in more safety for pedestrians.	n/a
613	Dec 06 2020 08:15 PM	Monitoring accessible parking needs, perhaps. Too often when people try to dismiss these projects, they do so in the name of reduced accessible parking. So it would be good to have data to show if this is, in fact, true, and if so, how re-design could perhaps improve accessibility.	n/a
	Dec 06 2020 07:25 PM	· · · · · · · · · · · · · · · · · · ·	n/a
		Pedestrian experience e.g. places to sit  Perhaps psychological and physical health of those who live or work in the area (which might not be covered in current measures?) Granted, I see why it might be hard to tease out among other factors the impacts on health at this time, but my impression was that health was embedded in some	
615	Dec 06 2020 05:53 PM	of the goals.	n/a
	Dec 06 2020 04:37 PM Dec 06 2020 03:54 PM	Quality of life for residents living here. Congestion because of new condos being built reduces neighborhoods feel.  Criteria look good to me.	n/a n/a
		These are great Key Performance Indicators. Looking forward to the results. Please publish	
	Dec 06 2020 03:50 PM	those on City and Councillor websites.	n/a
619	Dec 06 2020 03:09 PM	Beauty, ambience	n/a
620	Dec 06 2020 02:57 PM	Off-street parking: did it increase, and was it near capacity. How does the distance to off-street parking compare to the distance at typical mall parking.	n/a
	Day 00 0000 00 47 DM	How certain stretches get more attention than others: throughways vs. anchor areas. This is a big factor, as some less desirable areas like Donlands to Victoria park never get the attention they deserve as more time is spent on improving already thriving anchor areas. The stretch between Donlands and Victoria park requires more development and gentrification to turn in from a	
621	Dec 06 2020 02:47 PM	through way to an anchor area.	n/a
622	Dec 06 2020 02:39 PM	survey the number of people who visit from distances of 10k or greater	n/a
623	Dec 06 2020 02:16 PM	Does Safety include bicycle safety with respect to speed and adherence to rules, e.g. stopping at intersections?	n/a

Respondents	Response Date	Responses	Tags
		Safety of right hand turns where there are poles	1.0.90
624	Dec 06 2020 02:06 PM	preventing these turns safely.	n/a
		Specific cyclist safety and ability to commute	
		analysis. The lanes are so narrow right now that	
		cyclists cannot commute at a regular speed if there	
625	Dec 06 2020 02:02 PM	is one person going slowly ahead.	n/a
		the meshing of bicycles,pedestrians and cars at	
	Dec 06 2020 02:01 PM	intersections is very congested	n/a
627	Dec 06 2020 01:55 PM	bike parking	n/a
		evaluate level of cyclist compliance with rules of the road (like stop signs, signal lights, etc) - and actually enforce the law on cyclists, too. There is enough non-compliance by cyclists that it poses a safety threat to pedestrians - and, last time I checked, cyclists are subject to the same rules as cars, and expected to behave in similar fashion. I am tired of cyclists almost running me down - and the cyclists have taken these "improvements" as a licence to behave badlycorrective action is	
628	Dec 06 2020 01:45 PM	required.	n/a
	Dec 06 2020 01:43 PM	CONSIDER TRAVEL SPEED FOR BIKES AS WELL. CONSIDER PEDESTRIAN IMPACT OF CROSSING BIKE LANES.	n/a
		Interviews on the street. Pedestrian and cycle	
		traffic is lower in winter so it doesn't seem like a	
630	Dec 06 2020 01:17 PM	great time to evaluate. Memories are short too.	n/a
631	Dec 06 2020 12:21 PM	I believe the true value of the changes will be more readily apparent after COVID 19. In one year hopefully.	n/a
		- the planters are black - which makes them hard to see at night. They need reflective parts to mark them more clearly. □	
		-Bicyclists need to be more visible at night - through lights, reflective gear or other additional signalling - a motion activated flashing light along the cycle path would be innovative and effective.	
		- help is needed at intersections to make communication effective between cars and bikes. I don't have a suggested solution for that at the moment.	
632	Dec 06 2020 12:01 PM	-people are concerned about the safety of the patios after that car ploughed into that one patio.	n/a

Respondents	Response Date	Responses	Tags
	Dec 06 2020 11:59 AM	Patio counts	n/a
		These are very car centric. More balanced series of	
634	Dec 06 2020 11:45 AM	metrics.	n/a
635	Dec 06 2020 11:39 AM	Ensure cyclist safety	n/a
636	Dec 06 2020 11:31 AM	Safe distancing of people walking on sidewalks when they have been reduced due to patios and bike lanes	n/a
637	Dec 06 2020 11:23 AM	I worry about how local businesses have been impacted across the city. I've already seen many on the Danforth that I grew up with disappearing. If there was a way to prevent that from happening, especially to well established businesses that have operated for years, so if there's a way to monitor this that would be great!	n/a
		It's all car focused assessment. What about better travel time for cyclists? Accident rates from cars hitting cyclists or pedestrians? These surveys are also important. Tired of assessments that show	
638	Dec 06 2020 10:31 AM	change from status quo.  Improvement to public realm — slowing down	n/a
639	Dec 06 2020 10:31 AM	traffic along the Danforth is a GOOD thing. It is an active and vibrant community, not a place for people to drive through as fast as they can.	n/a
640	Dec 06 2020 10:29 AM	Please weight the responses by time spent in the area. Cars just driving through in quick manner should not be weighted as highly as those that walk and bike and spend a lot of time in the area.	n/a
641	Dec 06 2020 10:05 AM	I don't understand how near misses will be reported - I've experienced several near misses (cyclist/vehicle) and not reported them because there is no way to do so.	n/a
642	Dec 06 2020 09:58 AM	Return to, previous condition with setarates bike lanes that are not permanent but for the seasonally appropriate, times. Snow removal etc will now be a challenge and thar parking now is dangerous.	n/a

Respondents	Response Date	Responses	Tags
643	Dec 06 2020 09:27 AM	Once Covid-19 is behind us, I think it will be a better time to evaluate what has been done especially to the businesses along the Danforth. At the moment I don't believe that the measures have impacted the Danforth in a positive way. When it's busy, which is all dayit's a mess. I cannot imagine walking, driving, cycling or eating on the Danforth once everyone starts to go out again. The room needed for what the city is trying to achieve is simply not available without removing real estate and redoing the entire strip, in my opinion.	n/a
644	Dec 06 2020 08:51 AM	Measure air quality in a comparable area that does not have car restrictions, and in this area, and compare. I suspect the air quality is better. ☐ I wouldn't put much emphasis on travel time for motor vehicles. If our goal is to get people to stop driving, increasing travel time is a good thing.	n/a
645	Dec 06 2020 08:44 AM	As a pedestrian there are always quite a few older people on the Dangorth and in parts you have to dodge around polls, patios, trees, people, etc. I think there must be accessibility concerns. More benches so people can rest.	n/a
	Dec 06 2020 08:36 AM	Prioritize input from business owners.	n/a
647	Dec 06 2020 07:25 AM	Emissions reduction	n/a

Respondents	Response Date	Responses	Tags
Respondents	Response Date	Making certain you have surveyed those more directly affected by road traffic, small business access on sidewalks and those shops that require entry to shops to choose - and giving guidelines and then allowing businesses to find the way to safely control numbers entering, safe-distancing, etc., etc. PLEASE to keep the shops and restaurants open again, albeit at a seriously diminished numbers allowed inside. Total lock=down is very hard for everyone, and there are, realistically, ways to make shop and restaurant owners 'fix' their establishments for safe participation. PLEASE remember that the tests ABSOLUTELY cannot differentiate one virus we successfully healed from last month, last year, etc. and should NOT be the reference points for the level of controlling and locking down that is NOT necessary, if owners take greater responsibility according to the measures you set. Thank you for the opportunity to express my concerns and the fear-mongering being allowed and seemingly	Tags
648	Dec 05 2020 11:54 PM	encouraged by avoiding the Truth about testing. J. Constance	n/a
	Dec 05 2020 10:32 PM	Ticketing records related to speeding, illegal parking, illegal turns, etc.	n/a
650	Dec 05 2020 09:56 PM	COVID will definitely make a baseline comparison difficult.   How do you plan to include equity in your evaluation?	n/a
651	Dec 05 2020 07:49 PM	Comparison of data is to previous year. This is inaccurate comparison as more people in general are biking / walking and less are driving / taking transit in general due to COVID. Suggest the study be extended to see a comparison once a vaccine is released and normal behaviour resumes.	n/a

Respondents	Response Date	Responses	Tags
		We need a stronger element of nature and more	
		trees and mature trees to cool the areas along the	
		sidewalks and to create a more livable and	
		comfortable environment for patios and	
		pedestrians. Crossing the street is far too	
		confusing with so many different lanes of activities	
		on both sides of the street. This is more bike	
		friendly than pedestrian friendly which is not good	
652	Dec 05 2020 06:44 PM	for business and/or customers accessing both sides of the street.	n/a
032	Dec 03 2020 00.44 F W	Climate impact: Relative in-/decrease of CO2	II/a
653	Dec 05 2020 06:22 PM	footprint	n/a
	D00 00 2020 00.22 1 W	Encourages engagement with the neighbourhood/	11/4
654	Dec 05 2020 05:30 PM	promotes a more liveable city.	n/a
		Also measure street noise. I have found that 1 lane	
		means less people cutting each other off or trying	
		to zip around each other at lights. Way less	
655	Dec 05 2020 04:49 PM	honking and people yelling.	n/a
		There should be some discussion of e-bike and e-	
		scooter traffic. They are really fast. Eco-friendly	
0.50	D 05 0000 04 00 D14	transportation but where should they be? In bike	,
656	Dec 05 2020 04:28 PM	lane? on road?	n/a
		The volume counts need to occur at multiple	
		different times in the day and include weekdays and weekends. Safety needs to include	
657	Dec 05 2020 03:30 PM	pedestrians and cyclists, not just car collisions.	n/a
001	DCC 03 2020 03.30 1 W	send someone to actually count the number of	11/4
		bicycles that use the bike lanes. Also count and	
		observe how many times cars turn right without	
		seeing bikes because of parked cars blocking their	
		view and bikes ding there bells. Also listen for the	
		pleasant yelling of bike riders as they yell at other	
658	Dec 05 2020 02:44 PM	bike for going to slow, etc.	n/a
659	Dec 05 2020 02:16 PM	Access to parks, plazas, or gathering spaces.	n/a

Respondents	Response Date	Responses	Tags
	Dec 05 2020 01:56 PM	<ol> <li>Significantly improving the green light traffic signal timing of all traffic lights to offset the greatly increased motor vehicle congestion that's subsequently developed from reducing the previous two lanes of vehicle movement down to one.□</li> <li>Implementing better police enforcement of Highway Traffic Act Laws re cyclists who frequently pay little(or no) attention to monitoring their own personal safety and, by extension, to other users of the road; eg: not having or using a warning bell/hornnot adhering to traffic signs or signals at intersectionsriding at night WITHOUT having any front or rear vehicle lightsriding while wearing</li> </ol>	
	Dec 05 2020 01:30 PM	earphones & listening to music or talking, etc, etc!!!  Dealing with snow clearing	n/a n/a
	Dec 05 2020 01:32 PM	N/A	n/a
	Dec 05 2020 01:31 PM	No.	n/a
		Impact on occupied stores, also what business are here, lease time frame, types of business and improvement aims.   Impact of empty stores.   Impact on rental accommodation (above stores, on Danforth and rear areas and lanes) and a	
	Dec 05 2020 01:29 PM	demographic analysis	n/a
665	Dec 05 2020 12:07 PM	No.	n/a

Respondents Re	esponse Date	Responses	Tags
		If you are adamant about having the bike lanes, use them during the summer months. I believe though, that it would be better to have them on side streets, not Danforth, Yonge, or main streets. Main streets have the commercial establishments, which many come from other cities, with their vehicles. Therefore, there must be more parking available to those. Also, we have a lot of Baby Boomers who mostly drive. They are spenders, they do not bike. They want to find parking and when they do not, they get frustrated and do not come down to the Danforth for a long time. Also, if an ambulance would come there, it would be difficult to go down on the Danforth. The Don Valley, is big enough to create bike lanes so people can use to go downtown. You do not need the Danforth. Plus, all your efforts go for nothing, during the winter months, where we have the snow. Most store their bikes for the winter and use transit. So those bike lanes, are a waste. Also, the patios are the best thing that came out of this. You need to support the business owners more. The patio licence application, should be a 24 hour turn around, not months. They should be allowed heaters, and awnings and anything else they need to survive.	n/a
	ec 05 2020 11:56 AM	Continue online surveys. Use several different designs for inplementing complete streets in different sections of Danforth for one month to let pedestrians, cyclists, drivers; etc. experience these and then compare the models/designs and rate them. Make sure you include people with disabilities/who are differently abled and their allies and organizations in all of your consultations (e.g., people with intellectual/developmental, physical, deafness, visual impairment, cognitive, mental health, etc. disabilities should be included.) for example, the current pilot seems to exclude accessibility for many visually impaired persons as it is extremely hard to navigate all the street patios, bicycle lanes, planters, recycle/garbage bins etc. These considerations should be added to the evaluation criteria.	n/a
		no	n/a
		No	n/a

Respondents	Response Date	Responses	Tage
Respondents	Response Date	intesponses	Tags
		Impact to Pedestrian traffic flow. Unintended	
		consequences of changes that were not	
670	Dec 05 2020 10:52 AM	anticipated that affect movement/ safety of people.	n/a
0.0	200 00 2020 10.02 / WI	anticipated that alloct movement carety of poople.	11/4
		perhaps better division between bikes and sidewalk	
671	Dec 05 2020 10:23 AM	in some areas to keep pedestrians off the lane	n/a
071	Dec 03 2020 10.23 AW	Visual stimulation - so many cautions to consider	II/a
		and check when driving (ie: pedestrians, bikes,	
		- · ·	
672	Dec 05 2020 10:05 AM	other cars, cross gurards, etc.) - where to look	n/a
		before making a turn	
6/3	Dec 05 2020 09:58 AM	let the business owners decide.	n/a
07.4	D 05 0000 00 00 AM	Pedestrian traffic. Danforth is a busy foot traffic	1 -
674	Dec 05 2020 09:38 AM	path and there are still some pinch points	n/a
	D 05 0000 00 00 11:	Seek more advice from motorists and other road	,
675	Dec 05 2020 09:29 AM	users including delivery companies.	n/a
		actually have more parking and use a disability specialist to consult with the needs of anyone else who is not a cyclist, you missed this. remove cement barriers and physical barriers and do not have the parking lanes so narrow so that drivers step into the only 1 lane which is live traffic. Also remove the wide sweeping barriers for lanes that turn onto danforth, that pushes cars right out to the oncoming traffic and be mindful that you can't ask people to walk to around all of the stupid objects you know have placed on the road to get to a sidewalk when they are challenged. Has anyone even thought about emergency vehicles and how that right now no one can even move over to the side of the road b/c of how you have designed this, EVERYWHERE? you have landlocked an entire city, except for cyclists. Firetrucks and ambulances are litterally stuck because no one can actually pull over, b/c you created real cement barriers or patios and everything is one lane, so its solid traffic and we are in a pandemic, so imagine what this looks like down the road, its a total nightmare already. Why is no one thinking about anything else but bikes in a country with aging population and winter half of the year? Is the mayors office that biased	
676	Dec 05 2020 09:19 AM	due to his love of biking??? or how much are lobbyists paying for this?	n/a
	Dec 05 2020 08:50 AM	Remove the bicycle lanes.	n/a
6//	Dec 03 2020 06:30 AIVI	nemove the bicycle lattes.	11/a

Respondents	Response Date	Responses	Tags
678	Dec 05 2020 08:12 AM	Talk to small business owners	n/a
		Incremental maintenance cost (Aka long term cost	
		and responsibilities for upkeep to ensure the	
		complete street looks and functions well the first	
679	Dec 05 2020 08:03 AM	day and 5, 10, 20 years later	n/a
		Get city planners to do a comparison with other	
600	Dag 05 0000 07:00 AM	cities that have great "destination" streets to see	
680	Dec 05 2020 07:33 AM	where the Danforth stills falls short of the very best.	n/a
604	Doo 05 2020 06:02 AM	Impact to adjacent streets - speed of vehicles	n/o
	Dec 05 2020 06:03 AM	more bike lance. like	n/a
682	Dec 05 2020 12:01 AM	more bike lanes - like	n/a
600	Dec 04 2020 11:59 PM	Stop changing things that already worked fine.	n/c
683	Dec 04 2020 11:59 PW	John Tory has lost my vote. I'm now driving on Mortimer and Gerrard whenever	n/a
		possible to avoid Danforth. Increased traffic and	
		travel times on alternate routes need to be	
684	Dec 04 2020 10:57 PM	considered.	n/a
004	DCC 04 2020 10.37 1 W	Right on red turn restrictions. and dedicated	II/a
685	Dec 04 2020 10:10 PM	phasing to reduce risk to pedestrians, cyclists	n/a
000	D00 04 2020 10.10 1 W	Interview pedestrians and cyclists to see if they	TI/G
		qualitatively feel safer (and better protected from	
		vehicles) walking and cycling in the area. Interview	
		those who use mobility devices to ensure their	
686	Dec 04 2020 09:45 PM	access has also been improved.	n/a
		Only that it should be evaluated outside of	
687	Dec 04 2020 09:43 PM	pandemic restrictions	n/a
		Let's see it through a few years of pandemic	
688	Dec 04 2020 09:21 PM	recovery before coming to firm conclusions.	n/a
689	Dec 04 2020 09:20 PM	survey of impacts on local businesses	n/a
		Not really. The issue is going to be conflict	
690	Dec 04 2020 09:18 PM	between cars and cyclists and pedestrians.	n/a
691	Dec 04 2020 09:03 PM	Scrap it	n/a
692	Dec 04 2020 08:48 PM	No	n/a
		Level of satisfaction by local business owners,	
		pedestrians, cyclists, drivers (this is slightly	
		different than perception which is perceived rather	
693	Dec 04 2020 08:39 PM	than felt)	n/a
		I did not see evidence that accessibility was a	
		significant criterion in either planning or evaluation.	
	Dec 04 2020 08:36 PM	It should be included.	n/a
	Dec 04 2020 08:19 PM	Stakeholder satisfaction	n/a
696	Dec 04 2020 08:15 PM	More Intuitive design for drivers, less confusing	n/a

Travel speed on danforth and adjacent streets. Type of vehicles on adjacent streets (passenger, heavy goods, light goods)  I believe zoning changes should make new buildings/condos and Reno's to stores have an additional setback on street level to create more sidewalk pedestrian/public space.  Don't manipulate the data to support the local councilor's fantasy ideas, the way that you usually do.  Stop trying to socially engineer things in the way you want to see it. Before you do thing, please engage the community and leave your biases at hom.  It should be evaluated based on the ability of emergency vehicles to get through, which I believe must be very impaired by the lane reductions and	nts	Response Date	Responses	Tags
Type of vehicles on adjacent streets (passenger, heavy goods, light goods)  I believe zoning changes should make new buildings/condos and Reno's to stores have an additional setback on street level to create more sidewalk pedestrian/public space.  Don't manipulate the data to support the local councilor's fantasy ideas, the way that you usually do.  Stop trying to socially engineer things in the way you want to see it. Before you do thing, please engage the community and leave your biases at hom.  It should be evaluated based on the ability of emergency vehicles to get through, which I believe must be very impaired by the lane reductions and		rtooponeo Dato		lago
I believe zoning changes should make new buildings/condos and Reno's to stores have an additional setback on street level to create more sidewalk pedestrian/public space.  Don't manipulate the data to support the local councilor's fantasy ideas, the way that you usually do.  Stop trying to socially engineer things in the way you want to see it. Before you do thing, please engage the community and leave your biases at hom.  It should be evaluated based on the ability of emergency vehicles to get through, which I believe must be very impaired by the lane reductions and			The state of the s	
buildings/condos and Reno's to stores have an additional setback on street level to create more sidewalk pedestrian/public space.  Don't manipulate the data to support the local councilor's fantasy ideas, the way that you usually do.  Stop trying to socially engineer things in the way you want to see it. Before you do thing, please engage the community and leave your biases at hom.  It should be evaluated based on the ability of emergency vehicles to get through, which I believe must be very impaired by the lane reductions and	697	Dec 04 2020 08:11 PM	heavy goods, light goods)	n/a
additional setback on street level to create more sidewalk pedestrian/public space.  Don't manipulate the data to support the local councilor's fantasy ideas, the way that you usually do.  Stop trying to socially engineer things in the way you want to see it. Before you do thing, please engage the community and leave your biases at hom.  It should be evaluated based on the ability of emergency vehicles to get through, which I believe must be very impaired by the lane reductions and			I believe zoning changes should make new	
2020 08:06 PM sidewalk pedestrian/public space.  Don't manipulate the data to support the local councilor's fantasy ideas, the way that you usually do.  Stop trying to socially engineer things in the way you want to see it. Before you do thing, please engage the community and leave your biases at hom.  It should be evaluated based on the ability of emergency vehicles to get through, which I believe must be very impaired by the lane reductions and			buildings/condos and Reno's to stores have an	
Don't manipulate the data to support the local councilor's fantasy ideas, the way that you usually do.  Stop trying to socially engineer things in the way you want to see it. Before you do thing, please engage the community and leave your biases at hom.  It should be evaluated based on the ability of emergency vehicles to get through, which I believe must be very impaired by the lane reductions and			additional setback on street level to create more	
councilor's fantasy ideas, the way that you usually do.  Stop trying to socially engineer things in the way you want to see it. Before you do thing, please engage the community and leave your biases at hom.  It should be evaluated based on the ability of emergency vehicles to get through, which I believe must be very impaired by the lane reductions and	698	Dec 04 2020 08:06 PM	sidewalk pedestrian/public space.	n/a
2020 08:00 PM do.  Stop trying to socially engineer things in the way you want to see it. Before you do thing, please engage the community and leave your biases at hom.  It should be evaluated based on the ability of emergency vehicles to get through, which I believe must be very impaired by the lane reductions and			Don't manipulate the data to support the local	
Stop trying to socially engineer things in the way you want to see it. Before you do thing, please engage the community and leave your biases at hom.  It should be evaluated based on the ability of emergency vehicles to get through, which I believe must be very impaired by the lane reductions and			councilor's fantasy ideas, the way that you usually	
you want to see it. Before you do thing, please engage the community and leave your biases at hom.  It should be evaluated based on the ability of emergency vehicles to get through, which I believe must be very impaired by the lane reductions and	699	Dec 04 2020 08:00 PM	do.	n/a
engage the community and leave your biases at hom.  It should be evaluated based on the ability of emergency vehicles to get through, which I believe must be very impaired by the lane reductions and			Stop trying to socially engineer things in the way	
2020 07:47 PM hom. n/a  It should be evaluated based on the ability of emergency vehicles to get through, which I believe must be very impaired by the lane reductions and			you want to see it. Before you do thing, please	
It should be evaluated based on the ability of emergency vehicles to get through, which I believe must be very impaired by the lane reductions and			engage the community and leave your biases at	
emergency vehicles to get through, which I believe must be very impaired by the lane reductions and	700	Dec 04 2020 07:47 PM	hom.	n/a
emergency vehicles to get through, which I believe must be very impaired by the lane reductions and				
must be very impaired by the lane reductions and				
· · ·				
			· · · · · · · · · · · · · · · · · · ·	
3 1 3 3	701	Dec 04 2020 07:42 PM		n/a
Timings for loading and unloading to be set to		D 04 0000 07 00 DM		,
2020 07:38 PM Tallow more customer parking In/a	702	Dec 04 2020 07:38 PM	allow more customer parking.	n/a
and the determine parking.			Competition on the bound to mot anyoned manufacture the	
Sometimes it's hard to get around people on the	702	Dog 04 2020 07:21 DM	· · · · · · · · · · · · · · · · · · ·	n/o
Sometimes it's hard to get around people on the sidewalks. Lots of people stepping in the bike	703	Dec 04 2020 07.31 PIVI	•	II/a
Sometimes it's hard to get around people on the sidewalks. Lots of people stepping in the bike lanes. Sometimes it's not clear where you can park. n/a				
Sometimes it's hard to get around people on the sidewalks. Lots of people stepping in the bike lanes. Sometimes it's not clear where you can park. I struggle with the traffic along the danforth and the			· ·	
Sometimes it's hard to get around people on the sidewalks. Lots of people stepping in the bike lanes. Sometimes it's not clear where you can park. I struggle with the traffic along the danforth and the spillover to residential streets. I question whether				
Sometimes it's hard to get around people on the sidewalks. Lots of people stepping in the bike lanes. Sometimes it's not clear where you can park.  I struggle with the traffic along the danforth and the spillover to residential streets. I question whether the benefit of having cycle lanes is worth limiting	704	Dec 04 2020 07:21 PM		n/a
Sometimes it's hard to get around people on the sidewalks. Lots of people stepping in the bike lanes. Sometimes it's not clear where you can park.  I struggle with the traffic along the danforth and the spillover to residential streets. I question whether the benefit of having cycle lanes is worth limiting the number of lanes on the danforth during rush	704	DC0 04 2020 07.211 W	nour.	TI/ G
Sometimes it's hard to get around people on the sidewalks. Lots of people stepping in the bike lanes. Sometimes it's not clear where you can park.  I struggle with the traffic along the danforth and the spillover to residential streets. I question whether the benefit of having cycle lanes is worth limiting the number of lanes on the danforth during rush			Toronto spends too much time, energy and money	
Sometimes it's hard to get around people on the sidewalks. Lots of people stepping in the bike lanes. Sometimes it's not clear where you can park.  I struggle with the traffic along the danforth and the spillover to residential streets. I question whether the benefit of having cycle lanes is worth limiting the number of lanes on the danforth during rush hour.  2020 07:21 PM hour.			•	
Sometimes it's hard to get around people on the sidewalks. Lots of people stepping in the bike lanes. Sometimes it's not clear where you can park.  I struggle with the traffic along the danforth and the spillover to residential streets. I question whether the benefit of having cycle lanes is worth limiting the number of lanes on the danforth during rush hour.  Na  Toronto spends too much time, energy and money				
Sometimes it's hard to get around people on the sidewalks. Lots of people stepping in the bike lanes. Sometimes it's not clear where you can park.  I struggle with the traffic along the danforth and the spillover to residential streets. I question whether the benefit of having cycle lanes is worth limiting the number of lanes on the danforth during rush hour.  Toronto spends too much time, energy and money on pilot projects and writing costly, "official" reports				
Sometimes it's hard to get around people on the sidewalks. Lots of people stepping in the bike lanes. Sometimes it's not clear where you can park.  I struggle with the traffic along the danforth and the spillover to residential streets. I question whether the benefit of having cycle lanes is worth limiting the number of lanes on the danforth during rush hour.  Toronto spends too much time, energy and money on pilot projects and writing costly, "official" reports with taxpayer's money, instead of just getting on			· · · · · · · · · · · · · · · · · · ·	
Sometimes it's hard to get around people on the sidewalks. Lots of people stepping in the bike lanes. Sometimes it's not clear where you can park.  I struggle with the traffic along the danforth and the spillover to residential streets. I question whether the benefit of having cycle lanes is worth limiting the number of lanes on the danforth during rush hour.  Toronto spends too much time, energy and money on pilot projects and writing costly, "official" reports with taxpayer's money, instead of just getting on with installing a complete city wide, connected and			i.	
Sometimes it's hard to get around people on the sidewalks. Lots of people stepping in the bike lanes. Sometimes it's not clear where you can park. I struggle with the traffic along the danforth and the spillover to residential streets. I question whether the benefit of having cycle lanes is worth limiting the number of lanes on the danforth during rush hour.  Toronto spends too much time, energy and money on pilot projects and writing costly, "official" reports with taxpayer's money, instead of just getting on with installing a complete city wide, connected and protected bike lanes. Other cities do better than				
Sometimes it's hard to get around people on the sidewalks. Lots of people stepping in the bike lanes. Sometimes it's not clear where you can park.  I struggle with the traffic along the danforth and the spillover to residential streets. I question whether the benefit of having cycle lanes is worth limiting the number of lanes on the danforth during rush hour.  Toronto spends too much time, energy and money on pilot projects and writing costly, "official" reports with taxpayer's money, instead of just getting on with installing a complete city wide, connected and protected bike lanes. Other cities do better than Toronto, a so called "world class city". Yes, TO is			_ · · · · · · · · · · · · · · · · · · ·	
Sometimes it's hard to get around people on the sidewalks. Lots of people stepping in the bike lanes. Sometimes it's not clear where you can park. I struggle with the traffic along the danforth and the spillover to residential streets. I question whether the benefit of having cycle lanes is worth limiting the number of lanes on the danforth during rush hour.  Toronto spends too much time, energy and money on pilot projects and writing costly, "official" reports with taxpayer's money, instead of just getting on with installing a complete city wide, connected and protected bike lanes. Other cities do better than			politicking. If we don't have the imagination to	
Sometimes it's hard to get around people on the sidewalks. Lots of people stepping in the bike lanes. Sometimes it's not clear where you can park.  I struggle with the traffic along the danforth and the spillover to residential streets. I question whether the benefit of having cycle lanes is worth limiting the number of lanes on the danforth during rush hour.  Toronto spends too much time, energy and money on pilot projects and writing costly, "official" reports with taxpayer's money, instead of just getting on with installing a complete city wide, connected and protected bike lanes. Other cities do better than Toronto, a so called "world class city". Yes, TO is comparatively one of the worlds great cities, but squanders much of its vast potential, dithering and			figure things out for ourselves in a visionary way,	
Sometimes it's hard to get around people on the sidewalks. Lots of people stepping in the bike lanes. Sometimes it's not clear where you can park.  I struggle with the traffic along the danforth and the spillover to residential streets. I question whether the benefit of having cycle lanes is worth limiting the number of lanes on the danforth during rush hour.  Toronto spends too much time, energy and money on pilot projects and writing costly, "official" reports with taxpayer's money, instead of just getting on with installing a complete city wide, connected and protected bike lanes. Other cities do better than Toronto, a so called "world class city". Yes, TO is comparatively one of the worlds great cities, but squanders much of its vast potential, dithering and politicking. If we don't have the imagination to			then just copy the best aspects of other real world	
Sometimes it's hard to get around people on the sidewalks. Lots of people stepping in the bike lanes. Sometimes it's not clear where you can park.  I struggle with the traffic along the danforth and the spillover to residential streets. I question whether the benefit of having cycle lanes is worth limiting the number of lanes on the danforth during rush hour.  Toronto spends too much time, energy and money on pilot projects and writing costly, "official" reports with taxpayer's money, instead of just getting on with installing a complete city wide, connected and protected bike lanes. Other cities do better than Toronto, a so called "world class city". Yes, TO is comparatively one of the worlds great cities, but squanders much of its vast potential, dithering and politicking. If we don't have the imagination to figure things out for ourselves in a visionary way,				
Sometimes it's hard to get around people on the sidewalks. Lots of people stepping in the bike lanes. Sometimes it's not clear where you can park.  I struggle with the traffic along the danforth and the spillover to residential streets. I question whether the benefit of having cycle lanes is worth limiting the number of lanes on the danforth during rush hour.  Toronto spends too much time, energy and money on pilot projects and writing costly, "official" reports with taxpayer's money, instead of just getting on with installing a complete city wide, connected and protected bike lanes. Other cities do better than Toronto, a so called "world class city". Yes, TO is comparatively one of the worlds great cities, but squanders much of its vast potential, dithering and politicking. If we don't have the imagination to figure things out for ourselves in a visionary way,			class cities that have done it. My evaluation is, stop	
	703	Dec 04 2020 07:38 PM  Dec 04 2020 07:31 PM  Dec 04 2020 07:21 PM	Sometimes it's hard to get around people on the sidewalks. Lots of people stepping in the bike lanes. Sometimes it's not clear where you can park. I struggle with the traffic along the danforth and the spillover to residential streets. I question whether the benefit of having cycle lanes is worth limiting the number of lanes on the danforth during rush hour.  Toronto spends too much time, energy and money on pilot projects and writing costly, "official" reports with taxpayer's money, instead of just getting on with installing a complete city wide, connected and protected bike lanes. Other cities do better than Toronto, a so called "world class city". Yes, TO is comparatively one of the worlds great cities, but squanders much of its vast potential, dithering and	
2020 07:42 DM   encouragement of parking along the route	704	Dog 04 2020 07:42 DM	must be very impaired by the lane reductions and	n/a
must be very impaired by the lane reductions and				
must be very impaired by the lane reductions and			It should be evaluated based on the ability of	
emergency vehicles to get through, which I believe must be very impaired by the lane reductions and	, , ,	2020 01111 1 111		.,, 4
emergency vehicles to get through, which I believe must be very impaired by the lane reductions and	700	Dec 04 2020 07:47 PM		n/a
hom. n/a  It should be evaluated based on the ability of emergency vehicles to get through, which I believe must be very impaired by the lane reductions and			,	
engage the community and leave your biases at hom.  It should be evaluated based on the ability of emergency vehicles to get through, which I believe must be very impaired by the lane reductions and				
you want to see it. Before you do thing, please engage the community and leave your biases at hom.  It should be evaluated based on the ability of emergency vehicles to get through, which I believe must be very impaired by the lane reductions and	699	Dec 04 2020 08:00 PM	do.	n/a
Stop trying to socially engineer things in the way you want to see it. Before you do thing, please engage the community and leave your biases at hom.  It should be evaluated based on the ability of emergency vehicles to get through, which I believe must be very impaired by the lane reductions and			· · · · · · · · · · · · · · · · · · ·	
councilor's fantasy ideas, the way that you usually do.  Stop trying to socially engineer things in the way you want to see it. Before you do thing, please engage the community and leave your biases at hom.  It should be evaluated based on the ability of emergency vehicles to get through, which I believe must be very impaired by the lane reductions and			·	
Don't manipulate the data to support the local councilor's fantasy ideas, the way that you usually do.  Stop trying to socially engineer things in the way you want to see it. Before you do thing, please engage the community and leave your biases at hom.  It should be evaluated based on the ability of emergency vehicles to get through, which I believe must be very impaired by the lane reductions and	698	Dec 04 2020 08:06 PM		n/a
2020 08:06 PM sidewalk pedestrian/public space.  Don't manipulate the data to support the local councilor's fantasy ideas, the way that you usually do.  Stop trying to socially engineer things in the way you want to see it. Before you do thing, please engage the community and leave your biases at hom.  It should be evaluated based on the ability of emergency vehicles to get through, which I believe must be very impaired by the lane reductions and				
additional setback on street level to create more sidewalk pedestrian/public space.  Don't manipulate the data to support the local councilor's fantasy ideas, the way that you usually do.  Stop trying to socially engineer things in the way you want to see it. Before you do thing, please engage the community and leave your biases at hom.  It should be evaluated based on the ability of emergency vehicles to get through, which I believe must be very impaired by the lane reductions and				
buildings/condos and Reno's to stores have an additional setback on street level to create more sidewalk pedestrian/public space.  Don't manipulate the data to support the local councilor's fantasy ideas, the way that you usually do.  Stop trying to socially engineer things in the way you want to see it. Before you do thing, please engage the community and leave your biases at hom.  It should be evaluated based on the ability of emergency vehicles to get through, which I believe must be very impaired by the lane reductions and	697	Dec 04 2020 08:11 PM	, ,	n/a
I believe zoning changes should make new buildings/condos and Reno's to stores have an additional setback on street level to create more sidewalk pedestrian/public space.  Don't manipulate the data to support the local councilor's fantasy ideas, the way that you usually do.  Stop trying to socially engineer things in the way you want to see it. Before you do thing, please engage the community and leave your biases at hom.  It should be evaluated based on the ability of emergency vehicles to get through, which I believe must be very impaired by the lane reductions and			, , ,	
I believe zoning changes should make new buildings/condos and Reno's to stores have an additional setback on street level to create more sidewalk pedestrian/public space.  Don't manipulate the data to support the local councilor's fantasy ideas, the way that you usually do.  Stop trying to socially engineer things in the way you want to see it. Before you do thing, please engage the community and leave your biases at hom.  It should be evaluated based on the ability of emergency vehicles to get through, which I believe must be very impaired by the lane reductions and			Travel speed on danforth and adjacent streets.	
Type of vehicles on adjacent streets (passenger, heavy goods, light goods)  I believe zoning changes should make new buildings/condos and Reno's to stores have an additional setback on street level to create more sidewalk pedestrian/public space.  Don't manipulate the data to support the local councilor's fantasy ideas, the way that you usually do.  Stop trying to socially engineer things in the way you want to see it. Before you do thing, please engage the community and leave your biases at hom.  It should be evaluated based on the ability of emergency vehicles to get through, which I believe must be very impaired by the lane reductions and	nts	Response Date	Responses	Tags

Respondents	Response Date	Responses	Tags
		How are you collecting data on near misses?	
		Traversing Danforth either walking along the	
		sidewalk, crossing the street or driving a car is like	
		being a participant in a video game. It's only a	
		matter of time before you are bumped off. The	
		whole streetscape is chaotic. It used to be the	
	D 0400000000000000000000000000000000000	crown jewel of the city. I'm avoiding it more often	,
706	Dec 04 2020 07:08 PM	now. It's UGLY and unsafe.	n/a
		I think the idea was good but the implementation	
		was not. I feel it's very dangerous for both divers	
		and pedestrians alike. No clear sight lines and	
		dangerous getting out of the car for driver, passenger. The curb are a tripping hazard. Turning	
707	Dec 04 2020 07:03 PM	right or left very dangerous for all.	n/a
	Dec 04 2020 07:01 PM	Install a public bike counter.	n/a
700	Dec 04 2020 07.011 W	mistali a public bike counter.	II/a
		The bike lanes on both sides are crazy it's unsafe	
709	Dec 04 2020 06:53 PM	for pedestrians and overly impedes the car traffic.	n/a
	Dec 04 2020 06:42 PM	no	n/a
	Dec 04 2020 06:41 PM	not at this time	n/a
		Cyclists need to obey the same laws as drivers	
		when it comes to extra lanes & pedestrians.	
		nearly got run over several times by CYCLISTS, on	
		the sidewalk & in the special bike lanes. Too	
		many moving variables for a driver to have to track,	
712	Dec 04 2020 06:38 PM	plus eyes to the rear!!!	n/a
713	Dec 04 2020 06:33 PM	Cancel the entire project!	n/a
714	Dec 04 2020 06:32 PM	no	n/a
		Near misses happen everywhere and quite often	
		within the current model. Key locations are not	
715	Dec 04 2020 06:30 PM	enough.	n/a
		Evaluate the aesthetic aspects of the streetscape,	
	D 04 0000 00 05 514	although there appears to be a lack of qualified	,
	Dec 04 2020 06:25 PM	person to do this.	n/a
717	Dec 04 2020 06:24 PM	No	n/a

Respondents	Response Date	Responses	Tags
	Dec 04 2020 06:20 PM	Yes - Please ensure you track data in sufficient granularity to separate personal mobility tri/quad bikes (seniors), e-bikes, e-motorcycles, regular cycling (non-powered). Presently bike lane is a wildwest with no clear guidelines and is quite unhelpful for pedestrians. Study needs to tease out how to clean this up. Concept is great but need clear regulations AND enforcement. I cannot see why e-bikes and e-motorcycles are allowed to use at all. Should only be for non-powered (by any means) cycling.	n/a
719	Dec 04 2020 06:17 PM	No	n/a
720	Dec 04 2020 06:16 PM	I would count a reduction in motor vehicle traffic as a *positive* indicator.	n/a
721	Dec 04 2020 06:16 PM	Emergency vehicles - any concerns - increase in times to respond to calls	n/a
722	Dec 04 2020 06:14 PM	Growth of business sales□ Number of stores forced to close	n/a
	Dec 04 2020 06:14 PM	Educate pedestrians NOT to stand in cycle lines and to check for cyclists before crossing	n/a
	Dec 04 2020 06:09 PM Dec 04 2020 06:07 PM	Aesthetics, increase in business/restaurant traffic Environmental impact. Contribution to reduction of green house gases.	n/a n/a
	Dec 04 2020 06:06 PM	No	n/a
	Dec 04 2020 02:24 PM	I would actually like the collision data. There were two bike accidents within moments of each other near Pape and Danforth Wed night at 6pm. One where involved a car that had pulled into the biking lane to do a delivery. Clipps a bike. Another with a driver turning into Square Boy - turned into a bike. Another assessment could be tickets issues - parking/driving in a bike lane, illegal stops, etc.	n/a
	Dec 04 2020 02:05 PM Dec 04 2020 12:54 PM	Need right hand left hand turn lanes at all intersections for biker and pedestrian safety and to maintain flow of traffic. crossing the bike lanes well turning needs to have some form of automated traffic control system so drivers don't cut off bikers. There's an additional impact on the safety of pedestrians and cyclists in the bike lanes	n/a n/a
	Dec 04 2020 12:52 PM	Never, ever, ever, rely on neighbourhood Facebook groups	n/a

Respondents	Response Date	Responses	Tags
respondents	ntosponso Bato	Difficult to assess economic impact due to	rugo
		COVID.□	
		Assessment of left hand turn issues (ie single car	
731	Dec 04 2020 12:47 PM	turning delaying many cars)	n/a
720	Dec 04 2020 10:32 AM	Focus less on motor vehicle impacts, because there have been far more cyclists that have been positively impacted by this project than the motorists who have been slowed down. Even if the project added a few minutes to a car's commute, the amount of cars is less than bike lane users. This means that more people have benefitted from a faster and more comfortable commute.	
	Dec 04 2020 10.32 AM  Dec 04 2020 09:35 AM	Patio Occupancy	n/a n/a
133	Dec 04 2020 08.33 AIVI	The economic impact cannot accurately be	ıı/a
		measured due to COVICD 19 coinciding with the	
734	Dec 04 2020 09:15 AM	pilot. How can the two impacts be seperated?	n/a
		Business survey on impact□	
	Dec 04 2020 07:45 AM	Resident survey on impact	n/a
	Dec 04 2020 07:10 AM	vehicle congestion/traffic	n/a
737	Dec 04 2020 03:38 AM	No	n/a
738	Dec 04 2020 02:55 AM	Number of vacant store fronts is an important measure. Higher rent is a positive indicator (more people, more income, more commerce opportunities, stronger micro-economy = more successful businesses who can afford a higher rent).	n/a
720	Dog 02 2020 14.59 DM	You can monitor community groups on Facebook. There are so many who hate these bike lanes. I am neutral, and wanted to give it a chance. I think the bike lanes can be good, with with the patios on the street, there simply was just not enough appear.	7/0
739	Dec 03 2020 11:58 PM	the street, there simply was just not enough space.	n/a
740	Dec 03 2020 10:37 PM	Volume of parking tickets, number of occupied city bike racks, cycle travel time, new vs return visitors at businesses, mode of transport for business customer/ diners etc	n/a
740	Dec 03 2020 10.31 PW	More signage regarding bike lanes to alert drivers	ıı/a
741	Dec 03 2020 10:31 PM	and pedestrians.	n/a
	Dec 03 2020 10:00 PM	No	n/a
174	200 00 2020 10.00 1 W	110	11/ G

Respondents	Response Date	Responses	Tags
		Remove the bike lanes. These cause more traffic	
		jams and cause more pedestrian and vehicle	
		accidents. Danforth was difficult enough to	
		navigate before and since the bike lanes had	
		become a nightmare which makes me and my	
		friends want to avoid the area and go elsewhere to	
743	Dec 03 2020 09:56 PM	shop and dine.	n/a
		Public Perception/Level of Support - give more	
		weight to those who live in the area and then those	
744	Dec 03 2020 09:50 PM	who work in the area and LASTLY, visitors.	n/a
		Disability accesswith the patios and bike lanes I	
		was unable to access businesses safely. Even	
745	Dec 03 2020 08:54 PM	taking a cab down and trying to get out a problem	n/a
		Install cameras at key points to catch driver, cyclist	
	Dec 03 2020 08:50 PM	and pedestrian behavior	n/a
747	Dec 03 2020 08:50 PM	Ignore the businesses complaining.	n/a
		Very disappointed in the fact that you are taking	
		away space from vehicles to accommodate a few	
		individuals. I find those who were using alternate	
		means such as bikes felt entitled to not follow the	
	Dec 03 2020 08:20 PM	law and were arrogant.	n/a
749	Dec 03 2020 08:03 PM	No new suggestions	n/a
		Local ecosystem - at every opportunity, include	
750	Dec 03 2020 07:46 PM	native plants	n/a
,	D 00 0000 07 00 DI	Volume of traffic/parking tickets compared to	,
751	Dec 03 2020 07:26 PM	before implementation	n/a
750	D 00 0000 07 00 DM	Count the number cyclist during the winter	,
	Dec 03 2020 07:09 PM	months. Lost space for divers	n/a
	Dec 03 2020 06:44 PM	N/A	n/a
754	Dec 03 2020 06:34 PM	no	n/a
700	Dag 00 0000 00.47 DM	Capturing economic impact (spending at local	
/55	Dec 03 2020 06:17 PM	stores) based on mode of transportation.	n/a
750	Dec 03 2020 06:05 PM	In safety how emergency vehicles have difficulty	n/c
		with little space.	n/a
757	Dec 03 2020 05:46 PM	Disability drop off and getting into your vehicle	n/a
		Cyclist safety officers or police to watch. Most cyclists ride across cross walks, jump on to the	
		side walk, don't know how to cycle. I've seen	
		cyclists run through red lights and generally not	
		follow the rules of the road which causes issues for	
758	Dec 03 2020 05:26 PM	pedestrians and motor vehicles.	n/a
7 30	230 00 2020 00.20 1 101	podestrialis and motor vornoiss.	7., G
		To show statistics, studies, and reference sites,	
759	Dec 03 2020 05:13 PM	and company names that influence your decisions.	n/a
. 00			, 5.

Respondents	Response Date	Responses	Tags
•	<u> </u>	i ne worse is wnen you open your venicle door	
		after parking the vehicle You are opening or trying	
		to open your vehicle door into a live lane of traffic	
		.Both sides of vehicle, You have to wait for a break	
		in the traffic. Seeing around corners when making	
		a turn if larger vehicles are parked too close to the	
		corner you can not see the bike lane properly.	
		Getting out of your vehicle and approaching the	
		side walk if you have knees like mine nothing to	
		hold onto to safely get up on the side walk. I look	
		for a planter. Too much paint on the road. Also less	
		traffic on the street now, Vehicles have taken to the	
		side streets and if they are late for a very important	
		date they tend to speed on our 30 KM streets to	
		whatever they feel will get them there faster I've	
		seen 89 KM in a 30 KM nice eh. This was not	
		planned out what so ever. I find it very dangerous	
		to travel on. I don't know what the city was thinking	
		when this roadway was planned out. Hey I'm all for	
		bike lanes but the way it was designed it's terrible.	
		Wasn't taking in to consideration for all those who	
		use this roadway. When one drives along traffic	
		shouldn't be tied up like it's tied up now. I don't go	
		that much along the Danforth anymore. This was	
		designed for someone in his 30's that rides his bike	
		to work I traveled one time right along from Bloor	
		and Ossington to Greenwood and I saw on both	
		sides of the street the whole route 5 people on	
760	Dec 03 2020 05:13 PM	bikes and about 500 cars. The road was designed	n/a

Respondents	Response Date	Resnonses	Tans
Respondents	Response Date	As a pedestrian, I have seen a cyclist almost get completely run over by a turning car, that was not looking at the bike lane AT ALL to see if there was someone there. Thankfully the cyclist turned and was not seriously harmed. As a cyclist, every single time I go out I have to swerve and shout at both pedestrians and drivers to remind them that the bike lane is there. Although I understand why the location of the bike lane has changed, there certainly is not enough of a barrier between	Tags
761	Dec 03 2020 05:03 PM	sideway and bike lane to remind pedestrians, and there are definitely not enough indicators to drivers that the bike lane exists. This is extremely dangerous and tedious. I know that reflective strips have been erected on the barriers between parking and biking lanes on some areas of the Danny, but there just hasn't been enough done.	n/a
	Dec 03 2020 04:56 PM	Stop trying to engineer the city. You are making it harder for people to use cars. You've made it incredibly hard for ubers to grab my disabled girlfriend from the curb. She's an amputee and has to crutch all the way down the street to a drop-off point to get picked up because bike lanes have eliminated access to the curb. These have been awful self serving changes marketed as business relief during covid. It is disgusting how you operate.	n/a
763	Dec 03 2020 04:55 PM	None	n/a
764	Dec 03 2020 03:44 PM	I would measure "motor vehicle parking compliance" - ie how often motor vehicles stop/park on bike lanes or pedestrian areas.	n/a
765	Dec 03 2020 03:23 PM	Affordability for residents to both live and shop in area	n/a
	Dec 03 2020 01:25 PM	not sure how "near misses" will be measured. I have had lot of near misses as a pedestrian (and with my young children) in the past - much fewer since the pilot has been implemented, but none of those near misses has ever been reported, so I wonder how you will be measuring this.	n/a

Respondents	Response Date	Responses	Tags
rtoopondonto	rtooponee Dute	Motor Vehicle traffic congestion□	lago
		Bikes riding in traffic lane, taxis/ubers blocking	
		traffic, too tight driving conditions absolute	
		nightmare when EMS shows up, I've stopped	
		shopping here because I like to take to carry	
		purchased items but now less parking and almost	
		impossible to parallel park with concrete blocks on	
		street, why so many parking spaces blocked with	
		white stripes? Does the city need parking ticket	
		revenue. Bulk of people accessing this street	
		overwhelming still motor vehicles. Everyone has	
		benefited from this except majority motor vehicle	
		drivers only got stick. Give them some carrot too.	
		Then vehicles will buy in otherwise nothing in it for us. □	
		Health study of pollution effecting diners on road	
		side patios. More congestion, more stopped and	
		idling traffic then ever. This is main east/west	
		thoroughfare why put all this congestion here?	
		Open Danforth back up, bicyclists should ride	
		along much less busy, especially as it relates to	
767	Dec 03 2020 12:53 PM	store fronts and pedestrians, Dundas Ave.	n/a
		GO DOOR TO DOOR ON DANFORTH AND ASK	
		THE STORE OWNERS THEIR OPINION. GET	
		CAR DAMAGE SPECS ON PARKING. GET BIKE	
		SPECS ON PEOPLE HURTING THEMSELVES	
		ON CONCRETE BARRICADES. GET	
		POLLUTION SPECS AND HOW CARS SITTING	
		IN TRAFFIC AFFECT HEALTH OF PEOPLE ON	
		THE PATIOS. IN L.A., THE CITY HAS	
		DETERMINED THAT PEOPLE LIVING WITHIN	
700	D 00 0000 40 40 DM	500 FEET OF MAJOR ROADWAYS AND	,
	Dec 03 2020 12:46 PM	HIGHWAYS CAUSE CANCER.	n/a
	Dec 03 2020 12:34 PM	Air quality on and around the Danforth	n/a
	Dec 03 2020 11:20 AM	N/A	n/a
	Dec 03 2020 10:06 AM	Rent increases / housing affordability	n/a
772	Dec 03 2020 10:06 AM	No but safety really needs to strongly evaluated	n/a
==0	D 00 0000 40 00 444	It's hard to measure economic impact when it's	/ -
773	Dec 03 2020 10:00 AM	confounded with COVID lockdowns.	n/a
77.4	Dag 00 0000 00:40 AA4	Impact on businesses□	
/74	Dec 03 2020 09:43 AM		n/a

Respondents	Response Date	Responses	Tags
		Toronto has declared a climate emergency so I am surprised not to see an assessment on GHG	
775	Dec 03 2020 09:04 AM	emission impacts and alignment with TransformTO goals of reducing vehicle use for short trips.	n/a
710	DCC 00 2020 03.04 / \(\text{ivi}\)	godis of reddolling verticle doe for short trips.	Π/α
		Environmental improvements (reduced emissions)	
	Dec 03 2020 08:52 AM	& health improvements (more exercise)	n/a
777	Dec 02 2020 11:46 PM	No.	n/a
778	Dec 02 2020 11:17 PM	Re sacetu: Near misses are seldom reported thus aren't a relevant metric	n/a
770	Dec 02 2020 11.17 1 W	Only concern if when cycling and someone is	II/a
779	Dec 02 2020 09:21 PM	getting into/out of car	n/a
780	Dec 02 2020 06:45 PM	Quality of experience	n/a
		I haven't seen anyone monitoring at street level.	
<b>-</b> 0.4	D 00 0000 00 04 DM	Don't forget we're still not back to pre covid levels	,
781	Dec 02 2020 06:01 PM	of transportation.	n/a
782	Dec 02 2020 05:13 PM	this survey was not easy to find. Posters on the street might help	n/a
702	D00 02 2020 00:10 1 W	Parking impact on adjacent streets (because of	TI/ CI
		reduced parking on Danforth)□	
783	Dec 02 2020 05:03 PM	Impact on businesses (especially retail)	n/a
		Given the concept of Complete street I suggest you add sidewalks to the study, pilot and final version.	
		There is a lot of clutter on sidewalk + some areas	
784	Dec 02 2020 04:03 PM	are too challenging to walk through safely.	n/a
		Increase in reluctance of taxpayers to access the	
	D 00 0000 00 40 DM	area and relocation of their business purchases to	,
	Dec 02 2020 03:13 PM	less problematic areas.	n/a
700	Dec 02 2020 02:14 PM	move the bike lanes off of danforth  Count cyclists and pedestrians all along the	n/a
787	Dec 02 2020 02:01 PM	corridor to understand start/destination usage.	n/a
	Dec 02 2020 01:02 PM	Perception of residents	n/a
		Remove the bike lanes as they are underutilized	
		and most cyclists illegally ride on the sidewalk	
789	Dec 02 2020 12:05 PM	anyway.	n/a
		Remove the bike lanes on the Danforth that would work. Look at the winter bike riders what a waste	
		look at ways to remove the bike lanes for the winter	
		months as the number of bikes do not warrant this	
	Dec 02 2020 11:19 AM	space taken away from cars.	n/a
791	Dec 02 2020 11:02 AM	No	n/a

Respondents    Response   Response   In relation to 'motor vehicle traffic congestion' I suggest adding (a) air quality monitoring measures; (b) TTC subway use monitoring to see whether more or fewer people are coming to the Danforth by subway.    Travel time for cyclists. When cycling Danforth before the changes, I had to travel at a crawl to be able to respond to speeding drivers. Now I can travel at a good speed with less interruption. Indicators of the value of the street for commuting of all vehicles, not just cars, is important.
before the changes, I had to travel at a crawl to be able to respond to speeding drivers. Now I can travel at a good speed with less interruption.  Indicators of the value of the street for commuting of all vehicles, not just cars, is important. □  Living on an adjacent street, I have noted that the Green P at the bottom of the street is rarely full.  The parking availability on Danforth seems to have increased with parking available on both sides of
the street all day.  One lane has slowed cars down, making the street feel safer. In addition, because there is only one lane, impatient drivers can;t pull out and whiz past other drivers. That makes the road much safer for everyone else. Everyone has clearly marked lanes: pedestrians, cyclists and drivers. Much easier and safer to navigate.
794 Dec 02 2020 09:26 AM n/a  Has this improved business experience on the  Danforth. are locals seeing an increase in sales.  How this affects the streets directly North of  Danforth regarding parking and lack of it for
residents  comparison of # of people moved from A to B in different modes. travel time needs to be reconsidered. What is impact of 5 mins extra time for driver if it saves a life? how you weight these is very important. and there is historical bias to motorized vehicles. What value does 5 min delay have economically, health-wise, safety-wise. I would suggest you look at average speed and changes in driving behaviour that the new street design brings. □  796 Dec 02 2020 12:34 AM
Resident and visitor satisfaction with the

Respondents	Response Date	Responses	Tags
rtoopondonto	Trooponoo Bato	Talk to the retailers on the Danforth. The are not in	- ago
		favour of this project. No one is getting on the	
		subway these days and the population is aging.	
		They are not about to hop on a bike. They will	
798	Dec 01 2020 10:21 PM	drive. Make the Danforth more accessible via car.	n/a
		Equity should be evaluated. Is there a way to	
		enable more economic activity that has lower fixed	
799	Dec 01 2020 10:17 PM	and startup costs. Stands and pop ups for example.	n/a
		Evaluate the cycle lanes and intersections against	
		standards in e.g. Netherlands. Where do we fall	
		short, and why are we not implementing safer	
800	Dec 01 2020 09:26 PM	infrastructure, e.g. protected intersections?	n/a
		Mobility ease & access for those who are mobility	
801	Dec 01 2020 09:18 PM	challenged, hearing or visually impaired.	n/a
		Yes, I am seeing more and more closed and for	
		rent signs. I would like feed back from the owners	
		who closed up. I would like to know if once they	
		opened again, if this project impacted them	
		negatively. A qualitative study, one that would allow	
		the previous business owners to tell their stories to	
		isolate why they had to close outside of the	
	Dec 01 2020 09:16 PM	pandemic.	n/a
803	Dec 01 2020 08:30 PM	N/A	n/a
		I would like to see a street by street evaluation of	
		hazards of the existing pilot (i.e. unprotected	
		intersection, bus stop in bike lane, gap in	
		protection, lack of bicycle signals, lack of shorter	
004	D = - 04 0000 00:40 DN4	crossing distances, walking leading signals, etc)	
804	Dec 01 2020 08:19 PM	and proposal to correct these in the final design	n/a
005	D 04 0000 00:47 DN4	survey the length and time of vehicle backups.	/ -
	Dec 01 2020 08:17 PM	Traffic lights a problem. Left turning a problem	n/a
806	Dec 01 2020 08:10 PM	no	n/a
007	Dog 01 2020 00:00 DM	yes, do this evaluation between Woodbine and	nlo
	Dec 01 2020 08:09 PM	Main, the worst section of this project.	n/a
	Dec 01 2020 08:05 PM	none	n/a
809	Dec 01 2020 08:02 PM	monitoring pollution and noise	n/a
		We need to get the counts. You said you added	
040	Doc 01 2020 07:05 DM	counters but nothing reporter yetcyclists,	n/o
010	Dec 01 2020 07:05 PM	pedestrians and cars.	n/a
		Increase in traffic congestion	
		Delays to emergency vehicles□ Delays to TTC buses during weekend subway	
911	Dec 01 2020 06:18 PM	closures/delays to TTC night bus	n/a
	Dec 01 2020 06:16 PM	Beautification. Walkability.	n/a
012	Dec 01 2020 00.10 PW	Deadinoation. Walkability.	11/a

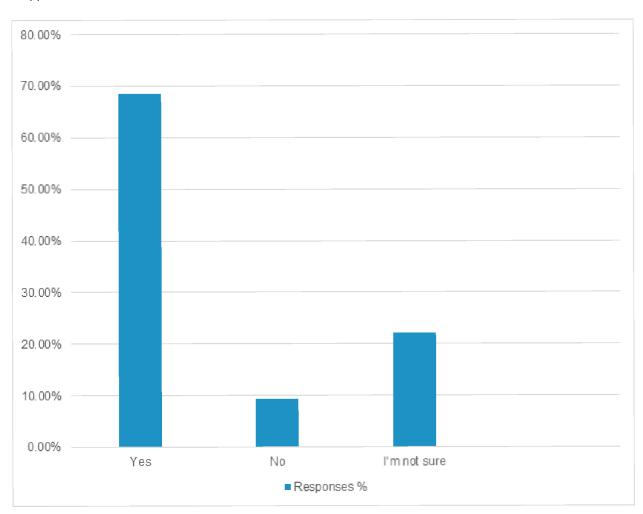
## Danforth Study - Community Meeting 3 Survey

Respondents	Response Date	Responses	Tags
813	Dec 01 2020 05:32 PM	No	n/a
814	Dec 01 2020 04:49 PM	Please do not overweight "travel time" ans more important than safety. Please.	n/a
815	Dec 01 2020 04:42 PM	You need more people, cops, parking enforcement, whoever, ticketing cars for pulling into bike lanes. Block them, ticket them, count them. Stop them.	n/a
816	Dec 01 2020 04:00 PM	How will you get surveys from drivers (truck, van, car)? Did you measure the traffic on Mortimer/Lumsden before and (adjustd for COVID after) and how much extra on Cosburn? Parking revenue pre Covid, post Covid, pre project? Did pedestrian behavior at intersections improve-not walking during do not walk signs?	n/a
		Under the safety criteria, include number of cyclists who must leave bike lane because of obstructions	
817	Dec 01 2020 03:45 PM	liked parked cars, garbage etc.	n/a
818	Dec 01 2020 02:18 PM	No	n/a
819	Dec 01 2020 02:05 PM	As mobility challenged persons how they feel. This is critical.	n/a



## Q 16.Do you feel that the evaluation criteria and measures capture goals of the project?

Answered 2145 Skipped 382



<b>Answer Choices</b>	Responses %	Responses #
Yes	68.44%	1468
No	9.42%	202
I'm not sure	22.14%	475
Other (please specify)	n/a	184

Respondents	Response Date	Other (please specify)	Tags
	·	travel times? Why do we always have to accept	
		travel time going up? I did not find the goal setting	
		very grass-roots. It seemed to be dictated by the	
		planning department right from the very start. It	
		should have been started with a representative wide	
		area survey asking people for specifics about what	
		they personally wanted changed on the Danforth. I	
		think it would have generated a different and simpler	
		set of goals. As stated iin the previous question, I feel	
		very strongly that you should have established	
1	Jan 22 2021 05:28 PM	specific improvement metric targets in order to judge	n/a
		Reducing lanes may help to increase ecological	
		health but these vehicles need to be bypassed in a	
		proper cost effective way so people can come here	
		too. If someone needs to park 10km away, they may	
2	Jan 22 2021 10:35 AM	not be interested to bring the family of all age groups.	n/a
3	Jan 21 2021 04:31 PM	see #13	n/a
		It all depends on who you are trying to please and	
	Jan 21 2021 02:02 PM	what there goals are.	n/a
5	Jan 21 2021 01:52 PM	As above in question 13.	n/a
		I feel like the pandemic will have had a negative effect	
	Jan 21 2021 07:05 AM	on the data	n/a
	Jan 20 2021 09:22 PM	examples	n/a
	Jan 20 2021 08:35 PM	Always prioritize safety please.	n/a
	Jan 19 2021 10:34 PM	yes, but add human rights/health equity impact	n/a
10	Jan 19 2021 09:20 PM	See my comment #13	n/a
	I 40 0004 00-04 DM	otherwise accurately capture the goals stated by the	/ -
11	Jan 19 2021 09:04 PM	city	n/a
		Streets are supposed to be for everyone. Your current	
		"near miss" criteria misses the point. If there is even	
		remotely the perception that a "near miss" could	
42	Jan 18 2021 07:24 PM	occur, kids won't bike. Which means a 0 for "near	n/a
12	Jan 18 2021 07.24 FW	misses", but a complete failure for kid safety.  Partially. There seems to be an over-emphasis on	II/a
		motor vehicle/driver impact that is out of alignment	
		with pilot goals. For example, how does travel time	
		inform the pilot goals of improved safety for	
		vulnerable road users, reducing motor vehicle	
13	Jan 18 2021 02:31 PM	reliance, etc.?	n/a
	Jan 18 2021 01:32 PM	Depends how it is conducted	n/a
	Jan 18 2021 12:59 PM	I walk the laneways rather than the Danforth	n/a
		Yes, however weighting should not be equal when	
		interpreting results. Weighting should correspond with	
		project goals, City Council direction, and societal	
		values, e.g. Vision Zero Road Safety Plan,	
		TransformTO Climate Action Plan, climate crisis,	
		pandemic response measures incl. active	
16	Jan 18 2021 12:04 PM	transportation & supporting small business, etc.	n/a

Respondents	Response Date	Other (please specify)	Tags
		Excessive weighting of measurements on vehicle	
17	Jan 18 2021 09:49 AM	convenience	n/a
		It isn't that I don't agree with the intent of the goals or	
		the evaluation criteria. It is the execution that doesn't	
18	Jan 17 2021 11:10 PM	work from my perspective.	n/a
		Many of the store fronts could look more pleasing and	
40	L 40 0004 00 07 DM	better planned for visual flowtoo many eyesore	
19	Jan 16 2021 09:37 PM	bars!	n/a
		In a normal year, I would say "yes" But I think the	
		results should be considered in the context of	
20	Jan 16 2021 10:33 AM	activities this past year being so different than normal.	n/a
	0dii 10 2021 10:00 7 iivi	Motor vehicle traffic congestion should be	11/4
		disregarded. If we're looking at providing an equitable	
		distribution of public space/uses, then one lane per	
		motor vehicle in each direction is equal to one lane of	
		cycle tracks or sidewalks in each direction. If we're	
		measuring traffic congestion caused by reducing	
		motor vehicle lanes then we're completely missing the	
	Jan 15 2021 01:16 PM	point.	n/a
	Jan 15 2021 08:15 AM	What weighting is applied to each criterion?	n/a
	Jan 14 2021 08:35 PM	Increasing cycling numbers should be higher priority	n/a
	Jan 14 2021 07:35 PM	Add accessibility  Travel time	n/a
25	Jan 14 2021 05:46 PM	Travel time	n/a
		Spending data should take COVID into consideration,	
26	Jan 14 2021 04:04 PM	abnormal limits on hours/capacity of restaurants/shops	n/a
		Again, I think the long term future of the Danforth	,
		should involve densification, and the evaluative	
27	Jan 13 2021 07:51 PM	criterion should expressly consider this metric.	n/a
		Challenging to gauge economic impact during a	
28	Jan 12 2021 05:21 PM	pandemic year	n/a
		Yes but. In a very non average year I think some of	
		those criteria could have more positive impact in a	
		better year. The number of people on the patios and	
		the joyful atmosphere was special. It would be nice to	
		see if that held in a more normal year. People will	
		recognize that a vibrant yet slower main street is good for business and better for the health of the whole	
20	Jan 12 2021 11:39 AM	neighbourhood.	n/a
	Jan 11 2021 09:55 PM	It is a good start	n/a
- 00	55 11 2021 00.00 1 W	Previous two lane rush hour traffic was good but now	.,, \
31	Jan 11 2021 08:39 PM	I zig zag thru residential side streets.	n/a
		Since this is all happening during the COVID-19	
		pandemic, how can it be fairly assessed compared to	
32	Jan 11 2021 08:21 PM	pre-pandemic data?	n/a

Respondents	Response Date	Other (please specify)	Tags
	·	COVID-19 induced reductions in traffic counts will	
		make it difficut to assess until society returns to	
33	Jan 11 2021 08:14 PM	08:14 PM normal.	
		Generally, yes - although I'm not clear how it	
34	Jan 11 2021 07:17 PM	evaluated its impact on COVID.	
	Jan 11 2021 03:31 PM	With exception of visual appearance.	n/a n/a
		I think the goals need to explicitly take into account	
		the health and accessibility risks or barriers that that it	
36	Jan 11 2021 01:57 PM	currently and potentially presents	n/a
		Given COVID-19, the economic impact findings may	,
		be questionable/suspect. We all know businesses all	
		over the city are suffering, and it would be difficult to	
		extrapolate negative economic performance on the	
37	Jan 10 2021 03:41 PM	Pilot.	n/a
<u> </u>		Health improvements from exercise and reduced	. ,, =
38	Jan 10 2021 01:01 PM	pollution with increased safe cycling	n/a
	Jan 09 2021 04:28 PM	Covid and Non covid will be very different	n/a
	001100202101.201101	As above, can you capture some of the intangibles	11,74
		about how people might relate differently to the	
40	Jan 09 2021 03:51 PM	Danforth as less of a speedway and more enjoyable.	n/a
	Screw drivers. Danforth should be a Main Street, not		11/4
41	Jan 09 2021 03:06 PM	a freeway.	n/a
71	0011 00 2021 00:001 W	Collisions fail to measure the dangers the cyclists and	11/4
		pedestrians face every day. Every cyclist has several	
		near-collision stories, but not all have filed collision	
		reports. My partner has been hit twice, but the driver	
		drove away both times without a word so he didn't	
42	Jan 09 2021 09:12 AM	report it.	n/a
	00.127.00	does not study pedestrian trafficpatios and extended	11/4
43	Jan 09 2021 08:54 AM	stores impose on pedestrian space	n/a
	Jan 08 2021 11:31 AM	Needs to capture importance/value of green space	n/a
	0411 00 2021 11:017111	While COVID is here, and many are not working, the	11/4
		project wasn't a disaster for driving. Wait til we get	
45	Jan 08 2021 10:41 AM	back to normal!	n/a
	Jan 07 2021 02:12 PM	as above	n/a
	0411 07 2021 02.121 101	There needs to be a way to view all the key indicators	11/4
		as a "gestalt" not just individually; what is each actor	
		on the Danforth (eg: pedestrians) giving up and what	
		benefits are being derived. Does this lead to a net	
		overall benefit to the Danforth? (eg: pedestrian traffic	
		is impeded by the # of patios) what do I as a	
47	Jan 07 2021 11:37 AM	pedestrian get for the inconvenience?	n/a
	Jan 06 2021 01:19 PM	COVID is affecting or skewing the study.	n/a
	Jan 05 2021 07:07 PM	Scope is too narrow.	n/a
	)		
		Smoke and mirrorsdecided already, a means to	
50	Jan 05 2021 05:50 PM	help those connected and tax those of us unconnected	n/a
	, , , , , , , , , , , , , , , , , , ,		

Respondents	Response Date	Other (please specify)	Tags
		post 'No Idling" -Danforth drivers leave the engines on	
		for considerable lengths of time, not so good for ppl	
51	Jan 05 2021 10:58 AM	sitting on (extended) patios.	n/a
		much seems based on Covid - what changes when	
52	Jan 05 2021 10:51 AM	that is passed	
		not knowing the project as 'in depth' as that question	
53	Jan 05 2021 10:35 AM	needs, I can only say it looks like it so far.	n/a
		I don't believe collecting numbers during COVID will	
		accurately reflect the activity, or in fact any of the	
		measures. I think you need to wait until 2022	
		unfortunately. Like most of us COVID has put a lot on	
54	Jan 05 2021 10:33 AM	hold.	n/a
		However, need to place less weight on troffic	
		However, need to place less weight on traffic	
EE	lan 05 2021 00:20 AM	congestion and more weight on increased number of	nla
55	Jan 05 2021 09:20 AM	cyclists and pedestrians and their increased safety I'm not sure all of the criteria will be true after COVID	n/a
EG	Jan 04 2021 10:52 PM		n/a
50	Jan 04 2021 10.32 FM	Itimes.  My device doesn't allow easy flipping back to the	11/a
		goals statements. A better format would list the goal	
		statements and how success will be evaluated right	
57	Jan 04 2021 09:24 PM	together	n/a
	Jan 04 2021 07:29 PM	It is very difficult to evaluate this during lockdown	n/a
30	041 04 2021 07 .201 W	Economic Impact criteria seems weeks. Spending	II/a
		data is only one data point, would have more validity if	
59	Jan 04 2021 07:15 PM	business owners were engaged.	n/a
-	04.1012021011101111	I'm concerned about increased car traffic on Chatham	117 04
60	Jan 04 2021 07:04 PM	Ave.	n/a
	Jan 04 2021 06:22 PM	Just add an actual survey of bicyclists.	n/a
-	Jan 04 2021 05:41 PM	As noted above in my answer to questions #13.	n/a
		The phrasing of the questions does not allow for	
63	Jan 04 2021 05:39 PM	comments	n/a
64	Jan 04 2021 05:18 PM	What about environmental impact?	n/a
		Although I feel positive regarding the project, I don't	
		believe your evaluation criteria are aligned with your	
		goals. Visibility in some areas has decreased	
		because of planters, cyclists have carte blanche to	
		ride fast along the Danforth without an pedestrian	
		safety measures. Traffic is way slower now due to	
		these changes. In that regard, I don't think that's a	
		terrible thing, it just not a good way to evaluate your	
65	Jan 04 2021 05:15 PM	success because it has not improved.	n/a
		Ild roothy like it if yould be also about whather the	
		I'd really like it if you'd be clear about whether these	
		are covid-only changes or whether these are intended	
		to be permanent. That would make a big difference to	
66	Jan 04 2021 05:13 PM	me. I'm fine with them as covid-era changes but I'd	n/a
00	Jan 04 2021 05.13 PM	really hate it if many of these became permanent.	II/d

Respondents	Response Date	Other (please specify)	Tags
		I am concerned that the spending is too affected by	
67	Jan 04 2021 05:02 PM	covid and lockdowns.	n/a
		Yes, however, the criteria seem automobile-focussed.	
		Some measure of the recreational/leisure aspect of	
68	Jan 04 2021 05:00 PM	visitors to the area needs to be captured	n/a
		Cyclists need to be properly trained about the laws	
		and rules of the road of cycling just as much as	
		vehicle drivers. Cyclists are too close to the sidewalk	
		and its too close to people trying to cross the street	
69	Jan 04 2021 04:58 PM	from the sidewalk or road.	n/a
		pedestrian and cyclist safety seems to play second	
70	Jan 04 2021 04:42 PM	fiddle.	n/a
71	Jan 04 2021 04:41 PM	increase in sales at restaurants	n/a
		Yes but the quality of the street rather then just by	
72	Jan 04 2021 04:28 PM	dollars spent and# cars/bikes/people	n/a
73	Jan 04 2021 04:28 PM	Love the green village feel	n/a
		I wonder if it's possible to measure efforts re.	
		greening and art. I wouldn't want these efforts to be	
74	Jan 04 2021 04:18 PM	lost for lack of appropriate measurables.	n/a
		No. The whole survey is like a trick question that does	
75	Jan 04 2021 03:36 PM	not actually address the needs of citizens.	n/a
		I believe these criteria are impacted by bias and	
		results are skewed by this bias. These are not	
		transparent and impartial. The questions in this	
76	Jan 04 2021 03:08 PM	survey show evidence of bias.	n/a
77	Jan 04 2021 10:49 AM	They are all one sided	n/a
		One sided. If people don't like the raids the way they	
78	Jan 04 2021 10:26 AM	are then move to Amsterdam	n/a
		Mostly, but see suggestion above as reduced	
		greenhouse gases/air pollution is a goal not captured	
79	Jan 04 2021 07:11 AM	in those 7 criteria	n/a
		I agree with evaluating the economic impact,	
		however, my only concern is the fact that businesses	
		are not as experiencing as much demand/traffic as	
		may be typical due to COVID and I wouldn't want that	
		to skew the data in any way to show that businesses	
		are not benefiting from this project. For example, I	
		know the Bloor project showed that businesses did	
		benefit from the bike lanes with increased store traffic	
		and sales. But to compare a non-COVID project time	
		period like that one to this one just wouldn't be	
80	Jan 03 2021 09:41 PM	comparing apples to apples.	n/a
		See prior comments and we need to assess the	
81	Jan 03 2021 08:22 PM	economic impact on local businesses	n/a
		I live on aq 1 block street segment near the Danforth.	
		Even though it is a direct route to nowhere, the car	
		,,,,,,	

Respondents	Response Date	Other (please specify)	Tags
		Motor vehicle travel time is risky as it would take time	
		for traffic and people to adjust to new set up - while	
		traffic was slow at start it appears fine now. Also KEY	
		is that maintaining car flow should NOT be a goal	
83	Jan 03 2021 07:52 PM	necessarily	n/a
		Yes, although it's not clear why motor vehicle volume	
		or traffic congestion are relevant, if the idea behind	
		the project is to improve road safety and to create	
84	Jan 03 2021 03:08 PM	more room for pedestrians	n/a
		I think that some of the results will be affected by the	
		pandemic and post pandemic data on some of these	
85	Jan 03 2021 11:15 AM	point may look very different.	n/a
		Would be good to capture qualitative effect(s) even	
		though measurable, quantitative results are usually	_
	Jan 03 2021 10:18 AM	given more credence.	n/a
	Jan 03 2021 09:34 AM	bit of a self serving question eh?	n/a
88	Jan 03 2021 09:23 AM	this project was done without public consultation	n/a
		Explicit accounting for the pandemic should be made	
		clear. Seemingly the only summer season under	
		evaluation took place during COVID-19, and I would	
		hate for the great improvements to be discontinued	
		on use data that didn't adequately reflect (presumed)	
00		lower use due to pandemic restrictions and risk-	,
89	Jan 01 2021 11:32 AM	reducing personal behaviours	n/a
00	lam 04 0004 00:20 AM	difficult to gain a true before/after during the time	2/2
90	Jan 01 2021 08:39 AM	period considering the impact of the pandemic?	n/a
		I think it will be hard to compare the effectiveness of	
01	Dec 31 2020 04:29 PM	this program to "how things were before" as COVID19 is a confounding factor	n/a
	Dec 31 2020 12:41 PM	see comment about emergency vehicles	n/a
	Dec 31 2020 03:41 AM	probably (why doesn't it accept this answer?)	n/a
	Dec 30 2020 10:07 PM	It might be hard to compare spend given COVID.	n/a
34	Dec 30 2020 10.07 F W	the goals are not supported by all constituents NEED	II/a
95	Dec 30 2020 04:59 PM	A VOTE	n/a
	Dec 30 2020 04:39 PM	see q 13 above	n/a
	Dec 66 2626 6 1. 16 1 W	Safety should also be about perceptions of	11/4
97	Dec 30 2020 04:09 PM	pedestrians and cyclists.	n/a
		You must convince me that it will make a huge	, .
		improvement between Donlands and Greenwood	
98	Dec 30 2020 03:48 PM	which really needs improvement.	n/a
	. 22 = 2 = 3	this survey is biased in favour of the complete streets	
99	Dec 30 2020 01:15 PM	plan	n/a
	Dec 30 2020 01:13 PM	inproved life style elements are not being captured	n/a
		Please no tables and planters on the street. Make	
101	Dec 30 2020 08:01 AM	the bike lane straight and protected.	n/a
		Again, the criterial do not seem to take into account	
102	Dec 29 2020 09:44 PM	quality of life issues for the residents of the area.	n/a

Respondents Respo	nse Date	Other (please specify)	Tags
		Motor vokielo trovol time ivet should get be an	
<b>103</b> Doc 20	2020 11:59 AM	Motor vehicle travel time just should not be an important criteria anymore; time to get with the times.	n/a
	2020 11:39 AM	(But see comment above)	n/a
104 500 21	2020 11.107.101	evaluating economic impact in the context of	11/4
		Covid/lockdown will be very difficult given that there's	
<b>105</b> Dec 24	2020 12:36 PM	no real baseline	n/a
		The most unwelcome change to the major street of	
<b>106</b> Dec 20	2020 07:56 PM	our neighborhood.	n/a
		Track, measure positive feedback received re	
<b>407</b> Dog 10	2020 10:02 PM	beautification, accessibility, mental/physical well-	n/a
	2020 10.02 PM 3 2020 11:15 AM	being, and increase in buying local.  We need a button that says to remove bike lanes	n/a
100 Dec 10	2020 11.13 AW	I'm concerned that cyclist counts may be premature	II/a
		and artificially low as more infrastructure will increase	
<b>109</b> Dec 17	2020 10:01 PM	cycling	n/a
		I'm not sure measuring economic impact is a good	
<b>110</b> Dec 17	2020 06:40 PM	criteria at this time due to Covid.	n/a
		Partially - but they need to be anticipatory when	
444 D. 44	0000 00 57 014	various major project in the East End interact in	,
<b>111</b> Dec 14	2020 09:57 PM	coming years	n/a
		Need to assess the ability of Danforth to address the need for EV vehicle. Need to include EV charging	
<b>112</b> Dec 12	2020 01:45 PM	stations.	n/a
112 500 12	2020 01.101 1	I'm not sure how the pilot can be measured given the	11/4
<b>113</b> Dec 12	2020 09:24 AM	impact of covid	n/a
<b>114</b> Dec 12	2020 09:22 AM	Hate it.	n/a
		With consideration to the overall appeal and not just	
<b>115</b> Dec 12	2020 08:41 AM	traffic.	n/a
440 Day 40	0000 05.07 444	Although many of the metrics measure vehicle speed	
116 Dec 12	2 2020 05:07 AM	and that's not a goal Yes, but I don't believe the goals of the project are the	n/a
<b>117</b> Dec 11	2020 08:35 PM	correct ones.	n/a
117 500 11	2020 00:00 1 101	Look to the Asian cities for answers, 4 lanes - hedge-	11/4
		bike lane- fence - large sidewalk with tree's, flower	
<b>118</b> Dec 11	2020 08:17 PM	beds, seating!! No paint and death trap turns.	n/a
<b>119</b> Dec 11	2020 08:13 PM	As long as it is evaluated post-COVID	n/a
<b>120</b> Dec 11	2020 12:38 PM	more about cycling changes	n/a
		More or less. I'm not convinced that this concept will	
424 Dec 10	2020 04:04 DM	reduce vehicle traffic, nor should it necessarily. The	m/a
121 Dec 10	2020 01:04 PM	measures are fairly high level, not a lot of drill down.  With Covid it may not be an accurate picture of use	n/a
<b>122</b> Dec 10	2020 09:40 AM	ba non covid times.	n/a
122 000 10		24 115.11 GOTIG WITHOUT	.,,
		i feel this whole project has been predetermined and	
<b>123</b> Dec 09	2020 04:29 PM	run by cyclists and those who can walk to danforth	n/a

Respondents	Response Date	Other (please specify)	Tags
		This project is the vision of people who do not live here. The Danforth does not need this. You have	
	Dec 08 2020 07:12 PM	ruined many businesses. And it will continue to do so.	n/a
125	Dec 08 2020 03:35 PM	With the addition of the metrics I've suggested.	n/a
126	Dec 08 2020 03:32 PM	I feel like it doesn't matter unless you're supporting cycling	n/a
	D 07 0000 00 04 D14	concerned about interaction between unloading	,
	Dec 07 2020 08:24 PM	passengers from cars and cyclists.	n/a
128	Dec 07 2020 07:49 PM	Kids, people with disabilities and seniors perspective	n/a
		When Covid is a thing of the past, and traffic resumes it's Pre-Covid levels, businesses will suffer, as they have done down on King Street, where the Entertainment district is all but dead. Stop it now before the vibrant Danforth community follows the	
129	Dec 07 2020 05:23 PM	same sad path.	n/a
	Dec 07 2020 11:22 AM	5	
131	Dec 07 2020 10:36 AM	How do you account for the impact of COVID?	n/a
132	Need to add beautification / appeal / cleanliness / less signage		n/a
133	Dec 07 2020 02:19 AM	Only if motor vehicle travel time isn't weighted differently than the others. Also, if monitoring counts is more vehicle traffic good or bad? It's not clearI assume more pedestrians and more cyclists is good	
424	Dag 06 2020 05:52 DM	Generally yes, although I wouldn't necessarily give the criteria and measures equal weight, and I think the measurements would change over time as people became more familiar with the pilot and as the	
	Dec 06 2020 05:53 PM	seasons, pandemic, and pandemic advice change	n/a
	Dec 06 2020 04:37 PM	Quality of life for current residents  Decisions on the project should not be made based on changes to traffic travel time. The Danforth is not a freeway and high average traffic speeds should not	n/a
136	Dec 06 2020 10:31 AM	be the goal.	n/a
137	As above, measuring against status quo of cars and old design isn't bold or forward thinking enough		n/a
138	Dec 06 2020 09:27 AM	I think they are trying to do too many things at once.	n/a

Respondents	Response Date	Other (please specify)	Tags
		•The push by developers 'to increase density'. Am aware that behind this matter there exists a hidden agenda by developers to buy out homeowners of small cottages along Craven Rd. For the purpose of building three-stories high houses (to replace the cottages) on the block (east side) between Dundas Street East and Lower Gerrard East going north on Craven Road. • This wouldby force—involve cutting all the 100-year-old+ Manitoba Maple trees that line Craven Road bet. Dundas Street East & Lower	
139	Dec 06 2020 05:10 AM	Gerrard Street East.	n/a
140	Dec 05 2020 06:44 PM	The most frequented shopping areas are often tree lined.	n/a
141	Dec 05 2020 04:28 PM	I don't believe the data will be reported or interpreted properly. Like King Street project, reports from city are different from reports from local business	n/a
142	Dec 05 2020 03:26 PM	I don't think collision data will appropriately measure the safety of the area. How will you measure cycling safety, pedestrian safety, etc? Motorized "e-bikes" use the bike lines and are dangerous to cyclists. Cyclists frequently get cut off by cars turning right and not checking their blinds spots.	n/a
	Dec 05 2020 01:56 PM	Refer to my previously written (above) notes	n/a
	Dec 05 2020 01:45 PM	no comparisons to a covid period are valid	n/a
	Dec 05 2020 11:58 AM	Unless you have someone sitting and taking notes, looking at how many people use the bike lanes, also, you need to listen to the business owners. Have you asked them?n	n/a
146	Dec 05 2020 11:56 AM	See my comments in the previous box (for Q. #13)	n/a
147	Dec 05 2020 10:36 AM	I would like to know how much time travel along Danforth has increased and how it might be improved.	n/a
148	Dec 05 2020 09:19 AM	I think this has been driven solely by a lobbying of the cycling community and by those at City Hall who are embedded with them and have ignored everyone in the public and their obligations to ensuring everyone has the same access to all city streets.	n/a
140	Dag 05 2020 06:20 AM	Improper on existing infrastructure. TTC cohools water	2/2
	Dec 05 2020 06:39 AM  Dec 05 2020 06:03 AM	Impact on existing infrastructureTTC, schools, water Economic - I think the economic impact cannot be evaluated fairly given we are assessing this based on the pandemic. I live in the area but due to covid-19 did not dine in restaurants or go into stores like I usually would in a non pandemic year. Not sure how to better assess	n/a

Respondents	Response Date	Other (please specify)	Tags
		When asking how much people spend, be clearer	
		about how often people spend \$: every day, several	
		times/week, occasionally etc. I typically spend less	
		than \$50 per store and shopping trip, but go to	
		Danforth stores several times/week so my total spend	
151	Dec 04 2020 11:18 PM	is quite high.	n/a
		For Safety: signage, markings, bollard spacing,	
		shared use space dimensions and sight lines could	
152	Dec 04 2020 08:18 PM	use more study to improve them	n/a
153	Dec 04 2020 08:15 PM	Yes, with improvement	n/a
154	Dec 04 2020 08:06 PM	Except for the comment above.	n/a
		These were your objective and some made no sense	
		or were biased to your preconceived views. Eg.	
155	Dec 04 2020 07:47 PM	Parking improvements are none sense.	n/a
		See above re emergency vehicle access. Also many	
	Dec 04 2020 07:42 PM	of the measures encourage spread of Covid	n/a
157	Dec 04 2020 07:11 PM	Read above	n/a
		A lot of data can't be collected like near misses. Covid	
		is depressing business but I suspect less people want	
		to be up there. Many visitors driving along Danforth	
		say they visually can't find the store or restaurant	
		because of the visual clutter of Nike lanes, parking,	
158	Dec 04 2020 07:08 PM	outdoor dining and sidewalk.	n/a
		Probably, but I don't think the IMPACT was	
159	Dec 04 2020 06:38 PM	considered enough.	n/a
		The street furniture is garish, e.g., the lamp posts in	
160	Dec 04 2020 06:25 PM	Greektown. And the Greektown signs.	n/a
		I don't think you can use data from this summer to	
		compare to anything COVID has such a massive	
		impact in every sense including volume of traffic,	
		wanting to distance from all the people dining on the	
		sidewalk, ability to shop and spend (shutdowns) etc.	
404	D 04 0000 00 40 DM	Bike traffic may be reduced and other traffic	,
	Dec 04 2020 06:16 PM	increased post COVID as well.	n/a
162	Dec 04 2020 06:13 PM	Covid has interfered with profect impact	n/a
		Presumably, if there is art and design elements,	
		improving the aesthetics and beauty of the street are	
		goals but it is not included in the evaluation. Ditto to	
		the effect on businesses. Presumably part of the goal	
400	Dec 04 0000 00:00 DM	is to support restaurants and businesses on the strip -	m/a
163	Dec 04 2020 06:09 PM	is it?	n/a

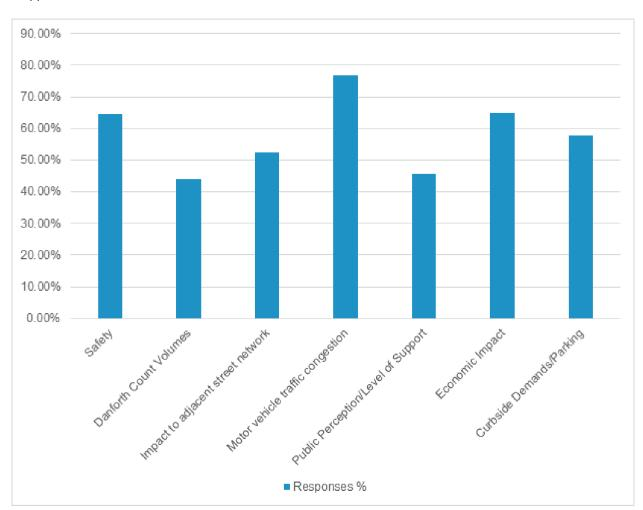
Respondents	Response Date	Other (please specify)	Tags
	·	Focus less on motor vehicle impacts, because there	
		have been far more cyclists that have been positively	
		impacted by this project than the motorists who have	
		been slowed down. Even if the project added a few	
		minutes to a car's commute, the amount of cars is	
		less than bike lane users. This means that more	
		people have benefitted from a faster and more	
164	Dec 04 2020 10:32 AM	comfortable commute.	n/a
104	D00 0 1 2020 10.02 7 ((v)	Survey all residents by mailing them a shorter version	TI/ G
165	Dec 03 2020 09:50 PM	of this survey.	n/a
	Dec 03 2020 07:09 PM	Project is very pro-bike lane and anti-vehicle	n/a
100	Dec 00 2020 07:00 1 W	These evaluation metrics focus heavily on vehicles.	TI/ G
		I'd like to see more emphasis on pedestrians and	
		cyclists as they are the ones benefiting the most from	
		these changes. Also, these measures don't capture	
		much of the response to the changed atmosphere of	
		the area through the beautification work. Are people	
		visiting the Danforth more frequently now? Are they	
		staying for longer? Do they feel safer? Is the	
167	Dec 03 2020 01:04 PM	atmosphere more positive?	n/a
107	Dec 03 2020 01.04 F W	Is it beautiful and fun? Does it draw us out of our	II/a
169	Dec 03 2020 10:00 AM	homes?	n/a
100	Dec 03 2020 10.00 AW	Needs to help business, too. More bikes should help	II/a
160	Dec 03 2020 09:43 AM	business.	n/a
	Dec 03 2020 09:43 AM	As above - important to assess climate impacts	n/a
170	Dec 03 2020 09.04 AW	Never addresses the results to actual business	II/a
474	Dec 02 2020 03:13 PM		n/a
		owners. See 13.	n/a
1/2	Dec 02 2020 02:01 PM		II/a
173	Dec 02 2020 01:02 PM	No reference to residents. It's important to keep our support	n/a
	D00 02 2020 01:02 1 W	Motor vehicle congestion should not be a main factor,	11/4
		we want a safe, welcoming space where people	
		spend time. If drivers move quickly, it is not safe and	
		they do not spend time. If cars move so quickly as to	
		empty the street, then there aren't drivers stopping to	
174	Dec 02 2020 12:18 PM	shop.	n/a
	Dec 02 2020 12:10 FM	Too much focus on driving	n/a
170	D00 02 2020 11.10 7 (V)	give us the stats on injurys IE: Jay walking ? Bikes	TI/ G
176	Dec 02 2020 11:19 AM	running red lights?	n/a
170	DOUGE LOLD II. IU AW	See my response to Q13 above for what I feel is	i i a
177	Dec 02 2020 10:38 AM	missing	n/a
177	DCC 02 2020 10.00 AIVI	As above, measure commute time for cyclists, which	11/4
		has definitely improved. Cyclist commuting time is as	
		important as vehicle travel time because we're all	
179	Dec 02 2020 09:48 AM	going places.	n/a
170	DCC 02 2020 03.40 AIVI	going places.	11/4

Respondents	Response Date	Other (please specify)	Tags
		Note sure how you will measure near misses, or other impacts to adjacent streets without really getting the community engaged. I found it hard to get into the meeting tonight. I figured it out, but I am pretty tech savvy. It was unclear that the phone passcode was the same as the video code and the browser access was far from straightforward. People need to point and click. This was an obstacle to community	
179	Dec 01 2020 09:16 PM	involvement in my opinion.	n/a
180	Dec 01 2020 08:29 PM	If I agreed with all the goals	n/a
181	Dec 01 2020 08:19 PM	Too much focus on vehicle travel times and parking, not enough focus on safety and encouraging alternatives to single occupant vehicles	n/a
		I'm concerned that it it's hard to make direct comparisons when it comes to spending behaviour, due to changes in grocery, retail and restaurant usage due to covid. Also parking revenue shouldn't be used because it compliance wasn't enforced for	
182	Dec 01 2020 08:17 PM	awhile.	n/a
183	Dec 01 2020 06:16 PM	I'd like to see more focus on beautification and walkability - essentailly making a nice place to be.	n/a
184	Dec 01 2020 04:42 PM	Yes, but Covid will impact your results vs. baseline for many criteria (unless the baseline is adjusted)	n/a



# Q 17. Which criteria do you feel does not capture the goals of the project?

Answered 180 Skipped 2347



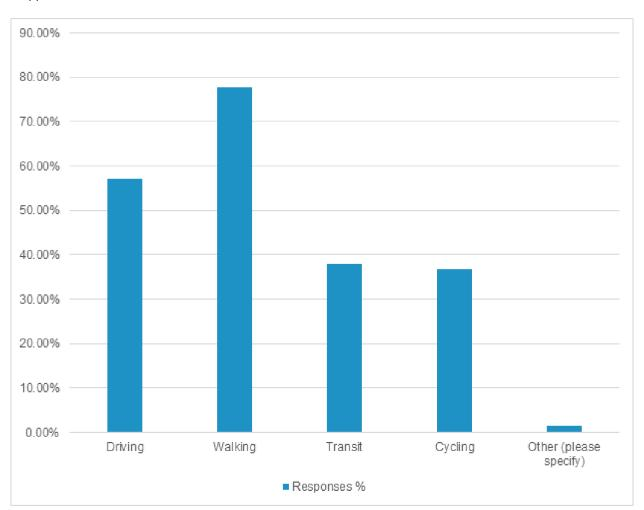
Answer Choices	Responses %	Responses #
Safety	64.44%	116
Danforth Count Volumes	43.89%	79
Impact to adjacent street network	52.22%	94
Motor vehicle traffic congestion	76.67%	138
Public Perception/Level of Support	45.56%	82
Economic Impact	65.00%	117
Curbside Demands/Parking	57.78%	104



### Q 18.Before the pilot, how did you typically travel to the Danforth?

Select your top two modes.

Answered 2125 Skipped 402



Answer Choices	Responses %	Responses #
Driving	57.13%	1214
Walking	77.88%	1655
Transit	38.02%	808
Cycling	36.71%	780
Other (please specify)	1.51%	32



#### **Community Meeting 3 Survey Results**

Respondents	Response Date	Other (please specify)	Tags
		I live here, so my commutes to and	
1	lan 21 2021 02:21 DM	from home involved the above selections.	n/o
_	Jan 21 2021 02:31 PM		n/a
2	Jan 21 2021 11:50 AM	Running	n/a
•	I 44 0004 04:44 DM	Travelled less because biking was	/-
3	Jan 14 2021 04:11 PM	less safe	n/a
4	Jan 13 2021 08:12 PM	Cab/Uber	n/a
5	Jan 12 2021 12:14 PM	Running	n/a
6	Jan 11 2021 06:49 PM	Wheelchair (motorized)	n/a
		by cycling I mean electric, as I have	
7	Jan 09 2021 08:23 PM	back issues	n/a
8	Jan 07 2021 02:13 PM	electric bike	n/a
9	Jan 05 2021 06:41 PM	Car passenger	n/a
10	Jan 04 2021 06:28 PM	Shuttled	n/a
11	Jan 04 2021 05:13 PM	Uber	n/a
12	Jan 04 2021 01:38 PM	Mobility scooter	n/a
13	Jan 03 2021 09:24 AM	car	n/a
		Like many others, I use the Danforth	
14	Jan 02 2021 10:38 AM	FOR travel, not only as a destination	n/a
15	Dec 30 2020 06:12 PM	i moved here after the pilot was done.	n/a
		I only moved here during the pilot. But	
16	Dec 30 2020 02:18 PM	I love it!	n/a
17	Dec 30 2020 02:14 PM	being dropped off	n/a
		I cycled because it was the most	
		appropriate route, but felt very	
18	Dec 27 2020 11:45 AM	unsafe.	n/a
		Before the pilot, I usually avoided the	
19	Dec 20 2020 10:16 PM	Danforth, especially when on my bicycle.	n/a
20	Dec 11 2020 09:30 PM	wheel chair	n/a
20	DEC 11 2020 09.30 FM		II/a
21	Dec 07 2020 09:49 AM	I feared being on the Danforth with my bike every day	n/a
21	D60 01 2020 09.49 AIVI	, ,	II/a
		Wheel-Trans for more than a year	
22	Doo 05 2020 44.56 DM	now, and looking forward to eventual	n/c
22	Dec 05 2020 11:56 PM	healing and normal TTC travel.	n/a
00	Doo 05 2020 04:20 DM	I live 60 yards from Danforth - not	n/a
23	Dec 05 2020 04:29 PM	really a travel	n/a
24	Dec 05 2020 01:30 PM	Running (mostly jogging!)	n/a
25	Dec 05 2020 11:57 AM	Taxis and getting rides- drop off, pick	n/a
26	Dec 05 2020 11.57 AM  Dec 05 2020 09:58 AM	up blading	n/a
27			
	Dec 05 2020 09:20 AM	being driven, I have a disability	n/a
28	Dec 04 2020 08:41 PM	Note: I live a block away.	n/a





#### **Community Meeting 3 Survey Results**

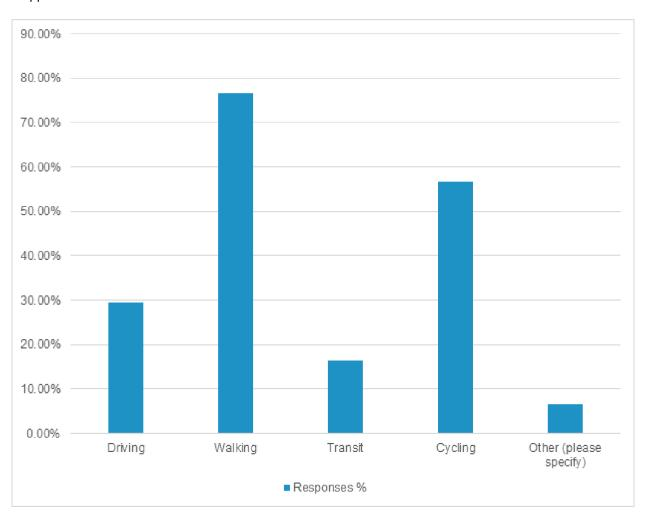
Respondents	Response Date	Other (please specify)	Tags
29	Dec 04 2020 06:09 PM	Wheelchair	n/a
30	Dec 03 2020 05:17 PM	cycling	n/a
31	Dec 03 2020 04:52 PM	Motorcycle	n/a
32	Dec 01 2020 08:20 PM	In general I actively avoided it	n/a



## Q 19. With the new pilot street design, how did you prefer to travel to the Danforth?

Select your top two modes.

Answered 2124 Skipped 403



Answer Choices	Responses %	Responses #
Driving	29.43%	625
Walking	76.65%	1628
Transit	16.48%	350
Cycling	56.64%	1203
Other (please specify)	6.64%	141

Respondents	Response Date	Other (please specify)	Tags
	Jan 22 2021 01:00 PM	Cycling is better than before but I was still nervous	n/a
		1. The bike lanes are dangerous now - turning	
		traffic does not notice bikes because they are	
		blocked by parked cars or planters! Was safer	
		when the cars were parked along curb and bike	
		lane was on the left, by the trafficI've almost been	
		hit twice by cars turning off of Danforth onto side	
		streets. 2. If you are trying to improve business on	
		the Danforth, and want people to cycleYOU	
		NEED TO ADD LOTS OF BIKE RACKS for safe	
2	Jan 21 2021 04:34 PM	locking! There are hardly ANY!! and if there's	n/a
	Jan 21 2021 04:30 PM	I completely avoid it	n/a
	0411 2 1 202 1 0 1:00 1 101	Again, this is influenced by the fact that I live here. I	II/G
4	Jan 21 2021 02:31 PM	will say that the cycle track has improved safety.	n/a
	Jan 21 2021 11:50 AM	Running	n/a
	0411 2 1 202 1 11:00 7 1111	Because of the pandemic, I haven't taken transit	II/G
		since the pilot was installed, so I don't feel I can	
		answer how the new design affected my	
6	Jan 20 2021 08:35 PM		n/a
	0411 20 2021 00:00 1 W	Driving has become hazardous and inefficient due	II/G
7	Jan 19 2021 02:22 PM	to poor planning and increased congestion	n/a
	Jan 19 2021 12:03 AM	Avoid it at all costs!	n/a
	Jan 18 2021 05:08 PM	I don't go on Danforth anymore to shop. Great job.	n/a
	Jan 18 2021 10:50 AM	I try to avoid Danforth as much as possible.	n/a
11	Jan 16 2021 07:27 AM	N	n/a
12	Jan 15 2021 08:10 PM	Pandemic makes a difference	n/a
13	Jan 14 2021 06:58 PM	I go less often as there is no where to park	n/a
		I often young children and so do not presently cycle	
		regularly, but likely will in a few years. Cycling	
14	Jan 13 2021 07:54 PM	should be supported.	n/a
		Have not used transit since the Covid outbreak;	
15	Jan 12 2021 04:30 PM	otherwise would have replaced driving in my top two	n/a
		All of the above really, it depends on the purpose of	
	Jan 11 2021 08:22 PM	my trip.	n/a
17	Jan 11 2021 06:43 PM	I never go near the Danforth anymore.	n/a
		I would say cycling - but I haven't actually rode new	
		bike lanes as bike was stolen early in pandemic	
18	Jan 11 2021 03:41 PM	and has yet to be replaced :(	n/a
		No change, hard to measure during COVID work	
	Jan 10 2021 08:48 AM	from home	n/a
	Jan 09 2021 08:23 PM	avoiding altogether!	n/a
	Jan 09 2021 03:52 PM	Travel changed due to covid - avoiding transit.	n/a
	Jan 09 2021 01:31 PM	I frequent the danforth less now	n/a
23	Jan 08 2021 09:11 AM	why would anybody try to drive in that mess	n/a

Respondents	Response Date	Other (please specify)	Tags
	·	None. I dont like going on the danforth anymore.	
		Feel unsafe to drive because of limited space. Cars	
		pay road tax not the cyclist. Cyclists never follow	
		road rules. They pass on red lights. Cross with	
		pedestrians then jump on live auto lanes. If the car	
24	Jan 07 2021 05:38 PM	hits the cycle, automatically blame is given to the	n/a
	Jan 07 2021 02:13 PM	avoid altogether!!!	n/a
	Jan 06 2021 07:08 PM	Stay Off The Danforth for Driving	n/a
		Don't want to use the Danforth because bike lanes	
27	Jan 06 2021 06:46 PM	are congesting along with the patios	n/a
	00	Difficult to distinguish between life-changes. I have	,
		a newborn (more likely to drive) and COVID (less	
		likely to take transit). In the spirit of this survey, I	
28	Jan 06 2021 09:11 AM	would PREFER to cycle.	n/a
	Jan 05 2021 09:13 PM	I try to avoid it.	n/a
	Jan 05 2021 07:07 PM	Go there much less frequently	n/a
	Jan 05 2021 05:51 PM	Stay off it	n/a
	541 55 252 1 55.0 1 1 W	Not a preference - developing mobility issues make	11, G
32	Jan 05 2021 02:30 PM	most surface and underground transit difficult.	n/a
UZ.	0411 00 2021 02:00 1 W	Because you have made it not safe for people with	II/G
		disabilities to get in and out of cars, and also	
		require are car doors to be fully open I have	
		stopped spending on the Danforth. If I'm a	
		passenger my door is open into the bike lane and I	
		was spat at by a cyclist. I've started going	
		downtown where there is available metered parking	
		close to streets like Church St so I can both park	
22	Jan 05 2021 02:22 PM	close to the stores I wish to shop at, and exit my	n/a
	Jan 05 2021 02:22 FM	Not using transit due to pandemic	n/a
34	3411 03 2021 10.40 AW	I stopped going because I found the experience	11/a
25	Jan 05 2021 10:35 AM	very distressing.	n/a
	Jan 05 2021 10:02 AM	Avoiding	n/a
	Jan 05 2021 10:02 AM	Not go. Bypass the Danforth.	n/a
	Jan 04 2021 09:25 PM	i tend to avoid it	n/a
	Jan 04 2021 09:23 PM	Shuttled	n/a
	Jan 04 2021 06:19 PM		n/a
	Jan 04 2021 06:07 PM	I have not been using transit at all since Covid.  Prefer not to	
41	Jan 04 2021 06.07 PW		n/a
40	lan 04 2024 05:20 DM	None, it has been more frustrating and I don't even	2/2
	Jan 04 2021 05:28 PM	want to go near the Danforth	n/a
43	Jan 04 2021 05:13 PM	Uber	n/a
4.4	lon 04 2024 04:20 DM	I avoid it. It's congested. The cyclists are	n/o
	Jan 04 2021 04:29 PM	dangerous to pedestrians. And no parking.l	n/a
	Jan 04 2021 04:23 PM	need more parking for cars and bikes	n/a
46	Jan 04 2021 04:21 PM	Still too busy to drive and park	n/a
	lan 04 0004 04 40 DM	I only go when it's absolutely necessary because	l.c
47	Jan 04 2021 04:16 PM	the traffic down there is so bad	n/a

Respondents	Response Date	Other (please specify)	Tags
		Not going to Danforth because it is too congested	
		with traffic and now cars are taking the side streets	
48	Jan 04 2021 03:37 PM	to avoid traffic jams making neighborhoods worse.	n/a
	Jan 04 2021 02:45 PM	I now avoid the Danforth and no longer shop there.	n/a
	Jan 04 2021 01:38 PM	Mobility scooter	n/a
	0411 0 1 202 1 0 1:00 1 101	SEASON I dont cycle in the winter along with most	11,4
51	Jan 04 2021 12:53 PM	cyclists	n/a
	Jan 04 2021 10:50 AM	Im not going. Its too dangerous.	n/a
	Jan 04 2021 10:28 AM	I will not go there, avoid at all costs	n/a
	Jan 03 2021 10:38 PM	AVOID COMPLETELY BY CAR	n/a
7	I early go now because of the traffic. I don't feel		II/a
EE	Jan 03 2021 09:51 PM	safe cycling.	n/a
	Jan 03 2021 09:01 PM	stay away. it is a disaster	n/a
	Jan 03 2021 08:02 PM		n/a
51	Jan 00 2021 00.02 FIVI	Avoiding the Danforth.  I didnt travel it as much due to the gridlock. I	II/a
EO	Jan 03 2021 07:56 PM	avoided it as much as possible	n/a
	Jan 03 2021 07:36 PM	I try to avoid it.	n/a
	Jan 03 2021 01:46 PM	I typically avoid coming when I can.	n/a
60	Jan 03 2021 09.24 AW	Driving has also been pleasant but my favorite way	II/a
64	lon 02 2021 11:52 DM	, ,	n/o
	Jan 02 2021 11:53 PM	to get to the Danforth is TTC and Bike.	n/a
	Jan 02 2021 10:05 PM	Not even using Danforth	n/a
63	Jan 02 2021 08:46 PM	Tried to avoid it.	n/a
		Avoiding the Danforth at all costs so much traffic	
		and congestion caused by Needless bike lines this	
		change is the most ridiculous expensive needless	
0.4	In 00 0004 00:07 DM	spending of money the city doesn't have cars will	
	Jan 02 2021 08:37 PM	not go AWAY WHat a waste of money smarten up	n/a
65	Jan 02 2021 02:45 PM	none , I hated it	n/a
00	L 00 0004 04:EE DM	Do not feel like going on the Danforth at all since is	
	Jan 02 2021 01:55 PM	become a hell hole	n/a
	Jan 02 2021 11:39 AM	None.	n/a
68	Jan 02 2021 11:38 AM	Don't want to	n/a
00		Like many others, I use the Danforth FOR travel,	,
	Jan 02 2021 10:38 AM	not only as a destination	n/a
	Jan 02 2021 10:18 AM	Don't come anymore because it's a nightmare to	n/a
	Jan 02 2021 08:27 AM	I've avoided going, I change where I shop	n/a
	Jan 01 2021 07:47 PM	I avoid it at all costs.	n/a
	Jan 01 2021 07:17 PM	Stay away from it	n/a
74	Jan 01 2021 11:46 AM	Preferred to stay away - bicyclists have been	n/a
		I no longer want to travel to the Danforth now. Too	,
75	Dec 30 2020 02:14 PM	much congestion etc.	n/a
	D 00 0000 04 40 D1:	depends on where on the Danforth and for what,	,
	Dec 30 2020 01:18 PM	and what seaon.	n/a
77	Dec 30 2020 12:27 PM	I avoid the area now	n/a
	D 00 0000 00 00 111	I prefer not to ride in the new bike lane. I ride in the	,
78	Dec 30 2020 08:02 AM	traffic usually. Too many tables and planters in the	n/a

Respondents	Response Date	Other (please specify)	Tags
	·	During the covid 19 lockdown, my husband and I	
		could not use public transit as usual. So we bought	
		bicycles even though we are older (65 and 72). The	
		pilot project gave us the confidence to cycle on our	
		shopping street, and not just the back streets.	
		When the lockdown ends, we will continue to cycle	
		in the neighbourhood, and perhaps further as safe	
79	Dec 29 2020 12:58 PM	bike lanes develop. We now prefer cycling and	n/a
73	DC0 20 2020 12.00 1 W	I now feel safe and cycle even more frequently	II/U
		along the Danforth. I also love walking Danforth	
90	Dec 27 2020 11:45 AM	because it is a much more inviting walk and often	n/a
	Dec 20 2020 07:58 PM	I prefer to avoid going to Danforth, especially	n/a
	Dec 18 2020 04:53 PM		
	Dec 18 2020 11:16 AM	I try to avoid the Danforth completely  Not travel there because it's a mess and chaotic	n/a n/a
04	Dec 14 2020 08:10 AM	CANT SHOP THERE NO PARKING	n/a
0.5	D 40 0000 00:54 DM	Driving - although that's because I'm mostly	
85	Dec 12 2020 06:54 PM	working from home, and am feeling very out of	n/a
		(This hasn't really changed, because I only live one	,
86	Dec 12 2020 09:38 AM	block from Danforth Ave.)	n/a
		Try to avoid transit and crowds because of covid,	
	Dec 12 2020 09:24 AM	not because of pilot	n/a
	Dec 12 2020 09:23 AM	I don't go near it.	n/a
	Dec 12 2020 08:26 AM	Walking! I live 1/2 block off the Danforth.	n/a
	Dec 11 2020 09:30 PM	Stopped using the Danforth after crappy changes.	n/a
91	Dec 11 2020 09:21 PM	I avoid it take side streets	n/a
		It was very poorly designed for pedestrians and	
92	Dec 11 2020 09:05 PM	definitely not conducive for physical distancing	n/a
93	Dec 11 2020 09:04 PM	Not using transit due to covid	n/a
94	Dec 11 2020 08:46 PM	carefully	n/a
95	Dec 11 2020 08:01 PM	I stopped going	n/a
		much harder to park and at constant risk of being	
96	Dec 09 2020 04:30 PM	hit by cyclists	n/a
		I jusy dont go there anymore. The cars whizzing by	
		when you step put of the car is scary. When Im on	
		my bike-there is too much danger from	
97	Dec 08 2020 07:13 PM	pedestrians, and other cyclists.	n/a
98	Dec 08 2020 02:04 PM	Note I have not cycled in recently	n/a
		Walking - as long as I don't get run over in those	
99	Dec 08 2020 10:55 AM	bike lanes!!!!	n/a
100	Dec 07 2020 07:16 PM	I've stopped shopping on Danforth	n/a
	Dec 07 2020 05:24 PM	no change	n/a
		I sadly avoid going now because of the bike lanes.	
		I go to Queen Street or do my grocery shopping at	
		Loblaws, No Frills or Food Basics instead of	
102	Dec 07 2020 09:00 AM	supporting the local shops unfortunately.	n/a
	Dec 07 2020 07:38 AM	I avoided the area completely	n/a
	Dec 06 2020 08:26 PM	Try to avoid it	n/a
107	200 00 2020 00.20 T W	ing to avoid it	11/4

Respondents	Response Date	Other (please specify)	Tags
respondents	Response Date	Try to avoid at busy times, hit by cyclists twice (one	Tags
105	Dec 06 2020 01:40 PM	swore at me)	n/a
	Dec 06 2020 09:40 AM	Don't go to shop on the Danforth anymore !!!	n/a
100	Dec 00 2020 09.40 AW	Due to difficulty walking and needing a walker	11/a
107	Dec 05 2020 11:56 PM	, ,	n/a
107	Dec 03 2020 11.30 PW	outdoors, I travelled by Wheel-Trans.	II/a
400	D 05 2020 00:45 DM	One typically drives because they need to - it's	
	Dec 05 2020 06:45 PM	often not a choice which your study assumes.	n/a
	Dec 05 2020 01:59 PM	I now avoid going to Danforth if I can go elsewhere.	n/a
110	Dec 05 2020 11:57 AM	Taxis/rides from others	n/a
		The changes make it busier and more congested	
		and unpleasant. More sidewalk space is needed for	
	Dec 05 2020 10:54 AM	pedestrians.	n/a
	Dec 05 2020 09:58 AM	I've stopped shopping and blading completely	n/a
	Dec 04 2020 10:57 PM	I avoid Danforth	n/a
	Dec 04 2020 08:41 PM	Much easier to cycle with the new set up.	n/a
	Dec 04 2020 08:25 PM	I only walk now	n/a
116	Dec 04 2020 08:16 PM	Parking is hard to find now.	n/a
		Used The area far less since all of the changes.	
117	Dec 04 2020 08:01 PM	Try to avoid and shop elsewhere.	n/a
		I will stay away as much as possible because of	
118	Dec 04 2020 07:43 PM	safety and health concerns	n/a
		or NOT AT ALL it's too congested; takes too	
119	Dec 04 2020 06:39 PM	long; so I avoided it!	n/a
120	Dec 04 2020 06:37 PM	I don't. I now avoid the area as there is so much	n/a
121	Dec 04 2020 06:29 PM	avoid it altogether.	n/a
122	Dec 04 2020 06:09 PM	Wheelchair	n/a
		I still try to avoid Danforth well commuting flow of	
		traffic is slow bike lanes lanes aren't great because	
		of skill level and understanding of bike etiquette	
123	Dec 04 2020 02:10 PM	side streets are generally more pleasent to walk on	n/a
124	Dec 04 2020 12:54 PM	Ok	n/a
125	Dec 03 2020 08:55 PM	disability precludes other types of transit	n/a
126	Dec 03 2020 06:08 PM	I don't	n/a
127	Dec 03 2020 05:17 PM	My family completely avoids Danforth. It's a mess.	n/a
128	Dec 03 2020 05:14 PM	Na	n/a
	Dec 03 2020 04:57 PM	Id love to be able to drive but its impossible	n/a
	Dec 03 2020 04:52 PM	Motorcycle	n/a
	Dec 03 2020 10:01 AM	I live on the Danforth. I don't travel to it.	n/a
		I tried to avoid the Danforth due to the congestion.	
		There are so many obstacles and rules that are all	
		over the place with seemingly no rhyme or reason.	
		It seemed like a bunch of schizophrenics were	
132	Dec 02 2020 11:49 PM	given a pile of money and tokd to go and do what	n/a
	Dec 02 2020 05:05 PM	I'm avoiding the Danforth now (nowhere to park)	n/a
100	2 3 3 2 2 2 2 2 0 0 0 0 1 W	its a complete mess and people are staying away	11,4
13/	Dec 02 2020 02:16 PM	from the danforth because of bike lanes	n/a
	Dec 02 2020 02:10 PM	I stopped visiting the Danforth	n/a
	Dec 02 2020 12:00 FM	avoid altogether if possible	n/a
130	200 02 2020 11.20 AW	avoid ditogether if possible	11/4

#### Danforth Study - Community Meeting 3 Survey

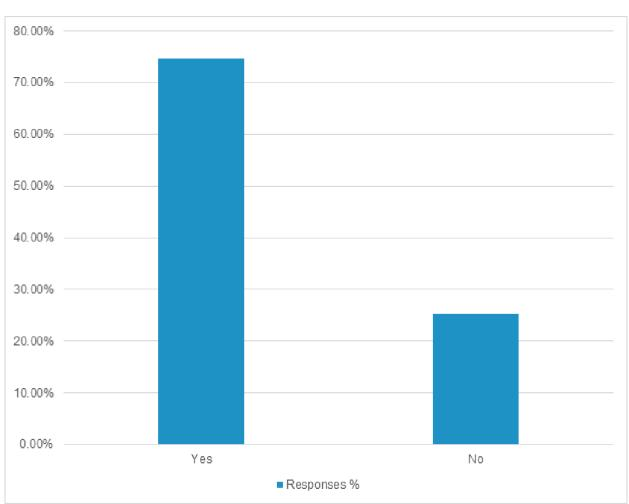
Respondents	Response Date	Other (please specify)	Tags
137	Dec 01 2020 08:30 PM	I go there less	n/a
		i don't go as often as Danforth is too backed up	
138	Dec 01 2020 08:18 PM	with vehicles	n/a
139	Dec 01 2020 07:51 PM	Not going there because it's crazy congested	n/a
140	Dec 01 2020 04:01 PM	COVID keeps us off TTC.	n/a
141	Dec 01 2020 02:05 PM	I didnt	n/a





### Q 20.Do you cycle?

Answered 2124 Skipped 403

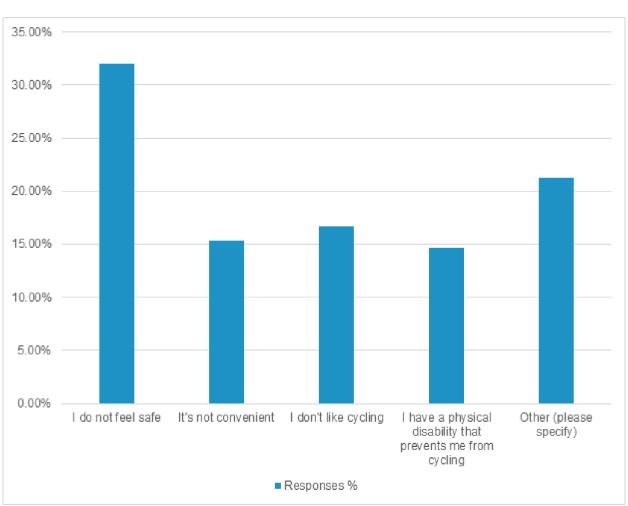


Answer Choices	Responses %	Responses #
Yes	74.67%	1586
No	25.33%	538



### Q 21. Why do you not cycle?

Answered 540 Skipped 1987



Answer Choices	Responses %	Responses #
I do not feel safe	32.04%	173
It's not convenient	15.37%	83
I don't like cycling	16.67%	90
I have a physical disability that prevents me from		
cycling	14.63%	79
Other (please specify)	21.30%	115

Respondents	Response Date	Other (please specify)	Tags
_	-	I don't own a bicycle at this time.	n/a
•	0411 22 202 1 0 110 1 1 W	I don't have a bike. I usually have a	1.0 4
2	Jan 22 2021 04:11 PM	disabled passenger.	n/a
	Jan 22 2021 10:36 AM	Personal reasons.	n/a
	Jan 21 2021 02:03 PM	Driving is part of my job description.	n/a
	Jan 21 2021 01:54 PM	Only cycle at my cottage.	n/a
	0411 2 1 202 1 0 1.0 1 1 W	no reason, i just usually walk to the	11/4
		danforth as I live close to the section that	
6	Jan 20 2021 03:07 PM	meets my needs	n/a
	0411 20 202 1 00.01 1 W	Initial injinetic	11/4
		Toronto is a massive city designed for	
		cars. I agree with adding bike lanes on	
		some thouroughfares, however converting	
		all thoroughfares is unsustainable and	
		unrealistic considering our climate and	
7	Jan 18 2021 05:43 PM	sprawling city.	n/a
		I would prefer cycling up north however in	., _4
		the city, with picking up items will use my	
8	Jan 18 2021 01:01 PM	vehicle.	n/a
		Combination of too many bad drivers even	
9	Jan 17 2021 11:10 PM	with bike lanes, bike theft and convenience	n/a
	Jan 16 2021 09:08 PM	Too cold in the winter	n/a
		Bike keeps getting stolen and police and	,
		courst system don't do anything to combat	
11	Jan 16 2021 02:41 PM	petty criminal jerks	n/a
		Although not a defined physical disability I	
		have a torn rotator cuff and it is	
12	Jan 15 2021 02:22 PM	uncomfortable for me to ride a bike.	n/a
		I generally do not feel safe. Although with	
		the changes this summer I would of tried	
		cycling if bicycles were not sold out across	
13	Jan 15 2021 11:37 AM	the city.	n/a
		I have young children and so tend to drive	
		with a stroller in the trunk. Once they are	
14	Jan 13 2021 07:54 PM	older I will cycle more often.	n/a
	1 40 0004 04 00 5::	I am in my early 70s and haven't biked in	,
	Jan 12 2021 04:30 PM	years.	n/a
	Jan 12 2021 12:22 PM	Don't have a bike yet	n/a
17	Jan 12 2021 12:11 PM	Don't bother	n/a
		Been too busy and I consider it a leisure	
40	lon 10 0001 00:00 AA4	activity. I will increase my cycling in the	n/c
18	Jan 12 2021 09:39 AM	future. My wife feels it's not safe.	n/a
40	lon 11 2021 00:20 DM	I have a bicycle, I dont want to use it in	nla
	Jan 11 2021 09:20 PM	traffic nor in the bike lane.	n/a
	Jan 11 2021 07:20 PM Jan 11 2021 07:02 PM	I don't have a functioning bicycle.	n/a
		I don't know how to cycle I need a better bike!	n/a
	Jan 11 2021 06:29 PM	I need a better bike!	n/a

Respondents	Response Date	Other (please specify)	Tags
		I live within a short walking distance from	J.
		the Danforth. It doesn't make sense for	
23	Jan 11 2021 03:34 PM	me to cycle.	n/a
		Don't have a bike. I can walk easily to the	
24	Jan 11 2021 02:52 PM	Danforth.	n/a
	Jan 11 2021 12:05 PM	Cant ride a bike sadly	n/a
		I cycle - but not on Danforth. We just walk	
26	Jan 10 2021 09:51 PM	to get there.	n/a
27	Jan 09 2021 12:27 PM	Do not own bicycles.	n/a
28	Jan 08 2021 09:11 AM	prefer not to say	n/a
29	Jan 06 2021 09:54 AM	I never learned how to cycle.	n/a
30	Jan 05 2021 04:45 PM	don't have a bike! and it's been a while	n/a
31	Jan 05 2021 02:46 PM	keep roads open for customers	n/a
		One should be able to choose all that	
		apply. For me, all houses apply although	
		physical disability trumps the lot at this	
32	Jan 05 2021 02:32 PM	stage of my life.	n/a
		Bikes are consistently getting stolen from	
33	Jan 05 2021 12:57 PM	our neighbourhood (Pocket)	n/a
		I cycle for pleasure but not transportation.	
		When I cycle, it is not to commute on the	
	Jan 05 2021 12:01 PM	Danforth.	n/a
35	Jan 04 2021 07:13 PM	don't have a bicycle right now.	n/a
		physical disability AND do not feel safe; I	
36	Jan 04 2021 07:06 PM	did cycle for 30 years.	n/a
		I'm not cycling across the city to get to the	
37	Jan 04 2021 06:29 PM	Danforth. Grow up.	n/a
		I have no destination that is far enough to	
		cycle or close enough. Walking to the	
		Danforth is easiest, TTC is convenient	
00	In 04 0004 00:04 DM	when leaving the Danforth and if I have	-1-
38	Jan 04 2021 06:01 PM	cargo, I will go by car.	n/a
20	Jan 04 2021 05:12 PM	I'm 70 years old and not as steady as when younger	n/a
	Jan 04 2021 05:12 PM	I have not learned to cycle.	n/a
40	Jan 04 2021 05.00 PM	Too much bicycle theft. Toronto city bikes	II/a
		could be an option, but I have not	
/11	Jan 04 2021 04:59 PM	explored it as yet.	n/a
	0411 04 2021 04.00 1 W	to far from home. would not feel safe	II/G
42	Jan 04 2021 04:40 PM	anyway	n/a
	55.1 5 1 <b>2</b> 02 1 5 1.10 1 W	I am getting too old and don't want to fall	, u
43	Jan 04 2021 04:29 PM	off bike	n/a
	Jan 04 2021 04:27 PM	Often taking my dogs to the vet	n/a
	Jan 04 2021 04:25 PM	never biked, I can learn.	n/a
	Jan 04 2021 04:24 PM	Too old	n/a
		Hugely prefer walking. Cycling not so	
47	Jan 04 2021 04:24 PM	good on hot days or winter.	n/a

Respondents	Response Date	Other (please specify)	Tags
	Jan 04 2021 04:21 PM	No bicycle	n/a
	Jan 04 2021 04:13 PM	Don't know how	n/a
	Jan 04 2021 08:34 AM	I don't have a bike	n/a
		Cycle occassionaly but stick to trails and	
51	Jan 03 2021 03:53 PM	bike paths	n/a
	Jan 02 2021 10:35 PM	I cannot ride a bike.	n/a
		I choose not to	n/a
		Cycling is more of an exercise, i do it for	
		that purpose but not as a mode of	
54	Jan 01 2021 10:57 PM	transportation	n/a
	Jan 01 2021 09:49 PM	All of the above	n/a
	Jan 01 2021 11:47 AM	unable	n/a
		I have a small child with me and don't feel	
		safe or have equipment to bring her on	
57	Jan 01 2021 10:42 AM	bike	n/a
<u> </u>		I would feel safer now, but just need to do	
58	Dec 31 2020 03:12 PM	it!	n/a
		I often travel to take my dog and can't do	,
59	Dec 31 2020 10:22 AM	it on a bike	n/a
		prefer to walk to any destination on	
		Danforth I would go to; bike lanes are not	
		safe as there is too much vehicle and	
		pedestrian traffic either cutting across bike	
60	Dec 30 2020 05:32 PM	lanes or parking in part of the lane	n/a
	200 00 2020 00:02 i iii	I am an adult who left children's toys in my	11,7 4
61	Dec 30 2020 05:03 PM	childhood	n/a
	Dec 30 2020 03:04 PM	Too old	n/a
	Dec 30 2020 01:48 PM	time pressures	n/a
	Dec 30 2020 12:51 PM		n/a
65	Dec 17 2020 04:22 PM	easier to walk and I have a dog that I walk	n/a
		I would feel safer if the bike lanes were on	
		less busy streets. Cars can't see you	
		turning right and pedestrians are	
		constantly in the bike lane when getting	
66	Dec 13 2020 09:14 PM	out of their cars.	n/a
		My balance is not what it used to be. And	
67	Dec 12 2020 09:52 AM	my bike needs new parts.	n/a
		I do not own a bicycle nor do I have space	
68	Dec 12 2020 09:37 AM	to keep a bicycle	n/a
69	Dec 12 2020 09:24 AM	None of your business	n/a
70	Dec 11 2020 10:16 PM	Age and comfort on busy streets.	n/a
	Dec 11 2020 09:05 PM	Not your business	n/a
72	Dec 11 2020 08:34 PM	My bike was stolen and I never replaced it	n/a
73	Dec 10 2020 08:09 PM	Too old and too slow	n/a
		too old to buy a bike and no place to store	
74	Dec 10 2020 05:47 PM	it	n/a

Respondents	Response Date	Other (please specify)	Tags
	·	I haven't cycled in 40 yrs, it's not a safe	
		activity in the old city of Toronto, it's not	
		convenient and I doubt that my body	
75	Dec 10 2020 01:07 PM	would handle it very well (ageing).	n/a
		i cycle for pleasure in rural environments	
		not interested in city cycling for chores.	
76	Dec 09 2020 04:30 PM		n/a
		Not everyone is in their 30s or under. The	
77	Dec 08 2020 03:33 PM	population is aging - consider that	n/a
	Dec 07 2020 09:50 AM		n/a
	Dec 07 2020 07:22 AM	, ,	n/a
	Dec 06 2020 07:04 PM		n/a
		I run errands on Danforth and have a lot	,
		to carry back (groceries, wine) but I often	
		walk as I can handle quite a lot is	
81	Dec 06 2020 09:17 AM	shopping bags.	n/a
Ŭ.	D00 00 2020 00:17 7 (V)		II/ G
		Cycling was an activity that I have enjoyed	
		all my life since I was a toddler 70 years	
		ago! Yet, by the early 1980s I had already	
		abandoned cycling completely as it	
		became an extremely unsafe mode of	
		transportation/recreation. Due to car/truck	
		traffic congestion, cyclists were forced to	
00	D 00 0000 05:00 AM	ride on the sidewalks. A perilous place for	
62	Dec 06 2020 05:23 AM	both pedestrians and cyclists to be.	n/a
02	Doo 06 2020 12:01 AM	Do not own bike, don't like shared bikes	n/o
83	Dec 06 2020 12:01 AM		n/a
0.4	D 05 0000 44.57 DM	Currently, I need a walker to move about	
84	Dec 05 2020 11:57 PM	fairly normally and safely.	n/a
		Forced to answer I don't cycle due to next	
.=	D 05 0000 40 40 514	question. I cycle but never on Danforth.	1-
85	Dec 05 2020 10:19 PM	Trails are much better.	n/a
	D 05 0000 00 (5 5::	Rent bikes are expensive and I have to	,
	Dec 05 2020 08:15 PM	space to keep my own at home	n/a
	Dec 05 2020 05:41 PM	Too old.	n/a
	Dec 05 2020 05:40 PM	I gave my bike away	n/a
89	Dec 05 2020 01:50 PM	it does not serve my needs	n/a
		L.,	
		When I shop, the bike cannot hold	
		multiple bags. Also, in the winter it is very	
		unsafe, and difficult to bike through the	
90	Dec 05 2020 12:01 PM		n/a
		Cycle only on paths not connected to	
		vehicular traffic for pleasure onlyi.e.	
		Leslie Street spit area. Age related	
91	Dec 05 2020 06:13 AM	preference.	n/a

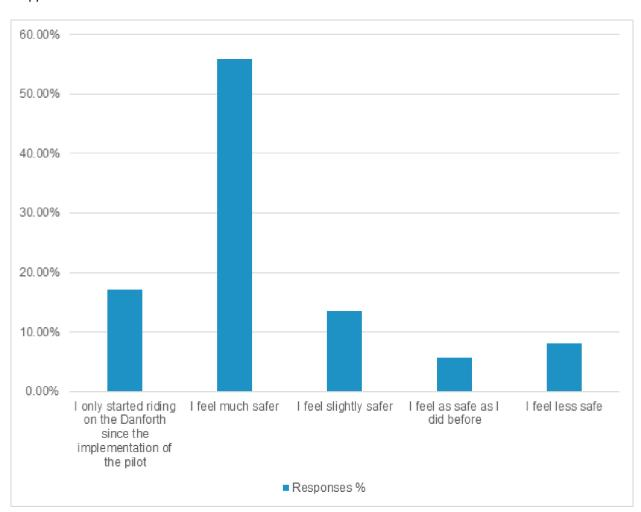
Respondents	Response Date	Other (please specify)	Tags
	-	I don't generally feel safe cycling with	
92	Dec 04 2020 09:46 PM	younger kids in the city	n/a
	Dec 04 2020 09:17 PM	·	n/a
94	Dec 04 2020 08:44 PM	Don't own a bike	n/a
		I am not a good enough cyclist to navigate	
		the traffic and I have no need to cycle,	
		also it is not safe unless masks are	
95	Dec 04 2020 07:44 PM		n/a
		I didn't feel safe ever cycling on city	,
96	Dec 04 2020 07:10 PM	, ,	n/a
		I like the walk and I take the TTC to work.	n/a
01	D00 01 2020 00.00 1 W	Not safe as a driver, I experience how	II/G
		unsafe it is; can't imagine how it would be	
98	Dec 04 2020 06:40 PM	sitting on a bike, totally exposed!	n/a
	Dec 04 2020 06:18 PM		n/a
			n/a
100	Dec 04 2020 06:10 PM	My family cycle	II/a
		Draviously I did not fact acfa. With the	
		Previously I did not feel safe. With the	
404	D 04 0000 04 50 DM	new cycle lanes I'd love to give it a try but	1 -
	Dec 04 2020 04:56 PM	bikes were sold out across TO all summer.	
	Dec 03 2020 09:52 PM	I don't know how.	n/a
	Dec 03 2020 08:52 PM	, 0	n/a
104	Dec 03 2020 06:34 PM	No bike	n/a
	D 00 0000 00 00 D14	I don't feel safe and I have some physical	,
105	Dec 03 2020 06:09 PM	limitations	n/a
		Its not a realistic mode of transportation to	
		go to and from work daily. It is a hobby	
		and is not a legitimate replacement for	
106	Dec 03 2020 04:58 PM	personal vehicles.	n/a
		Walking & TTC when necessary fullfil my	
107	Dec 03 2020 04:44 PM	needs	n/a
		Cannot cycle at the moment due to infant -	
108	Dec 03 2020 08:59 AM	- will return to cycling again in 2022.	n/a
		No one is using cycling except as a	
		statement. I will not say I cycle unless I	
		am prepared to use it as my primary mode	
109	Dec 02 2020 03:16 PM	of transporation 12 mos a year. I'm not.	n/a
110	Dec 02 2020 11:21 AM	knees are bad	n/a
111	Dec 02 2020 09:26 AM	don't have a bike	n/a
		I cycled for pleasure, not transportation	
		when younger. I've never felt comfortable	
		riding bike on major streets. At 70 my	
112	Dec 01 2020 08:33 PM	riding days are over.	n/a
		<u> </u>	

Respondents	Response Date	Other (please specify)	Tags
113	Dec 01 2020 08:14 PM	I don't feel safe, I'm not physically able to cycle long distances and the areas I am driving to are too far away and would require a steep uphill cycle that I am not able to endure. I have a lot of work related equipment/gear that needs to be transported during my commute to work, so even if I was capable of cycling, it would not be convenient or easy due to the equipment I carry. General weather limitations need to be accounted for as well	n/a
	Dec 01 2020 03:57 PM		n/a
	Dec 01 2020 02:26 PM	I clicked I do not feel safe. The reason is that while the Danforth lanes are great and I would feel safe there to get downtown I would have to travel along Bloor before Sherbourne and with no	n/a



# Q 22.As a cyclist, what is your perceived safety cycling on the Danforth pilot compared to before?

Answered 1568 Skipped 959

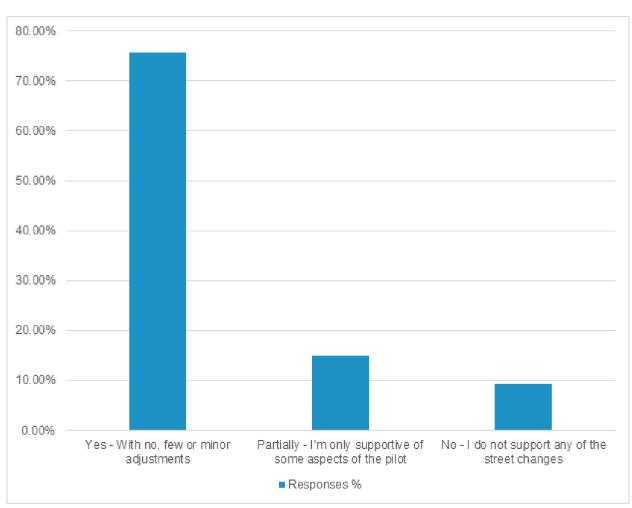


Answer Choices	Responses %	Responses #
I only started riding on the Danforth since the		
implementation of the pilot	17.03%	267
I feel much safer	55.80%	875
I feel slightly safer	13.52%	212
I feel as safe as I did before	5.61%	88
I feel less safe	8.04%	126



### Q 23. Would you like to see the pilot become permanent?

Answered 2120 Skipped 407

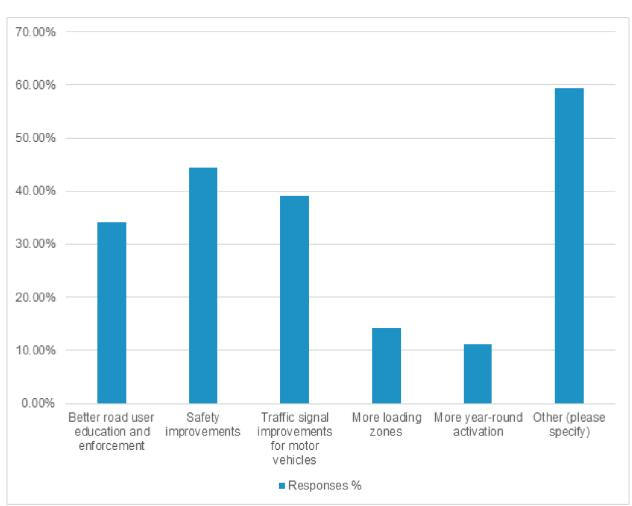


Answer Choices	Responses %	Responses #
Yes - With no, few or minor adjustments	75.57%	1602
Partially - I'm only supportive of some aspects of		
the pilot	15.05%	319
No - I do not support any of the street changes	9.39%	199



### Q 24. How could the pilot be improved?

Answered 503 Skipped 2024



Answer Choices	Responses %	Responses #
Better road user education and enforcement	34.19%	172
Safety improvements	44.53%	224
Traffic signal improvements for motor vehicles	39.17%	197
More loading zones	14.12%	71
More year-round activation	11.13%	56
Other (please specify)	59.44%	299

Respondents	Response Date	Other (please specify)	Tags
		Restore traffic lanes due to congestion on Danforth	
		and additional traffic on residential streets; Main and	
1	Jan 24 2021 11:32 PM	Danforth is a particular concern. Better signal	n/a
		Remove the street parking and allow 2 lanes of	
		vehicle traffic at all times, but only allow loading	
		outside of rush hours. Ensure no more public	
		parking spaces are lost in the study area and try to	
		add more. The pilot should also get rid of sidewalk	
		clutter that reduces visibility between traffic and	
		pedestrians and pinches the sidewalk space. The	
		curb patios are just plain unsightly, focus on getting	
		rid of COVID and let people eat inside again. Also,	
		get of all permanent patio fences/platforms,	
2	Jan 22 2021 05:41 PM	especially in winter. There should also be	n/a
3	Jan 22 2021 04:12 PM	Meaningful accessibility improvements	n/a
4	Jan 22 2021 10:38 AM	No loading zone on the road!	n/a
		The problem with the traffic associated with the	
5	Jan 21 2021 09:44 PM	street cars. It reduced lanes have really stretched	n/a
6	Jan 21 2021 05:47 PM	Reduce traffic congestion	n/a
		greater consideration for vehicles and traffic	
7	Jan 21 2021 04:31 PM	movement - it's a traffic-snarled hot mess.	n/a
		Take down the pylons at the minor intersections for	
	Jan 21 2021 02:05 PM	easier access.	n/a
	Jan 19 2021 02:04 PM	Go back go the way it used to be	n/a
10	Jan 18 2021 07:13 PM	Stop penalizing cars.	n/a
44	Jan 18 2021 05:44 PM	Cars should be able to pull up to the small	n/a
11	Jan 10 2021 05.44 PW	businesses that they patron.  Decrease the size of the bike lane, main purpose 4	II/a
12	Jan 18 2021 05:10 PM	firetrucks ambulance have issues.	n/a
	Jan 18 2021 03:10 PM	Get rid of it.	n/a
13	Jan 10 2021 01.02 1 W	I think it's very dangerous for cyclists and for parked	II/a
14	Jan 18 2021 10:52 AM	drivers to exit there cars without an accident	n/a
	0011 10 2021 10:02 7 (W)	Move the bike lanes to another street, there are to	11/4
		many pedestrians on the Danforth and I have	
		witnessed multiple near misses with bikes and	
		pedestrians. In Vancouver they do it right, please	
15	Jan 18 2021 09:59 AM	look at how they do it. The best example was the off	n/a
		Better mix of form and function. Now it doesn't make	
		me want to come, stay, shop, eat. I now shop and	
		eat far away where it is prettier and/or more	
		convenient. All the paint on the road, white lane	
		sticks, planters on the road make it seem	
		claustrophobic and confusing. I now rarely visit it like	
	Jan 17 2021 11:14 PM	Harbourfront and St. Clair West. When you think of	n/a
17	Jan 16 2021 09:09 PM	Ticketing cyclists for breaking laws	n/a

Respondents	Response Date	Other (please specify)	Tags
		Infrastructure that is useful to actual residents and	
		community members instead of fancy outdoor dining	
		tents that pose an accessibility barrier for people	
18	Jan 16 2021 01:22 PM	who use mobility devices and who are visually	n/a
		Patio are over taking the sidewalk and crowding the	
19	Jan 16 2021 11:18 AM	walk paths.	n/a
		remove curbs that currently block in the bike lane	
20	Jan 14 2021 11:03 PM	and put cars beside the sidewalk	n/a
21	Jan 14 2021 06:59 PM	Remove it	n/a
22	Jan 13 2021 03:30 PM	Move bike lanes to alternative streets. Keep parking	n/a
		There are lots of alleys running behind the danforth	
		that are hardly used, those would have made better	
	Jan 13 2021 09:46 AM	bike routes	n/a
	Jan 13 2021 04:43 AM	increase in parking availability	n/a
	Jan 12 2021 12:32 PM	SCRAP IT	n/a
26	Jan 12 2021 10:15 AM	Eliminate bike lanes	n/a
		Signals implemented for Cyclists & Remove the	
		parking closest to intersections as visibility is	
27	Jan 11 2021 09:58 PM	seriously limited turning onto Danforth	n/a
		The business needs to be more clean and neat not	
		to put all the products outside like clothing shops	
		and organize and more clean farm markets or clean	
28	Jan 11 2021 09:43 PM	area, no graffiti and not to much druggies outside. :)	n/a
		Above choices won't help. Right turn lanes	
		unnecessary and waste parking spots. Bike lanes	
		are quite large. About 6 feet including concrete.	
		Extra space would give driver and passenger and	
29	Jan 11 2021 08:54 PM	cyclist more safe separation.	n/a
		More parking! The pilot has significantly reduced	
		parking on the Danforth, which drastically impacts	
30	Jan 11 2021 07:54 PM	businesses.	n/a
		Accessible parking spaces, make crossing cycle	
31	Jan 11 2021 06:52 PM	area safer for disabled people	n/a
		Kill it. It's a major street. What were you	
	1 11 0001 00 11 511	thinking!?!?!?! Move it up, or down. Get it off	,
32	Jan 11 2021 06:44 PM	Danforth.	n/a

Respondents	Response Date	Other (please specify)	Tags
		time of use for loading zones off peak hours for	
		deliveries. More parking on side streets, consider	
		alternate ways other than parallel parking similar to	
		Coxwell and O'Conner. Move bike lanes to	
		north/south streets with feeder streets leading to the	
		Danforth with bike parking and other amenities,	
		cyclists can dismount and access the Danforth by	
		foot, which should be the focus of the	
		improvements, such as wider sidewalks, more	
		patios, more greenspace, etc. Removing bicycles	
		entirely would achieve the core safety goals and	
		provide safe alternatives to commute east-west and	
33	Jan 11 2021 06:23 PM	access the Don Valley.	n/a
		Better Aid in visual congestion With road spacing,	
34	Jan 11 2021 05:05 PM	traffic pylons, planters	n/a
		widen lanes and more parking (possibly by getting	
35	Jan 11 2021 03:30 PM	rid of the planters)	n/a
		Allow right hand turns off Danforth onto side streets.	
		Make sure cyclists, pedestrians and motorists	
36	Jan 10 2021 09:55 AM	observe rules of the road .	n/a
		More accommodation for emergency vehicles and	
37	Jan 10 2021 08:49 AM	emergency TTC buses during peak times.	n/a
		I like that patios had a chance to open this summer.	
		I love the art. The bike lanes are a nightmare for	
		pedestrians and so is the added traffic on the side	
		streets, where people are trying to live with this	
		pandemic. We are supposed to stay home but home	
		is unbearable when your street has become a	
38	Jan 10 2021 08:13 AM	highway.	n/a
		It seems you are prioritizing bikes, at the expense of	
		everyone else. And silencing e-bike riders. Overall	
39	Jan 09 2021 08:24 PM	safety is down	n/a
		More accessible sidewalks for those with scooters	
40	Jan 09 2021 04:49 PM	and walking devices	n/a
		It is not necessary to have extended patios during	
		winter months. It is a waste of pedistrean sidewalk	
41	Jan 09 2021 01:59 PM	space.	n/a
		Moving the bike lanes to streets above and below	
	Jan 09 2021 01:32 PM	the danforth	n/a
	Jan 09 2021 09:52 AM	Dispose of the bike lanes.	n/a
44	Jan 09 2021 08:56 AM	open small businesses and restaurants	n/a
		Dedicated turning lanes. Some space for	
		entering/exiting vehicles parked along the street.	
		Some buffer space between fast-moving cyclists	
		and the sidewalk. Year-round patio extensions.	
45	Jan 09 2021 07:54 AM	Increased beautification measures.	n/a

Respondents	Response Date	Other (please specify)	Tags
		Impeding ability to drive may have the desired goal.	10.90
		The alternative routes are equally bogged down.	
		And TTC had NOT improved!!! Wheelchair access is	
46	Jan 08 2021 10:44 AM	shameful on the subway line.	n/a
	0411 00 2021 10.117 101	better access for pedestrians who shouldn't have to	11/4
		juggle between patios and what little sidewalk there	
47	Jan 08 2021 09:12 AM	is left over,	n/a
47	Jan 06 2021 09.12 AW	·	II/a
		Use the extended sidewalks for cyclists. Leave the 2	
40	I 07 0004 05:40 DM	lane driving system from before. Causes less traffic	
48	Jan 07 2021 05:40 PM	on the danforth.	n/a
		stop prioritizing bikes! this is Canada. get rid of the	
49	Jan 07 2021 02:14 PM	dedicated bike lane or move it left of parking	n/a
		Patio installations could be less permanent and	
		more easily removed/dismantled. No barriers such	_
50	Jan 07 2021 11:44 AM	as fencing should be allowed.	n/a
51	Jan 07 2021 09:51 AM	By eliminating the traffic congestion that has resulted	n/a
		Danforth was not designed for this you can't fit a	
52	Jan 07 2021 12:54 AM	square into a circle hole	n/a
53	Jan 06 2021 07:10 PM	reverse the whole thing!	n/a
54	Jan 06 2021 01:26 PM	remove them. they are very poorly designed.	n/a
		make a different east west corridor, use Cosburn for	
55	Jan 06 2021 01:20 AM	cyclists. go back to two lanes on the Danforth!	n/a
		The street looks chaotic now with so many different	
		painted colours and the old lanes still visible. There	
		is also no space between oncoming traffic and the	
		parked vehicles. It is very unsafe when you are	
		trying to get out of your parked car. There have also	
		been an increase in MVAs since this started and the	
		amount of space for cars to navigate is poor. For	
		example the interaction at Danforth and Logan	
56	Jan 05 2021 11:53 PM	Avenue travelling east.	n/a
	0011001111001111	Need to keep the traffic moving and understand that	1.0 4
		volume will return. I find it harder and harder to	
		access downtown from the east end as more roads	
57	Jan 05 2021 09:15 PM	are restricted and transit falls behind.	n/a
	Jan 05 2021 07:08 PM	Put the bike lanes on dundas.	n/a
	Jan 05 2021 07:00 PM	Make the bike lanes seasonal.	n/a
	CALL OF TOTAL	Scrap it. Go back to what it was before. Keep bike	. I/ G
		lanes OFF the Danforth and put them along parallel	
		side streets. Safer for cyclists, safer and less	
		congestion for traffic. But no, we have to be	
		politically incorrect herecars badgot to make car	
		travel inexpensive and unnecessarily inconvenient,	
00	lon 05 0004 05:54 DM	got to extort car owners in costs and fradulant	n/o
	Jan 05 2021 05:54 PM	parking tickets and permits, right?	n/a
61	Jan 05 2021 04:48 PM	we need more lanes to cars not less	n/a

Respondents	Response Date	Other (please specify)	Tags
	<u> </u>	some patios impede pedestrian traffic so hard to	
		navigate between sidewalk and extended curbside.	
		Hard to see cyclist when turning right onto Jones	
62	Jan 05 2021 03:48 PM	Avenue, uo	n/a
		Restore a traffic lane and change the direction	
		depending on the time day (like Jarvis). Putting the	
		bike lane behind parked cars is going to get	
63	Jan 05 2021 03:28 PM	someone killed.	n/a
		Remove all bike lanes, they are unsafe in Danforth	
64	Jan 05 2021 03:20 PM	and push cars onto residential streets.	n/a
		More attention to the needs of disabled/mobility-	
65	Jan 05 2021 02:34 PM	restricted individuals.	n/a
		Why have you not separated education and	
		enforcement as they are very different and it gives	
		me less confidence in the survey. Education is	
		completely missing from the Toronto bike lane	
		implementation plan. You have made the biggest	
		change to Toronto streets since paving began and	
		there is no education on how they are to be used	
		and how pedestrians and vehicles are to interact	
		with them. I have seen and received zero	
		education. I also think traffic signals got cyclist are	
		needed. Your question explains why cyclist feel	
		they can ignore signal lights your question above	
		excludes them your question above should read	
		Traffic signal improvements for motor vehicles	
		and cyclist. What are you thinking excluding them	
	Jan 05 2021 02:31 PM	from this question. Well that explains a lot.	n/a
	Jan 05 2021 01:51 PM	Bikers go too fast across intersections	n/a
	Jan 05 2021 12:51 PM	was working fine before	n/a
	Jan 05 2021 11:49 AM	More lanes for driving and parking	n/a
70	Jan 05 2021 10:42 AM	advanced turn signals for vehicle traffic .	n/a
		More lanes for cars to turn right and left. Remove	
		the concrete blocks and the vertical fenders, so	
		traffic can move over. Educate everyone on safety,	
		eg. do not walk when on the phone especially when	
		crossing the street, look both ways before crossing	
74	lon 05 2024 40-40 ANA	an intersection safely. Cars look and do not open	n/a
/1	Jan 05 2021 10:40 AM	doors if bike or moving vehicle is approaching.	n/a
		Consider snow removal when an ambulance or fire	
70	lan 05 2021 00:11 AM	truck has to get through at rush hour and you will	n/o
12	Jan 05 2021 09:11 AM	have an answer to the question asked.	n/a
72	Jan 05 2021 07:07 AM	Unsure as to the purpose/practicality during winter	n/o
13	Jan 05 202 i 07.07 AM	months.	n/a

Respondents Response Date	Other (please specify)	Tags
	Conduct a truly unbiased survey of bike use on	
	Danforth. By that I mean a survey that covers 12	
	months of the year, not just April-October. And not	
<b>74</b> Jan 05 2021 12:36 AM	by the city planning dept.	n/a
	Prior to CafeTo designation do a study of the	
	specific businesses and if they really require the	
	outdoor space. Off the Hook and Dutch Pot space	
	was not utilized yet caused congestion at Broadview	
<b>75</b> Jan 04 2021 11:41 PM	and Danforth.	n/a
	Although separated bike lines provide improved	
	safety, they can be confusing for drivers when	
	making turns, and I am concerned there could be	
<b>76</b> Jan 04 2021 10:40 PM	increased risk for bikers at intersections.	n/a
	Remove obstacles that allow for cyclists to pass	
<b>77</b> Jan 04 2021 09:48 PM	right turning traffic, on the traffic's left.	n/a
<b>78</b> Jan 04 2021 09:26 PM	bikes must be as responsible as the cars	n/a
	I'm not really sure. From my perspective cyclists get	
	sandwiched between diners, pedestrians trying to	
	get across the street and delivery crews trying to	
	load items from the street to the buildings. There's	
<b>79</b> Jan 04 2021 08:29 PM	so much to watch out for and	n/a
	the bike lanes should not be moved in and out,	
	where there is a patio. As I cyclist, I found this	
<b>80</b> Jan 04 2021 07:43 PM	dangerous	n/a
	still feels a little like a war on pedestrians, our space	
	does not seem to have improved too much. People	
	(drivers) mostly need to be more cooperative. What	
	about just extending the sidewalk so restaurant	
	patios are all together and poor serving staff (and	
	pedestrians) don't have to risk bumping into each	
<b>81</b> Jan 04 2021 07:20 PM	other.	n/a
<b>82</b> Jan 04 2021 07:03 PM	Zero bike lanes	n/a
	removal of concrete dividers which make it harder to	
<b>83</b> Jan 04 2021 06:51 PM	see cyclists when turning	n/a
	Traffic is now SO much heavier since there is only	
<b>84</b> Jan 04 2021 06:43 PM	one lane going each way .	n/a
	Remove cyclist. They don't practice any rules of the	
85 Jan 04 2021 06:31 PM	road.	n/a
	the loss of overall parking spots, I believe, has hurt	
	businesses though covid has made it hard to tell. it	
	will not be possible to ascertain given the conflicting	
	covid challenge. overall the bike lanes are now less	
	safe for bikes and pedestrians as it's all just too	
<b>86</b> Jan 04 2021 05:45 PM	crowded. i felt much safer on my bike before.	n/a
	Not sure, but the cycling lane doesn't get used much	
	in the winter. Is there a way to make a it temporary	
<b>87</b> Jan 04 2021 05:45 PM	during warmer months?	n/a

Respondents	Response Date	Other (please specify)	Tags
	<u> </u>	Put back the way it was - I have been driving my	
		bike since the early 70's and now I feel I cannot ride	
		my bike properly as it is more of a trap then being	
88	Jan 04 2021 05:29 PM	safe	n/a
		It's a nightmare for cars which has led to cars taking	
89	Jan 04 2021 05:29 PM	side streets	n/a
		More right turn lanes, enforcement of double parkers	
		and slow down the cyclists who keep running into	
90	Jan 04 2021 05:19 PM	families and yelling at kids.	n/a
		Bicycle lanes during summer were dangerous	
		because of the constant number of cars illegally	
		parking in the bike lane and pedestrians crossing	
		the bike lane without looking. I had a number of	
		serious incidents that could have lead to serious	
		injuries if I was unable to stop on my bicycle at the	
		time. The positioning of sidewalk, patio, bicycle lane,	
		road is one that has its issuing for safe crossing and	
		interaction with pedestrians, patio customers,	
91	Jan 04 2021 05:19 PM	cyclists and automobiles.	n/a
		Safety for all, not just cyclists. There is ot enough	
		room to.social distance with the patios for people	
		walking. The safety of passengers in vehicles is at	
		risk having to step out into a bike lane, drivers are	
		not able to see while turning into parking lots or onto	
92	Jan 04 2021 05:18 PM	side streets from danforth	n/a
		Scrap the project to eliminate both the higher levels	
	Jan 04 2021 05:09 PM	of gridlock and pollution created as a result	n/a
94	Jan 04 2021 05:06 PM	More driving space	n/a
		don't let the snow accumulate in the space between	
95	Jan 04 2021 04:57 PM	the parking spaces and the cycle lane	n/a
		cyclists should have to get a license as cars do and	
96	Jan 04 2021 04:41 PM	follow the same rules of the road	n/a
		Take down ugly sticks and have more parking.	
		Driving now is a nightmare and Danforth used to be	
0.7	Law 04 0004 04:07 DM	so wide and pleasant. Turning right off Danforth	/
	Jan 04 2021 04:37 PM	awful as you have to look everywhere	n/a
98	Jan 04 2021 04:30 PM	Less cars with handicapped passes parking	n/a
		As Covid restrictions are still in place it is difficult to	
		walk The Danforth at this time. I am often walking in	
		the bike lanes to stay away from others as requested. On occasion when I have to drive on the	
		Danforth I am always frustrated by the lack of	
		movement - with no one in bike lanes. I take side	
		streets most of the time and have noticed many	
aa	Jan 04 2021 04:25 PM	others do the same.s.	n/a
	OGI OT 2021 OT.201 W	Need more room for the vehicles to manure. I lost a	11/U
		lot of business revenue because customers lost a lot	
100	Jan 04 2021 04:24 PM	of parking	n/a
100	JAN 07 2021 07.27 1 W	in baruna	. 1/ 4

Respondents Response Date	Other (please specify)	Tags
<b>101</b> Jan 04 2021 04:22 PM	Cycle lanes are dangerous	n/a
	Stop focusing so much on cyclists when in reality the	
	number of motor vehicles along the Danforth may	
	diminish because it's really annoying driving on the	
	Danforth now. However, they will just use other	
	routes and create congestion elsewhere. Creating	
	bike lanes will not create more cyclists. That's not	
<b>102</b> Jan 04 2021 04:19 PM	how that works.	n/a
<b>103</b> Jan 04 2021 04:19 PM	More parking	n/a
<b>104</b> Jan 04 2021 04:18 PM	by eliminating bicycle Lanes all together	n/a
<b>105</b> Jan 04 2021 04:16 PM	Remove bike lanes and add traffic lanes	n/a
<b>106</b> Jan 04 2021 04:15 PM	Not sure	n/a
	Grants for retailers and restaurants to survive the	
<b>107</b> Jan 04 2021 04:11 PM	pandemic	n/a
<b>108</b> Jan 04 2021 04:02 PM	It can't- don't do it	n/a
	If it wasn't broke don't fix it. Cyclicng on Danforth is	
109 Jan 04 2021 03:39 PM	just plain foolish. I ride on neighborhood streets.	n/a
<b>110</b> Jan 04 2021 03:19 PM	Eliminate bike lanes	n/a
	remove the 24 hour parking and allow for rush hour	
444 1 04 0004 00 40 704	directional no parking. I would support bike lanes if	,
<b>111</b> Jan 04 2021 03:12 PM	this were done. Give a little.	n/a
	Put back the extra lanes for driving. Put bike lines	
440 1 04 0004 00 50 714	on one side of the street. They are a waste in the	,
<b>112</b> Jan 04 2021 02:50 PM	winter.	n/a
	Move bike lane between active traffic and parked	
442 lon 04 2024 42:55 DM	cars. Very supportive of NOT prioritizing rush hour	n/a
113 Jan 04 2021 12:55 PM	single use autos	n/a
	Actually separated bike lanes that prevent blockage	
	by parked vehicles; less focus on making the street	
	driveable and more on making it safe for vulnerable	
<b>114</b> Jan 04 2021 12:19 PM	users; partial or total pedestrianisation	n/a
114 Jan 04 2021 12.13 I W	Remove the bike lanes -put them on side streets Its	II/a
<b>115</b> Jan 04 2021 10:51 AM	safer	n/a
5011 5 1 202 1 10.0 1 7 W	Leave things alone, cyclists are going to get killed	.,, .
<b>116</b> Jan 03 2021 11:55 PM	with those lanes	n/a
55 55 252 1 11155 1 111	DO NOT NEED 24/7 BIKE LANE, NO WINTER	
	BIKE RIDING, CYCLIST SHOULD RIDE OPPOSITE	
	SIDE SO THEY CAN SEE CARS APPROACHING,	
<b>117</b> Jan 03 2021 10:42 PM	CUT OUT DOOR HITTING.	n/a
<b>118</b> Jan 03 2021 09:52 PM	Get ride of the bike lanes.	n/a
<b>119</b> Jan 03 2021 09:39 PM	Remove bike lanes from Woodbine to Victoria Park	n/a
	Remove all the bike lanes. Bicycles should not be	
<b>120</b> Jan 03 2021 09:19 PM	allowed on the streets.	n/a
<b>121</b> Jan 03 2021 08:44 PM	cancellation	n/a
<b>122</b> Jan 03 2021 08:24 PM	Go back to two lanes!	n/a

Respondents Response Date	Other (please specify)	Tags
	More parking and support for drivers. The	
	population is ageing and you are not supporting that	
	demographic. All you care about are bikers and	
<b>123</b> Jan 03 2021 08:20 PM	walkers.	n/a
<b>124</b> Jan 03 2021 08:09 PM	cancel project. it is crap	n/a
<b>125</b> Jan 03 2021 08:03 PM	Only one lane for winter cycling.	n/a
<b>126</b> Jan 03 2021 07:57 PM	Bring back two lanes for cars at rush hour	n/a
	Design intersections to not hold up traffic waiting for	
<b>127</b> Jan 03 2021 07:48 PM	others to turn etc	n/a
<b>128</b> Jan 03 2021 07:14 PM	Accessibility for disabled	n/a
	The bike lanes and reduction of parking spaces	
	have caused a significant amount of road	
	congestion. The bike lane configuration also creates	
<b>129</b> Jan 03 2021 03:55 PM	a safety hazard for people exiting parked cars.	n/a
<b>130</b> Jan 03 2021 10:20 AM	Better traffic flow in certain areas of congestion.	n/a
100 Can CC 2021 10120 7 III	Its not working. The bike lanes create endless blind	11/04
	spots for pedestrians, cyclists, and drivers. Add the	
	jutting patios and you have turned bike lanes into	
	death traps for all. I have halved my shopping on	
	the Danforth because it is too unpleasant now. I go	
	to north york to avoid the street that is a block away	
<b>131</b> Jan 03 2021 09:37 AM	from me.	n/a
131 Jan 03 2021 09:37 AM		n/a
132 Jail 03 202 I 09.23 AW	get rid of those business killing bike lanes  Consideration for increased traffic on other streets	II/a
	like north of danforth, strathmore which had a	
	significantly unsafe increase in traffic with people not	
<b>133</b> Jan 02 2021 10:06 PM	obeying speed limits, even with COVID people	nla
133 Jail 02 2021 10.00 PW	zoomed by with no regard for children playing	n/a
	Even though we cycle, traffic congestion is worse	
424 lan 02 2024 00:40 DM	and lasts longer each day. Less people will visit	n/a
134 Jan 02 2021 08:48 PM	these stores and businesses.	n/a
425 lan 02 2024 00:20 DM	No bike lanes at all would be an improvement	n/a
135 Jan 02 2021 08:38 PM	smarten up John Tory	n/a
426 lon 02 2024 00:02 DM	See my above comments, catering to the few in this	n/a
136 Jan 02 2021 08:02 PM	,	n/a
	The bile lanes and the parking spots are placed in	
	such a way that it becomes very dangerous for a	
407 Law 00 0004 04 40 DM	driver to turn right as their vision of bikes is blocked	1
<b>137</b> Jan 02 2021 04:18 PM	by the cars parked.	n/a
	less commention for delicence weeks 1.9 . 1	
400 1 00 0004 00:47 514	less congestion for drivers, make bike lanes smaller	/
138 Jan 02 2021 02:47 PM	WITH bike signs so bikers can also follow rules!	n/a
139 Jan 02 2021 12:45 PM	Removing the bike lanes	n/a
	Since when did a cycle become the size of a car.	
	Why would you need to dismantle the road this	
	much to put one cycle lane that you can use for half	,
<b>140</b> Jan 02 2021 12:18 PM	a season	n/a

Respondents	Response Date	Other (please specify)	Tags
		Leave the same amount of vehicle lanes and had	
141	Jan 02 2021 12:12 PM	bike lanes on a side street	n/a
142	Jan 02 2021 11:39 AM	Removal of the bike lanes	n/a
143	Jan 02 2021 10:52 AM	Blind spot signal	n/a
		Less parking and more two-lane areas. Bike lanes	
144	Jan 02 2021 10:40 AM	should not be permanent year round.	n/a
		Removing the cycle lanes and bring back two road	
145	Jan 02 2021 10:19 AM	lanes	n/a
146	Jan 02 2021 08:27 AM	Get rid of the bike lanes	n/a
		Scrap it. I agree with the beautification of the	
		danforth with the planter boxes & other things. I am	
		strongly opposed to removing a whole vehicle lane	
		on either side for a bicycle lane that will only be used	
		for maybe 3 to 4 months out of the year due to	
147	Jan 01 2021 07:51 PM	weather.	n/a
148	Jan 01 2021 01:17 PM	It can only be improved by canceling it.	n/a
		You have considered the cyclist, but made it unsafe	
		for pedestrian traffic. I nearly had a few run-ins with	
149	Jan 01 2021 11:48 AM	cyclists as they do not follow rules	n/a
		When driving, turning onto the danforth seems	
		unsafe because I can't see oncoming traffic (due to	
		parked cars and the fact that the lane i'm turning into	
		is that much farther away). Can you solve that	
		somehow? Fewer parking spots? a short "turn into	
150	Dec 31 2020 04:32 PM	danforth" lane?	n/a
		At intersections where vehicles are turning left, it	
		often backs up. If possible, it would be good if	
		vehicles could go around on the right, if the bike	
		lane is free, and barriers aren't installed in that	
	Dec 31 2020 03:14 PM	specific area.	n/a
152	Dec 31 2020 02:27 PM	Study the diversion to other streets	n/a
		create a true pedestrian precinct as in Europe by	
		blocking off extended blocks for walking, patios	
		etc.l.e. Pape to Chester A workable traffic	
		circulation around these areas would need to be	
	Dec 31 2020 12:44 PM	planned out	n/a
	Dec 31 2020 11:18 AM	bring back another traffic lane	n/a
155	Dec 30 2020 09:21 PM	Better street furniture	n/a
		Remove all restrictions to the proper flow of goods	
4=0	D 00 0000 05 00 B14	and services and send child toys (bicycle) to the	
156	Dec 30 2020 05:06 PM	park where they belong	n/a
		Move the cyclists to the middle of the road. They are	
		a hazard for pedestrians and vehicles now. Also	
457	Doo 20 2020 02:40 DM	getting out of the car after parking has noe become	n/o
157	Dec 30 2020 03:48 PM	much more dangerous.	n/a
450	Dog 20 2020 02:47 DM	More cyclist education, cyclists being more	n/a
158	Dec 30 2020 02:17 PM	responsible for their actions (i.e. cyclist insurance)	n/a

Respondents	Response Date	Other (please specify)	Tags
		remove bike lanes in winter and reduce road	
		blockage with those planters and road narrowing	
159	Dec 30 2020 01:20 PM	poles at each cross street	n/a
160	Dec 30 2020 12:28 PM	Remove the bike lanes	n/a
		It can't become safer due to the layout, and new	
161	Dec 30 2020 11:35 AM	road painted lines	n/a
		Trying to accomplish too many things. It's really	
162	Dec 30 2020 08:04 AM	dangerous in the bike lanes. Too many obstacles.	n/a
		Remove the bike lanes and return the Danforth to 2	
163	Dec 29 2020 09:46 PM	driving lanes like it was before!	n/a
		Go Back to 2 motor vehicle lanes, dangerous when	
		parked cars open doors with bikes flying by on the	
		right, not intuitive to look right when stepping out of	
164	Dec 28 2020 09:36 PM	car.	n/a
		With the snow - car travel and parking is a saftey	
165	Dec 26 2020 10:29 AM	concern for people and Emergency vehicles	n/a
		When making right hand turns, off the Danforth, it is	
		difficult to see oncoming bikes in the bike lane due	
		to parked cars. Also, need better enforcement of	
		speed limits on adjacent streets like Browning and	
		Fulton, where motorists are travelling at high	
		speeds, bypassing the Danforth. Consider	
166	Dec 24 2020 11:43 AM	implementing photo radar?	n/a
		Please remove all you changes. At least remove the	
		parking lane if you want to keep the bike lane, but	
167	Dec 20 2020 08:00 PM	not both. Thank you so much,	n/a
		·	
		Change the layout of the Danforth and Jones	
		intersection to add a right turn lane to eastbound	
		traffic. There is a high volume of cars turning right	
		on to jones and extremely few turning right on to	
		Langford which for some reason has a right turn	
		lane in the westbound direction. Also the eastbound	
		congestion between woodbine and Dawes Rd	
168	Dec 18 2020 04:58 PM	caused by the changes is completely unacceptable	n/a
	Dec 18 2020 11:17 AM	Remove the bike lanes	n/a
	Dec 15 2020 02:09 PM	less 'wiggling' around barriers: dangerous at night!	n/a
	Dec 14 2020 07:23 PM	Cycle signals, to keep pedestrians safer	n/a
		GET RID OF BIKE LANES- NOT USED OFTEN	
172	Dec 14 2020 08:11 AM	ENOUGH TO WARRENT HAVING THEM THERE	n/a
		Recently, I actually saw a big delivery truck (on 2	
		occasions) parking in the live lane, facing against	
		traffic, with a ramp down unloading supplies for a	
		store on the Danforth. this was in the middle of the	
		day. This is unacceptable. Why is the City/Police not	
		monitoring this crazy behaviour in the new street	
173	Dec 13 2020 03:46 PM	layout and the fallout from that?	n/a
		,	

Respondents Response Date	Other (please specify)	Tags
	Intensive use of the laneways parallell to The Dan	5
	either for cycling or loading; reduce confusion of	
<b>174</b> Dec 13 2020 01:37 PM	markers at local street intersections	n/a
	Street parking on Danforth should be removed and	
	more parking created on other areas. Concrete	
	dividers look horrible. much better looking dividers	
<b>175</b> Dec 13 2020 03:21 AM	on bloor between yonge and bay.	n/a
<b>176</b> Dec 12 2020 01:30 PM	remove bike lanes	n/a
<b>177</b> Dec 12 2020 11:34 AM	more on street parking	n/a
	Safety improvements for pedestrians especially with	
<b>178</b> Dec 12 2020 11:20 AM	cyclists they don't stop for anybody	n/a
179 Dec 12 2020 09:24 AM	Get rid of it	n/a
	Better sidewalk use enforcement. Keep cyclists and	
<b>180</b> Dec 12 2020 07:59 AM	ebike users off sidewalks	n/a
<b>181</b> Dec 12 2020 06:37 AM	Disability parking spots	n/a
	Removal of cycle lanes and patios in winter. Or	
	moving cycle lanes to side roads where they are	
<b>182</b> Dec 11 2020 09:51 PM	safer for all users.	n/a
	ticket entitled cyclists for the ridiculous lack of	
	courtesy and following the rules you would crucify a	
<b>183</b> Dec 11 2020 09:32 PM	motorist for doing.	n/a
	Consult vulnerable people who don't have access to	
<b>184</b> Dec 11 2020 09:22 PM	technology	n/a
<b>185</b> Dec 11 2020 09:06 PM	Clearance for pedestrians	n/a
<b>186</b> Dec 11 2020 08:42 PM	I like the one lane of car traffic in each direction, but the turn lanes are a disaster. Advances are required for left turns and if this could be created near the end of the light as well, it would be very helpful. Cars keep going through up until the red light, same for pedestrians and bicyclists. Cars are turning on the red. It should only be the car waiting in the intersection, but sometimes up to 3 cars behind turn on the red. They go into the advance for the other direction. It's so dangerous and frustrating. Bicyclists and pedestrians need to stop crossing on the red!! My kid went to cross because other people were crossing and I had to hold him back. It's confusing as to when the cars can turn right and cross the bike lanes. Bicyclist need to learn the rules of the road and pass a right turning car on the left, not the right. It's easy to be seen and be safe when you know the rules of the road.	n/a
100 DGG 11 Z0Z0 00.4Z 1 WI	More parking. Some areas almost no spots	11/4
<b>187</b> Dec 11 2020 08:35 PM	available. I travel less because I usually drive.	n/a

Respondents	Response Date	Other (please specify)	Tags
		I have stopped using the Danforth for travel to and	
		from the city core due to safety, parking and time. It	
		is very confusing, most parking is gone. drivers are	
		flummoxed and the cyclists are out of control. Dining	
		is dirty and polluted and retail is only available to	
		walkers now. I don't spend money on the Danforth	
		any longer. Therefore, the education, signals,	
		loading zones, and activation don't matter. Yorkville	
188	Dec 11 2020 08:23 PM	is easier to navigate safely!!	n/a
	202 11 2020 00:20 1 111	As a major route to downtown I do not believe that	117 CA
		bike lanes on the Danforth are safe and/or	
189	Dec 11 2020 08:21 PM	necessary.	n/a
	Dec 11 2020 08:18 PM	take out the bike lanes	n/a
100	D00 11 2020 00.10 1 W	take out the bike lanes	TI/ CI
		get rid of it. it made driving more dangerous	
		because it's very difficult to see pedestrians, cycles	
191	Dec 11 2020 08:15 PM	and other cars when making turns on to Danforth	n/a
	Dec 11 2020 08:01 PM	It's awful	n/a
192	530 11 2020 00.011 W	The restaurant patios need to be addressed. With a	11/ U
		sidewalk patio and a pavement patio pedestrians are	
		literally walking through the middle of a restaurant	
		with waiters running back and forth between	
		pedestrians. I haven't been to a restaurant since	
		before Covid and I did not feel comfortable walking	
		<u> </u>	
102	Dec 11 2020 07:54 PM	through the middle of an outdoor restaurant on the Danforth	n/a
193	Dec 11 2020 07.54 FW	require cyclists to register their bikes & undergo	II/a
		cycle education to buy a license to pay for all this	
194	Dec 10 2020 05:49 PM	crap	n/a
134	Dec 10 2020 03.43 1 W	Grap	II/a
195	Dec 10 2020 05:28 PM	Making the danforth into a one lane street is horrible	n/a
133	Dec 10 2020 00.20 1 W	Making the damoral into a one lane street is normale	11/α
		Curbside patios must be restricted to the sidewalk to	
196	Dec 10 2020 04:26 PM	allow for a consistent bike path and better parking.	n/a
130	230 10 2020 0 1.20 1 W	Make the parking adjacent to the sidewalk for	. 1, 4
		pedestrian comfort and safety Put the bike lane in	
		the road with the other moving traffic so it's	
197	Dec 10 2020 03:11 PM	completely separated from the sidewalk.	n/a
	Dec 10 2020 03:11 PM	One bike lane instead of two.	n/a
190	530 TO 2020 02.00 T IVI	Way better signage for all moving vehicles, including	11/ U
199	Dec 10 2020 01:09 PM	mo pets, bikes, etc	n/a
	Dec 10 2020 01:09 FM	Danforth 4 lanes	n/a
200	DOG 10 2020 00.01 AIVI	why cyclists can't use quieter streets is beyond me.	11/4
		must take away parking from merchants with this	
201	Dec 09 2020 04:31 PM	plan	n/a
201	DCC 03 2020 04.3 1 F W	REMOVE the bike lanes. Especially the ones on	11/4
202	Dec 08 2020 07:14 PM	Woodbine.	n/a
	Dec 08 2020 07:14 PM	get rid of the bike lanes and improve transit	n/a
203	DCC 00 2020 00.04 F W	Section of the pive laties and improve transit	11/a

204 Dec 08 2020 01:32 PM secondary roads 205 Dec 08 2020 05:36 AM Remove bike lanes More training and it they should also be rules of the road  Bring back two live directions plus part share the road rath lane. Danforth is be We can't ignore the handle the large volume.	road safety education for cyclists e held accountable for breaking e lanes of vehicle traffic in both king in curb lane. Bicycles should ner than have their own dedicated both a Main Street and a highway, e fact that it must continue to blume of traffic that uses it to get owntown, as well as the large at uses it to get to and from the hbourhood. Since the lane hanged where I do my shopping,	n/a n/a n/a
205 Dec 08 2020 05:36 AM  Remove bike lanes More training and it they should also be rules of the road  Bring back two live directions plus part share the road rath lane. Danforth is b We can't ignore the handle the large vo	road safety education for cyclists e held accountable for breaking a lanes of vehicle traffic in both king in curb lane. Bicycles should ner than have their own dedicated both a Main Street and a highway. The fact that it must continue to blume of traffic that uses it to get owntown, as well as the large at uses it to get to and from the hbourhood. Since the lane	n/a
Dec 07 2020 07:52 PM  Bring back two live directions plus part share the road rath lane. Danforth is be we can't ignore the handle the large volume.	road safety education for cyclists e held accountable for breaking a lanes of vehicle traffic in both king in curb lane. Bicycles should ner than have their own dedicated both a Main Street and a highway. The fact that it must continue to blume of traffic that uses it to get owntown, as well as the large at uses it to get to and from the hbourhood. Since the lane	
they should also be rules of the road  Bring back two live directions plus part share the road rath lane. Danforth is be we can't ignore the handle the large volume.	e held accountable for breaking  e lanes of vehicle traffic in both king in curb lane. Bicycles should her than have their own dedicated both a Main Street and a highway. e fact that it must continue to blume of traffic that uses it to get bowntown, as well as the large at uses it to get to and from the hbourhood. Since the lane	n/a
Dec 07 2020 07:52 PM  rules of the road  Bring back two live directions plus part share the road rath lane. Danforth is be We can't ignore the handle the large volume.	e lanes of vehicle traffic in both king in curb lane. Bicycles should her than have their own dedicated both a Main Street and a highway. The fact that it must continue to blume of traffic that uses it to get owntown, as well as the large at uses it to get to and from the hbourhood. Since the lane	n/a
Bring back two live directions plus parl share the road rath lane. Danforth is be we can't ignore the handle the large vo	king in curb lane. Bicycles should her than have their own dedicated both a Main Street and a highway. The fact that it must continue to blume of traffic that uses it to get owntown, as well as the large at uses it to get to and from the hbourhood. Since the lane	n/a
directions plus part share the road rath lane. Danforth is b We can't ignore the handle the large vo	king in curb lane. Bicycles should her than have their own dedicated both a Main Street and a highway. The fact that it must continue to blume of traffic that uses it to get owntown, as well as the large at uses it to get to and from the hbourhood. Since the lane	
volume of traffic the shops in their neight reduction, I have concluding to drive fitime than to wait in	urther away since it takes less traffic on Danforth. Please	n/a
<b>207</b> Dec 07 2020 07:27 PM return Danforth to	two lanes of vehicular traffic.	n/a
cyclists want a way	ges with the cycle lanes is that fast to overtake those travelling at ad appropriate) speeds	n/a
Road education an	nd enforcement for cyclists.	11/4
· ·	ovements for cyclists, although stop signs and traffic lights only	
<b>209</b> Dec 07 2020 05:27 PM occasionally.		n/a
<b>210</b> Dec 07 2020 12:08 PM Improve flow of tra	ffic	n/a
<b>211</b> Dec 07 2020 11:39 AM Get rid of parking s	spaces	n/a
<b>212</b> Dec 07 2020 11:14 AM Move cycling route	to side streets	n/a
<b>213</b> Dec 07 2020 10:41 AM Put back the 2-land	e roads	n/a
	anes and have the cars parked	
<b>214</b> Dec 07 2020 09:02 AM closer to the curb.		n/a
would not always for passing vehicles.	ted very attractive or appealing. I eel safe sitting close to road and A car lost control and went into	n/o
<b>215</b> Dec 07 2020 08:42 AM shoppers at Carlav	v and Queen for instance	n/a
<b>216</b> Dec 07 2020 07:40 AM reducing lanes for	anes on major roads, stop motor vehicles. It is a nightmare.	n/a
<b>217</b> Dec 06 2020 08:27 PM By removing bike l	ancs	n/a
making it even har social distancing -	ecious sidewalk space to patios, der for pedestrians to maintain bikes and businesses put ahead ot the needed balance of interests!	n/a

Respondents	Response Date	Other (please specify)	Tags
		Enforcing road/sign laws with Cyclists; ticketing	
219	Dec 06 2020 09:22 AM	offenders	n/a
220	Dec 06 2020 08:03 AM	Cyclist enforcement	n/a
		Enforce rules on pedestrians and bikers. Eliminate	
		parking on one side. Build dedicated biker lane with	
		curbs on side with no parking. 2 lanes for cars 1	
		other cub lane for drop off for people from their cars.	
		Build 3 story parking lots at 3 locations, so people	
		can then walk to stores and restaurants. Outlaw	
		pop shops. Add police walking. Get ride of people	
		selling drugs. Add music, trees, plants, permeable	
		sidewalks for rain water. Add security cameras at	
221	Dec 05 2020 10:26 PM	every intersection.	n/a
EE 1	Dec 00 2020 10.20 1 W	Ideally the traffic would be behind the retail spaces -	II/ G
		not down the middle but of course that cannot be	
		changed. I think the project is trying to cram in too	
		many elements into a limited space. It is an	
222	Dec 05 2020 06:48 PM	improvement and the slowing the traffic is better.	n/a
	Dec 03 2020 00.40 1 W	Bike lanes on adjacent streets - IE, Strathmore. I	II/a
		drive more on side streets now due to the	
222	Dec 05 2020 04:30 PM	congestion. As a cyclist, I still prefer to be on a quietier street	n/a
223	Dec 03 2020 04.30 PW	Road rule enforcement must be performed on bikes,	II/a
		·	
224	Dec 05 2020 02:48 PM	make a proper city wide plan for bike lanes the	n/a
224	Dec 03 2020 02.48 FW	current plan makes no sense.	II/a
		Significantly better personal cyclist safety education	
225	Dec 05 2020 02:03 PM	and greater bicycle traffic law enforcement by police.	n/a
225	Dec 03 2020 02.03 PW	improve travel times for through traffic; incorporate	II/a
226	Dec 05 2020 01:53 PM		n/a
220	Dec 03 2020 01.33 PW	snow removal capability	II/a
		This project only supports people that use bikes. It	
		does not support those that drive. Supporting those	
		that bike, will bring business down for those that	
		shop, for those that cannot cycle because of their	
		age, and health conditions. Would decrease	
		business on the Danforth, especially during the	
		winter months, when the bikes are not even used	
		and there is very few parking spots. The best that	
		came out of this are the more patios!!! This should	
		be allowed as much as possible, because people	
20-	D 05 0000 40 00 DM	love them and use them. It attracts those from other	1
227	Dec 05 2020 12:06 PM	cities. t.twodrw	n/a
		1 11 11 11 11 11	
252	D 05 0000 44 50 11:	More accessibility for people with with a spectrum of	,
228	Dec 05 2020 11:59 AM	disabilities (see my response in the box for Q#13.)	n/a
	D 05 0000 44 00 43	enforcement of pedestrians not following traffic	,
229	Dec 05 2020 11:06 AM	signal rules	n/a

Respondents	Response Date	Other (please specify)	Tags
	D 05 0000 40 55 414	Sidewalk adjustments to eliminate bunching up and	,
230	Dec 05 2020 10:55 AM	lineups of people interfering with pedestrian flow.	n/a
004	D 05 0000 40-04 AM	Bike lanes not straight. Pedestrians often walk into	
	Dec 05 2020 10:24 AM	oncoming bike traffic.	n/a
232	Dec 05 2020 09:59 AM	less paint you should have been transparent, this has been	n/a
		shifty since the beginning. Why aren't bike lanes	
		being pushed through all of our parks and then	
		through certain corridors in the city, as opposed to	
		EVERY SINGLE STREET and tying this entire city	
233	Dec 05 2020 09:22 AM	up like a total nightmare?	n/a
234	Dec 05 2020 08:52 AM	Remove the bicycle lanes	n/a
		Keep bikes off Danforth. I ride bike on Hogarth and	
	Dec 05 2020 12:05 AM	Strathcona and it's safer.	n/a
	Dec 04 2020 11:24 PM	Cyclists need to yield to pedestrians	n/a
237	Dec 04 2020 09:06 PM	Return to the way it was.	n/a
	D 04 0000 00 50 DM	Hard to evaluate with fewer commuting	,
238	Dec 04 2020 08:50 PM	needs/vehicle traffic	n/a
220	Doo 04 2020 00:24 DM	designated right turn lanes, stronger planters to	nlo
239	Dec 04 2020 08:24 PM	protect cyclists,	n/a
		Too many cyclist and pedestrian interactions. Cyclist	
240	Dec 04 2020 08:24 PM	need to obey the rules at road crossings and lights.	n/a
	Dec 04 2020 08:16 PM	Clearer design	n/a
	Dec 04 2020 08:12 PM	More turning lanes and cyclist safety enforcement	n/a
		Less emphasis on blaming the driver and do more to	
		regulate cyclists, who now think they own the	
		Danforth, don't need to look out for pedestrians, and	
243	Dec 04 2020 08:03 PM	think traffic signals are pretty decorations.	n/a
		The whole thing need re-engineering to make it	
		safer. More control of rogue cyclists needed. Parts of the Danforth sidewalk are so crowded with	
244	Dec 04 2020 07:50 PM		n/a
244	Dec 04 2020 07.30 FW	objects it is impossible to socially distance.  This project advanced too many goals at the same	11/a
		time, and in the middle of a health crisis. It was very	
245	Dec 04 2020 07:45 PM	ill advised.	n/a
		Removing the cycle lanes and increasing car lanes	
246	Dec 04 2020 07:23 PM	during rush hour from late fall to early spring.	n/a
		Loading zones for off hours. But just look at	
		examples of other cities solutions. Perhaps look at	
		Paris, as just one example. Mayor Hildago is	
		eliminating half the car access and opining the entire	
0.47	D 04 0000 07 40 D14	city to pedestrian and bike friendly use Bike paths	/
	Dec 04 2020 07:16 PM	on every street.	n/a
248	Dec 04 2020 07:11 PM	Widen the sidewalk so patios are not in the street.	n/a

Respondents	Response Date	Other (please specify)	Tags
		Beyyer education for both drivers and cyclists and	
		maybe pass a bylaw for cyclists to use the actual	
		bike lane if there is one instead of causing safety	
249	Dec 04 2020 07:08 PM	issues jumping in and out of live lanes of traffic	n/a
250	Dec 04 2020 07:05 PM	Back to the drawing board.	n/a
		The bike lanes should be seasonal. East and	
		Westbound lanes from April to October in the north	
		and south sides of the street. But in winter have	
251	Dec 04 2020 06:56 PM	two directional bike lanes just on the north side.	n/a
		Stop restricting cars pedestrian safety is also	
		worse with cyclists paying even less attention than	
252	Dec 04 2020 06:55 PM	before	n/a
253	Dec 04 2020 06:49 PM	More space for pedestrians	n/a
		With all the congestion in Toronto to take away 2	
		lanes from a main cross-city thoroughfare is	
		ridiculous! Add an accident or a little construction &	
254	Dec 04 2020 06:41 PM	you have the PERFECT STORM!	n/a
255	Dec 04 2020 06:33 PM	No reduction of motor vehicle lanes	n/a
		put the bike lanes alongside traffic as opposed to	
256	Dec 04 2020 06:31 PM	behind a never ending row of parked cars	n/a
257	Dec 04 2020 06:31 PM	I answered this in an earlier question.	n/a
		Better enforcement of by-product illegal parking.	
		Also I feel the city has not experienced Toronto	
		winter when accumulation interferes with parking as	
	Dec 04 2020 06:26 PM	well as fluid traffic flow.	n/a
	Dec 04 2020 06:19 PM	The road is to narrow to be restricted further	n/a
260	Dec 04 2020 06:18 PM	remove parking	n/a
		Congestion at the traffic intersections, not safe for	
	Dec 04 2020 06:18 PM	left hand turns	n/a
	Dec 04 2020 06:18 PM	Bollards are not attractive	n/a
263	Dec 04 2020 06:15 PM	Remove bike lanes or license bikes	n/a
		More lighting. More reflectors along the bike curb to	
		remind drivers about the lanes because they are	
		hard to see in areas where there are no cars/no	
		parked cars. And YIELD signs at every corner and	
		every major driveway (like square boy) to remind	
		cars that are turning right to yield to bikes. Even with	
004	D 04 0000 00:07 DM	the lanes that continues to be a MAJOR threat to	1
264	Dec 04 2020 02:27 PM	bikers.	n/a
		More places to lock bikes. Have a passing lane	
265	Doc 04 2020 02:44 DM	within the bike lane so slow riders who don't know	n/o
∠05	Dec 04 2020 02:14 PM	proper etiquette won't hold up others.	n/a
		Please educate cyclists that the danforth is busy.	
		There are times when othe vehicles might need to	
266	Dec 04 2020 01:12 PM	safely cross the bike lane or patially block it in order to turn onto the Danforth.	n/a
	Dec 03 2020 09:58 PM	No bike lanes. More parking and loading zones	n/a n/a
207	Dec 03 2020 09.30 FIVI	TWO DIKE IAITES. WIDE PAIKING AND IDAULING ZUITES	11/4

Respondents	Response Date	Other (please specify)	Tags
		I don't think it can be improved much. I don't like	
268	Dec 03 2020 09:54 PM	much at all about the changes.	n/a
269	Dec 03 2020 08:56 PM	disability needs	n/a
		Curb side extensions eliminated, consider removing	
		one bike lane in winter months, current stanchions,	
		planters and concrete barriers too busy and	
270	Dec 03 2020 08:55 PM	distracting. I Like the patio extensions	n/a
		More options for vehicle alternate routes. Making	
		Mortimer St a 'crosstown route' fixing the lights so	
271	Dec 03 2020 07:50 PM	you can move across faster.	n/a
		Install 2 way bike lanes on one side of the street	
		only with safety barriers for protection. Lakeshore in	
		Mimico area has done this successfully. No need to	
		have bike lanes on both sides of the street. Much	
272	Dec 03 2020 07:14 PM	safer for all	n/a
273	Dec 03 2020 06:10 PM	Remove the bike lanes	n/a
		Bike Lanes not wide enough for passing. Too many	
		bikes using the driving lane to pass as they want to	
		go faster. Very difficult getting out of your car into	
274	Dec 03 2020 05:53 PM	live lane of traffic.	n/a
	Dec 03 2020 05:18 PM	Move the bikes to side streets.	n/a
	Dec 03 2020 04:59 PM	Get ride of the bike lanes its ridiculous	n/a
277	Dec 03 2020 04:53 PM	Cycle lanes should be seasonal May-Oct	n/a
		Keep bike lane moving through straight not obstacle	
		course. You promised beautiful planter boxes and	
		nice art. We got cheap black plastic weed filled	
		boxes and tacky third rate art. Why did the people	
		that did the mural next to big church only use half	
		the wall? Get rid of white striped no parking spaces.	
		Add second lane for traffic that changes direction	,
278	Dec 03 2020 12:58 PM	during rush hours.	n/a
		TAKE OUT CONCRETE BLOCKS. NO ONE CAN	
		PASS IN BIKE LANE BECAUSE OF THE BLOCKS	
		SO THEY GO INTO THE STREET. ALLOW FOR	
		MORE ROOM FOR PARKING SO YOU DONT	
		OPEN YOUR DOOR AND GET HIT BY A CAR.	
		KEEP PATIOS ON SIDEWALK NOT ON STREETS.	
		IT BECOMES AN OBSTACLE COURSE FOR	
		CYCLISTS WHEN THE LANES CHANGE. TOO	
070	Dec 03 2020 12:56 PM	DANGEROUS. KEEP BIKE LANES WITHOUT ALL	n/o
		THE BARRICADES.	n/a
280	Dec 03 2020 02:30 AM	4 LANES	n/a

Respondents	Response Date	Other (please specify)	Tags
		The Danforth is a nmajor artery of Toronto which	
		supports both businesses and homes. Furhermore,	
		it can get quite congested at times, like on	
		weekends and the summer. Therefore, I feel that it	
		is imperative that the road is kept as efficient as	
		possible with as few distractions as possible. I feel	
		that safety is totally compromised with you put	
		obstacles on the road and clutter it with all kinds if	
		signage. It just becomes a confusing mess for no	,
	Dec 02 2020 11:55 PM	reason at all.	n/a
282	Dec 02 2020 06:21 PM	Remove bicycle lane	n/a
		Rethink how a car user and/or passengers can	
		safely access the sidewalk. Be careful with	
202	Dec 02 2020 06:04 PM	expanding the patios, we all need space to walk and distance.	n/a
203	Dec 02 2020 00.04 FIVI	uistance.	II/a
		Provide space for each type of transporation based	
284	Dec 02 2020 03:17 PM	on user numbers during November to March.	n/a
	Dec 02 2020 02:17 PM	removel of the bike lanes	n/a
	Dec 02 2020 12:06 PM	Remove it	n/a
	Dec 02 2020 11:26 AM	Remove it	n/a
		restrictions on parking on secondary roads to only	
288	Dec 02 2020 05:49 AM	by permits	n/a
		It can't be improved as the whole concept is flawed	
289	Dec 01 2020 10:23 PM	and detrimental to the profitability of retailers.	n/a
		It's great in summer when there are patios used,	
		some people not driving (out of town) and more	
	D 04 0000 00 00 DM	cyclists. Not so sure about winter or after pandemic	,
290	Dec 01 2020 09:30 PM	when more people back in office, commuting.	n/a
		I think the design should keep moving traffic all on	
		the road and parked cars protecting pedestrians and	
		allowing for safe egress from parked cars. In other words, the bike lanes should be on the road side of	
201	Dec 01 2020 09:19 PM	the cars.	n/o
231	Dec 01 2020 03.13 FW	There's too much congestion motor vehicles,	n/a
		subways, buses, people, curbside p/u, parking,	
		patio's. You're trying to do too many things in too	
292	Dec 01 2020 08:41 PM	small a space. I believe accidents will increase.	n/a
		seasonal bike lanes. They are obviously not used	. ,, 🛥
293	Dec 01 2020 08:19 PM	in winter 2. remove parking	n/a
		i J	

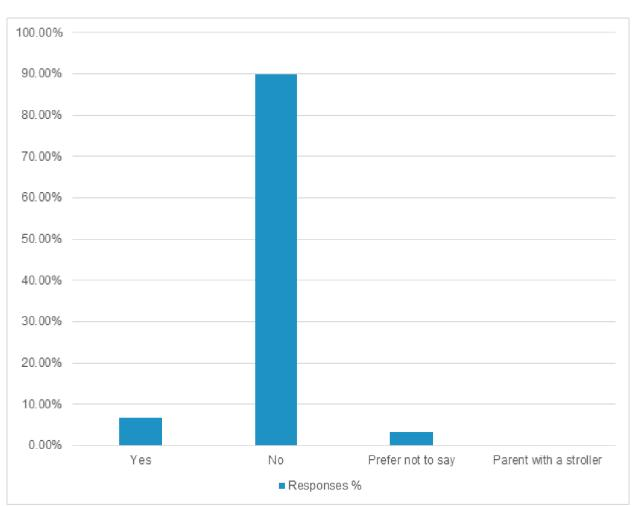
### Danforth Study - Community Meeting 3 Survey

Respondents	Response Date	Other (please specify)	Tags
		the traffic and congestion is extremely high. The turn	
		lanes from side streets onto danforth need to be	
		revisited. Cars cannot see approaching traffic or	
		cyclists and in the process, block the cycle track. As	
		well, the lanes are so narrow in spots that when	
		turning, there will be collisions with on coming	
294	Dec 01 2020 08:14 PM	vehicles.	n/a
295	Dec 01 2020 08:13 PM	right turn lane at all intersections	n/a
296	Dec 01 2020 07:52 PM	Remove the bike lanes and go back to two lanes	n/a
297	Dec 01 2020 06:19 PM	Remove the bike lanes	n/a
		Cyclist training and enforcement. Need ONE not	
		four sets of rules. Pedestrian and driver training in	
298	Dec 01 2020 04:03 PM	dealing with the other modes.	n/a
		More disabled parking. We cannot walk three blocks	
		and we can't negotiate patios with a walker or	
299	Dec 01 2020 02:07 PM	wheelchair to get to our destination business.	n/a



# Q 25.Do you identify as someone who has a disability or accessibility need, such as someone with reduced mobility?

Answered 2133 Skipped 394



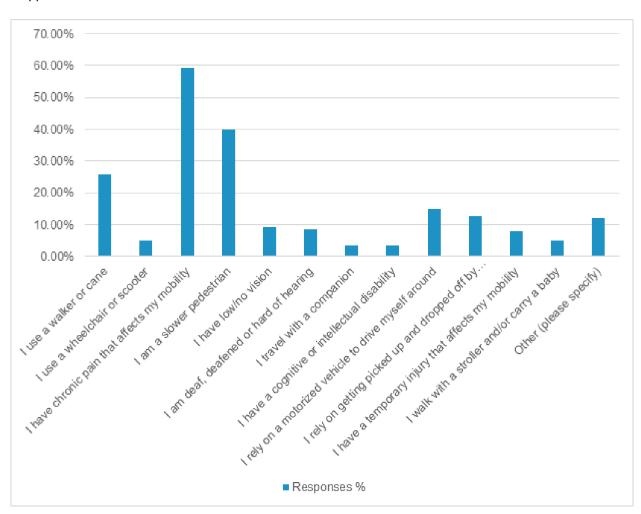
Answer Choices	Responses %	Responses #
Yes	6.75%	144
No	89.83%	1916
Prefer not to say	3.42%	73
Parent with a stroller	0.00%	0



### Q 26. Please describe your mobility needs.

(Select all that apply)

Answered 140 Skipped 2387







#### **Community Meeting 3 Survey Results**

Answer Choices	Responses %	Responses #
I use a walker or cane	25.71%	36
I use a wheelchair or scooter	5.00%	7
I have chronic pain that affects my mobility	59.29%	83
I am a slower pedestrian	40.00%	56
I have low/no vision	9.29%	13
I am deaf, deafened or hard of hearing	8.57%	12
I travel with a companion	3.57%	5
I have a cognitive or intellectual disability	3.57%	5
I rely on a motorized vehicle to drive myself around	15.00%	21
I rely on getting picked up and dropped off by others (e.g. WheelTrans)	12.86%	18
I have a temporary injury that affects my mobility	7.86%	11
I walk with a stroller and/or carry a baby	5.00%	7
Other (please specify)	12.14%	17



#### **Community Meeting 3 Survey Results**

Respondents	Response Date	Other (please specify)	Tags
1	Jan 24 2021 05:27 PM	I cycle with a child in a bike seat, bike trailer or cargo bike	n/a
2	Jan 11 2021 02:06 PM	I have limited ability to traverse uneven, slippery & snow covered terrain. Unable to shift direction quickly to avoid bumping into others or to maintain required for 'COVID physical distancing'	n/a
3	Jan 09 2021 08:25 PM	I cannot cycle anymore, and use an electric scooter instead (vespa size)	n/a
4	Jan 09 2021 02:04 PM	cramp fasciculation syndrome, stenosis	n/a
5	Jan 07 2021 02:16 PM	I use an electric scooter because I can't bike. now I'm supposed to go on the road with cars? that's putting my life at risk. Shame on you	n/a
6	Jan 04 2021 06:10 PM	I am 85 years old in good health but need to be careful	n/a
7	Jan 04 2021 04:31 PM	I am insulin dependent diabetic and have to watch how much exercise I do	n/a
8	Jan 04 2021 04:11 PM	I have IBD and occasionally need urgent access to washroom facilities	n/a
9	Dec 14 2020 07:24 PM	Anxiety disorder that causes anxiety in crowds	n/a
10	Dec 08 2020 02:10 PM	There are environmental conditions that reduce mobility.	n/a
11	Dec 06 2020 02:11 PM	I have an impaired gait which is permanent - I use an accessibility parking permit	n/a
12	Dec 06 2020 05:32 AM	Since 2016when due to a heart condition, I have had issues with my balance and have been forced to walk very slowly thereby annoying other pedestrians/mothers with baby carriages, other elderly pedestrians etc.	n/a
13	Dec 05 2020 09:25 AM	I also have lung disease that prevents me from walking far, this happened after last December and its disabling and I do not have the luxury to ride a bike to walk long distances as even a block leaves me winded. Perhaps the city will realize that with covid, there are a lot of long haulers who cannot do what they did before.	n/a
14	Dec 04 2020 09:17 PM	I am autistic	n/a





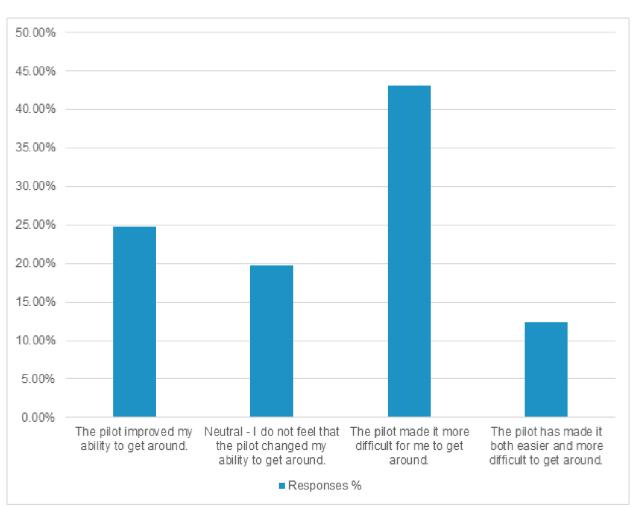
#### **Community Meeting 3 Survey Results**

Respondents	Response Date	Other (please specify)	Tags
15	Dec 04 2020 08:28 PM	For privacy reasons I will not say	n/a
16	Dec 04 2020 08:26 PM	i have a permanent disability that requires me to park close to where i would shop	n/a
17	Dec 03 2020 08:57 PM	if i drive i need to park close to the store/restaurant	n/a



## Q 27. Overall, please describe how the pilot impacted your ability to get around on the Danforth.

Answered 137 Skipped 2390



Answer Choices	Responses %	Responses #
The pilot improved my ability to get around.	24.82%	34
Neutral - I do not feel that the pilot changed my ability		
to get around.	19.71%	27
The pilot made it more difficult for me to get around.	43.07%	59
The pilot has made it both easier and more difficult to		
get around.	12.41%	17





### Q 28.Please describe why you selected your answer above:

Answered 110

Skipped 2417

Respondents	Response Date	Responses	Tags
1	Jan 24 2021 05:29 PM	and bike with my preschool-aged child on the Danforth.	n/a
2	Jan 21 2021 08:19 AM	Driving is a complete nightmare, but walking was easier.	n/a
	1 40 0004 00 00 DM	drop offs not next to the curb	,
3	Jan 19 2021 09:08 PM	but I like the extra space at cross walks	n/a
4	Jan 16 2021 06:10 PM	cars slowed down some what	n/a
5	Jan 14 2021 07:01 PM	there is no parking and traffic chaos during peak hours. I avoid the Danforth now.	n/a
6	Jan 14 2021 12:41 PM	Less parking	n/a
7	Jan 12 2021 11:28 AM	pedestrian safety. The curb extensions and concrete barriers for bike lanes are great.	n/a
8	Jan 11 2021 07:17 PM	difficult to cross bike lanes at times and hard to take groceries from sidewalk to vehicle	n/a
9	Jan 11 2021 06:46 PM	Because when parked, the traffic is to my car. Trying to get in and out is a nightmare!!! Taking my life in my hands! No thanks. I'll take my money elsewhere.	n/a
10	Jan 11 2021 06:23 PM	I feel very insecure getting out of my car. I feel like I am right in the middle of traffic	n/a
44	Jan 11 2021 02:30 PM	maintain physical distancing on a much more congested sidewalk; with less ability to step aside, either closer to the storefronts or into the street [due to busy bike lanes or busy curbside restaurant paties bick up & drop off points] has made the stretch	n/o
11	Jan 11 2021 02.30 PM	patios/pick-up & drop off points] has made the stretch	n/a

roadways are too dangerous. I cannot safely access the Danforth w/o breaking rules, which I must as an ecyclist. The bike lanes are too narrow to pass other bikes safely. Danforth is a major thoroughfare, that's just reality. Forcing drivers to get stuck doubling their commute time is cruel! Prioritzing cyclists has created a dangerous culture of entitlement where cyclists feeling they have all the right of way, including running red lights, going through intersections when cars are turning with right of way, expecting all others to move out of their way, including pedestrians. Pedestrians regularly use the bike lanes to "social distance" and often do not move. E-scooters must use the bike lanes, which are too narrow, otherwise the cars, which can go much faster, drive around and in front of us. THIS IS A BLOODY NIGHTMARE!!!!  For cyclists, going through intersections is dangerous this way, because we cannot see the cars turning right before us, and more dangerous for cars, as they cannot properly see oncoming cycles until the car is in the bike lane, due to blockages of vision from parked cars. I've witnessed countless near-hits from this. Not that bicyclists give right of way now anywayl This is now a "bicycle road" apparently.□  12 Jan 09 2021 08:42 PM  13 Jan 09 2021 04:52 PM  14 Jan 09 2021 04:52 PM  15 Jan 09 2021 02:14 PM  15 Jan 09 2021 02:14 PM  16 Jan 09 2021 02:09 PM  16 Jan 09 2021 05:55 AM  No comments.  I mostly get around on foot. This is the same as before the pilot.  17 Jan 08 2021 07:00 PM  18 Jan 09 2	Respondents	Response Date	Responses	Tags
the Danforth w/o breaking rules, which I must as an ecyclist. The bike lanes are too narrow to pass other bikes safely. Danforth is a major thoroughfare, that's just reality. Forcing drivers to get stuck doubling their commute time is cruel! Prioritizing cyclists has created a dangerous culture of entitlement where cyclists feeling they have all the right of way, including running red lights, going through intersections when cars are turning with right of way, expecting all others to move out of their way, including pedestrians. Pedestrians regularly use the bike lanes. Pedestrians regularly use the bike lanes to social distance" and often do not move. E-scooters must use the bike lanes, which are too narrow, otherwise the cars, which can go much faster, drive around and in front of us. THIS IS A BLOODY NIGHTMARE!!!  For cyclists, going through intersections is dangerous this way, because we cannot see the cars turning right before us, and more dangerous for cars, as they cannot properly see oncoming cycles until the car is in the bike lane, due to blockages of vision from parked cars. I've witnessed countless near-hits from this. Not that bicyclists give right of way now anyway! This is now a "bicycle road" apparently.  12 Jan 09 2021 08:42 PM  The new blue bars at intersections force (e-)cyclists and walking devices. In many cases they follow the law less than drivers.  The problem of cyclists was a very big issue for me. I was almost hit twice by cyclists travel very fast and with the barricades they don't look out beyond and consider pedestrian traffic. I was an avid cyclisits behind you waiting for you to park successfully and it seems there are many drivers who have difficulty making it in one go.  16 Jan 09 2021 02:09 PM  No comments.  I mostly get around on foot. This is the same as		·	roadways are too dangerous. I cannot safely access	
bikes safely. Danforth is a major thoroughfare, that's just reality. Forcing drivers to get stuck doubling their commute time is cruell Prioritizing cyclists has created a dangerous culture of entitlement where cyclists feeling they have all the right of way, including running red lights, going through intersections when cars are turning with right of way, expecting all others to move out of their way, including pedestrians. Pedestrians regularly use the bike lanes to "social distance" and often do not move. E-scooters must use the bike lanes, which are too narrow, otherwise the cars, which can go much faster, drive around and in front of us. THIS IS A BLOODY NIGHTMARE!!!□  For cyclists, going through intersections is dangerous this way, because we cannot see the cars turning right before us, and more dangerous for cars, as they cannot properly see oncoming cycles until the car is in the bike lane, due to blockages of vision from parked cars. I've witnessed countless near-hits from this. Not that bicyclists give right of way now anyway! This is now a "bicycle road" apparently.□  12 Jan 09 2021 08:42 PM  The new blue bars at intersections force (e-)cyclists and walking devices. In many cases they follow the law less than drivers.  13 Jan 09 2021 04:52 PM  Land 14 Jan 09 2021 02:14 PM  Consider pedestrian traffic. I was an avid cyclists behind you waiting for you to park successfully and it seems there are many drivers who have difficulty making it in one go.  15 Jan 09 2021 02:09 PM  No comments.  I mostly get around on foot. This is the same as				
just reality. Forcing drivers to get stuck doubling their commute time is cruell Prioritizing cyclists has created a dangerous culture of entitlement where cyclists feeling they have all the right of way, including running red lights, going through intersections when cars are turning with right of way, expecting all others to move out of their way, including pedestrians. Pedestrians do NOT look before walking into bike lanes. Pedestrians regularly use the bike lanes to "social distance" and often do not move. E-scooters must use the bike lanes, which are too narrow, otherwise the cars, which can go much faster, drive around and in front of us. THIS IS A BLOODY NIGHTMARE!!!□  For cyclists, going through intersections is dangerous this way, because we cannot see the cars turning right before us, and more dangerous for cars, as they cannot properly see oncoming cycles until the car is in the bike lane, due to blockages of vision from parked cars. I've witnessed countless near-hits from this. Not that bicyclists give right of way now anyway! This is now a "bicycle road" apparently.□  12 Jan 09 2021 08:42 PM  The new blue bars at intersections force (e-)cyclists and walking devices. In many cases they follow the law less than drivers.  traffic lanes. The unobstructed crossings were great. The problem of cyclists was a very big issue for me. I was almost hit twice by cyclists which never happened before. Also cyclists travel very fast and with the barricades they don't look out beyond and consider pedestrian traffic. I was an avid cyclists when he were happened before. Also cyclists was a very big issue for me. I was almost hit twice by cyclists which never happened before are many drivers who have difficulty making it in one go.  14 Jan 09 2021 02:09 PM  15 Jan 09 2021 09:55 AM  No comments.  I mostly get around on foot. This is the same as			cyclist. The bike lanes are too narrow to pass other	
commute time is crue!! Prioritizing cyclists has created a dangerous culture of entitlement where cyclists feeling they have all the right of way, including running red lights, going through intersections when cars are turning with right of way, expecting all others to move out of their way, including pedestrians. Pedestrians do NOT look before walking into bike lanes. Pedestrians regularly use the bike lanes to "social distance" and often do not move. E-scooters must use the bike lanes, which are too narrow, otherwise the cars, which can go much faster, drive around and in front of us. THIS IS A BLOODY NIGHTMARE!!!□  For cyclists, going through intersections is dangerous this way, because we cannont see the cars turning right before us, and more dangerous for cars, as they cannot properly see oncoming cycles until the car is in the bike lane, due to blockages of vision from parked cars. I've witnessed countless near-hist from this. Not that bicyclists give right of way now anyway! This is now a "bicycle road" apparently.□  12 Jan 09 2021 08:42 PM The new blue bars at intersections force (e-)cyclists and walking devices. In many cases they follow the law less than drivers.  13 Jan 09 2021 04:52 PM law less than drivers.  14 Jan 09 2021 02:14 PM Law less than drivers.  15 Jan 09 2021 02:14 PM Law less than drivers who have difficulty making it in one go.  16 Jan 09 2021 02:09 PM No comments.  I mostly get around on foot. This is the same as			bikes safely. Danforth is a major thoroughfare, that's	
a dangerous culture of entitlement where cyclists feeling they have all the right of way, including running red lights, going through intersections when cars are turning with right of way, expecting all others to move out of their way, including pedestrians. Pedestrians do NOT look before walking into bike lanes. Pedestrians regularly use the bike lanes to "social distance" and often do not move. E-scooters must use the bike lanes, which are too narrow, otherwise the cars, which can go much faster, drive around and in front of us. THIS IS A BLOODY NIGHTMARE!!!□  For cyclists, going through intersections is dangerous this way, because we cannot see the cars turning right before us, and more dangerous for cars, as they cannot properly see oncoming cycles until the car is in the bike lane, due to blockages of vision from parked cars. I've witnessed countless near-hits from this. Not that bicyclists give right of way now anyway! This is now a "bicycle road" apparently.□  12 Jan 09 2021 08:42 PM  The new blue bars at intersections force (e-)cyclists and walking devices. In many cases they follow the law less than drivers.  traffic lanes. The unobstructed crossings were great. The problem of cyclists was a very big issue for me. I was almost hit twice by cyclists which never happened before. Also cyclists travel very fast and with the barricades they don't look out beyond and consider pedestrian traffic. I was an avid cyclists on/a behind you waiting for you to park successfully and it seems there are many drivers who have difficulty making it in one go.  14 Jan 09 2021 02:09 PM  No comments.  I mostly get around on foot. This is the same as			just reality. Forcing drivers to get stuck doubling their	
feeling they have all the right of way, including running red lights, going through intersections when cars are turning with right of way, expecting all others to move out of their way, including pedestrians. Pedestrians do NOT look before walking into bike lanes. Pedestrians regularly use the bike lanes to "social distance" and often do not move. E-scooters must use the bike lanes, which are too narrow, otherwise the cars, which can go much faster, drive around and in front of us. THIS IS A BLOODY NIGHTMARE!!!□  For cyclists, going through intersections is dangerous this way, because we cannot see the cars turning right before us, and more dangerous for cars, as they cannot properly see oncoming cycles until the car is in the bike lane, due to blockages of vision from parked cars. I've witnessed countless near-hits from this. Not that bicyclists give right of way now anyway! This is now a "bicycle road" apparently.□  12 Jan 09 2021 08:42 PM  13 Jan 09 2021 04:52 PM  14 Jan 09 2021 04:52 PM  15 Jan 09 2021 02:14 PM  16 Jan 09 2021 02:09 PM  16 Jan 09 2021 09:55 AM  I mostly get around on foot. This is the same as			commute time is cruel! Prioritizing cyclists has created	
red lights, going through intersections when cars are turning with right of way, expecting all others to move out of their way, including pedestrians. Pedestrians do NOT look before walking into bike lanes. Pedestrians regularly use the bike lanes to "social distance" and often do not move. E-scooters must use the bike lanes, which are too narrow, otherwise the cars, which can go much faster, drive around and in front of us. THIS IS A BLOODY NIGHTMARE!!!  For cyclists, going through intersections is dangerous this way, because we cannot see the cars turning right before us, and more dangerous for cars, as they cannot properly see oncoming cycles until the car is in the bike lane, due to blockages of vision from parked cars. I've witnessed countless near-hits from this. Not that bicyclists give right of way now anyway! This is now a "bicycle road" apparently.  12 Jan 09 2021 08:42 PM  The new blue bars at intersections force (e-)cyclists now a "bicycle road" apparently.  The new blue bars at intersections force (e-)cyclists and walking devices. In many cases they follow the law less than drivers.  13 Jan 09 2021 04:52 PM  traffic lanes. The unobstructed crossings were great.  The problem of cyclists was a very big issue for me. I was almost hit twice by cyclists travel very fast and with the barricades they don't look out beyond and consider pedestrian traffic. I was an avid cyclists behind you waiting for you to park successfully and it seems there are many drivers who have difficulty making it in one go.  14 Jan 09 2021 02:09 PM  No comments.  I mostly get around on foot. This is the same as			a dangerous culture of entitlement where cyclists	
turning with right of way, expecting all others to move out of their way, including pedestrians. Pedestrians do NOT look before walking into bike lanes. Pedestrians regularly use the bike lanes to "social distance" and often do not move. E-scooters must use the bike lanes, which are too narrow, otherwise the cars, which can go much faster, drive around and in front of us. THIS IS A BLOODY NIGHTMARE!!□  For cyclists, going through intersections is dangerous this way, because we cannot see the cars turning right before us, and more dangerous for cars, as they cannot properly see oncoming cycles until the car is in the bike lane, due to blockages of vision from parked cars. I've witnessed countless near-hits from this. Not that bicyclists give right of way now anyway! This is now a "bicycle road" apparently.□  12 Jan 09 2021 08:42 PM  The new blue bars at intersections force (e-)cyclists now and walking devices. In many cases they follow the law less than drivers.  The problem of cyclists was a very big issue for me. I was almost hit twice by cyclists which never happened before. Also cyclists travel very fast and with the barricades they don't look out beyond and consider pedestrian traffic. I was an avid cyclists behind you waiting for you to park successfully and it seems there are many drivers who have difficulty making it in one go.  No comments.  I mostly get around on foot. This is the same as			feeling they have all the right of way, including running	
out of their way, including pedestrians. Pedestrians do NOT look before walking into bike lanes. Pedestrians regularly use the bike lanes to "social distance" and often do not move. E-scooters must use the bike lanes, which are too narrow, otherwise the cars, which can go much faster, drive around and in front of us. THIS IS A BLOODY NIGHTMARE!!!□  For cyclists, going through intersections is dangerous this way, because we cannot see the cars turning right before us, and more dangerous for cars, as they cannot properly see oncoming cycles until the car is in the bike lane, due to blockages of vision from parked cars. I've witnessed countless near-hits from this. Not that bicyclists give right of way now anyway! This is now a "bicycle road" apparently.□  12 Jan 09 2021 08:42 PM The new blue bars at intersections force (e-)cyclists and walking devices. In many cases they follow the law less than drivers.  13 Jan 09 2021 04:52 PM Is unless than drivers.  14 Jan 09 2021 04:52 PM Is unobstructed crossings were great.  The problem of cyclists was a very big issue for me. I was almost hit twice by cyclists which never happened before. Also cyclists travel very fast and with the barricades they don't look out beyond and consider pedestrian traffic. I was an avid cyclists behind you waiting for you to park successfully and it seems there are many drivers who have difficulty making it in one go.  No comments.  I mostly get around on foot. This is the same as			red lights, going through intersections when cars are	
NOT look before walking into bike lanes. Pedestrians regularly use the bike lanes to "social distance" and often do not move. E-scooters must use the bike lanes, which are too narrow, otherwise the cars, which can go much faster, drive around and in front of us. THIS IS A BLOODY NIGHTMARE!!!□  For cyclists, going through intersections is dangerous this way, because we cannot see the cars turning right before us, and more dangerous for cars, as they cannot properly see oncoming cycles until the car is in the bike lane, due to blockages of vision from parked cars. I've witnessed countless near-hits from this. Not that bicyclists give right of way now anyway! This is now a "bicycle road" apparently.□  12 Jan 09 2021 08:42 PM The new blue bars at intersections force (e-)cyclists and walking devices. In many cases they follow the law less than drivers.  13 Jan 09 2021 04:52 PM law less than drivers.  14 Jan 09 2021 04:52 PM traffic lanes. The unobstructed crossings were great. The problem of cyclists was a very big issue for me. I was almost hit twice by cyclists which never happened before. Also cyclists travel very fast and with the barricades they don't look out beyond and consider pedestrian traffic. I was an avid cyclists n/a behind you waiting for you to park successfully and it seems there are many drivers who have difficulty making it in one go.  15 Jan 09 2021 02:09 PM making it in one go.  I mostly get around on foot. This is the same as			turning with right of way, expecting all others to move	
regularly use the bike lanes to "social distance" and often do not move. E-scooters must use the bike lanes, which are too narrow, otherwise the cars, which can go much faster, drive around and in front of us. THIS IS A BLOODY NIGHTMARE!!!□  For cyclists, going through intersections is dangerous this way, because we cannot see the cars turning right before us, and more dangerous for cars, as they cannot properly see oncoming cycles until the car is in the bike lane, due to blockages of vision from parked cars. I've witnessed countless near-hits from this. Not that bicyclists give right of way now anyway! This is now a "bicycle road" apparently.□  12 Jan 09 2021 08:42 PM The new blue bars at intersections force (e-)cyclists and walking devices. In many cases they follow the law less than drivers.  13 Jan 09 2021 04:52 PM Is and with the cyclists which never happened before. Also cyclists which never happened before. Also cyclists travel very fast and with the barricades they don't look out beyond and consider pedestrian traffic. I was an avid cyclists n/a behind you waiting for you to park successfully and it seems there are many drivers who have difficulty making it in one go.  I mostly get around on foot. This is the same as			out of their way, including pedestrians. Pedestrians do	
often do not move. E-scooters must use the bike lanes, which are too narrow, otherwise the cars, which can go much faster, drive around and in front of us. THIS IS A BLOODY NIGHTMARE!!!□  For cyclists, going through intersections is dangerous this way, because we cannot see the cars turning right before us, and more dangerous for cars, as they cannot properly see oncoming cycles until the car is in the bike lane, due to blockages of vision from parked cars. I've witnessed countless near-hits from this. Not that bicyclists give right of way now anyway! This is now a "bicycle road" apparently.□  12 Jan 09 2021 08:42 PM The new blue bars at intersections force (e-)cyclists and walking devices. In many cases they follow the law less than drivers.  13 Jan 09 2021 04:52 PM Iaw less than drivers.  14 Jan 09 2021 02:14 PM Consider pedestrian traffic. I was an avid cyclists which never happened before. Also cyclists travel very fast and with the barricades they don't look out beyond and consider pedestrian traffic. I was an avid cyclists behind you waiting for you to park successfully and it seems there are many drivers who have difficulty making it in one go.  15 Jan 09 2021 02:09 PM making it in one go.  No comments.  I mostly get around on foot. This is the same as			NOT look before walking into bike lanes. Pedestrians	
lanes, which are too narrow, otherwise the cars, which can go much faster, drive around and in front of us. THIS IS A BLOODY NIGHTMARE!!!□  For cyclists, going through intersections is dangerous this way, because we cannot see the cars turning right before us, and more dangerous for cars, as they cannot properly see oncoming cycles until the car is in the bike lane, due to blockages of vision from parked cars. I've witnessed countless near-hits from this. Not that bicyclists give right of way now anyway! This is now a "bicycle road" apparently.□  12 Jan 09 2021 08:42 PM  The new blue bars at intersections force (e-)cyclists and walking devices. In many cases they follow the law less than drivers.  13 Jan 09 2021 04:52 PM  It alw less than drivers.  The problem of cyclists was a very big issue for me. I was almost hit twice by cyclists which never happened before. Also cyclists travel very fast and with the barricades they don't look out beyond and consider pedestrian traffic. I was an avid cyclists behind you waiting for you to park successfully and it seems there are many drivers who have difficulty making it in one go.  14 Jan 09 2021 02:09 PM  No comments.  I mostly get around on foot. This is the same as			regularly use the bike lanes to "social distance" and	
can go much faster, drive around and in front of us. THIS IS A BLOODY NIGHTMARE!!!□ For cyclists, going through intersections is dangerous this way, because we cannot see the cars turning right before us, and more dangerous for cars, as they cannot properly see oncoming cycles until the car is in the bike lane, due to blockages of vision from parked cars. I've witnessed countless near-hits from this. Not that bicyclists give right of way now anyway! This is now a "bicycle road" apparently.□  12 Jan 09 2021 08:42 PM The new blue bars at intersections force (e-)cyclists and walking devices. In many cases they follow the law less than drivers.  13 Jan 09 2021 04:52 PM law less than drivers.  14 Jan 09 2021 04:52 PM conditions that twice by cyclists which never happened before. Also cyclists travel very fast and with the barricades they don't look out beyond and consider pedestrian traffic. I was an avid cyclists behind you waiting for you to park successfully and it seems there are many drivers who have difficulty making it in one go.  16 Jan 09 2021 02:09 PM No comments.  I mostly get around on foot. This is the same as			often do not move. E-scooters must use the bike	
THIS IS A BLOODY NIGHTMARE!!!  For cyclists, going through intersections is dangerous this way, because we cannot see the cars turning right before us, and more dangerous for cars, as they cannot properly see oncoming cycles until the car is in the bike lane, due to blockages of vision from parked cars. I've witnessed countless near-hits from this. Not that bicyclists give right of way now anyway! This is now a "bicycle road" apparently.  12 Jan 09 2021 08:42 PM  The new blue bars at intersections force (e-)cyclists and walking devices. In many cases they follow the law less than drivers.  13 Jan 09 2021 04:52 PM  It was almost hit twice by cyclists was a very big issue for me. I was almost hit twice by cyclists travel very fast and with the barricades they don't look out beyond and consider pedestrian traffic. I was an avid cyclists n/a behind you waiting for you to park successfully and it seems there are many drivers who have difficulty making it in one go.  No comments.  I mostly get around on foot. This is the same as			lanes, which are too narrow, otherwise the cars, which	
For cyclists, going through intersections is dangerous this way, because we cannot see the cars turning right before us, and more dangerous for cars, as they cannot properly see oncoming cycles until the car is in the bike lane, due to blockages of vision from parked cars. I've witnessed countless near-hits from this. Not that bicyclists give right of way now anyway! This is now a "bicycle road" apparently.  12 Jan 09 2021 08:42 PM  The new blue bars at intersections force (e-)cyclists and walking devices. In many cases they follow the law less than drivers.  traffic lanes. The unobstructed crossings were great. The problem of cyclists was a very big issue for me. I was almost hit twice by cyclists which never happened before. Also cyclists travel very fast and with the barricades they don't look out beyond and consider pedestrian traffic. I was an avid cyclists n/a behind you waiting for you to park successfully and it seems there are many drivers who have difficulty making it in one go.  No comments.  I mostly get around on foot. This is the same as			can go much faster, drive around and in front of us.	
this way, because we cannot see the cars turning right before us, and more dangerous for cars, as they cannot properly see oncoming cycles until the car is in the bike lane, due to blockages of vision from parked cars. I've witnessed countless near-hits from this. Not that bicyclists give right of way now anyway! This is now a "bicycle road" apparently.□  12 Jan 09 2021 08:42 PM  The new blue bars at intersections force (e-)cyclists and walking devices. In many cases they follow the law less than drivers.  13 Jan 09 2021 04:52 PM  I was almost hit twice by cyclists was a very big issue for me. I was almost hit twice by cyclists which never happened before. Also cyclists travel very fast and with the barricades they don't look out beyond and consider pedestrian traffic. I was an avid cyclists behind you waiting for you to park successfully and it seems there are many drivers who have difficulty making it in one go.  No comments.  I mostly get around on foot. This is the same as			THIS IS A BLOODY NIGHTMARE!!!□	
right before us, and more dangerous for cars, as they cannot properly see oncoming cycles until the car is in the bike lane, due to blockages of vision from parked cars. I've witnessed countless near-hits from this. Not that bicyclists give right of way now anyway! This is now a "bicycle road" apparently. ☐  12 Jan 09 2021 08:42 PM  The new blue bars at intersections force (e-)cyclists n/a and walking devices. In many cases they follow the law less than drivers.  13 Jan 09 2021 04:52 PM  Itraffic lanes. The unobstructed crossings were great. The problem of cyclists was a very big issue for me. I was almost hit twice by cyclists which never happened before. Also cyclists travel very fast and with the barricades they don't look out beyond and consider pedestrian traffic. I was an avid cyclists which never happened before with the pedestrian traffic. I was an avid cyclists only and it seems there are many drivers who have difficulty making it in one go.  No comments.  I mostly get around on foot. This is the same as			For cyclists, going through intersections is dangerous	
cannot properly see oncoming cycles until the car is in the bike lane, due to blockages of vision from parked cars. I've witnessed countless near-hits from this. Not that bicyclists give right of way now anyway! This is now a "bicycle road" apparently.□  12 Jan 09 2021 08:42 PM The new blue bars at intersections force (e-)cyclists n/a and walking devices. In many cases they follow the law less than drivers.  13 Jan 09 2021 04:52 PM Is law less than drivers.  14 The problem of cyclists was a very big issue for me. Is was almost hit twice by cyclists which never happened before. Also cyclists travel very fast and with the barricades they don't look out beyond and consider pedestrian traffic. I was an avid cyclists n/a behind you waiting for you to park successfully and it seems there are many drivers who have difficulty making it in one go.  15 Jan 09 2021 02:09 PM making it in one go.  16 Jan 09 2021 09:55 AM No comments.  I mostly get around on foot. This is the same as			this way, because we cannot see the cars turning	
the bike lane, due to blockages of vision from parked cars. I've witnessed countless near-hits from this. Not that bicyclists give right of way now anyway! This is now a "bicycle road" apparently.□  12 Jan 09 2021 08:42 PM  The new blue bars at intersections force (e-)cyclists and walking devices. In many cases they follow the law less than drivers.  traffic lanes. The unobstructed crossings were great. The problem of cyclists was a very big issue for me. I was almost hit twice by cyclists which never happened before. Also cyclists travel very fast and with the barricades they don't look out beyond and consider pedestrian traffic. I was an avid cyclists behind you waiting for you to park successfully and it seems there are many drivers who have difficulty making it in one go.  No comments.  I mostly get around on foot. This is the same as			right before us, and more dangerous for cars, as they	
cars. I've witnessed countless near-hits from this. Not that bicyclists give right of way now anyway! This is now a "bicycle road" apparently.□  12 Jan 09 2021 08:42 PM  The new blue bars at intersections force (e-)cyclists and walking devices. In many cases they follow the law less than drivers.  Itaffic lanes. The unobstructed crossings were great. The problem of cyclists was a very big issue for me. I was almost hit twice by cyclists which never happened before. Also cyclists travel very fast and with the barricades they don't look out beyond and consider pedestrian traffic. I was an avid cyclists behind you waiting for you to park successfully and it seems there are many drivers who have difficulty making it in one go.  I mostly get around on foot. This is the same as			cannot properly see oncoming cycles until the car is in	
that bicyclists give right of way now anyway! This is now a "bicycle road" apparently.□  The new blue bars at intersections force (e-)cyclists n/a and walking devices. In many cases they follow the law less than drivers.  13 Jan 09 2021 04:52 PM law less than drivers.  The problem of cyclists was a very big issue for me. I was almost hit twice by cyclists which never happened before. Also cyclists travel very fast and with the barricades they don't look out beyond and consider pedestrian traffic. I was an avid cyclists which never helping pedestrian traffic. I was an avid cyclists behind you waiting for you to park successfully and it seems there are many drivers who have difficulty making it in one go.  No comments.  I mostly get around on foot. This is the same as			the bike lane, due to blockages of vision from parked	
now a "bicycle road" apparently.□  The new blue bars at intersections force (e-)cyclists n/a  and walking devices. In many cases they follow the law less than drivers.  Itraffic lanes. The unobstructed crossings were great. The problem of cyclists was a very big issue for me. I was almost hit twice by cyclists which never happened before. Also cyclists travel very fast and with the barricades they don't look out beyond and consider pedestrian traffic. I was an avid cyclists  14 Jan 09 2021 02:14 PM  behind you waiting for you to park successfully and it seems there are many drivers who have difficulty making it in one go.  No comments.  I mostly get around on foot. This is the same as			cars. I've witnessed countless near-hits from this. Not	
12 Jan 09 2021 08:42 PM The new blue bars at intersections force (e-)cyclists n/a and walking devices. In many cases they follow the law less than drivers.  13 Jan 09 2021 04:52 PM It raffic lanes. The unobstructed crossings were great. The problem of cyclists was a very big issue for me. I was almost hit twice by cyclists which never happened before. Also cyclists travel very fast and with the barricades they don't look out beyond and consider pedestrian traffic. I was an avid cyclists  14 Jan 09 2021 02:14 PM Dehind you waiting for you to park successfully and it seems there are many drivers who have difficulty making it in one go.  15 Jan 09 2021 02:09 PM No comments.  I mostly get around on foot. This is the same as				
and walking devices. In many cases they follow the law less than drivers.  13 Jan 09 2021 04:52 PM law less than drivers.  14 Jan 09 2021 02:14 PM consider pedestrian traffic. I was an avid cyclists which never happened before pedestrian traffic. I was an avid cyclists had it seems there are many drivers who have difficulty making it in one go.  15 Jan 09 2021 02:09 PM making it in one go.  16 Jan 09 2021 09:55 AM No comments.  17 I mostly get around on foot. This is the same as				
traffic lanes. The unobstructed crossings were great. The problem of cyclists was a very big issue for me. I was almost hit twice by cyclists which never happened before. Also cyclists travel very fast and with the barricades they don't look out beyond and consider pedestrian traffic. I was an avid cyclists n/a behind you waiting for you to park successfully and it seems there are many drivers who have difficulty making it in one go.  16 Jan 09 2021 02:09 PM No comments. I mostly get around on foot. This is the same as	12	Jan 09 2021 08:42 PM	· · ·	n/a
traffic lanes. The unobstructed crossings were great. The problem of cyclists was a very big issue for me. I was almost hit twice by cyclists which never happened before. Also cyclists travel very fast and with the barricades they don't look out beyond and consider pedestrian traffic. I was an avid cyclists behind you waiting for you to park successfully and it seems there are many drivers who have difficulty making it in one go.  No comments. I mostly get around on foot. This is the same as			·	
The problem of cyclists was a very big issue for me. I was almost hit twice by cyclists which never happened before. Also cyclists travel very fast and with the barricades they don't look out beyond and consider pedestrian traffic. I was an avid cyclists n/a behind you waiting for you to park successfully and it seems there are many drivers who have difficulty making it in one go.  15 Jan 09 2021 02:09 PM making it in one go.  16 Jan 09 2021 09:55 AM No comments.  I mostly get around on foot. This is the same as	13	Jan 09 2021 04:52 PM		n/a
was almost hit twice by cyclists which never happened before. Also cyclists travel very fast and with the barricades they don't look out beyond and consider pedestrian traffic. I was an avid cyclists n/a behind you waiting for you to park successfully and it seems there are many drivers who have difficulty making it in one go.  15 Jan 09 2021 02:09 PM making it in one go.  16 Jan 09 2021 09:55 AM No comments.  I mostly get around on foot. This is the same as			· · · · · · · · · · · · · · · · · · ·	
happened before. Also cyclists travel very fast and with the barricades they don't look out beyond and consider pedestrian traffic. I was an avid cyclists n/a behind you waiting for you to park successfully and it seems there are many drivers who have difficulty making it in one go.  15 Jan 09 2021 02:09 PM making it in one go.  16 Jan 09 2021 09:55 AM No comments.  I mostly get around on foot. This is the same as			, ,	
with the barricades they don't look out beyond and consider pedestrian traffic. I was an avid cyclists n/a behind you waiting for you to park successfully and it seems there are many drivers who have difficulty making it in one go.  15 Jan 09 2021 02:09 PM making it in one go.  16 Jan 09 2021 09:55 AM No comments. I mostly get around on foot. This is the same as				
14 Jan 09 2021 02:14 PM consider pedestrian traffic. I was an avid cyclists n/a behind you waiting for you to park successfully and it seems there are many drivers who have difficulty making it in one go.  16 Jan 09 2021 02:09 PM No comments. I mostly get around on foot. This is the same as				
behind you waiting for you to park successfully and it seems there are many drivers who have difficulty  15 Jan 09 2021 02:09 PM making it in one go.  16 Jan 09 2021 09:55 AM No comments.  I mostly get around on foot. This is the same as	44	Ion 00 2024 02:44 DM	,	n/a
seems there are many drivers who have difficulty making it in one go.  16 Jan 09 2021 09:55 AM No comments.  I mostly get around on foot. This is the same as	14	Jan 09 2021 02:14 PM	·	11/a
15 Jan 09 2021 02:09 PM       making it in one go.       n/a         16 Jan 09 2021 09:55 AM       No comments.       n/a         I mostly get around on foot. This is the same as			, ,	
16 Jan 09 2021 09:55 AM No comments. n/a I mostly get around on foot. This is the same as	15	Jan 09 2021 02:00 DM	· · · · · · · · · · · · · · · · · · ·	n/a
I mostly get around on foot. This is the same as				
	10	0011 00 202 1 03.00 AIVI		11/4
11/d	17	Jan 08 2021 07:00 PM		n/a
As a senior who can't walk long distances or bike, and		55.1. 00 2021 07.00 1 W	·	. ,, 🔾
who doesn't want to use transit during covid, I rely on				
driving. The pilot has increased traffic congestion and			,	
18 Jan 07 2021 09:56 AM made parking difficult.	18	Jan 07 2021 09:56 AM	, · · · · · · · · · · · · · · · · · · ·	n/a
I use a bicycle for part of my mobility and the				
separated bicycle lanes have made me feel very				
much safer than when I had to ride with auto traffic			· ·	
with no separation. I often had my heart in my mouth			with no separation. I often had my heart in my mouth	
19 Jan 06 2021 08:06 PM because some drivers came too close to me. n/a		I 00 0004 00-00 DM	handles come drivers come to along to me	nla

Respondents	Response Date	Responses	Tags
		Feel safer crossing the road with the delayed signals.	
		Sidewalks are more crowded and harder to get	
20	Jan 06 2021 09:30 AM	around. More conjestion and higher speeds in the	n/a
21	Jan 06 2021 01:23 AM	soooo slow traffic because of one lane.	n/a
22	Jan 05 2021 03:21 PM	ramps are smart	n/a
		My major issue, as a driver with limited mobility is that	
		the number (fewer) and placement (alternate sides of	
		the road) of parking spaces which makes it likely that I	
		will have to park farther from my destination than	
		would be optimal and, in the case where I would have	
		to park across the street, making my way to the	
23	Jan 05 2021 02:44 PM	nearest safe crossing (i.e. pedestrian crossing or	n/a
		You provided absolutely no education about these	
		measures I'm learning about them (and not his to	
		use them) from a survey. I was spat at by a cyclist	
		who did not feel they should be slowed down when I	
24	Jan 05 2021 02:40 PM	exited a car as a passenger via the bike lane.	n/a
		Chronic pain I have is simply about aging joints and	
		therefore, other than stairs, my issues are not	
25	Jan 05 2021 10:54 AM	impacted by this development, as far as mobility	n/a
26	Jan 04 2021 10:25 PM	Feel safer	n/a
		As someone whose disability is a direct result of a	
		road collision while cycling, I previously felt very	
		unsafe on the Danforth. The complete streets project	
		changed my life in that my husband and I were able to	
		cycle together to the Danforth for patio dining and	
		shopping this summer. It was wonderful. I also now	
		feel safer driving and walking. Drivers are less	
27	Jan 04 2021 08:40 PM	lawless. The are now forced to pay more attention. I	n/a
		Great for cycling but slower via vehicle. Do have	
		concerns about safety as many people not used to	
		the bike lane and walk through it without looking.	
28	Jan 04 2021 07:36 PM	Also, feels a bit claustrophobic in a car.	n/a
		I felt safer crossing the street. Walking became	
29	Jan 04 2021 07:27 PM	enjoyable with lots to and engage in	n/a
30	Jan 04 2021 07:12 PM	I feel safer at pedestrian crossings now.	n/a
31	Jan 04 2021 06:11 PM	Not enough space	n/a
		I have a card for my car which enables disability	
32	Jan 04 2021 05:54 PM	parking zones. No so few places to park!!!	n/a
		I use WheelTrans and what took 10 minutes now	
33	Jan 04 2021 05:47 PM	takes 25 minutes to negotiate.	n/a
		Parking is reduced and there is a need to walk a	
34	Jan 04 2021 05:41 PM	greater distance	n/a
		I find that the traffic on the Danforth is less congested;	
		it seems easier to find a place to park!!! and turning	
		left at certain spots is both less dangerous and easier	
35	Jan 04 2021 05:21 PM	(e.g. turning left into Shoppers just east of Coxwell)	n/a

Respondents	Response Date	Responses	Tags
		The pilot has increased congestion and gridlock to the	
		point the Danforth is no longer usable as a main east-	
		west artery. The elements introduced have created	
		confusion for both pedestrians and motorists that	
		have already resulted in a number of near misses that	
		I have witnessed myself. The narrow parking lanes	
		introduced make it difficult to park and very	
36	Jan 04 2021 05:19 PM	dangerous for motorists, cyclists and pedestrians to	n/a
		I understand the benefits to cyclists of having the	
		bicycle lanes closer to the curb than the parking. But	
		bicycles move faster than parked cars so it feels more	
37	Jan 04 2021 05:18 PM	dangerous crossing bicycle lanes.	n/a
		The ramps for patio access are not the best and are	. ,, =.
38	Jan 04 2021 04:59 PM	not in the best places.	n/a
- 30		I don't understand #8. I found crossing Danforth was	, =1
		often difficult because of the bicycle lanes. The	
		cyclists don't always stop at red lights. Driving on	
39	Jan 04 2021 04:40 PM	Danforth has become extremely difficult.	n/a
	0411 0 1 202 1 0 1.10 1 W	You really have to watch as there is so much to	11/4
		distract you as you drive. Great to discourage driving	
40	Jan 04 2021 04:39 PM	on Danforth so good for patios, less exhaust. I hope it	n/a
	0411 04 2021 04.001 W	Generally safer since traffic is mostly slowed down	II/G
		(main street feeling, not a highway anymore) but	
		sidewalks get fairly narrow at certain parts particularly	
		with patios - walking with a stroller is often difficult	
		where there's sometimes not even 3' of sidewalk to	
41	Jan 04 2021 04:33 PM	manoeuvre, between patios, street furniture, crowds,	n/a
71	0411 04 2021 04.001 W	It's just all together more difficult. It's difficult to park.	II/a
		Handicapped users are parking on side streets	
		blocking vision. Cyclists blow through intersections	
12	Jan 04 2021 04:32 PM	not stopping for cars or pedestrians.	n/a
74	0411 04 2021 04.021 W	I am a passenger in a vehicle. I have a handicapped	II/a
		permit. Prior to this I could park where I needed for	
		my business as well as my doctors appointments.	
		Now I am restricted to certain areas and they are	
		always full. When we do find parking there's a	
		concrete block there by the car I have to make my	
		way around and when you have mobility issues thats	
		very hard to do. When you can do it your looking over	
/3	Jan 04 2021 04:27 PM	your shoulder to watch for oncoming bikes that's	n/a
	Jan 04 2021 04:12 PM	I generally drive but did not find it impacted	n/a
77	OGIT OT 2021 OT.121 IVI	Be a use I use a mobility scooter I feel comfortable	ıııa
		using the sidewalk or the bike lanes. Having these	
		two options gives me the flexibility to get around slow	
15	Jan 04 2021 01:46 PM	moving or stationary pedestrians	n/a
40	Jan 07 202 1 0 1.40 F W	moving or stationary pedestrialis	11/4

Respondents	Response Date	Responses	Tags
		all the barriers will cause more accidents, NOT ONE	
		PERSON TOOK INTO CONSIDERATION	
		LARGER/LONGER VEHICLES. PLUS EVERY	
		BUSINESS OR HOMEOWNER IS	
46	Jan 03 2021 10:58 PM	LOCKED/IMPRISON IN THEIR DWELLING unable to	n/a
		I often don't have time to sit in traffic. I now drive west	
47	Jan 03 2021 09:57 PM	and go to Scarborough to complete banking and	n/a
48	Jan 03 2021 08:42 PM	I didn't feel safe cycling on Danforth before the pilot.	n/a
		The bike lanes has reduced my ability to park close to	
		my business and make it harder for me to be dropped	
49	Jan 03 2021 08:25 PM	off and picked up near my business	n/a
50	Jan 03 2021 08:10 PM	it is ugly and does not help me	n/a
		Not enough ramps to access sidewalk□	
		Barriers making it difficult to get out of car and/or	
51	Jan 03 2021 07:21 PM	walkers, strollers etc.	n/a
		extensions, because the parking is further away from	
		the sidewalk (I don't have to worry about getting	
		clipped/hit), because bicyclers have more room (I	
		don't have to worry they'll jump the curb when	
		avoiding cars), there is only one lane of traffic, which	
		makes everything slower.	
52	Jan 03 2021 01:53 PM		n/a
		the curb extensions are just confusing and of no help	
		thanks for the pretty paint. □	
		I have been tripped up trying to access my car by the	
		concrete curb barriers. twice I have been too fearful	
		to access my passenger side because I have to	
		balance on a curb with cyclists whizzing by. the	
		parking spots are not wide enough. If you left them	
		beside the sidewalk you would gain all that shared	
		space with the pedestrian walkway. □	
		stop congratulating yourselves calling it 24/7 parking	
		when in reality it is dramatically reduced parking. yay	
53	Jan 03 2021 09:49 AM	I can park during rush hour but why would I even	n/a
		In the summer, it was chaos. In the fall and winter, the	
		snow is on the sidewalk and any opening of a car	
54	Jan 03 2021 09:27 AM	door would land a perso in traffic.	n/a
		Horrible horrible design what a waste of money	
55	Jan 02 2021 08:40 PM	whoever designed this space needs to be terminated	n/a
		I don't own a car and I don't bike, so I continue to walk	
56	Dec 31 2020 12:48 PM	or use public transit in the Danforth	n/a
		car blind spots ,pedestrian blind spots, bicycle	
		delivery mayhem. Turns forcing one into oncoming	
57	Dec 30 2020 05:20 PM	traffic. Angry people in and out of cars just pissed at	n/a
		I can still walk without obstruction and still enjoy the	
58	Dec 30 2020 04:00 PM	improvements.	n/a
59	Dec 30 2020 03:56 PM	Ease of getting around	n/a
		I can never find parking to get to the doctors' offices,	
60	Dec 29 2020 09:51 PM	super markets or pharmacies along the danforth.	n/a

Respondents	Response Date	Responses	Tags
		life. I cannot begin to tell you how much better it is	J -
		now. I am much less fearful of speeding commuter	
		traffic, and an accident. I was surprised at how quickly	
		significant changes were made, and their immediate	
		impace. Bravo! Best day was chatting with a young	
		woman who was painting the murals on the	
		pavement. "I've been working all night! I feel like an	
		artist!" she told me. I was really proud of this city's	
		efforts to create a more humane environment for all of	
		us. She was too. THESE WERE GOOD CHANGES.	
61	Dec 29 2020 01:04 PM		n/a
		It is less stressful cycling on Danforth, and stress	
62	Dec 29 2020 10:07 AM	aggravated my disability and made me less able to be	n/a
		My mobility challenges are fairly minor and were	
63	Dec 24 2020 02:50 PM	already served by existing design.	n/a
0.4	D 47,0000 44 50 AM	The is room to walk, cycle and parking is still easy. I	,
64	Dec 17 2020 11:50 AM	don't mind the reduced lanes.	n/a
		With consistent 1 lane except for turns, there is	
65	Dec 14 2020 07:25 PM	actually easier mobility because there isn't weaving back and forth in traffic.	n/a
03	Dec 14 2020 07.23 FW	Because, my challenge is that it is difficult to locate	II/a
		sound signals and wehter you keep this project or not	
		this remains a problem. The extra noise created by	
		the project means these signals to tell you where the	
		chirps are must be increased in volume. Mid block	
		crossings are only useful to totally blind people if they	
66	Dec 12 2020 03:22 PM	know they are there. For low vision people the	n/a
67	Dec 12 2020 10:55 AM	My need to keep walking.	n/a
		24 hour parking is great but it is exceptionally	
		dangerous to exit a vehicle on Danforth now. With	
		bikes going by on one side and cars only a few feet	
		away on the other side, it is very dangerous to exit	
68	Dec 11 2020 09:54 PM	one's vehicle now. Especially if you have mobility	n/a
		The cyclists run or attempt to run over any crossing of	
		the bike lanes like they own the road. The worst	
60	Dog 11 2020 00:20 DM	choice was to do this on the main road. This is flat out	n/o
69	Dec 11 2020 09:38 PM	stupid. they should have been built on side roads.	n/a
		These are barriers to people with Disabilities not	
70	Dec 11 2020 09:29 PM	helpful. My friends refuse to visit because of the congestion and the noice and air pollution needs to	n/a
70	DEC 11 2020 09.29 PM	congestion and the noice and all pollution needs to	11/a

Respondents	Response Date	Responses	Tags
		Visibility around bike lanes for cars turning onto the	
		Danforth is horrible! The concrete curbs are	
		dangerous for little kids, strollers and the disabled.	
		The concrete flower barriers are horrible and scary	
		when riding past them. The parking lanes are too	
		tight. I'm exiting right into traffic and have to wait for	
		no cars before opening my door. I don't have to do	
		this on other streets. It's nice to have a dedicated lane	
		for biking, but there is a lot to pay attention to between	
		people crossing from cars to the sideways, going	
		around the street patios and other bicyclists doing	
		illegal things to pass me. As a driver there are a lot of	
		distractions and no way to avoid blocking the bike	
		lane when turning onto the Danforth as I can't see the	
		flow of traffic past the parked cars otherwise. Walking	
		can be dangerous on the sidewalks where there are	
		street patios. The traffic of people walking from the	
71	Dec 11 2020 09:00 PM	patio to the restaurants can be busy. □	n/a
		As stated, there is very little space for passengers in	
		cars to get out. Turning is very difficult (e.g. Danforth	
72	Dec 11 2020 08:50 PM	and Eaton Avenue going west)	n/a
		Very difficult finding parking some days/times. Even	
73	Dec 11 2020 08:27 PM	more difficult and unsafe getting in or out of vehicle	n/a
		I don't feel safe exiting my car on the drivers side	
74	Dec 11 2020 08:15 PM	because of traffic. I am also nervous about crossing	n/a
		My drive time is about the same because the other	
		driving lane was usually blocked illegally. Bikes now	
75	Dec 10 2020 04:29 PM	have a dedicated lane so they are not interfering with	n/a
		People are not always being cognisant of their	
		surroundings. Many pedestrians are using the bike	
76	Dec 10 2020 01:24 PM	lanes simply to stand in. This is very stressful when	n/a
		Have not gotten around enough to assess impact.	
77	Dec 09 2020 02:02 PM	Walking mostly so cycling and driving not assessed.	n/a
	D 07.0000 07.77	The curbs separating the bike lanes were a barrier for	,
	Dec 07 2020 07:55 PM	using a walker Iwould end up walking in traffic	n/a
79	Dec 06 2020 02:37 PM	Car access / speed significantly reduced	n/a
		The concrete curb barriers & poles are dangerous.	
		Turning right onto Amroth Avenue is extremely	
00	Dag 06 0000 00:40 DM	dangerous, it involved having to make an unusual	 
80	Dec 06 2020 02:16 PM	wide turn because of the concrete curb barrier & pole.	n/a
		traffic is stopped. There is not enough room on the	
		street for bike lanes parking and traffic. As a driver	
		making right turns are difficult. Even making a tight	
		right turn onto and off of the Danforth with these	
		vertical barriers means your vehicle has to go over the	
		line into oncoming traffic. It's not safe. □	
21	Dec 06 2020 11:52 AM		n/a
01	D00 00 2020 11.02 AW		11/4

Respondents	Response Date	Responses	Tags
		When being dropped off by car crossing the bike	
82	Dec 06 2020 11:13 AM	lanes is a significant hazard.	n/a
		Exiting vehicle my 79 year old father fell due to the	
83	Dec 06 2020 08:07 AM	concrete curb	n/a
		to ride on the sidewalks. A perilous place for both	
		pedestrians and cyclists to be. □	
		in	
		Since 2016when due to a heart condition, I have	
		had issues with my balance and have been forced to	
		walk very slowly thereby annoying other	
		pedestrians/mothers with baby carriages, other elderly	
		pedestrians etc. □	
84	Dec 06 2020 05:47 AM	podostrario etc.	n/a
04	D00 00 2020 00.17 7 W	I travel with Wheel-Trans and, when I arrive at my	11/4
		Danforth destination, I am able to safely walk with my	
85	Dec 06 2020 12:04 AM	walker wherever I need to go.	n/a
	Dec 05 2020 01:44 PM	Noticed no difference	n/a
	Dec 05 2020 10:01 AM	there is no space to exit a car safely.	n/a
O1	DCC 00 2020 10.017(W)	traffic is a nightmare, the curb extensions in many	11/4
		cases push you so close to oncoming traffic when	
		turning out on to danforth its scary and this is before	
		icy roads. Also we are down to one lane, then you	
		have curb extensions, so no one can move in to	
		actually turn, so you have just slowed everything for a	
		car, which seems like what the city wanted to do, so	
		then it just causes further delays, isn't anyone looking	
		at this reasonably, or only from the perspective of how	
		much better it is for a cyclist to travel, because that is	
		all I see, and quite frankly to give the minimal cyclists	
00	Dec 05 2020 09:31 AM	that much roadway over cars who go out to dine and	n/a
	Dec 05 2020 09:51 AM  Dec 05 2020 08:54 AM	, ,	n/a
09	Dec 03 2020 08.34 AW	Because the cyclists do not stop or slow down at	II/a
00	Dec 04 2020 09:21 PM	While my vision isn't perfect, I am responsible, and	n/a
90	DEC 04 2020 03.21 PM	• •	n/a
04	Dec 04 2020 09:19 PM	Fewer cyclists on the sidewalks made it easier and safer to walk on the Danforth	n/a
91	Dec 04 2020 03.13 FW	There was too much going on which made things	11/a
92	Dec 04 2020 08:30 PM	unsafe for drivers and cyclists.	n/a
		It takes longer to travel from Pape to Broadview by	n/a
93	Dec 04 2020 00.30 F W	Lest safe re social distancing. Pedestrians and	11/a
		cyclists next to each other unsafe. Off curb parking	
		tight and dangerous opening door, then crossing bike	
		lane. Turning, eg westbound from Danforth to Logan,	
0.4	Dec 04 2020 07:54 PM		n/a
94	DEC 04 2020 07.34 PM	now much more difficult and added dangers. Etc.	11/4
		Over safer more enjoyable and HUGE improvement to street life□	
05	Dec 04 2020 06:44 DM	Atmosphere is awasama	n/a
95	Dec 04 2020 00.41 PM	Atmosphere is awesome	n/a

Respondents R	Response Date	Responses	Tags
Respondents	tesponse bute	Parking challenges - get out into live lane of traffic.	rugs
		Can be challenging and dangerous. On passenger	
		side - due to width of parking spaces and need to	
		position door to avoid bollards. Also sometimes tight	
96	Dec 04 2020 06:24 PM	between car and concrete separation curb due to	n/a
30 13	7CC 04 2020 00.24 1 W	Less parking	II/G
97	Dec 04 2020 06:18 PM	Corner turn restrictions	n/a
		I just felt safer	n/a
30 0	2020 00.10 1 W	lanes Danforth was less accessible for mehard to	TI/G
		negotiate the sidewalk with the patiosI am no longer	
		shopping on the Danforth and unless there are	
		changeswhen the restaurants open I will not be	
		able to access□	
99 🗅	Dec 03 2020 09:01 PM		n/a
00	500 00 2020 00.011 W	I can't find places to park generally on the danforth,	11/4
		parking in no parking zones was helpful and now	
		that's gone. The painted areas in snow or rain are	
		very slippery. I can't easily get out of my car into	
		moving traffic. I've personally not seen any ramps you	
		describe above. Having a space between the	
		concrete curbs isn't helpful when there is a curb that	
100 D	Dec 03 2020 06:18 PM	is sometimes a barrier, if I'm in a wheelchair I'd have	n/a
		I found it way more difficult.	n/a
		I had to orient myself to where it was allowed to walk	n/a
		I feel much safer cycling on the danforth. Walking is	
		much more interesting especially with my children as	
<b>103</b> D	Dec 03 2020 01:13 PM	they notice all the beautiful paintings and markings	n/a
		The barrier between traffic & bicycles is NOT enough	
		4 safety□	
<b>104</b> D	Dec 02 2020 08:39 PM	Maybe concrete planters would B better.	n/a
		Having to cross the bike lane is both stressful and	
		dangerous. Traffic is slower and how do emergency	
<b>105</b> D	Dec 02 2020 06:08 PM	vehicles get access when there is no where to go?	n/a
		The pilot did improve ability to get around as well as	
		safety, but did not improve safety nearly as much as it	
<b>106</b> D	Dec 01 2020 09:36 PM	could have, with little to no extra effort or cost.	n/a
<b>107</b> D	Dec 01 2020 08:47 PM	Vehicle congestion.	n/a
		I kept tripping over the barriers and the cyclists	
<b>108</b> D	Dec 01 2020 02:09 PM	knocked me down and hurt me.	n/a
<b>109</b> D	Dec 01 2020 11:23 AM	nkhkcsa	n/a
<b>110</b> D	Dec 01 2020 10:56 AM	sdaf	n/a





# Q 29.Do you have any suggestions for improvement that would make the pilot more accessible?

Please describe.

Answered 77

Skipped 2450

Respondents		Response Date	Responses	Tags
	1	Jan 21 2021 08:19 AM	Flow of traffic has to improve	n/a
			somehow there needs to be a way to drop	
			people off from cars in the middle of blocks	
	2	Jan 19 2021 09:08 PM	not just at the ends	n/a
			seating on sidewalk specifically for elderly	
		Jan 16 2021 06:10 PM	like blue ttc seats	n/a
		Jan 16 2021 01:22 PM	Get rid of the unnecessarily huge patios	n/a
		Jan 14 2021 07:01 PM	Delete it.	n/a
	6	Jan 12 2021 11:28 AM	Reduced speed limit?	n/a
	7	Jan 11 2021 07:17 PM	Move bike lane to outside parked vehicles or require bicycles to stop if flagged by pedestrians who wish to cross bike lane and add accessible parking spots to parking area along street	n/a
	8	Jan 11 2021 06:23 PM	Make the bike lanes more narrow or get rid of all the planters on the roads. You have pushed drivers onto the road while trying to protect cyclists	n/a
	9	Jan 11 2021 02:30 PM	Good question. Can't think of one that is feasible AND isn't selfish and non-inclusive. BUT a 'pedestrian lane' came to mind for a fleeting moment ;-)	n/a
	10	Jan 09 2021 08:42 PM	In the beaches, bike lanes are to the left of car parking. This works best as cyclists are forced to pay attention instead of believing the world must move for them! Perhaps if you are going to take two important lanes away from motorists, which is catastrophic, and creates two very narrow bike lanes, which make passing impossible at times, and thus slowing everyone down, create one wide lane for bikes, with directional arrows. Make it fully legal for electric scooters to use the bike lanes, to save our lives. Please consider that our lives and safety matter too!	n/a
	11	Jan 09 2021 04:52 PM	Have police warn and ticket cyclists who do not obey the law.   Ensure that those on wheelchairs are at the table for all discussions on mobility and design moving forward	n/a
	12	Jan 09 2021 02:09 PM	more advanced pedestrian crossing time for left turns onto the Danforth which then go off so that righ turning traffic can make a safe turn just as an advance green allows left turns.	n/a

Respondents	Response Date	Responses	Tags
13	Jan 07 2021 09:56 AM	Other than reducing traffic congestion, and increasing parking availability for those who must drive, no. In other words, the pilot has reduced my accessibility to the Danforth.	n/a
		I have noticed that there are more drivers going through red lights making it dangerous to start crossing the road. The speed in the bike lanes have also increased. I don't know if anything can be done except more education and vigilance on the part of the City and police. ☐ I would also like to see an education program set up by the City to educate everyone about people with disabilities and how to deal with	
	Jan 06 2021 09:30 AM	them in a dignified way.	n/a
	Jan 06 2021 01:23 AM Jan 05 2021 02:44 PM	two lanes I question the use of road/parking space for restaurant patios since this does affect the availability of parking. This seems to be a nod to COVID restrictions which necessity will not be with us always. I much prefer having my tax money used to support local eating establishments that are hurting under COVID rather than making changes to infrastructure that may be difficult/impossible to reverse.	n/a
	Jan 05 2021 02:40 PM	Education. Pedestrians don't check or look when I'm driving they just walk. Even when I've stopped for a stop sign, then edged out if I have to wait pedestrians just walk out into the oncoming traffic lane and walk in front of my car rather than walk behind my car where they can't be hit. Why is the city building expectations that pedestrians don't have to stop or look where they walk? Street courtesy needs to be part of on going education.	n/a
18	3 Jan 05 2021 10:54 AM	If the city can solve the misuse of Disability Signs in residents and visitors cars and trade vehicles by people that are not disabled, something that is rampant on the Danforth, it would go a long way to provide safer conditions compromised by so many parking violations, regardless of Parking Authority guidelines, which seem scant and completely toothless. This could be a major sore on what otherwise seems to be a brilliantly executed pilot.	n/a

Respondents	Response Date	Responses	Tags
		A remaining challenge is the grading of the incline south of the Danforth. I don't know if it is possible to regrade one of the roads to make the incline less challenging to walk and cycle but that would certainly improve access	
19	Jan 04 2021 08:40 PM	for me.	n/a
	Jan 04 2021 07:36 PM	I think it's the best that can be done if trying to meet multiple goals (ie. cycling; cafe to). I do worry about safety (ie there's not much room to get into and out of a parked car's driver side so close it a live lane of traffic.	n/a
21	Jan 04 2021 07:27 PM	no	n/a
22	Jan 04 2021 07:12 PM	Maybe consider lower speed limit for cars on Danforth.	n/a
		Waste of tax payer money that doesn't justify the outlay. Probably stop visiting the Danforth. □	
23	Jan 04 2021 06:36 PM	A great challenge! creating less parking tickets fines in the area to enable longer parking on side streets or else I really cannot get to the danforce. Family of three living in this Ward Danforth is 10 minutes away ,we	n/a
24	Jan 04 2021 05:54 PM	pay high home taxes .	n/a
25	Jan 04 2021 05:47 PM	Yes get rid of the bike lanes on a major roadway	n/a
26	Jan 04 2021 05:23 PM	Still need more pedestrian room on sidewalks, especially with patios and patio extensions. And especially during COVID	n/a
27	Jan 04 2021 05:21 PM	While I like the pilot, I find it is much more dangerous to make right and left turns, as the cyclists who now can travel at great speeds come flying out of nowhere. So I would like to see some signage for cyclists to watch for turning traffic at important spots (e.g. Shoppers parking lot). I would also like cyclists to be reminded of the rules of the road (perhaps signs? at intersections) - I don't think they actually realize that they must follow the rules of the road when cars are making right hand turns. So many accidents could be avoided with this information. I would support a requirement for a Toronto online bike license which required them to learn these rules. Everyone would be safer if everyone knows and follows the same rules.	n/a

Respondents	Response Date	Responses	Tags
		The Danforth was accessible in its original	
		design. The sidewalks pre-pilot were always	
		bustling with pedestrians and businesses	
		were well visited. Sadly this is no longer the	
		case as many businesses have complained	
00	L 04 0004 05-40 DM	of lost business due to the congestion	
28	Jan 04 2021 05:19 PM	created by the pilot.	n/a
20	Jan 04 2021 04:59 PM	Hopefully the patio areas will be raised to the level of the sidewalk.	n/a
25	Jan 04 2021 04.59 PW	level of the sidewark.	II/a
		signs and markers for cyclists to emphasize	
		that they must stop at red lights, don't allow	
		unloading that blocks traffic lanes, traffic flow	
		would be improved without parking on	
30	Jan 04 2021 04:40 PM	Danforth but I know that can't happen	n/a
		No bike lanes. It wasn't broken before why	
31	Jan 04 2021 04:27 PM	change it	n/a
		Roadway patios are difficult to access	
		because there is always a step down or up	
		between patio sitting and the sidewalk and no	
		access except going to an intersection and	
		using the road but then where do you park	
		your mobility scooter or how to access patio	,
32	Jan 04 2021 01:46 PM	tables from a wheel chair.	n/a
		if it wasn't broken why try to repair it. these	
		roads were design and developed for vehicle traffic ONLY. sidewalks FOR PEDESTRIANS	
		ONLY. need better lighting, wider walks,	
		traffic lights more advantage to vehicles	
		left/right turns. 4 hours in the morning and	
		evenings for bike traffic closer to the CURBS	
		M-F NO PARKING/STOPPING	
33	Jan 03 2021 10:58 PM	RESTICTIONS.	n/a
34	Jan 03 2021 09:57 PM	Need more lanes for cars	n/a
35	Jan 03 2021 08:25 PM	Remove all bike lanes	n/a
		cancel project□	
36	Jan 03 2021 08:10 PM		n/a
		Barriers causing you to walk over . Larger	
		space between barriers□	
		Wider parking lanes so that buses driving on	
		Danforth don't take car mirrors out. Drivers	
		not opening cars into traffic. Often traffic	
		was backed up by someone parking or	
		getting out of their car.	
27	Jan 03 2021 07:21 PM	When street is busy no place to pull over for	n/a
37	Jan 03 2021 07.21 PM	emergency vehicles.	II/a

Respondents	Response Date	Responses	Tags
		the concrete curb extensions at turns do not make it safer, only someone who doesn't actually drive could think that. absolutely stop putting tables and chairs on the road. no amount of flower pots makes this insanity better. The parking/cycle lane is a dismal failure. I have avoided bloor for a few years now for the same reason. Switch them. its a good idea on paper that doesn't work.	
38	Jan 03 2021 09:49 AM	Dangerous for all.	n/a
39	Jan 03 2021 09:27 AM	Get rid of the bike lanes	n/a
40	Jan 02 2021 08:40 PM	NO bike lanes in major arteries would be a good start	n/a
41	Dec 31 2020 12:48 PM	I didn't notice any specific parking areas for persons with disabilities. I understand that for anyone who is older or has mobility issues, that opening the driver side door to get out of a vehicle is dangerous and timeconauming given the volume of traffic.	n/a
42	Dec 30 2020 05:20 PM	open our thorough street back up to thorough traffic and create more parking. Send the people who believe their Childs toy is a means of transportation to the park to play.	n/a
43	Dec 30 2020 04:00 PM	Just focus on Greenwood to Donlands for a major shift from the local BIA, this stretch needs attention. It's boring, unattractive and all I think about when I'm walking through it is to get out of there.	n/a
44	Dec 30 2020 03:56 PM	Bollards need to be bright colours not white!!	n/a
45	Dec 29 2020 09:51 PM	Yes, get rid of the bike lanes. There is no need to remove an ENTIRE LANE of traffic and reduce the number of paking sports bit, it seems 25%, to accommodate a small number of cyclists. You want to give cyclists safe passage along the Danforth? Create bike lane along parallel routes and stop destroying make arteries for automobiles. You want to GREEN the Danforth, increase subsidies for electric cars!	n/a
46	Dec 29 2020 01:04 PM	Just maintain what you've already done, and expand changes, if possible, to some side streets to expand the bike lane network. Please.	n/a

Respondents	Response Date	Responses	Tags
	Dec 12 2020 03:22 PM	Make sure that doorways remain clear and you don't have to dodge around barriers to find them or get in.	n/a
48	Dec 12 2020 10:55 AM	No	n/a
49	Dec 11 2020 09:38 PM	IF the bike lanes can not be moved to a side street then but them in the middle of the road. This is horrible.	n/a
50	Dec 11 2020 09:29 PM	I think this could have been successful if you didn't push the bike lanes so quickly. There are proposals for new condominium at every subway stop along the Danforth I think these construction sites should have been finished first and finding a bike lane design that can be used all year and provide something innovative like other countries who have enclosed bike lakes with solar panels to make the lanes useable all year and provide electricity to light the the streets	n/a
51	Dec 11 2020 09:00 PM	Remove the concrete blocks and concrete planters between the bike lane and cars. Widen the parking spots. Addition of signs that ask bicyclists to watch for people crossing in front of them. Switch the parking and bike lanes. Kids should never be exiting on the left side into traffic. It will be easier and safer for them to exit straight onto the sideways rather than into a bike lane of traffic. The same for people with disabilities. It would also be safer for cars turning onto the Danforth because we won't be blocking the bike lanes and can see bicycle and car traffic more easily. The street patios should not be permanent. I understand the need during Covid to help small businesses, but they are dangerous for everyone.	n/a
		Bicyclists need to slow down near parking	
52	Dec 11 2020 08:50 PM	space/intersections.	n/a
	Dec 11 2020 08:15 PM	A speed limit for bicycles but I know that would never work.	n/a
54	Dec 10 2020 01:24 PM	More education to pedestrians	n/a
55	Dec 09 2020 02:02 PM	Someone had suggested to build a PATH system in the neighborhood. consistent use of colour; reflectors in a	n/a
56	Dec 08 2020 01:40 AM	brighter colour (like green) for higher visibility	n/a
57	Dec 07 2020 07:55 PM	Remove separated bike lanes	n/a

Respondents	Response Date	Responses	Tags
rtoopondonto	rtooponoo Bato	Take out the concrete curb barrier & pole	lugo
		that prevents a safe right hand turn at	
58	Dec 06 2020 02:16 PM	,	n/a
	Dec 06 2020 11:52 AM	,	n/a
	Dec 06 2020 08:07 AM		n/a
		My suggestion is to totally make our streets	
		more pedestrian-friendly. Thereby curbing	
		the use of private transportation vehicles in	
		what essentially should be considered a	
		PUBLIC place (not private car/truck/SUV	
		racetracks: Prohibit 'jogging' on the	
61	Dec 06 2020 05:47 AM	sidewalks!	n/a
		No. When we're not able to park very near to	
		my destination, with my walker there is no	
		real difficulty. I simply walk further, which is	
	Dec 06 2020 12:04 AM	also very good exercise!	n/a
63	Dec 05 2020 10:01 AM		n/a
		Wider parking for cars, remove all barriers	
		between the sidewalks and the roads, get rid	
		of all curbside extensions, they push cars	
		turning out to far, put more parking back on the danforth its needed and figure out safer	
		ways for cars to turn off the danforth with	
		bikes and pedestrians its insanely	
64	Dec 05 2020 09:31 AM	· · · · · · · · · · · · · · · · · · ·	n/a
	Dec 05 2020 08:54 AM	, 9	n/a
	200 00 2020 00:017	I'm very nervous about eating outside and	,
66	Dec 04 2020 09:21 PM	,	n/a
		Permanent separation of cars and bikes. □	
		Creation of right turn lanes. □	
67	Dec 04 2020 08:30 PM	Advanced left and right turn signals for cars.	n/a
		Stop your social engineering that only	
		benefits the few. □	
68	Dec 04 2020 07:54 PM		n/a
69	Dec 04 2020 06:18 PM	Remove turn restrictions	n/a
70	Dec 04 2020 06:13 PM	More room between patios and tree planters	n/a
		designated handicap parking that makes the	
71	Dec 03 2020 09:01 PM	shops and restaurants easy to access	n/a
		Provide accessibility parking or remove some	
		of the random hashtag areas that seem to	
72	Dec 03 2020 06:18 PM	_	n/a
1 2	200 00 2020 00.10 T W	conto no parpodo do no parting areas.	. I, G

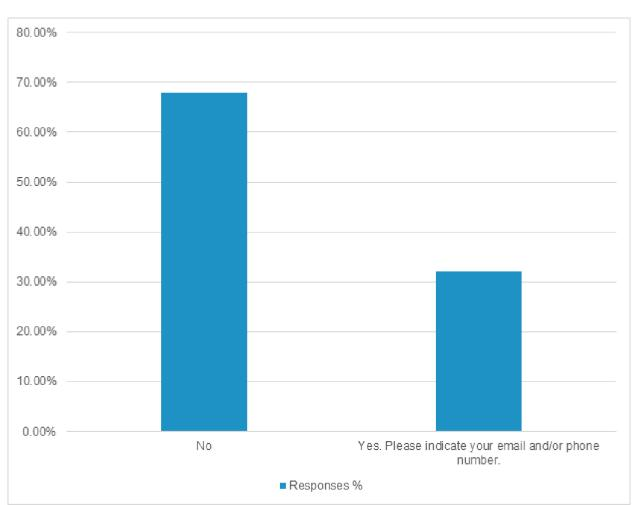
Respondents	Response Date	Responses	Tags
	<b>73</b> Dec 03 2020 05:38 PM	Nope, read what I wrote on the other. This all needs to revamped Sit down and discuss all the possibility's Take in consideration all those who use this road. All you guys were thinking was BIKE LANE. These roads originally, were designed with everyone in mind. The bike lanes were always there they were in the same lane as the parked vehicles were. I understand the city wants less vehicles on the road. But this isn't doing that. License all the bikes too, make them accountable for their actions on the road. I have a idea about traffic signals and it might cut down on those who run reds is to have a flashing yellow when the light is about to go red. now you have a standard yellow each intersection is different usually you have 8 to 10 seconds before the light turns red.I have to make a decision quickly as to be able to stop or proceed through with caution I've done that many times as it hasn't been safe for me to stop in time for the red light. I usually speed up to clear the intersection quickly. Also make the flashing yellow light a minimum of say 10 seconds of flashing longer on higher speed highways.	n/a
	<b>74</b> Dec 03 2020 01:13 PM	Some areas at the sidewalk can become very pinched and difficult for strollers etc. to get by, especially with market stalls and patios. Introducing rolled curb with sidewalk with a different texture/colour can help expand the	n/a
	<b>75</b> Dec 02 2020 08:39 PM	Painted pick-up / drop-off zones could help	n/a
	<b>76</b> Dec 02 2020 06:08 PM	I really don't know how you can make it safer for cyclists while at the same time making it more dangerous for pedestrians.	n/a

Respondents	Response Date	Responses	Tags
		Planters (as well as other nearby objects for	
		patios) are too easily moved and often block	
		part of the cycle lane.   □	
		Some of the BL turns around the patios can	
		be difficult to navigate with a trailer. □	
		Intersections can still be dangerous. The	
		photo you have above listed as "curb	
		extensions" is paint. Paint is not safety	
		infrastructure! Protected intersections greatly	
		improve the safety of peds and cyclists, as	
		well as help ease gridlock and reduce vehicle	
		collisions.	
		I didn't notice any common traffic calming	
		measures.	
		Why is the city still using street and	
		intersection design that we knew was much	
		less safe decades ago? Please implement	
		protected intersections along the route. It's	
		infuriating that these aren't the standard of	
77	Dec 01 2020 09:36 PM	design.	n/a



# Q 30.Are you interested in getting involved in a more focussed way to help inform accessibility issues on the project?

Answered 131 Skipped 2396







#### **Community Meeting 3 Survey Results**

		Yes. Please indicate your email	
Respondents	Response Date	and/or phone number.	Tags
1	Jan 24 2021 05:29 PM	elsahlam@gmail.com	n/a
2	Jan 21 2021 08:19 AM	Mvllncrt@gmail.com	n/a
3	Jan 19 2021 02:22 PM	donnagreen045@gmail.com	n/a
4	Jan 11 2021 07:17 PM	mark.toffoli@yahoo.com 416-277-7321	n/a
5	Jan 11 2021 02:30 PM	pamsapple@gmail.com	n/a
6	Jan 09 2021 08:42 PM	business-3000@hotmail.com	n/a
7	Jan 09 2021 02:14 PM	vsdebonis@gmail.com	n/a
8	Jan 09 2021 09:55 AM	bessiep777@hotmail.com/	n/a
9	Jan 08 2021 07:00 PM	frederika.rotter@gmail.com	n/a
10	Jan 06 2021 08:06 PM	murraylumley@yahoo.com	n/a
11	Jan 06 2021 09:30 AM	416-463-3780	n/a
12	Jan 06 2021 01:23 AM	jjwalksoft@gmail.com	n/a
13	Jan 05 2021 02:44 PM	jeb2@sympatico.ca	n/a
14	Jan 05 2021 02:40 PM	Davidarnold@live.ca	n/a
15	Jan 04 2021 07:12 PM	mgerritsma@sympatico.ca	n/a
16	Jan 04 2021 06:11 PM	j3pennings@yahoo.ca	n/a
17	Jan 04 2021 05:47 PM	cabbott1948@gmail.com 416-466-6740	n/a
		Possibly. My email is:	
18	Jan 04 2021 05:21 PM	carolyn.baxter@yahoo.ca	n/a
19	Jan 04 2021 01:46 PM	liz.eames49@gmail.com	n/a
20	Jan 03 2021 07:21 PM	jan@jbdbookkeeping.com	n/a
21	Jan 03 2021 09:49 AM	melaniebrooks22@hotmail.com	n/a
22	Dec 30 2020 04:00 PM	4164255284 pwlesperance@gmail.com	n/a
23	Dec 29 2020 09:51 PM	pabreton1963@gmail.com	n/a
24	Dec 12 2020 03:22 PM	musgrave@sympatico.ca	n/a
25	Dec 12 2020 10:55 AM	antrimbay@gmail.com	n/a
26	Dec 11 2020 09:38 PM	joeltsubscriptions@live.ca	n/a
27	Dec 11 2020 09:29 PM	stevensonjeffrey.js@gmail.com	n/a
28	Dec 11 2020 09:00 PM	shellyab@bell.net	n/a
		Andrew@29Jackman.com 416-569-	
29	Dec 10 2020 04:29 PM	6424	n/a
30	Dec 09 2020 02:02 PM	Is there a way to do so anonymously?	n/a
31	Dec 06 2020 05:47 AM	alvaro00_2000@yahoo.com /416 694 6403	n/a
32	Dec 06 2020 12:04 AM	jconstance 3@hotmail.com	n/a
33	Dec 05 2020 09:31 AM	scr8on2000@yahoo.com	n/a
34	Dec 04 2020 08:30 PM	NSISSAKIS@HOTMAIL.COM	n/a
35	Dec 04 2020 06:30 FM	gerry campbell@msn.com	n/a
36	Dec 04 2020 06:13 PM	rokery416@gmail.com	n/a
30	DOG 07 2020 00. 10 1 1VI	rokory + rowyman.com	11/4





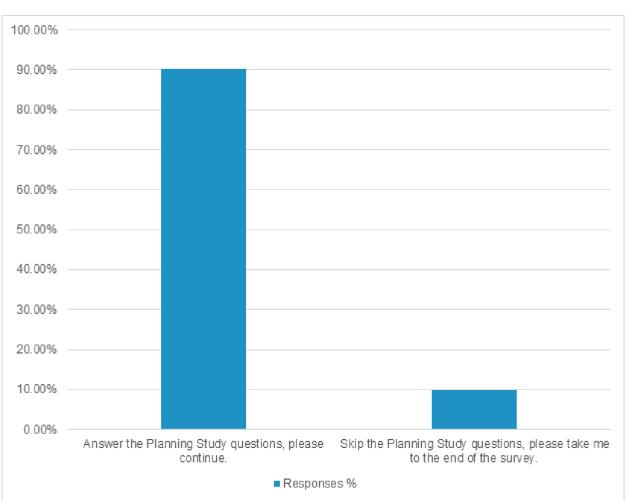
#### **Community Meeting 3 Survey Results**

Respondents	Response Date	Yes. Please indicate your email and/or phone number.	Tags
37	Dec 03 2020 09:01 PM	ubell5338@rogers.com	n/a
38	Dec 03 2020 06:18 PM	Susan.calanza@utoronto.ca	n/a
39	Dec 03 2020 01:13 PM	maywu23@gmail.com	n/a
40	Dec 02 2020 06:08 PM	Youngpzv@gmail.com	n/a
41	Dec 01 2020 09:36 PM	416-556-0623	n/a
42	Dec 01 2020 08:11 PM	kontoss@hotmail.com	n/a



#### Q 31.I would like to...

Answered 2222 Skipped 305

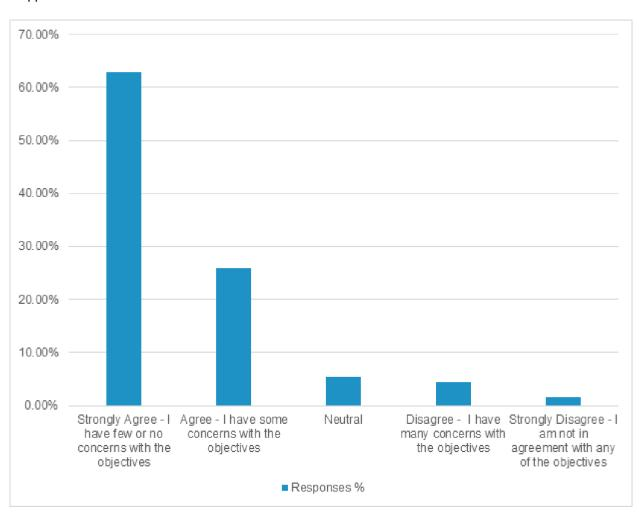


Answer Choices	Responses %	Responses #
Answer the Planning Study questions, please continue.	90.14%	2003
Skip the Planning Study questions, please take me to the end of the survey.	9.86%	219



## Q 32. Please state your overall agreement with the Planning Study objectives

Answered 2004 Skipped 523

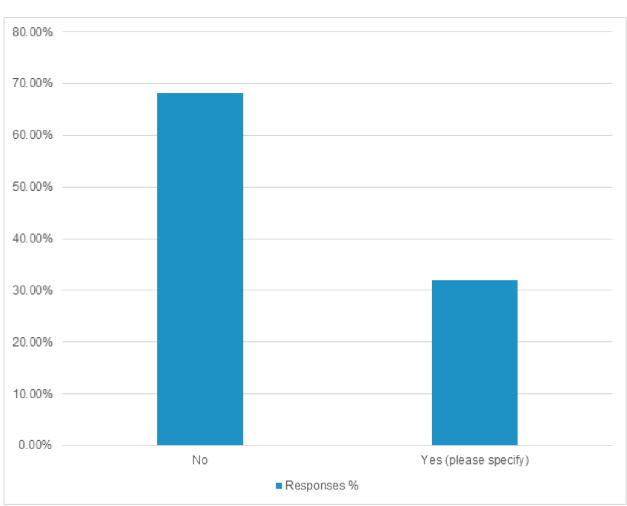


Answer Choices	Responses %	Responses #
Strongly Agree - I have few or no concerns with the objectives	62.77%	1258
Agree - I have some concerns with the objectives	25.90%	519
Neutral	5.44%	109
Disagree - I have many concerns with the objectives	4.44%	89
Strongly Disagree - I am not in agreement with any of the objectives	1.45%	29



### Q 33. Are there any objectives you think should be added?

Answered 1843 Skipped 684



Answer Choices	Responses %	Responses #
No	68.04%	1254
Yes (please specify)	31.96%	589

Respondents	Response Date	Yes (please specify)	Tags
		market rate housing units in an area with great transit connectivity. It's ridiculous that amid an affordability crisis that the Danforth does not have the density of	
		Yonge Street north of Bloor. There is much character to be retained, to be sure, but the current density	
1	Jan 24 2021 11:53 PM	targets are not ambitious enough to address the	n/a
2	. Jan 24 2021 09:45 PM	process, with specific emphasis on other recent rezoning process in other Toronto neighborhood (e.g. College Street)	n/a
3	Jan 24 2021 05:31 PM	To #7, I'd also add an equity & inclusion lens	n/a
4	Jan 24 2021 01:50 PM	Create new developments reliant on transit far more than cars	n/a
5	Jan 24 2021 12:46 PM	to address housing shortages and justify having two subways	n/a
		Develop a strategy to implement a 15-minute	
6	Jan 23 2021 07:17 PM	community along the Danforth and adjacent areas.	n/a
		stress on affordable housing (I know it's mentioned,	
7	Jan 22 2021 09:46 PM	but it's very important.)	n/a
		not increase it. Why do we have to accept ever more	
		density when people moved into this area specifically because it was less crowded, expensive and	
8	Jan 22 2021 05:45 PM	congested that other parts of the city?	n/a
	0411 22 2021 00.10 T W	congested that earlier parts of the only.	11/4
9	Jan 22 2021 03:18 PM	Height limit for new investments	n/a
		force developers to create beautiful buildings with	
		respect to the street experience. Also, consider the fact that a major subway line runs the length of the	
10	Jan 22 2021 01:17 PM	area, and we should take advantage of it by	n/a
	Jan 22 2021 12:04 PM	Community Composting	n/a
		These needs to stretch up to vic park to ensure	
12	Jan 22 2021 10:40 AM	streamline long term business and social effectiveness	n/a
		Figure out how Danforth can support the overall goal	
40	lon 00 0004 40:00 AM	of affordable market-rate housing in the city (i.e. it	10/0
13	Jan 22 2021 10:26 AM	should be explicit that we need to accept our share of Improvement without gentrification: How can	n/a
		make/keep the Danforth affordable when the	
		improvements from the study will make it a more	
14	Jan 22 2021 12:41 AM	desirable place to live and shop? Not only considering	n/a
15	Jan 21 2021 09:47 PM	I believe it's sunlight for the street and also the houses north of the Danforth. Having larger buildings will	n/a
		Don't make assumptions/policies about certain parts of the Danforthe.g. making the west end more local-feeling, lower buildings, 'main-street' style, and allow all the high-rise developments at the east end (from Woodbine to Vic Park) where there are already TOO MANY high rises that cast huge shadows, cause wind	
	Jan 21 2021 04:39 PM	tunnels and look horrendous. There a neighbourhoods	n/a
17	Jan 21 2021 04:33 PM	reducing homelessness and street crime	n/a

Respondents	Response Date	Yes (please specify)	Tags
		Addition of community gardens - the waiting lists are	
18	Jan 21 2021 01:43 PM	far too long for community garden spaces, increasing	n/a
	Jan 21 2021 01:35 PM	Steps to increase density surrounding transit stations	n/a
	041121202101.001W	Support equity and inclusion by creating safe,	II/G
20	Jan 20 2021 09:25 PM	inclusive spaces for people of all ages, skin colour,	n/a
	0411 20 202 1 00.20 1 W	Need to retain and preserve back lane access to all	II/G
2.	Jan 20 2021 02:23 PM	properties along the corridor.	n/a
_	0411 20 202 1 02.20 1 W	Density should be seriously considered. We need to	II/G
		accomodate existing residents, newcomers, low	
		income housing, the elderly, etc. What is built now will	
25	Jan 20 2021 01:48 PM	impact the city for a long time so if we are building, we	n/a
24	Jan 20 2021 01.401 W	how to increase density around transit stations	11/a
24	Jan 20 2021 01:31 PM	including missing middle and gentle density	n/a
	Jan 20 2021 11:49 AM	Better road use for vehicles	n/a
Z	T Jan 20 2021 11.43 AM	The safety objectives are not strong enough. The	II/a
		bike lanes create significant safety issues on a busy	
21	Jan 20 2021 11:25 AM	,	n/a
23	Jan 20 2021 11.23 AW	throughway. A safer route with less traffic and more people should live here. I'd like to see a plan for	II/a
20	Jan 20 2021 07:36 AM	increasing housing, especially dense housing that	n/a
20	Jan 20 2021 07.30 AW	health equity impact and human rights impact - this	II/a
2-	7 Ion 10 2021 10:26 DM	initiative is great for health and great for human rights,	n/o
	7 Jan 19 2021 10:36 PM B Jan 19 2021 10:33 PM	you should factor in how it adds to a health city and reduce car use	n/a
20	Jan 19 2021 10.33 PW	I would need to see a more detailed plan. This seems	n/a
20	Jan 19 2021 10:29 PM	a little open ended with the proposal	n/a
	Jan 19 2021 10:29 PM	What plans are there for taking care of snow removal	n/a
30	Jan 13 2021 03.201 W	Increase accessibility and diversity within the region to	11/G
2,	Jan 19 2021 09:11 PM	ensure adequate housing for all people	n/a
3	Jan 13 2021 03.111 W	End the unequal, exclusive, and unjustifiable	11/a
24	2 Jan 19 2021 08:55 PM	promotion of the interests of single family home	n/a
32	Jan 13 2021 00.33 1 W	There do not appear to be any transportation-related	11/a
		objectives. There should be an objective to design	
		development to minimize personal auto trips in favour	
		of transit and active transportation trips. Also, if the	
		graphic for objective 2 is accurate (rendering of	
		Danforth/Gough), it is is far, far too timid. Why are	
21	Jan 19 2021 08:04 PM	we requiring single family homes within a block of	n/a
J.	Jan 19 2021 00.041 W	* just that certain goals must apply beyond Danforth	11/a
		itself, to benefit Danforth and the area. Example:	
2,	4 Jan 19 2021 05:36 PM	encouraging sustainable transporation choices means	n/a
32	T Jan 13 2021 UJ.JU FIVI	FAir access to the Avenue for all levels of income - to	11/4
21	Jan 19 2021 04:48 PM	make sure one segment of sociewety is not unfairly	n/a
3:	Jan 13 2021 04.40 FW	Increase housing capacity by allowing for more	11/4
20	Jan 18 2021 09:00 PM	density in neighbourhoods. This along a subway line	n/a
	7 Jan 18 2021 09:59 PM	Racial equity	n/a
	Jan 18 2021 06.59 PM	Prevent negative effects of increased population.	n/a
30	Jan 10 202 1 07.10 PW	i revent negative enects of increased population.	11/a

Respondents	Response Date	Yes (please specify)	Tags
		Density should be a priority on this transit line as	
		Toronto is ever growing and now is the time to plan	
		properly for the future, so that as many people live	
		near the transit lines as possible as to effectively	
39	Jan 18 2021 07:07 PM	reduce the need for vehices. This cannot be done by	n/a
	Jan 18 2021 06:38 PM	No high rise buildings please	n/a
	0411 10 2021 00:00 1 111	I think maintaining sunlight on the Danforth throughout	11,7 G
41	Jan 18 2021 05:59 PM	all seasons is important to the development principles.	n/a
	Jan 18 2021 05:13 PM	Implement affordable housing measures	n/a
	Jan 18 2021 01:36 PM	Study options to implement best practices in multi-	n/a
70	0di1 10 2021 01:00 1 W	Identify opportunities to make the Danforth a premier	11/4
44	Jan 18 2021 01:35 PM	neighborhood in Toronto to live and visit	n/a
	Jan 18 2021 10:56 AM	Better signage for drivers and cyclists right of way.	n/a
40	Jan 10 2021 10.30 AW	Get the bikes off the Danforth, the massive amount of	II/a
		space dedicated to bikes make the Danforth much	
46	Jan 18 2021 10:03 AM	·	n/a
	Jan 18 2021 09:52 AM	hard to use for pedestrians and Cars. Make an off Increase green space	n/a
41	Jail 10 2021 09.52 Alvi	• .	II/a
40	Jan 17 2021 03:46 PM	integration of transitespecially Ontario Lineneed to	n/o
		take rider perspective into account	n/a
49	Jan 17 2021 10:46 AM	Community impact	n/a
		some of the store fronts need a great deal of	
		improvementthere should be more continuity of	
		design and less cheap "make do for nows" (we've had	
		a century of that!)the other side of the Bloor viaduct	,
50	Jan 16 2021 09:44 PM	bridge has more of an Aesthetic appeal re:	n/a
		integration with transit plans already in place; ensure	,
51	Jan 16 2021 05:40 PM	transit and all infrastructure will support growth.	n/a
		Work toward the elimination or extreme limitation of	
	Jan 16 2021 03:40 PM	vehicular traffic. Increase parking nearby to offset.	n/a
53	Jan 16 2021 01:52 PM	keeping historical store fronts makes the area a more	n/a
		Public and community housing, not developer	
		incentives under the guide of "affordable" housing that	
		sees only a small percentage of units designated	
		affordable, and that uses the affordability criteria	
		based on an average income, for example, these new	,
	Jan 16 2021 01:25 PM	units will say that a \$1500 studio apartment is	n/a
	Jan 16 2021 12:02 PM	Reduce reliance on motor vehicles	n/a
	Jan 15 2021 08:11 PM	Do not remove trees from the ravine	n/a
	Jan 15 2021 07:04 PM	Long term climate implications, issues with	n/a
	Jan 15 2021 06:58 PM	Active and public transit	n/a
	Jan 15 2021 02:41 PM	Safety - specially cyclists	n/a
	Jan 15 2021 02:27 PM	Enhance street life	n/a
61	Jan 15 2021 02:25 PM	Employ and/or engage local residents and businesses	n/a
		Ensure new development facing the main avenue	
		maintains fine-grained retail in their podiums. If	
62	Jan 15 2021 01:21 PM	possible a 1-1 replacement of retail should be	n/a
		Ensure the street has a cohesive character and	
00	Jan 15 2021 12:53 PM	incorporates housing for all economic levels	n/a

Respondents	Response Date	Yes (please specify)	Tags
	Jan 15 2021 12:21 PM	Encourage equity/diversity and inclusion in these	n/a
		I would argue sustainability and green space should	
65	Jan 15 2021 11:39 AM	have a stronger, concrete objective. And	n/a
	Jan 15 2021 08:58 AM	I'm assuming future investments also includes transit	n/a
	03 10 =0= 1 00.00 7	Thinking and representing the future stakeholders of	.,, _,
		the community. I think there should be explicit	
67	Jan 15 2021 08:22 AM	mention of 30-40 years ahead and that those future	n/a
	Jan 14 2021 09:16 PM	Building Height restrictions clearly set out and adhered	n/a
	Jan 14 2021 08:37 PM	Give high priority to encouraging more people to bike	n/a
	Jan 14 2021 07:36 PM	Address community needs and use a gender sensitive	n/a
70	Jan 14 2021 07.30 1 W	Ensure that the street retains its "human" realm: no	II/a
74	Jan 14 2021 05:49 PM	huge buildings or massive chain stores at base level	n/a
/ 1	Jan 14 2021 03.49 FW	•	11/a
		you should directly state an objective that the study	
		must aim to integrate climate change considerations -	
		i.e., so that the planning will be climate change	
=-	lam 44 0004 05 00 514	proofed (mitigation and adaptation). How will a future	-1-
	Jan 14 2021 05:09 PM	Danforth plan consider need to reduce emissions and	n/a
73	Jan 14 2021 04:48 PM	something to do with education eg, schools in the	n/a
		I feel these objectives, as described, are too vague to	
		be meaningful. The fact that you've include a photo	
74	Jan 14 2021 04:09 PM	from Ossington Avenue in a Danforth proposal lowers	n/a
		Their is a subway here, and another possibly planned.	
		The densities that I see are simply not high enough.	
		You really need to re-check the CMA density change	
		in these areas. You will find that they have dropped or	
		have only changed slightly over the past 3-4 decades.	
75	Jan 14 2021 04:02 PM	How can we make more housing (not to mention	n/a
76	Jan 14 2021 03:49 PM	Less cars	n/a
77	Jan 14 2021 12:42 PM	Expanding public transit	n/a
		Densification and zoning issues, including of	
78	Jan 13 2021 07:59 PM	residential areas several blocks back from the	n/a
		Maintain the existing character and density of the	
79	Jan 13 2021 07:36 PM	Danforth. (Bigger is not always better.)	n/a
		try to use these empty quiet laneway/alleys for	
80	Jan 13 2021 09:50 AM	something, build houses along them, turn them into	n/a
		The stated objectives are general so I am hoping	
81	Jan 13 2021 09:50 AM	some of my concerns will be answered in the next few	n/a
82	Jan 13 2021 04:44 AM	support local small business	n/a
	Jan 12 2021 10:47 PM	Keep the building height as is at 3-4 stories. No	n/a
		Once a street plan is in place stick to your guns. The	
84	Jan 12 2021 04:35 PM	Broadview Street plan is being constantly challenged	n/a
		Drastically increase densities, building heights and	
		floors and lowered parking requirements for future	
		developments of feature or flagship buildings and	
		properties at major intersedtions and nodes such as	
85	Jan 12 2021 04:15 PM	Broadview and danforth, allow for much higher	n/a
	Jan 12 2021 OT. 10 1 W	Vitality of the uses at grade for the new developments.	. ,,
86	Jan 12 2021 12:24 PM	Do they contribute to the vitality of the street in the first	n/a
00	Juli 12 2021 12.24 FIVI	Do they contribute to the vitality of the street in the list	11/4

Respondents	Response Date	Yes (please specify)	Tags
	Jan 12 2021 12:04 PM	It's weird that increased density isn't an objective	n/a
	Jan 12 2021 10:48 AM	Less gentrification	n/a
- O	OGIT 12 2021 10.10 7 (VI	2 and 6 should be considered so as to not lose the	II/ G
		character of the neighborhood; it is one thing to	
		preserve certain sites, but it is different to have much	
80	Jan 12 2021 10:35 AM	large mid-size buildings sprinkled about that provide a	n/a
	Jan 12 2021 10:30 AM	Improving traffic flow.	n/a
	Jan 12 2021 10:17 AM	heights of buildings	n/a
<b>J</b> ,	0411 12 2021 10.10 7 W	Find ways to block mid-rise developments. 8-9 stories	II/ CI
92	Jan 12 2021 10:11 AM	would change the character, amount of sunlight, and	n/a
32	Odii 12 2021 10.11 AW	I think the scope should include the area further	II/a
		north/south of the Danforth. Danforth is an area that is	
		rich in amenities and more people should be able to	
		live in walkable, dense and functional neighborhoods.	
Qq	Jan 12 2021 10:01 AM	Development should be spread across the Riverdale	n/a
93	Jan 12 2021 10.01 AW	Make use of existing transit and servicing	II/a
		infrastructure. Maybe this is covered in objective #4	
		,	
		but I think it should be it's own objective. And encourage more housing and more affordable housing	
0.4	Jan 12 2021 09:43 AM		n/o
94	Jan 12 2021 09.43 AW	which come hand in hand with each other as well as	n/a
		This may be addressed, but growth planning should	
		account for Toronto's need to improve housing	
		affordability and the need for new housing supply.	
0.5	Lam 40 0004 00:44 AM	This area will be the intersection of two major	
95	Jan 12 2021 09:41 AM	subways, plus important bus and streetcar linkages to	n/a
		Preservation of neighbourhood character and culture,	
		not just select historic buildings. New Mid-rise	
0.0	lon 11 2021 11.10 DM	buildings add no character to the neighbourhood, new	n/a
90	Jan 11 2021 11:40 PM	residential designs need to contribute to the	n/a
		Building apartment should be low raise and clean and	
07	lon 11 2021 00:46 DM	neat and organize. Where people can walk and live	m/a
97	Jan 11 2021 09:46 PM	safe and not worrying about crime on those buildings.	n/a
0.0	lon 11 2021 00:25 DM	Height restrictions on any new condo development	n/a
90	Jan 11 2021 09:25 PM	along the Danforth/in the area.	n/a
00	lon 11 2021 00:26 DM	Allow high-rise development to accommodate urban	n/o
98	Jan 11 2021 08:36 PM	growth in an area with great (and improving) transit	n/a
		Identify ways to support local small businesses (e.g.	
400	lon 11 2021 00:21 DM	ensuring rents don't skyrocket) to maintain the unique	n/o
	Jan 11 2021 08:31 PM	offering and long-standing presence on the Danforth	n/a
101	Jan 11 2021 08:25 PM	Height restrictions on new buildings, say no higher	n/a
400	lon 11 2021 00:22 DM	Building for growth - as the City of Toronto grows, so	n/o
	Jan 11 2021 08:23 PM	should Danforth's ability to house people.	n/a
103	Jan 11 2021 08:18 PM	Measure to achieve architectural excellence.	n/a
464	Inn 44 0004 00:40 DM	increase density. I would support high rises in some	
	Jan 11 2021 08:16 PM	areas. Like Broadview/Danforth and up Broadview.	n/a
	Jan 11 2021 08:04 PM	Protecting and maintaining heritage and non heritage	n/a
	Jan 11 2021 07:56 PM	Get rid of the bike lanes. Too hectic to drive or park on	n/a
107	Jan 11 2021 07:40 PM	Ensure the accessibility needs of the citizens are	n/a

Respondents	Response Date	Yes (please specify)	Tags
	Jan 11 2021 07:29 PM		n/a
		Sunlight	
	Jan 11 2021 07:23 PM Jan 11 2021 07:10 PM	Prioritize resident and visitor needs over investment.	n/a
110	Jan 11 2021 07:10 PW	Yes, budget	n/a
		How is this plan integrated strategically with adjacent	
444	lam 44 0004 00:07 DM	plans, corridors, growth plans, greenspaces, etc. It	n/a
777	Jan 11 2021 06:27 PM	should not be considered in a silo, and the	n/a
440	In 44 0004 00:00 DM	Minimize surveillance but use technology for public	
	Jan 11 2021 06:26 PM	good (like traffic zone planning and WiFi)	n/a
113	Jan 11 2021 06:25 PM	Shading on street, congestion, and heavy traffic	n/a
		maybe some way to add equity lens, als maybe	
		heritage paft touches on this, but mandate to	
		protect/enhance the identity of the Danforth area's	
		many ethno/religious communities (i.e. Greektown,	
444	1 44 0004 00 40 DM	middle eastern area around Donlands). These	,
	Jan 11 2021 03:46 PM	communities are crucial to the identity and vitality of	n/a
115	Jan 11 2021 03:33 PM	Specifically spell out need to provide more residential	n/a
		Consider capping building heights to 8-10 storeys.	,
	Jan 11 2021 02:59 PM	Maintain a mix of retail at street level	n/a
117	Jan 11 2021 02:54 PM	Please, NO high rise buildings. Nine stories is too	n/a
		Joint BIA & resident/community consultations &	
118	Jan 11 2021 02:35 PM	planning sessions moving forward	n/a
		Increasing mobility for cyclists and pedestrians - offer	
119	Jan 11 2021 02:19 PM	more safe connections to Danforth	n/a
		In regards to 2. (the picture with the mid-rise bldg),	
		planners should allow taller buildings on corner lots	
	Jan 11 2021 01:35 PM	plus the additional of mid-rise bldgs in middle lots.	n/a
121	Jan 11 2021 12:04 PM	Green space and human usability	n/a
		Substantially increase the density! On a subway line!	
122	Jan 11 2021 08:45 AM	Should have been done decades ago! Housing	n/a
		Explore opportunities to encourage more local	
		businesses to flourish on Danforth - and what the right	
123	Jan 10 2021 09:57 PM	balance is between having local businesses and also	n/a
		Create noticeable unique centers along the Danforth.	
		This creates identifiable destinations and places to	
		see and visit i.e., could be theatre district, museum	
124	Jan 10 2021 01:08 PM	district, sports center, other unique eatery areas like	n/a
		Ensure building developments don't cast dark	,
	Jan 10 2021 12:17 PM	shadows. Prefer low-rise developments.	n/a
126	Jan 10 2021 12:04 PM	extension of the Danforth bike lane eastward to offer	n/a
		sufficient parking so that cars do not overwhelm	,
127	Jan 10 2021 11:20 AM	neighbourhoods adjacent to danforth	n/a
		Mainly to realize that every new highrise (there are 4	
	. ,	large highrises going up in my area of Danforth)	,
128	Jan 10 2021 10:01 AM	brings a large population into the neighborhood which	n/a
		Ensure there is a cohesive look and feel to the	
		development where architecture and style of the	
		buildings is an important consideration and it just	
129	Jan 10 2021 09:24 AM	profit. Please no more ugly (and not efficient for our	n/a

Respondents	Response Date	Yes (please specify)	Tags
		This city has been crushed by poor development and	
		a total lack of concern for anything but putting up	
130	Jan 10 2021 08:26 AM	cheap ugly condos. We all know that's what will	n/a
	Jan 09 2021 10:51 PM	The bike lanes seem very dangerous to drivers	n/a
		I have to reiterate that not all are included in these	
		developments. My example again is electric scooters,	
		which are legal transport and green vehicles, but keep	
		getting excluded from planning and development.	
132	Jan 09 2021 08:47 PM	Also, we cannot continue to talk about city planning	n/a
		accommodate the life of working families, with	
		schooling, community spaces, sports facilities,	
133	Jan 09 2021 08:14 PM	professional centres; secure cultural & educational	n/a
		Achieve intensification and MTSA density goals.	
134	Jan 09 2021 08:02 PM	Provide housing near transit, including in n'ghds.	n/a
135	Jan 09 2021 07:36 PM	Increase space for small vendor food markets	n/a
		ensure greenspace and perhaps green roofs are	
136	Jan 09 2021 06:19 PM	incorporated to reduce heat islands, add health and	n/a
		No higher than 4 stories for adding density!! We value	
137	Jan 09 2021 05:00 PM	sunlight and do not want to live and shop in an area	n/a
138	Jan 09 2021 04:52 PM	Maintain the low scale, heritage character of the strip	n/a
139	Jan 09 2021 04:47 PM	A committment to accessible (rather than simply	n/a
		This is a pedestrian friendly area where people go to	
		small local stores and cafes and enjoy running into	
140	Jan 09 2021 04:31 PM	friends and neighbours as they do so. I don't see any	n/a
		Specifically working to continue promoting small main	
141	Jan 09 2021 03:14 PM	street retail businesses over chains/giants within new	n/a
		Consideration of a traffic ban (not bikes of course)	
	Jan 09 2021 02:12 PM	during the summer, with some 'quaint' form of free	n/a
	Jan 09 2021 01:37 PM	Artist opportunities, community and public art	n/a
144	Jan 09 2021 12:26 PM	No midrise development	n/a
		Implementation of Artists into the street realm. Art	,
	Jan 09 2021 11:14 AM	makes life vibrant. Streetart wherever possible and	n/a
146	Jan 09 2021 08:58 AM	green roofs or outdoor space on all the roof tops,	n/a
4 47	I 00 0004 07:57 AM	Improve/replace sections that do not contribute to the	
147	Jan 09 2021 07:57 AM	objectives including businesses that present a	n/a
440	lon 00 2021 00:41 DM	Transit, adding density to the Danforth should not be	n/o
140	Jan 08 2021 08:41 PM	considered until the Downtown Relief Line is running! Enhance cycling infrastructure. Even with the new	n/a
		lanes on Danforth (which are great), it can be difficult	
		to get to Danforth from O'Connor (where I live). The	
		Cosburn bike lanes are often not respected by drivers	
		and I've seen many near-misses. Cycling is a health-	
1/10	Jan 08 2021 07:16 PM	promoting activity that should be encouraged! I was	n/a
143	0011 00 2021 07.10 FW	Required affordable units in big buildings that are not	II/a
150	Jan 08 2021 10:46 AM	rented to nieces and nephews of developers.	n/a
	Jan 08 2021 08:46 AM	Increasing density especially near subway stations	n/a
	Jan 07 2021 11:40 PM	Independent business considerations	n/a
132	0411 07 2021 11.40 1 W	Independent business considerations	11/4

Respondents	Response Date	Yes (please specify)	Tags
	·	Insure that ugly buildings like that on the South-East	
153	Jan 07 2021 05:06 PM	corner of Coxwell & Greenwood are NEVER built in	n/a
100	0411 07 2021 00:00 1 W	Explore options to extends into certain side streets,	11/4
154	Jan 07 2021 12:05 PM	where businesses are located close to the Danforth.	n/a
104	Jan 07 2021 12.00 1 W	Bring nature into the city to support native flora and	II/a
155	Jan 07 2021 11:49 AM	fauna and integrate into Withrow Park and other parks	n/a
100	Jan 07 2021 11.49 AW	inclusion of opportunities for community gardens to	11/a
456	Jan 07 2021 10:21 AM		n/a
	Jan 07 2021 10.21 AM	improve food security for lower-income residents	n/a
	Jan 07 2021 06:00 AM	Accessibility needs to take a priority.	n/a
		Public safety	
	Jan 06 2021 07:11 PM	less bike lanes more lanes for cars	n/a
	Jan 06 2021 04:25 PM	No more than 6 stories	n/a
161	Jan 06 2021 02:01 PM	Housing affordability and access to rentals versus	n/a
400	L 00 0004 04 00 DM	high density residences is better. it is right on the	,
162	Jan 06 2021 01:28 PM	subway line, plus the new ontario line in the future.	n/a
4.00		Support locally based businesses. More and more	,
163	Jan 06 2021 10:58 AM	businesses on the Danforth are big national or multi-	n/a
		The ongoing Metrolinx desire to tear up the ground to	
164	Jan 06 2021 09:58 AM	do ten years or more of fruitless trainsit work on Pape	n/a
		Consideration for making the community safer.	
		Perceptively (I haven't looked at the neighbourhood	
165	Jan 05 2021 10:50 PM	stats recently) but it seems like there is still significant	n/a
		Ensure the corridor keeps up with population changes	
	Jan 05 2021 07:11 PM	and the requirements to select certain thoroughfares	n/a
167	Jan 05 2021 06:30 PM	Dont like the single line on danforth	n/a
		Resuce property taxes for local residents and	
		eliminate that 3:1 residential:business yearly tax	
		increase gouge. Business along Danforth can pay for	
168	Jan 05 2021 05:57 PM	this schemeas a local homeowner I am not	n/a
		I think the objective for growth is unreasonable at this	
169	Jan 05 2021 05:40 PM	time. Focus should be on filling the empty storefronts	n/a
		Ensure new hegiht restrictions dont ompact sun on the	
170	Jan 05 2021 05:18 PM	street or adjacent neighbourhoods.	n/a
171	Jan 05 2021 05:06 PM	Add specific goals to help foster sustainable modes of	n/a
		make traffic more fluent instead of constant traffic	
172	Jan 05 2021 04:53 PM	jams, specially by cutting lanes to other things	n/a
		Ensure investment/growth opportunities are consistent	
		with the character of the street; identify how growth	
173	Jan 05 2021 04:49 PM	will interact (positively or adversely) with active	n/a
		Add more points where pedestrians can cross the	
174	Jan 05 2021 04:48 PM	Danforth safely - those long blocks mean long walks.	n/a
		Some independent retail, not all global chains. We	
175	Jan 05 2021 03:50 PM	need to support independents	n/a
		Don't mess up what is already a good thing. Many of	
176	Jan 05 2021 03:34 PM	these changes will ruin the Danforth and will waste a	n/a
	Jan 05 2021 03:03 PM	Gentrification. Small business support so they are not	n/a
		Ensure the diversity and number of businesses within	
178	Jan 05 2021 02:57 PM	the study area are retained through supportive policies	n/a
		, , , , , , , , , , , , , , , , , , , ,	

Respondents	Response Date	Yes (please specify)	Tags
179	Jan 05 2021 12:35 PM	Greatly reduce the number of private cars on the	n/a
400	lan 05 0004 44.50 AM	Much more density. High rise buildings, more	n/a
180	Jan 05 2021 11:52 AM	residents to support local business	n/a
		The City should not just "consider and assess"	
404	In 05 0004 44.00 AM	demographic impacts. There ought to be an active	
181	Jan 05 2021 11:06 AM	effort to make living on the Danforth possible for all	n/a
		Encourage local sustainability such as what European	
400	lan 05 2024 40:47 AM	cities are looking such as a 3-5 km range for all basic	n/o
162	Jan 05 2021 10:47 AM	amenities including expanding community gardens for	n/a
402	Jan 05 2021 10:07 AM	Encourage sustainable (non-car) modes of	n/o
		transportation, including active transportation	n/a
104	Jan 05 2021 10:01 AM	increase building height	n/a
		Built heritage preservation of this Toronto streetscape that represents some of the city's earliest suburban	
105	Jan 05 2021 09:57 AM	commuter neighborhoods/ elsewhere historically	n/a
100	Jan 05 2021 09.57 AW	I think building heights should be limited to six stories.	II/a
		Very careful consideration needs to be given to traffic	
		management and safety given planned increases in	
		residential units. Every development should include a	
186	Jan 05 2021 09:44 AM	commitment to affordable housing units (e.g. mixed	n/a
	Jan 05 2021 09:44 AM	Economic Growth	n/a
107	Jan 03 2021 09.41 AW	instead of only considering affordable houses, the	II/a
		goal should be to build truly affordable housing and	
		other services to support low income and non-white	
188	Jan 05 2021 09:24 AM	residents - i.e. harm reduction, community centres,	n/a
	Jan 05 2021 09:20 AM	Surface public transit. Street lighting and other	n/a
	Jan 05 2021 09:11 AM	supporting a mixed-use character	n/a
	Jan 05 2021 06:45 AM	Density should be a concern if building are over 6	n/a
101	0011 00 2021 00:10 7 1111	Don't allow the streetscape to become antiseptically	11/4
192	Jan 05 2021 01:07 AM	brutally modern like shown picture #5 above	n/a
	Jan 04 2021 11:02 PM	retail diversity	n/a
	Jan 04 2021 10:26 PM	Additional Higher density buildings around subway	n/a
	Jan 04 2021 10:05 PM	financial sustainability of infrastructure	n/a
	Jan 04 2021 09:29 PM	a neighborhood is about living families kids, not just	n/a
	Jan 04 2021 09:28 PM	More events where Danforth is closed to traffic	n/a
		Keep the sky - don't create a narrow tunnel. One of	
		the beautiful things about the Danforth is the way the	
		Toronto skyline and the expanse of the valley extend	
		to the east. It can be a spectacular place to be when a	
		storm is coming or leaving, or at sunset, because of	
		the scope of the sky unhindered by taller buildings.	
		PLEASE, PLEASE don't allow any height increases of	
198	Jan 04 2021 08:34 PM	buildings along this span. More than ever, COVID	n/a
199	Jan 04 2021 08:14 PM	Environmental sustainability and reduced carbon	n/a
		More buildings on the Danforth to increase residential	
200	Jan 04 2021 08:00 PM	capacity and commercial capacity	n/a
201	Jan 04 2021 07:45 PM	that there is variety of buildings and usage in the area	n/a
202	Jan 04 2021 07:45 PM	More greenery - trees.	n/a

Respondents	Response Date	Yes (please specify)	Tags
	·	You need to do more than identify potential park	
203	Jan 04 2021 07:32 PM	space - you need to make new parks and protect them	n/a
		reduce motor vehicle congestion through alternate	
204	Jan 04 2021 07:27 PM	transit such as subway, shuttles, pedestrian, etc.	n/a
		Figure out the priority for the methods of transport -	
		hopefully working together so that everyone is	
205	Jan 04 2021 07:26 PM	considered. That seems me to the core of the plan	n/a
206	Jan 04 2021 07:23 PM	Avoid build up and taller buildings	n/a
		10-12 stories should be allowed on major streets, as	
207	Jan 04 2021 07:19 PM	long as the property tiers appropriately	n/a
		Preference for small businesses on Danforth, not big	
208	Jan 04 2021 07:16 PM	box stores like Shoppers and LCBO; more benches	n/a
		support services and green spaces specifically for	
209	Jan 04 2021 06:53 PM	marginalized communities and vulnerable populations	n/a
	Jan 04 2021 06:42 PM	Laneway residences	n/a
211	Jan 04 2021 06:42 PM	Drive economic activity	n/a
212	Jan 04 2021 06:38 PM	Make sustainability	n/a
		If more density is contemplated with higher buildings,	
	Jan 04 2021 06:25 PM	how will the streets handle the traffic?	n/a
214	Jan 04 2021 06:21 PM	Safety of cyclists.	n/a
		Please done change the look of the Danforth but	
215	Jan 04 2021 06:11 PM	implementing high rise condos that builders can	n/a
		I support affordable housing, there aren't nearly	
		enough affordable housing, there are too many	
	Jan 04 2021 06:10 PM	condos. I would like more of a community with diverse	n/a
	Jan 04 2021 06:05 PM	Optimize Car Traffic Flow	n/a
218	Jan 04 2021 05:55 PM	How to help distinct small businesses cope with	n/a
		Density needs to be higher. Heritage: city heritage	
219	Jan 04 2021 05:47 PM	has gone overboard and has far too much power to	n/a
		Far too often in these sorts of projects, the developer's	
		perspective is paramount. Citizen's lives need to come	
000	I 04 0004 05-44 DM	first. Further to that, planning for a green future where	
220	Jan 04 2021 05:44 PM	the single passenger ICE car is no longer king needs	n/a
224	lan 04 2024 05:42 DM	Does the new design support the growth of small	n/a
221	Jan 04 2021 05:43 PM	business or will we just see Shoppers, Starbucks and	n/a
		You keep trying to make the city Green, but you have increased traffic in all the area's which is worse for the	
າາາ	Jan 04 2021 05:33 PM		n/a
222	Jan 04 2021 00.33 PM	Environment, so using words like Green Areas etc. an objective that specifically addresses carbon zero	11/4
222	Jan 04 2021 05:31 PM	future (and includes electric charging stations, etc.)	n/a
	Jan 04 2021 05:31 PM	There should be strict limits on population density	n/a
224	Jan 07 2021 00.01 FW	Ensure accessibility (might be under the community	11/4
		demographic objective but wanted to specify),	
225	Jan 04 2021 05:28 PM	consider pet owners (less important, but still part of	n/a
223	0411 04 202 1 00.20 FW	portioner per owners (less important, but still part of	II/a

Respondents	Response Date	Yes (please specify)	Tags
		There is absolutely no feel to the Danforth east of	
		Carlaw. And very few Heritage buildings east of	
		Carlaw. There is a lot of retail turnover between	
		Carlaw and Coxwell and there are really very few	
		stores that I will visit aside from a convenient store like	
		Shoppers Drug Mart. I think you need to come up with	
226	Jan 04 2021 05:27 PM	a style or theme for the area because it's quite down	n/a
220	Jan 04 2021 05.27 FW	There should be an opportunity to use flat roofs on	II/a
227	Jan 04 2021 05:25 PM	commercial for growing food, locally.	n/a
221	Jan 04 2021 03.23 FW	Ensuring the mix of residential to commercial	11/a
		development is kept to a sustainable goal. The	
000	lan 04 2024 05:25 DM	development of other areas of the city such CityPlace	2/2
	Jan 04 2021 05:25 PM	and Liberty Village have lessons learned that need to	n/a
229	Jan 04 2021 05:23 PM	I would like to see only "gentle densification" of this	n/a
000	I 04 0004 05:00 DM	You have not shared the intended outcome of the	
230	Jan 04 2021 05:22 PM	planning so it makes it rather difficult to provide	n/a
		Maintain the current average height of two stories	,
	Jan 04 2021 05:14 PM	along the Danforth. There are many places in the city	n/a
232	Jan 04 2021 05:09 PM	Housing density increases	n/a
		building height restrictions. 4 storeys tops would be	,
233	Jan 04 2021 05:07 PM	best. Building usage (affordable - REALLY affordable	n/a
		The objectives are a bit of gobbledygook /	
		bureacratease. I'd prefer something that plainly stated,	
234	Jan 04 2021 05:06 PM	intensify development by having easy approval of	n/a
		There are several schools close by. An objective that	
235	Jan 04 2021 05:04 PM	speaks to safety of school children and families.	n/a
		Along with considering heritage, arts and culture	
236	Jan 04 2021 05:04 PM	should be included as an objective that enhances	n/a
		Would like to see some protection of retaining small	
		businesses in the area , and preventing only	
		chains/big box stores being able to survive. Perhaps	
	Jan 04 2021 05:03 PM	some consideration for BIPOC-, woman-, or LGBTQ+-	n/a
	Jan 04 2021 05:03 PM	Impact on traffic on neighbouring residential streets.	n/a
	Jan 04 2021 05:02 PM	ensures an equity lens, and is built to improve livability	n/a
	Jan 04 2021 05:02 PM	Hopefully #5 includes increased density along the	n/a
241	Jan 04 2021 05:00 PM	Safety First	n/a
		i think the plan should have a spesfic space for	
242	Jan 04 2021 04:52 PM	collaboration with local Indigenous communities	n/a
		The inclusion of additional (affordable) housing in the	
243	Jan 04 2021 04:52 PM	planning study should be stronger than "consider and	n/a
		livability. High rise buildings on Bay St. from Queen to	
	Jan 04 2021 04:46 PM	Bloor created an streetscape wasteland	n/a
245	Jan 04 2021 04:46 PM	Improve pedestrian and cyclist safety	n/a
246	Jan 04 2021 04:44 PM	keep the small village feel with no big chain stores and	n/a
		Reduce concentration of at risk housing. Broadview	
		has so many homeless walking around now it is	
		chasing away the businesses. McDonald's closed	
	Jan 04 2021 04:42 PM	down after many years as I have personally been	n/a

Respondents	Response Date	Vos (plassa specify)	Tage
Respondents	Response Date	Yes (please specify) small things matter esp cigarette butts before COVID-	Tags
		19 and the pandemic used masks and disposable	
		gloves all over the streets. There are city provided	
		garbage cans that are underutilized. A clean and	
249	Jan 04 2021 04:41 PM	orderly Ward 14 may be a model of a healthy ward for	n/a
240	Jan 04 2021 04.41 FW	Don't gentrify this area. Don't build condos like the	11/a
240	Jan 04 2021 04:41 PM	beaches and don't let more horrible generic shops in.	n/a
249	Jan 04 2021 04.411 W	Ensure street-level human-scaled connectivity. Wider	II/a
		sidewalks/larger building setbacks so that the street is	
		BOTH a thoroughfare AND a destination. Include this	
		during development, too: too many developers make	
250	Jan 04 2021 04:38 PM	sidewalks inaccessible during construction, for	n/a
	Jan 04 2021 04:37 PM	The need to keep small businesses thriving on the	n/a
	Jan 04 2021 04:31 PM	Height of building can be increased to provide	n/a
	Jan 04 2021 04:30 PM	Allow more room for social distancing	n/a
	Jan 04 2021 04:27 PM	Impact of vehicle traffic with more density. Perhaps	n/a
	Jan 04 2021 04:26 PM	Pedestrians safety	n/a
		Not added, but I don't believe that many of the	
		objectives will actually be considered. SOunds good in	
		writing but at the end of the day it will come down to	
256	Jan 04 2021 04:24 PM	profit and what we the people have to say won't really	n/a
257	Jan 04 2021 04:21 PM	Improved access to transit and better signage.	n/a
		I think an equity lens should be applied in addition to	
258	Jan 04 2021 04:20 PM	sustainability and resiliency - growth cannot come at	n/a
259	Jan 04 2021 04:19 PM	equitabile accessibility	n/a
		I think any new buildings should be passive house	
		standard. And also that anything new should use	
		prefab so that we are not going to snarl up traffic for	
260	Jan 04 2021 04:19 PM	no reason. Elementfive and quantum passive house	n/a
		Ensure that policies and frameworks are developed to	
		sustain small businesses that are fundamental to the	
		character of the neighbourhood. Consider/Incorporate	
	Jan 04 2021 04:19 PM	Indigenous perspectives to recognize the colonial	n/a
262	Jan 04 2021 04:17 PM	Increase density and have lots of underground parking	n/a
		providing housing that is affordable (6st developments	
202	lan 04 2024 04:46 DM	rarely contain affordable units); reducaed parking	2/2
263	Jan 04 2021 04:16 PM	requirements; lose the angular plane requirements	n/a
		Instead of "Outline opportunities for future investment	
264	Jan 04 2021 04:13 PM	to support growth," the goal should be to support current businesses that are barely surviving the	n/a
204	Jan 04 2021 04. 13 FW	insist on increasing density, reducing nimbyism,	11/a
265	Jan 04 2021 04:11 PM	increasing variety of housing for variety of persons	n/a
	Jan 04 2021 04:11 PM	economic growth	n/a
200	UGIT UT 202 1 UU.UU 1 WI	Preserve Danforth because it was perfectly fine before	11/4
267	Jan 04 2021 03:41 PM	these planner idiots messed it up. Fire Barbara Gray	n/a
	Jan 04 2021 03:21 PM	Property value for home owners in the area	n/a
	Jan 04 2021 02:53 PM	Accessibility	n/a
	5 5 · 252 · 52.55 / W		,

Respondents	Response Date	Yes (please specify)	Tags
rtoopondonto	reopenee Bate	A genuins focus on affordable housing and	rugo
270	Jan 04 2021 12:23 PM	maintaining the integrity of the character of the area,	n/a
210	Jan 04 2021 12.23 FW	Consider racial and economic justice - i.e. consider	II/a
274	lon 04 2024 44.52 AM	•	n/o
2/1	Jan 04 2021 11:52 AM	who will or may be excluded from the Danforth in the	n/a
070	I 04 0004 40-40 AM	I think better planning to consider relationships	/ -
2/2	Jan 04 2021 10:49 AM	between residential buildings and commercial	n/a
070		Create opportunities for small, independent	,
2/3	Jan 04 2021 10:17 AM	businesses to thrive along the Danforth.	n/a
		The Danforth is very walkable. Long-term support for	,
274	Jan 04 2021 09:45 AM	older adults to stay in the community via new and/or	n/a
		Reduction of air pollution and greenhouse gases	
		should be the primary objective. Climate change is the	
	Jan 04 2021 07:13 AM	most serious danger facing humanity and should be	n/a
	Jan 03 2021 11:01 PM	BETTER LIGHTING	n/a
277	Jan 03 2021 10:27 PM	Make sure architecture isn't hostile!	n/a
		1. Affordable housing goals need to trump heritage 2.	
	Jan 03 2021 09:41 PM	Eliminate low employment, high area retail like	n/a
279	Jan 03 2021 09:40 PM	Consideration on equity (racial, social class) is lacking	n/a
		I think the objectives of the study are far to wide	
		ranging. There are way too many elements being	
		rushed into this study. This survey itself is confusing.	
280	Jan 03 2021 09:28 PM	Does the building shown in objective comply to the	n/a
281	Jan 03 2021 09:21 PM	Remove all the bike lanes. Bicycles should not be	n/a
282	Jan 03 2021 08:46 PM	Allow better traffic flow so vehicles are not congested	n/a
283	Jan 03 2021 08:33 PM	M17000952ccessibilty for autos to travel and parking.	n/a
		The planning study should specifically consider ways	
		to support economic devlopment (businesses, jobs,	
		and new housing) in the study area. The study area	
284	Jan 03 2021 08:28 PM	should also include the many TPA parking lots along	n/a
		Stronger focus on bringing more green space and	
285	Jan 03 2021 08:19 PM	more pedestrian friendly sidewalks along the whole	n/a
286	Jan 03 2021 08:11 PM	cancel project	n/a
287	Jan 03 2021 08:05 PM	Reduce congestion pollution.	n/a
		Design is important and maintenance of character -	
288	Jan 03 2021 07:55 PM	larger one colour signage - ie Shoppers and TD -	n/a
289	Jan 03 2021 07:44 PM	Impact of traffic on side streets during rush hours	n/a
290	Jan 03 2021 01:54 PM	Not allow buildings on the Danforth that are four	n/a
	Jan 03 2021 01:31 PM	Negative impact of increased density	n/a
292	Jan 03 2021 11:45 AM	Patios all year	n/a
		I would like to see low rise condos that have main	
293	Jan 03 2021 05:16 AM	level retail m/restaurants etc added to the	n/a
		Fine Grain Retail has to be top of mind. We can not	
294	Jan 02 2021 11:57 PM	risk losing 3 or 4 small shops for a single big box	n/a
	Jan 02 2021 11:49 PM	Integrate this initiative with city-wide transportation	n/a
		Conscious efforts towards traffic reduction and	
296	Jan 02 2021 11:37 PM	reducing use of single occupancy motor vehicles	n/a
200	2 2	Tailor or add to the objectives something recognizing	. ,, =
297	Jan 02 2021 10:41 PM	cultural vibrancy of the area eg Greektown as well as	n/a
		1	, -4

Respondents  298 Jan 02 2021 10:40 PM 299 Jan 02 2021 10:31 PM 300 Jan 02 2021 08:58 PM Add affordable housing. 301 Jan 02 2021 08:41 PM 302 Jan 02 2021 08:03 PM 303 Jan 02 2021 08:03 PM 304 Jan 02 2021 08:03 PM 305 Jan 02 2021 07:30 PM 306 Jan 02 2021 03:33 PM 307 Jan 02 2021 03:33 PM 308 Jan 02 2021 03:02 PM 309 Jan 02 2021 10:23 AM 309 Jan 01 2021 11:03 PM 309 Jan 02 2021 11:03 PM 309 Jan 01 2021 11:03 PM 309 Jan 02 2021 11:03 PM 309 Jan 01 2021 11:03 PM 309 Jan 02 2021 11:03 PM 309 Jan 01 2021 11:03 PM 300 Jan 02 2021 11:03 PM 300 Jan 02 2021 11:03 PM 300 Jan 01 2021 11:03 PM 300 Jan 02 2021 08:41 PM 300 Jan 0	n/a n/a n/a n/a n/a n/a n/a
300 Jan 02 2021 10:31 PM Mobility inclusivity for all (wheelchairs, elderly, n/a No BIKE lanes horrible idea especially on the danforth it's so unsafe and I ride a bike and now avoid the n/a 302 Jan 02 2021 08:03 PM Traffic congestion.  Continue to plan for, build and maintain a safe transportation infrastructure for all modes of transportation. Support increasing bicycling / self-find ways to support small businesses recently affected by Covid by offering short term leases at n/a 1 object to the 8-9 story guideline for new n/a To not develop in such a way that forces current businesses and owners out of the area 1 think the sustainability and resiliency "lens" should be replaced with clear targets and accountability / reporting measures. I would like to see this ride n/a Remove bike lanes too dangerous for a street that has had a subway for decades, it is severely lacking in density. The fact that most structures are 1-2 stories is too little. Most should be n/a Maybe this is part of #2, but restrictions around the size and height of new buildings and the number of new condos to ensure that the neighbourhood is not	n/a n/a n/a n/a n/a n/a n/a
300 Jan 02 2021 08:58 PM Mobility inclusivity for all (wheelchairs, elderly, No BIKE lanes horrible idea especially on the danforth it's so unsafe and I ride a bike and now avoid the n/a 302 Jan 02 2021 08:03 PM Traffic congestion. Ontinue to plan for, build and maintain a safe transportation infrastructure for all modes of transportation. Support increasing bicycling / self-Find ways to support small businesses recently affected by Covid by offering short term leases at n/a 305 Jan 02 2021 03:33 PM I object to the 8-9 story guideline for new n/a To not develop in such a way that forces current businesses and owners out of the area I think the sustainability and resiliency "lens" should be replaced with clear targets and accountability / reporting measures. I would like to see this ride n/a 308 Jan 02 2021 10:23 AM Remove bike lanes too dangerous n/a For a street that has had a subway for decades, it is severely lacking in density. The fact that most structures are 1-2 stories is too little. Most should be Maybe this is part of #2, but restrictions around the size and height of new buildings and the number of new condos to ensure that the neighbourhood is not	n/a n/a n/a n/a n/a n/a
301 Jan 02 2021 08:41 PM it's so unsafe and I ride a bike and now avoid the n/a 302 Jan 02 2021 08:03 PM Traffic congestion.  Continue to plan for, build and maintain a safe transportation infrastructure for all modes of transportation. Support increasing bicycling / self-find ways to support small businesses recently affected by Covid by offering short term leases at n/a 305 Jan 02 2021 03:03 PM I object to the 8-9 story guideline for new n/a To not develop in such a way that forces current businesses and owners out of the area I think the sustainability and resiliency "lens" should be replaced with clear targets and accountability / reporting measures. I would like to see this ride n/a Remove bike lanes too dangerous For a street that has had a subway for decades, it is severely lacking in density. The fact that most structures are 1-2 stories is too little. Most should be Maybe this is part of #2, but restrictions around the size and height of new buildings and the number of new condos to ensure that the neighbourhood is not	n/a n/a n/a n/a n/a
301 Jan 02 2021 08:41 PM 302 Jan 02 2021 08:03 PM Traffic congestion.  Continue to plan for, build and maintain a safe transportation infrastructure for all modes of transportation. Support small businesses recently affected by Covid by offering short term leases at n/a To not develop in such a way that forces current businesses and owners out of the area I think the sustainability and resiliency "lens" should be replaced with clear targets and accountability / reporting measures. I would like to see this ride  308 Jan 02 2021 10:23 AM Remove bike lanes too dangerous For a street that has had a subway for decades, it is severely lacking in density. The fact that most size and height of new buildings and the number of new condos to ensure that the neighbourhood is not	n/a n/a n/a n/a n/a
Continue to plan for, build and maintain a safe transportation infrastructure for all modes of transportation. Support increasing bicycling / self-ind ways to support small businesses recently affected by Covid by offering short term leases at n/a Jan 02 2021 03:33 PM I object to the 8-9 story guideline for new n/a To not develop in such a way that forces current businesses and owners out of the area I think the sustainability and resiliency "lens" should be replaced with clear targets and accountability / reporting measures. I would like to see this ride n/a Remove bike lanes too dangerous n/a For a street that has had a subway for decades, it is severely lacking in density. The fact that most structures are 1-2 stories is too little. Most should be n/a Maybe this is part of #2, but restrictions around the size and height of new buildings and the number of new condos to ensure that the neighbourhood is not	n/a n/a n/a n/a
transportation infrastructure for all modes of transportation. Support increasing bicycling / self-ind ways to support small businesses recently affected by Covid by offering short term leases at n/a 305 Jan 02 2021 03:33 PM I object to the 8-9 story guideline for new n/a To not develop in such a way that forces current businesses and owners out of the area n/a I think the sustainability and resiliency "lens" should be replaced with clear targets and accountability / reporting measures. I would like to see this ride n/a Remove bike lanes too dangerous n/a For a street that has had a subway for decades, it is severely lacking in density. The fact that most structures are 1-2 stories is too little. Most should be n/a Maybe this is part of #2, but restrictions around the size and height of new buildings and the number of new condos to ensure that the neighbourhood is not	n/a n/a n/a n/a
transportation. Support increasing bicycling / self- Find ways to support small businesses recently affected by Covid by offering short term leases at n/a Jan 02 2021 03:33 PM I object to the 8-9 story guideline for new n/a To not develop in such a way that forces current businesses and owners out of the area n/a I think the sustainability and resiliency "lens" should be replaced with clear targets and accountability / reporting measures. I would like to see this ride n/a Remove bike lanes too dangerous n/a Jan 02 2021 10:23 AM Remove bike lanes too dangerous n/a For a street that has had a subway for decades, it is severely lacking in density. The fact that most structures are 1-2 stories is too little. Most should be n/a Maybe this is part of #2, but restrictions around the size and height of new buildings and the number of new condos to ensure that the neighbourhood is not	n/a n/a n/a n/a
Find ways to support small businesses recently affected by Covid by offering short term leases at n/a 305 Jan 02 2021 03:33 PM I object to the 8-9 story guideline for new n/a To not develop in such a way that forces current businesses and owners out of the area n/a I think the sustainability and resiliency "lens" should be replaced with clear targets and accountability / reporting measures. I would like to see this ride n/a Same Same Same Same Same Same Same Sam	n/a n/a n/a n/a
304 Jan 02 2021 07:30 PM affected by Covid by offering short term leases at n/a 305 Jan 02 2021 03:33 PM I object to the 8-9 story guideline for new To not develop in such a way that forces current businesses and owners out of the area I think the sustainability and resiliency "lens" should be replaced with clear targets and accountability / reporting measures. I would like to see this ride n/a 308 Jan 02 2021 10:23 AM Remove bike lanes too dangerous For a street that has had a subway for decades, it is severely lacking in density. The fact that most structures are 1-2 stories is too little. Most should be Maybe this is part of #2, but restrictions around the size and height of new buildings and the number of new condos to ensure that the neighbourhood is not	n/a n/a n/a
Jan 02 2021 03:33 PM I object to the 8-9 story guideline for new To not develop in such a way that forces current businesses and owners out of the area I think the sustainability and resiliency "lens" should be replaced with clear targets and accountability / reporting measures. I would like to see this ride  Jan 02 2021 12:50 PM Remove bike lanes too dangerous For a street that has had a subway for decades, it is severely lacking in density. The fact that most structures are 1-2 stories is too little. Most should be Maybe this is part of #2, but restrictions around the size and height of new buildings and the number of new condos to ensure that the neighbourhood is not	n/a n/a n/a
To not develop in such a way that forces current businesses and owners out of the area I think the sustainability and resiliency "lens" should be replaced with clear targets and accountability / reporting measures. I would like to see this ride I n/a Remove bike lanes too dangerous I would like to see this ride I n/a Remove bike lanes too dangerous I n/a For a street that has had a subway for decades, it is severely lacking in density. The fact that most structures are 1-2 stories is too little. Most should be I n/a Maybe this is part of #2, but restrictions around the size and height of new buildings and the number of new condos to ensure that the neighbourhood is not	n/a n/a
Jan 02 2021 03:02 PM businesses and owners out of the area n/a  I think the sustainability and resiliency "lens" should be replaced with clear targets and accountability / reporting measures. I would like to see this ride n/a  Jan 02 2021 10:23 AM Remove bike lanes too dangerous n/a  For a street that has had a subway for decades, it is severely lacking in density. The fact that most structures are 1-2 stories is too little. Most should be n/a  Maybe this is part of #2, but restrictions around the size and height of new buildings and the number of new condos to ensure that the neighbourhood is not	n/a
I think the sustainability and resiliency "lens" should be replaced with clear targets and accountability / reporting measures. I would like to see this ride n/a  308 Jan 02 2021 10:23 AM Remove bike lanes too dangerous n/a  For a street that has had a subway for decades, it is severely lacking in density. The fact that most structures are 1-2 stories is too little. Most should be n/a  Maybe this is part of #2, but restrictions around the size and height of new buildings and the number of new condos to ensure that the neighbourhood is not	n/a
replaced with clear targets and accountability / reporting measures. I would like to see this ride n/a 308 Jan 02 2021 10:23 AM Remove bike lanes too dangerous For a street that has had a subway for decades, it is severely lacking in density. The fact that most structures are 1-2 stories is too little. Most should be Maybe this is part of #2, but restrictions around the size and height of new buildings and the number of new condos to ensure that the neighbourhood is not	
307 Jan 02 2021 12:50 PM reporting measures. I would like to see this ride n/a 308 Jan 02 2021 10:23 AM Remove bike lanes too dangerous n/a For a street that has had a subway for decades, it is severely lacking in density. The fact that most structures are 1-2 stories is too little. Most should be n/a Maybe this is part of #2, but restrictions around the size and height of new buildings and the number of new condos to ensure that the neighbourhood is not	
308 Jan 02 2021 10:23 AM Remove bike lanes too dangerous n/a  For a street that has had a subway for decades, it is severely lacking in density. The fact that most structures are 1-2 stories is too little. Most should be n/a  Maybe this is part of #2, but restrictions around the size and height of new buildings and the number of new condos to ensure that the neighbourhood is not	
For a street that has had a subway for decades, it is severely lacking in density. The fact that most structures are 1-2 stories is too little. Most should be Maybe this is part of #2, but restrictions around the size and height of new buildings and the number of new condos to ensure that the neighbourhood is not	n/a
severely lacking in density. The fact that most structures are 1-2 stories is too little. Most should be n/a  Maybe this is part of #2, but restrictions around the size and height of new buildings and the number of new condos to ensure that the neighbourhood is not	
309 Jan 01 2021 11:03 PM structures are 1-2 stories is too little. Most should be Maybe this is part of #2, but restrictions around the size and height of new buildings and the number of new condos to ensure that the neighbourhood is not	
Maybe this is part of #2, but restrictions around the size and height of new buildings and the number of new condos to ensure that the neighbourhood is not	
size and height of new buildings and the number of new condos to ensure that the neighbourhood is not	ı/a
new condos to ensure that the neighbourhood is not	
· ·	
Taken over a trink what happened to youde and	
Eglinton is unfortunate. I would prefer buildings be	10
310 Jan 01 2021 03:15 PM kept low along Danforth to allow for sun/light, n/a	1/a
Improve pedestrian experience. Improve visual aesthetics of some stores that look decrepit.	10
311 Jan 01 2021 11:50 AM aesthetics of some stores that look decrepit. n/a Increase non vehicular traffic (pedestrians, cyclists)	ı/a
<b>312</b> Jan 01 2021 11:43 AM and improve walkability score of neighbourhood.	10
313 Jan 01 2021 11:43 AM Getting business in the closed and run down buildings n/a	
314 Dec 31 2020 04:34 PM Consider transit / traffic needs that come along with n/a	
What happens on weekends when there are subway	ı, a
shut down on the blood danforth line and shuttle	
315 Dec 31 2020 02:40 PM buses are used along the danforth. Doesn't that n/a	ı/a
although mentioned obliquely: better management of	.,
empty/vacant storefronts. this is becoming a larger	
problem by day. secondly, though safety is mentioned	
earler, intersections such as Greenwood/Danforth are	
a bane to the area. It's so, so dangerous for	
316 Dec 31 2020 02:26 PM pedestrians, and not so fun for driving, either. It is a	ı/a
Employ strategies to relieve stress on services	
317 Dec 31 2020 12:50 PM infrastructure: water, sewers, transit, hydro n/a	ı/a

Respondents	Response Date	Yes (please specify)	Tags
		Ensure all opportunities for future investment to	- 5
		support growth are with ethical, community-minded	
		partners, ideally NFPs and most certainly not the	
		typical developers pillaging the rest of Toronto. I would	
318	Dec 31 2020 11:51 AM	also like to see "key heritage elements" more broadly	n/a
010	D00 01 2020 11.017 (W)	lack of sunlight and additional wind tunnels from	11,74
319	Dec 31 2020 11:19 AM	condo towers as well as adding more retail that only	n/a
		Danforth can and should support more density. The	
		challenge is how to create a economic model that both	
		supports redevelopment and maintains local business	
		and vibrancy. It requires strategies that comes before	
320	Dec 31 2020 10:39 AM	urban design guidelines. Jumping straight into urban	n/a
321	Dec 31 2020 10:11 AM	Safety and security	n/a
322	Dec 30 2020 10:09 PM	Ensure store fronts are rented.	n/a
323	Dec 30 2020 08:34 PM	There's nothing about building community	n/a
324	Dec 30 2020 06:14 PM	highlight the cultural diversity of the Danforth	n/a
		Avoid suburban mall type box stores like the Shoppers	
		Drug Mart and the LCBO at Ellerbeck and the	
		Danforth. Should be mixed use e.g. these uses OK	
325	Dec 30 2020 05:52 PM	but would have been better with the street level floor	n/a
326	Dec 30 2020 05:35 PM	police the bike lane usage and parking infractions;	n/a
		the sun in the southern hemisphere keeps the	
327	Dec 30 2020 05:24 PM	Danforth warm don't build up south side off road	n/a
		Mid rise development feasibility study. Just because it	
		can be zoned doesn't mean that it is profitable to build.	
		The Danforth has a much greater capacity for	
		development yet for some reason developers have not	
328	Dec 30 2020 04:40 PM	done much with it. Why? Objectives that include	n/a
	Dec 30 2020 04:25 PM	Expanding to Vic Park	n/a
		I am not sure what #7 encompaasses, but should	
		include measures that encourage cycling, car sharing	
330	Dec 30 2020 04:13 PM	and electric vehicules. Also green roofs, solar panels,	n/a
		Focus extra attention on Danforth between Donlands	
331	Dec 30 2020 04:04 PM	and Greenwood. It needs more attractive features.	n/a
	Dec 30 2020 02:21 PM		n/a
		limit building height on the south side to 3 floors and 5	
333	Dec 30 2020 01:23 PM	floors on the north.(If the sun is blocked it will ruin the	n/a
		Focus on encouraging a variety of businesses	
		(avoiding too many of the same types of businesses	
334	Dec 30 2020 12:55 PM	in the same general area). Also encourage more mid-	n/a
335	Dec 30 2020 11:44 AM	Quality of life and experience of individuals living in	n/a
336	Dec 30 2020 11:42 AM		n/a
		More emphasis needs to be placed on new deeply	
		affordable housing. This city is experiencing an utter	
337	Dec 30 2020 10:59 AM	, ,	n/a
		The Danforth is a main automobile artery. Anything	
338	Dec 29 2020 09:53 PM	that restricts that or reduces the number of parking	n/a
		lower heights on buildings. more places to park.	n/a

Respondents	Response Date	Yes (please specify)	Tags
	Dec 29 2020 04:40 PM	Support racialized and Indigenous people thrive	n/a
	Dec 29 2020 03:49 PM	resident consensus	n/a
J <del>-</del> 1	Dec 29 2020 03.43 1 W	Much greater emphasis on affordable housing for	II/a
3/12	Dec 29 2020 01:06 PM	lower-income citizens who do not qualify for public	n/a
J42	Dec 29 2020 01.00 FW	Densification as a feature rather than a big; it's	11/a
		patently nuts that most of Bloor/Danforth — one of two	
		damn subway lines in the entire city — is mostly lined	
		with two-storey buildings. Planning also needs to drop	
2/2	Dec 29 2020 12:02 PM	its obsession with angular planes; it's time to stop	n/a
343	Dec 29 2020 12.02 F W	Please ensure the long term plan incorporates	11/a
244	Dec 29 2020 11:38 AM	adequate education/schools planning.	n/a
	Dec 29 2020 11:38 AM	Economical development of affordable housing	n/a
	Dec 29 2020 10:06 AM	Densification	n/a
340	Dec 29 2020 10.00 AW	Bicycle parking rings at various locations especially	II/a
247	Dec 29 2020 09:54 AM	near restaurants/bars so cyclists can safely and	n/a
347	Dec 29 2020 09.04 AIVI	consider sustainable modes of trasnportation and	11/4
2/0	Dec 29 2020 09:29 AM	·	n/a
340	Dec 23 2020 03.23 AIVI	access to outdoor expereinces (eg dining)  More development needed at major intersections.	11/a
3/10	Dec 29 2020 09:23 AM	Subway stations should not be surrounded by single	n/a
	Dec 28 2020 07:36 PM	Include Indigenous elements (e.g., for objective #3)	n/a
350	Dec 20 2020 07.30 FW	Specifically naming 1) support for biodiversity in the	II/a
251	Dec 28 2020 12:10 PM	neighbourhood, 2) support for urban agriculture and	n/a
331	Dec 20 2020 12.10 PW	Ensure there is enough capacity (e.g. utilities and	II/a
252	Dec 27 2020 12:13 DM	other infrastructure) to support the increase in	n/a
352	Dec 27 2020 12.13 FW	Safety for ages 8-80. Mental health (able to get	II/a
252	Dec 27 2020 11:49 AM	` ` `	n/a
	Dec 24 2020 03:37 PM	Beautification of the corridor, along with public art	n/a
334	Dec 24 2020 03.37 F W	Preserve the 'gritty' nature of the neighbourhood,	11/a
		especially as you travel further east. My concern is	
		that new buildings will have higher rent and only	
355	Dec 24 2020 12:40 PM		n/a
333	Dec 24 2020 12.40 FW	Ensure new/enhanced developments are supported	II/a
356	Dec 24 2020 12:39 PM	with investments in transportation	n/a
	Dec 21 2020 10:28 AM	·	n/a
	Dec 20 2020 08:16 PM	The neighborhood residents' livability.	n/a
000	DC0 20 2020 00.101 W	Ensure that local businesses can be supported and	II/G
		sustained / ensure that affordable and accessible	
		housing is integrated into the community (including	
359	Dec 19 2020 02:23 PM	harm reduction practice), without alienating or	n/a
	Dec 19 2020 09:34 AM	Incorporate opportunities for activities such as	n/a
	Dec 17 2020 06:48 PM	More art! This city is ugly, and we can do better. We	n/a
	Dec 16 2020 08:41 PM	need tools to maintain affordability. upzoning will raise	n/a
	Dec 15 2020 09:53 PM		n/a
	_ 30 .0 _020 00.00 F W	Keep the streetscape low-rise and friendly. We have	.,,
364	Dec 15 2020 11:36 AM		n/a
	_ 30 10 L0L0 11.00 / (W)	if not included elsewhere - ensure environmental	, u
365	Dec 14 2020 11:05 PM	quality - noise level, air quality, good lighting	n/a
000	230 11 2020 11.00 1 W	yaani, moo loroi, ali qaaliiy, good lightiilig	7 I, G

Respondents	Response Date	Yes (please specify)	Tags
		There should be an explicit equity lens added as an	- <b>J</b>
		objective. This area of the city is becoming	
366	Dec 13 2020 09:52 PM	unaffordable for a diverse community and multi-	n/a
		We need to do something about rent hike prices with	.,,
		landlords that have been here for many many years -	
367	Dec 13 2020 09:12 PM	, , ,	n/a
	Dec 13 2020 08:08 PM	•	n/a
	Dec 13 2020 03:21 PM		n/a
	D00 10 2020 00.211 W	Integration with the surrounding area /	III/G
370	Dec 13 2020 01:40 PM	neighbourhoods and Integration with the area-wide	n/a
	Dec 13 2020 03:24 AM	survival of small commercial retailers	n/a
	Dec 12 2020 09:40 PM	Ensure public transit is considered. Without	n/a
OI Z	DCC 12 2020 00.40 1 W	Make sure that, once adopted, they are actually	II/G
373	Dec 12 2020 09:15 PM	implemented! Our 'plans' seem to be often ignored.	n/a
373	D 0 1 2 20 20 00. 10 1 W	Garden Suite opportunities for increased	11/4
374	Dec 12 2020 07:02 PM	intensification in the Danforth Village area	n/a
3/4	D 30 12 2020 01.02 1 W	Yes, absolutely. there really needs to be ways to	11/4
		dampen down the substancial noise on the Danforth. it	
		can be appalling sometimes. I know this isn't easy but	
		I know it can be done using built environment and	
		natural green plants ETc. to quietdown the space.	
		The City has done some ingenious things to creat	
		quiet spaces. This is not only good for those of us	
		who need less noise to stay oriented but also so that	
375	Dec 12 2020 03:31 PM	the noise doesn't take away from all the money, time	n/a
	Dec 12 2020 03:31 PM	Local/Main Street economic lens	n/a
		Always retail at ground level of any residential lowrise	n/a
	Dec 12 2020 01:47 PM		n/a
	Dec 12 2020 01:31 PM	Traffic flow. Danforth is a major automobile route	n/a
0.0	D00 12 2020 01:011 W	Limit the amount of new developments in the area.	11/4
380	Dec 12 2020 12:54 PM	Put stronger emphasis on affordable housing.	n/a
	D 00 12 2020 12:011 III	Telephone or online ordering from local places.	11704
381	Dec 12 2020 10:42 AM	They'll suffer otherwise and not be there for us when	n/a
		PROTECT HISTORICAL/HERITAGE ELEMENTS,	.,,
382	Dec 12 2020 09:58 AM	NOT JUST INCORPORATE. IDENTIFY AND HOLD	n/a
		Affordable housing needs to be addressed, especially	
383	Dec 12 2020 09:14 AM	for seniors who don't need care.	n/a
		many more trees and break up all that cement so they	
384	Dec 12 2020 09:03 AM	can thrive, make it safer for cyclist and outdoor patios	n/a
		Consider the effects of e-commerce growth during	,
		and post pandemic and how these behavioural	
385	Dec 12 2020 08:53 AM	changes may influence Future planning decisions as	n/a
	Dec 12 2020 08:06 AM	Keeping existing community interests at forefront of	n/a
	Dec 12 2020 07:18 AM	Height, low income housing needed, build not too	n/a
30,	2 O	I think Toronto city planners should have fought	. , =
388	Dec 12 2020 06:39 AM	harder to preserve our historic buildings instead of	n/a
300	2 0 12 2020 00.00 / (IVI	inal asi is processo sai motorio ballalingo motoda of	, u

Respondents	Response Date	Yes (please specify)	Tags
		I'm sure it's in there, but maintaining the feel and	3
		vibrancy of the street, including sunlight. This may	
389	Dec 12 2020 05:12 AM	mean allowing higher buildings on the north side of	n/a
		I am concerned about increased traffic on Broadview	
		Ave and the Broadview Ave plan . These two plans	
		need to be integrated. Also, public transportation must	
		be increased. Streets such as Broadview, Pape,	
		Donlands and Greenwood are not wide enough to	
		support increased traffic. There are bottlenecks on	
		east-west streets including Mortimer because the	
		corner at Broadview and Pottery Road was not	
		planned for density. Pottery Road was poorly planned	
		and engineered. Gerrard Street is also narrow, yet	
390	Dec 11 2020 10:34 PM	another main east-west road which has bottlenecks.	n/a
		No more condos. Sustainable building. That is if you	
		put up a condo or town house all work must be	
		completed with the purchased property. It must be	
		legislated that any new developments include 10%	
004	D 44 0000 00 47 DM	funding to low price housing. This should apply to all	,
391	Dec 11 2020 09:47 PM	developments more than 3 floors. Stop the parkettes.	n/a
202	Dog 11 2020 00:16 DM	we need an alternative to "growth" in carrying out this	n/o
392	Dec 11 2020 09:16 PM	study. More housing, more people, more cars is not in There should be a focus on small businesses and	n/a
303	Dec 11 2020 09:10 PM		n/a
393	DCC 11 2020 03.10 1 W	Strong bylaws that are followed. This is not a Toronto	II/a
		thing!!! Holding builders to accountability is not	
		Toronto's forte. Our historical society is in a shambles	
		and not followed or supported by the city. The	
		population is leaving the city, condo's are empty!! City	
		promises are not kept. Look at the promise that	
394	Dec 11 2020 08:32 PM	remains unkept for the beautiful boulevard on Queen	n/a
395	Dec 11 2020 08:27 PM	Higher density needed in the area	n/a
	Dec 11 2020 08:17 PM	reduce high density and tall buildings	n/a
397	Dec 11 2020 08:14 PM	,	n/a
		Find a legal means to prevent the self-elected	
		residents' associations from blocking even modest	
398	Dec 11 2020 05:40 PM	projects that intensify a main street. Cf the recent	n/a
	D 44 0000 00 00 DN4	Ensure variety of retail, including maintaining the	,
	Dec 11 2020 03:36 PM	current preponderance of independent retail and	n/a
	Dec 10 2020 10:01 PM	support for low income housing. As much greenspace	n/a
401	Dec 10 2020 05:36 PM	Restaurant support	n/a
		Overall height of mid-rise needs to be lower in this particular area because the commercial lots on the	
		Danforth aren't deep enough for the angle of plane to	
<b>4</b> ∩2	Dec 10 2020 04:31 PM	provide the right amount of light and privacy for the	n/a
	Dec 10 2020 04:31 PM		n/a
703	DGG 10 2020 00.10 1 W	improve the local retail coording and maintain traffic	11/4

Respondents	Response Date	Yes (please specify)	Tags
		I think the city needs to focus on physical health and	<u>-</u>
		activity, particularly for youth, but, adults and seniors	
		as well. I think the city needs to increase dramatically,	
		the number of team and individual sports venues	
404	Dec 10 2020 01:15 PM	available (arenas, ball diamonds, soccer fields,	n/a
	D00 10 2020 01.10 1 W	#2 too high, blocks viewing, creates early shade.	i i, G
405	Dec 10 2020 10:32 AM	changes continuity by creating what appears to be	n/a
400	D00 10 2020 10.02 7 ((V)	May be too specific but maintain or increase	II/ G
406	Dec 10 2020 09:44 AM	,	n/a
400	D00 10 2020 00.11 7 ((V)	More control of street frontage in new developments	II/ G
407	Dec 10 2020 09:24 AM	to maintain character of neighbourhood	n/a
	Dec 09 2020 06:14 PM	Support and promotes local, independent small and	n/a
	Dec 09 2020 05:52 PM		n/a
403	Dec 09 2020 00.32 1 W	create a space both indoor and outdoor where	II/a
410	Dec 09 2020 04:38 PM	everyone in the community can appreciate Danforth a	n/a
410	Dec 09 2020 04.30 F W	I think all new commercial buildings should incorporate	II/a
		housing above street level. I.e., no large-but-one-floor	
444	Dec 09 2020 11:13 AM		n/a
411	Dec 09 2020 11.13 AW	0 ( ) ,	II/a
		Ensure there is lots public space that is not controlled	
440	Doo 00 2020 02:40 AM	by a corporation. Ensure access to essential services	m/a
412	Dec 09 2020 03:19 AM		n/a
440	D 00 0000 40 07 DM	Ensure that any plans do not significantly change the	/ -
413	Dec 08 2020 10:27 PM	. , , , , , , , , , , , , , , , , , , ,	n/a
44.4	D 00 0000 00 00 DM	Security of the neighborhood (it is family friendly now,	,
414	Dec 08 2020 09:00 PM	but crime seems to be rising)	n/a
	D 00 0000 00 55 D14	Re Number 3, partner with Indigenous community	,
	Dec 08 2020 08:55 PM		n/a
	Dec 08 2020 07:39 PM	revisiting school district boundaries	n/a
417	Dec 08 2020 06:40 PM	Traffic - its a MAJOR west east street	n/a
		Why are we constantly trying to squeeze more people	
418	Dec 08 2020 03:36 PM	into limited space and infrastructure?	n/a
		Added density on Danforth to support a	
		walkable/dense community. As it is right now, the area	
419	Dec 08 2020 03:31 PM	and surroundings are very unaffordable and with no	n/a
		I am concerned about developments like the ones	
		proposed for the Main to Victoria Park stretch on	
		Danforth. I understand and support the need to	
		develop and improve this stretch of Danforth, but it	
420	Dec 08 2020 01:41 PM	needs to be less intensified. The proposed plans for	n/a
		increase density substantially greater than a mid rise	
421	Dec 08 2020 10:57 AM	form within a particular distance to the subway station	n/a
422	Dec 08 2020 10:57 AM	Make Danforth SAFER!	n/a
423	Dec 08 2020 01:40 AM	Preserve the character of the neighbourhood above	n/a
424	Dec 07 2020 08:27 PM	accommodation of older people	n/a
		Making it easier for local business to thrive, denying	
425	Dec 07 2020 07:52 PM	applications from chains that ruin the uniqueness	n/a
400	Dec 07 2020 07:49 PM	Kids, people with disabilities and seniors perspective	n/a

Respondents Re	esponse Date	Yes (please specify)	Tags
rtoopondonto	ooponoo Bato	more parks for children and families; more culturally	rugo
427 D	ec 07 2020 04:57 PM	diverse shops and offerings	n/a
421 00	CC 07 2020 04.37 1 W	Increase housing density (especially 3 bedroom	11/4
428 D	ec 07 2020 04:56 PM	residences) to make it more affordable for families to	n/a
	ec 07 2020 02:17 PM	increased tree canopy cover and green space.	n/a
<b>423</b> DO	CO 01 2020 02.11 1 W	not only consider and assess demographics, etc., but	11/4
		to prioritize the ability for the Danforth to remain, if not	
<b>430</b> De	ec 07 2020 01:58 PM	grow, as a mixed income and otherwise diverse	n/a
		Local businesses are a key aspect of this community.	n/a
401 00	00 01 2020 01.00 1 W	Enhance and expand use of public spaces (ie. parks,	11/4
432 De	ec 07 2020 12:03 PM	benches to sit down, cycling, etc.)	n/a
<b>402</b> D.	00 07 2020 12.00 1 W	integration of future Pape Stn as a major tranist node	11/4
433 De	ec 07 2020 11:22 AM	for pedestirans and cyclists	n/a
	ec 07 2020 11:16 AM	Improvements to transportation corridormobility	n/a
1010	00 07 2020 11.10 7 W	Integrate short term parking and long term parking (for	11/4
		cars and bikes) in new builds to allow for fewer cars	
<b>435</b> De	ec 07 2020 10:48 AM	on the main and side streets whether they are	n/a
100 50	00 01 2020 10:10 7 HVI	Ensure that no residents are forced out of the	11/4
<b>436</b> De	ec 07 2020 10:29 AM	neighbourhood due to gentrification	n/a
	00 01 2020 10.20 7 HW	Is there room to add more poverty fighting element's?	, 4
<b>437</b> De	ec 07 2020 10:28 AM	I don't want to beautify ans make it more unaffordable	n/a
101 50	00 01 2020 10.20 7 HVI	Furthering the Danforth neighborhood as a model "15	11/4
		min" neighborhood with mixed commercial, below	
		market rental opportunities and rental specific housing	
<b>438</b> De	ec 07 2020 10:09 AM	- as the people who work in the neighborhood should	n/a
	ec 07 2020 09:06 AM	something re" public gardens, growing food, food	n/a
	ec 07 2020 07:43 AM	Traffic flow	n/a
		Make females and transgender people feel more safe.	
<b>441</b> De	ec 06 2020 09:59 PM	Make BIPOC people feel more included.	n/a
<b>442</b> De	ec 06 2020 09:44 PM	No high rise condos	n/a
443 De	ec 06 2020 05:53 PM	Look at urban farms/gardens as a way to address	n/a
		Quality of life for current residents	n/a
		The location of these developments plays an	
		important factor. Please consider putting more	
<b>445</b> De	ec 06 2020 02:50 PM	attention to the Donlands to Victoria park area. This	n/a
		How certain stretches get more attention than others:	
		throughways vs. anchor areas. This is a big factor, as	
		some less desirable areas like Donlands to Victoria	
		park never get the attention they deserve as more	
		time is spent on improving already thriving anchor	
<b>446</b> De	ec 06 2020 02:49 PM	areas. The stretch between Donlands and Victoria	n/a
		Something to do on how to help small businesses	
		owners survive the increase in rent. Stores and restos	
<b>447</b> De	ec 06 2020 02:05 PM	keep on closing because they can't afford rent, and	n/a
		Identify areas which can be given back to Indigenous	
448 04	ec 06 2020 02:05 PM	communities from whom this land was stolen by the	n/a

Respondents	Response Date	Yes (please specify)	Tags
		What is covered in the objectives is necessary, but	
		insufficient. Where is the connection into mass transit	
		and transportation planning, and other infrastructure	
		elements? Or do we want to repeat the "surprise" of	
		Liberty Village, where "suddenly" the transit system	
		had to deal with vastly increased ridership (because	
449	Dec 06 2020 01:55 PM	the transit planning process and the city development	n/a
		ECONOMIC IMPACTS FROM INCREASED	,
		DENSITYBUSINESSES MORE VIABLE DUE TO	
		INCREASED FOOT TRAFFIC. POSITIVE IMPACT	
450	Dec 06 2020 01:38 PM	ON TRANSIT SYSTEM DUE TO INCREASED	n/a
	Dec 06 2020 01:37 PM	Encourage "missing middle" housing development	n/a
701	DCC 00 2020 01.07 1 W	avoid tower buildings that block sunlight and inhibit	11/a
452	Dec 06 2020 01:23 PM	greening. ensure reduction of automobile use.	n/a
732	Dec 00 2020 01.231 W	Consider repurposing parallel side streets. Sammon	II/a
<i>1</i> 52	Doc 06 2020 01:20 PM	Ave for instance has little traffic ever.	n/a
		Elevator and/or underground parking	n/a
404	Dec 00 2020 12.34 FW	·	II/a
AEE	Dec 06 2020 12:19 PM	Maintaining the general enjoyment of the adjacent properties where any new construction is proposed	n/a
450	Dec 06 2020 12:08 PM	1 1 7 7	n/a
457	D 00 0000 40:00 DM	environmental adjustments to absorb the carbon the	/ -
	Dec 06 2020 12:06 PM	, , , , ,	n/a
	Dec 06 2020 12:01 PM	<u> </u>	n/a
459	Dec 06 2020 11:58 AM	U ' '	n/a
400	D 00 0000 44 50 484	Housing options on the Danforth and (gently)	,
	Dec 06 2020 11:53 AM	densifying the adjacent/surrounding residential streets	n/a
461	Dec 06 2020 11:47 AM	, , , , , , , , , , , , , , , , , , , ,	n/a
		Traffic management - improve car driving experience	
-	Dec 06 2020 09:24 AM	and make cyclists follow the law	n/a
463	Dec 06 2020 08:54 AM	Measure the climate impact of the changes	n/a
		Ensure that the Danforth continues to include housing	
		for all income levels including social housing.	n/a
465	Dec 06 2020 08:08 AM		n/a
		•The push by developers 'to increase density'. Am	
		aware that behind this matter there exists a hidden	
		agenda by developers to buy out homeowners of	
		small cottages along Craven Rd. For the purpose of	
		building three-stories high houses (to replace the	
		cottages) on the block (east side) between Dundas	
466	Dec 06 2020 05:52 AM	Street East and Lower Gerrard East going north on	n/a
		Making certain that small businesses - shops and	
467	Dec 06 2020 12:09 AM	restaurants - are given a STRONG focus to assist	n/a
468	Dec 06 2020 12:03 AM	Ensure safety and efficiency of all modes of transit	n/a
		Expanding on the public features, I would like to see	
	D 05 0000 40 04 DM	community as a foregrounded theme	n/a

Respondents	Response Date	Yes (please specify)	Tags
		Restrict height of buildings on Danforth to 4 stories -	J-
		gentle density. Fill the entire Danforth on both sides	
		with 4 story buildings - homes, offices, businesses.	
		Density planning kills in pandemics. Need to reset	
		thinking. High speed internet in all homes and offices.	
470	Dec 05 2020 10:31 PM	Space. Space. We don't wish to be NYC or Hong	n/a
•	200 00 2020 101011 III	Ensure schooling / transit can accommodate. In many	117 G
		new areas there is then an influx of residents which	
471	Dec 05 2020 07:54 PM	creates overcrowding at local schools / on public	n/a
	Dec 05 2020 02:38 PM	Ensure that vacant premises are not just a tax write-	n/a
=	D00 00 2020 02.00 1 W	Analysis of existing businesses/stores and aims for	ıı, u
473	Dec 05 2020 01:33 PM	improvment. For example, why open a shop on the	n/a
470	D00 00 2020 01:00 1 W	Solar powered street lights like they have in Bloor	TI/G
474	Dec 05 2020 01:32 PM	West Village near Jane on Bloor	n/a
	D00 00 2020 01.02 1 W	I worry a lot about the size of the units. Will there be	II/G
		enough larger units for families? What's to stop	
475	Dec 05 2020 12:19 PM	developers from putting up tiny unattractive units such	n/a
	200 00 2020 12:10 1 III	Somehow, figure out how new developments will have	11,7 G
		more neighbourhood character than the past decade's-	
476	Dec 05 2020 12:18 PM	worth of lowest-common-denominator midrise condos	n/a
	D00 00 2020 12.10 1 W	Danforth has a distinct look. As you walk along the	TI/ G
		Danforth, you feel that you are in a Town, not a city.	
		There are very few high rises. This is how it should	
		remain. People that want to live there, come there for	
		that very reason. You can see the sky, when you walk	
477	Dec 05 2020 12:11 PM	along the Danforth. If you want to put high rises, put	n/a
		1. Add a specific objective to address accessibility for	.,
		all, including those with a disabilities. 2. Need to clarify	
		meaning of and what is included in objectives #5. #6,	
		and #7. For example, preservation (no demolition)of	
		heritage/landmark buildings is not the same as	
		"ensure key heritage elements are incorporated" and	
		the words investment" and "growth" need to be	
478	Dec 05 2020 12:11 PM	explained as they suggest that	n/a
		More specifically define "sustainability and resiliency	
		lens". E.g., reaching a goal of carbon neutrality or	
479	Dec 05 2020 11:38 AM	resiliency being both social, environmental and	n/a
480	Dec 05 2020 11:08 AM	revised official plan to support additional density	n/a
		Safety - crime reduction design and development, as	
481	Dec 05 2020 10:58 AM	well as traffic impact, environmental consideration	n/a
482	Dec 05 2020 10:39 AM	addition of open space parkland into development.	n/a
483	Dec 05 2020 10:15 AM		n/a
		Support the existing businesses (ie: local, small,	
484	Dec 05 2020 10:10 AM	cultural, social) to keep the vibe of the area alive	n/a
485	Dec 05 2020 10:02 AM	the objectives of the property owners and businesses	n/a

Respondents	Posnonso Dato	Vas (plassa specify)	Tage
Respondents	Response Date	Yes (please specify)	Tags
		you need community engagement that is transparent,	
		this has been missing thus far. Density, and	
		movement of traffic, the city has not thought of this	
400	Doo 05 2020 00:24 AM	with any building project except to think that ppl will	2/2
486	Dec 05 2020 09:34 AM	take the ttc or bike, both are not reasonable options	n/a
407	Dar 05 0000 00:45 AM	More emphasis on sustainability and putting money in	
487	Dec 05 2020 08:15 AM	people's hands since many are struggling right now	n/a
		A specific obkective around reducing GHG emissions	
400	Dag 05 0000 07:07 AM	and contributing to the city's climate goals is	
	Dec 05 2020 07:37 AM	necessary. The last objective on sustainability does	n/a
489	Dec 05 2020 06:17 AM	Keep neighbourhood "feeling" or atmosphere the	n/a
		Identify and consider impacts to infrastructure to	
400	D 05 0000 00:44 AM	support growth such as traffic impacts, public	
	Dec 05 2020 06:11 AM	transportation, hospitals, community services. Or	n/a
	Dec 05 2020 05:41 AM	traffic volumes and time to travel	n/a
	Dec 05 2020 12:56 AM	Conservation of existing low-density neighborhood	n/a
	Dec 05 2020 12:07 AM	Keep traffic moving.	n/a
	Dec 04 2020 11:30 PM	Perhaps already considered - the development of low	n/a
495	Dec 04 2020 11:28 PM	Get rid of the Honda dealership and car wash	n/a
		Retaining and re-gaining the independent businesses,	
		which are now being lost due to rent increases, and	
		whose spaces are taken by ugly, community-	
		unfriendly chains. The Danforth will no longer draw	
		visitors if there is nothing interesting to visit. In the 20+	
	Dec 04 2020 11:26 PM	years I've lived here it has become less and less	n/a
497	Dec 04 2020 10:28 PM	, 0	n/a
		Some serious emphasis on diversifying the economy.	
400	D 04 0000 00 05 D14	Area needs jobs, reasons for people from across the	,
498	Dec 04 2020 09:25 PM	J	n/a
400	D 04 0000 00 00 D14	Really affordable housing. Not slum high rises, low	,
	Dec 04 2020 09:23 PM	·	n/a
500	Dec 04 2020 09:21 PM	More emphasis on socio-economic diversity and	n/a
	D 04 0000 00 47 514	Affordable housing and community building / support	/ .
	Dec 04 2020 09:17 PM	•	n/a
502	Dec 04 2020 08:58 PM	<u> </u>	n/a
=	D 04 0000 00 45 D14	Consider ways to encourage and support a variety of	,
503	Dec 04 2020 08:45 PM	, 0	n/a
		Consider surrounding built environment to more	
E A 4	D 04 0000 00 40 D14	seamlessly blend in any new developments. Also	- 1s
504	Dec 04 2020 08:42 PM	J , i ,	n/a
		Public ownership of new development. Priority on	
		public housing and legitimately affordable housing, not	
	D 04 0000 00 40 T:	a profit-based "percent of market rate" scheme.	,
	Dec 04 2020 08:40 PM	, , ,	n/a
	Dec 04 2020 08:14 PM	Building height study on Danforth and adjacent streets	n/a
507	Dec 04 2020 08:10 PM	,	n/a
	B 04 0000 00 00 7	Lay by spaces between buildings or developments like	,
508	Dec 04 2020 08:08 PM	the carrot common or Alexander the great corner	n/a

Respondents	Response Date	Yes (please specify)	Tags
		Additional residential development along this corridor	
		until the city has invested in improvements to Line 2.	
		Assuming that we get through Covid and people start	
		to take the TTC again, Line 2 is completely	
		inadequate. People are starting to drive again and	
509	Dec 04 2020 07:49 PM	reducing the number of lanes was very stupid. Not	n/a
		Safety of pedestrians hen crossing on green light	
		when (some) cyclists run the light (as some vehicles	
		do) but the former is more dangerous for pedestrians	
510	Dec 04 2020 07:46 PM	because they do not necessarily consider bike	n/a
	Dec 04 2020 07:41 PM	Equity	n/a
	Dec 04 2020 07:18 PM	safety	n/a
312	DCC 04 2020 07.101 W	No so much an addition, but a clarification on	II/a
<b>5</b> 12	Dec 04 2020 06:59 PM	"enhance the public realm" - what does that mean?	n/a
513	Dec 04 2020 00.38 PM	·	11/4
E4.4	Doc 04 2020 06:57 DM	Cyclists ride too fast for us slower riders and I've seen	n/o
514	Dec 04 2020 06:57 PM	motorcycles periodically . Need enforcement not just	n/a
EAF	Dag 04 0000 00.50 DM	No higher rise and and too much increase of density	
	Dec 04 2020 06:56 PM	of population with no more infrastructure	n/a
	Dec 04 2020 06:44 PM	improve retail signage. Many are too tacky. Have that	n/a
	Dec 04 2020 06:43 PM	more city owned TINY LANEWAY HOUSING projects	n/a
	Dec 04 2020 06:43 PM	Assess and ensure planning design integrates with	n/a
	Dec 04 2020 06:42 PM	Encourage property owners to plant more trees	n/a
	Dec 04 2020 06:34 PM	Support of local businesses	n/a
521	Dec 04 2020 06:32 PM	green building design, affordability, public open space	n/a
		Improve the aesthetics of the street, make it a	
	Dec 04 2020 06:20 PM	beautiful place people want to come to	n/a
	Dec 04 2020 06:19 PM	Limited number of floors	n/a
	Dec 04 2020 06:19 PM	No more condos	n/a
	Dec 04 2020 06:14 PM	Calm traffic, improve pedestrian/cyclist safety/comfort	n/a
	Dec 04 2020 06:11 PM	Availability of non-chain stores on ground floors of	n/a
527	Dec 04 2020 06:09 PM	I'm not clear how bicycles fit into this plan?	n/a
		I would prefer that heritage buildings have strong	
		protections beyond what the panel considers to be	
528	Dec 04 2020 04:59 PM	"key." The small store fronts along danforth is a key	n/a
529	Dec 04 2020 02:28 PM	Create and expand green space - not just improve	n/a
		Ensure all public projects are completed by companies	
530	Dec 04 2020 02:21 PM	who employee unionized workers.	n/a
531	Dec 04 2020 12:50 PM	Increase density to ensure ongoing vibrancy,	n/a
532	Dec 04 2020 12:27 PM	Affordable housing should be a priority, not lumped in	n/a
533	Dec 04 2020 10:34 AM	Architecture & Character	n/a
		Consider the current multi-use space, the	
		improvements the pilot has brought and the negative	
		impact mid-rise increase in this area will have on the	
		feel of this area. Mid-rise should be supported behind	
53/	Dec 04 2020 09:25 AM	the street - front not on it, to help maintain and	n/a
J.J.			

Respondents	Response Date	Yes (please specify)	Tags
		Facadism should be a key goal. The retention of	
		historic landmarks is critical, but they should be	
		integrated into modern solutions. Handicapping	
		innovation and progress for heritage is	
536	Dec 04 2020 03:00 AM	. •	n/a
	Dec 03 2020 10:33 PM	, ,	n/a
		Preserve Danforth as we know it as much as possible.	
538	Dec 03 2020 09:58 PM	It was very popular before Covid and these	n/a
	Dec 03 2020 09:03 PM		n/a
540	Dec 03 2020 07:51 PM	Green Space assets	n/a
		affordable housing; indoor and outdoor mixed-use	
541	Dec 03 2020 07:49 PM	_	n/a
		There should be an explicit objective to intensify	
542	Dec 03 2020 07:28 PM	Danforth for housing and employment purposes.	n/a
	Dec 03 2020 07:16 PM	Do not include low income housing	n/a
	Dec 03 2020 07:00 PM	Population density and availability of services related	n/a
	Dec 03 2020 06:44 PM	Affordable housing, more native trees	n/a
	Dec 03 2020 06:34 PM	Community gardens, food forests, native wildflower	n/a
547	Dec 03 2020 05:20 PM	License bikes and enforce rules	n/a
		Not eliminating freedom of movement by vehicle.	
		Overcrowding due to developments and attempting to	
548	Dec 03 2020 05:00 PM	draw more people to the area with transit and bikes	n/a
		HOW DOES INCREASED DEMOGRAPHICS	
		AFFECT QUALITY OF LIVING FOR PEOPLE?	
		INCREASED POLLUTION? INCREASED STRESS?	
		HOW DO MID-RISE BUILDINGS REDUCE THE	
		CHARACTER OF A NEIGHBORHOOD? HOW WILL	
		THE BUILDING OF MID-RISES AFFECT THE SMALL	
		BUSINESSES WITH SCAFFOLDING AND	
		CONSTRUCTION AND RESTAURANTS THAT DO	
		PATIO BUSINESS IN THE SUMMER? HOW CAN	
		SMALL BUSINESSES SURVIVE WHEN TAXES ARE	
549	Dec 03 2020 01:10 PM	SO HIGH ON DANFORTH AVE AND HOW DO	n/a
		Begin by emphasizing that if we want to keep this a	
		livable neighborhood, that it first and foremost stay a	
		neighborhood and not a continuous development	
550	Dec 03 2020 01:02 PM	zone. You know why Kensington in London is	n/a
		All work should include a "climate" lens, ie ensure that	
551	Dec 03 2020 12:48 PM	all new development helps to reduce greenhouse gas	n/a
552	Dec 03 2020 12:37 PM	Promoting air quality . For example, by having electric	n/a
		At Nodes Broadview and Danforth increase much	
		more then proposed density, heights, floor levels,	
		mixed uses, lower parking requirements due to	
553	Dec 03 2020 12:33 PM	subway station proximity, enlarge study area much	n/a
		Equity based lens, ensure the Danforth is accessible	
		and inclusive for all, and that future redevelopment	
554	Dec 03 2020 11:22 AM	efforts do not displace long-term residents or price	n/a
555	Dec 03 2020 10:08 AM	Impact on surrounding neighbourhoods (not just	n/a

Respondents	Response Date	Yes (please specify)	Tags
<u> </u>	Dec 03 2020 10:03 AM		n/a
		perhaps favour taller buildings on the north side than	
		the south to allow more sun? Not sure how much this	
557	Dec 03 2020 09:45 AM	would help the pedestrian exprience and not sure of	n/a
		Transition plan to high density occupancy. Low density	
558	Dec 03 2020 08:54 AM	is not sustainable for the GTA with population growth.	n/a
	Dec 02 2020 11:56 PM	Not at this time.	n/a
	Dec 02 2020 09:38 PM	More support for small local business. Discourage	n/a
	Dec 02 2020 08:40 PM	Concrete planters separating traffic & bike lanes.	n/a
	Dec 02 2020 08:30 PM	support existing transit infrastructure	n/a
	Dec 02 2020 06:48 PM	ensure accessibility and safety for all users	n/a
	2020 02 2020 00:10 : 111	The car is a vitally important part of the plan. What is	.,
564	Dec 02 2020 05:09 PM	the impact on vehicular traffic?	n/a
001	200 02 2020 00:00 1 III	Density impositions on existing residents.	11/04
565	Dec 02 2020 03:20 PM	_ · ·	n/a
	Dec 02 2020 02:17 PM	Ensure all work incorporates the city's VisionZero	n/a
000	D00 02 2020 02.11 1 W	Ensure that street level of new buildings support the	11/α
567	Dec 02 2020 01:23 PM	vitality and life of the community	n/a
301	DCC 02 2020 01.201 W	Sustainability, growth, accessibility should be seen	11/4
		through equity lenses. "Heritage" too often means not	
		changing a city, and reflects heritage that is not	
		scaling with population, income inequality, or diversity.	
		If site specific plans, density reduction, cost-boosting	
		delays and heritage considerations remove	
		affordability, diversity, and how the Danforth should	
		scale relative to the city's growth as a whole, we need	
EGO	Doc 02 2020 12:24 PM	to focus on getting more people and diversity into one	n/a
	Dec 02 2020 12:24 PM Dec 02 2020 11:07 AM	of the most gentrified (meaning change-resistant,	
509	Dec 02 2020 11.07 AW	Goal 7 is too vague - will definitely need more green	n/a
E70	Dog 02 2020 10:05 AM	All modes of transportation should be a priority in the	n/o
5/0	Dec 02 2020 10:05 AM	117	n/a
		Make explicit a commitment to human mobility,	
F74	Dag 02 2020 00.52 AM	regardless of mode of transport. Integrate the street	n/a
5/1	Dec 02 2020 09:52 AM	design into the 15 minute city. Reduce emphasis on	n/a
F70	Dog 02 2020 00:47 AM	Acknowledgement of homeless population and how to	n/c
	Dec 02 2020 08:47 AM	incorporate their needs into design (not sure how/what)	
5/3	Dec 02 2020 05:51 AM	how this impacts the residents not just visittors	n/a
		an objective is green space/biodiversity, you need to	
F7.4	Dar 00 0000 40:00 AM	also have a criteria of meeting people's needs to enjoy	/
5/4	Dec 02 2020 12:39 AM	and maximize public space that is now sidewalks and	n/a
F	Dog 04 0000 40:50 DM	Preserve the existing scale of business properties and	m/s
5/5	Dec 01 2020 10:58 PM		n/a
F=0	Dec 04 0000 00:00 Dt4	In favour of more density but subways already	m/s
576	Dec 01 2020 09:32 PM	overloaded in rush hour (pre pandemic). So transit a	n/a
		I strongly disagree with building heights to 9 storeys	
	D 04 0000 00 00 00	as these structures would stand out and reduce the	,
	Dec 01 2020 09:25 PM	impact of the heritage buildings. Limits of 6 storeys	n/a
578	Dec 01 2020 08:25 PM	Ensure new developments are zero carbon, remove	n/a

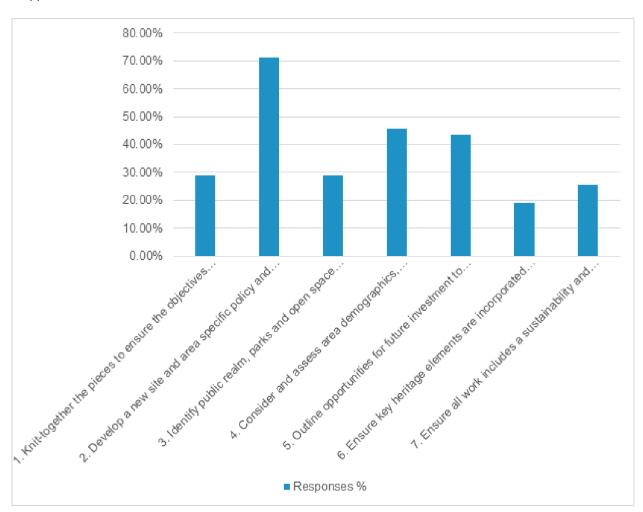
## Danforth Study - Community Meeting 3 Survey

Respondents	Response Date	Yes (please specify)	Tags
579	Dec 01 2020 08:21 PM	how to move traffic/travel better. Make it easier to get	n/a
580	Dec 01 2020 08:21 PM	ensure a sustainable local economy including rent	n/a
		how to achieve growth and development without	
581	Dec 01 2020 08:14 PM	building 9 storey buildings plus the step buildings	n/a
582	Dec 01 2020 07:54 PM	Remove the bike lanes	n/a
		More emphasis on environmental lens - reducing	
		building emissions etc. The coming climate crisis is	
583	Dec 01 2020 06:35 PM	going to be incredibly destructive if we don't do more	n/a
584	Dec 01 2020 06:26 PM	Review zoning for the neighbourhoods behind	n/a
585	Dec 01 2020 06:20 PM	Add more about beautification.	n/a
586	Dec 01 2020 04:50 PM	Reduce reliance on personal automobiles	n/a
		Maintain or improve common infrastructure, and	
587	Dec 01 2020 04:46 PM	ensure it fits the need of an increase in population /	n/a
		Housing for all income levels and family levels.	
		Objective should be to include planning by law	
588	Dec 01 2020 04:06 PM	language to create incentives to increase middle	n/a
589	Dec 01 2020 03:47 PM	Provide more opportunities for people to start small	n/a



## Q 34. Which objectives do you not agree with?

Answered 94 Skipped 2433







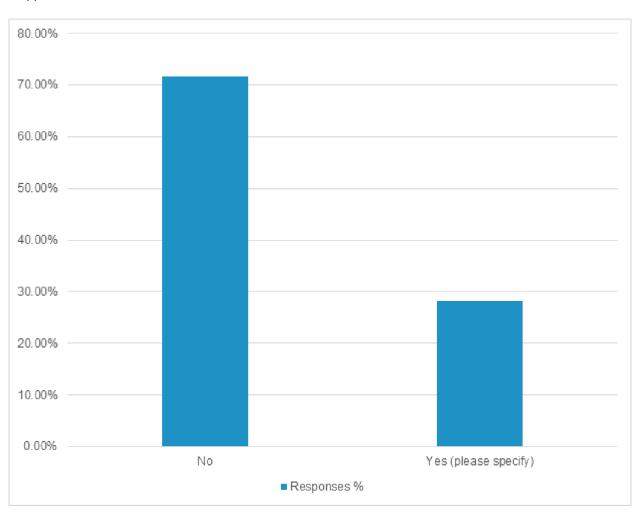
## **Community Meeting 3 Survey Results**

Answer Choices	Responses %	Responses #
1. Knit-together the pieces to ensure the objectives of each study component is integrated into the long-term planning framework	28.72%	27
2. Develop a new site and area specific policy and the related urban design guidelines for the study area	71.28%	67
3. Identify public realm, parks and open space improvements to enhance and green the area to support environmental and biodiversity objectives	28.72%	27
4. Consider and assess area demographics, community services and facilities, affordable housing and growth estimates	45.74%	43
5. Outline opportunities for future investment to support growth	43.62%	41
6. Ensure key heritage elements are incorporated into the plan	19.15%	18
7. Ensure all work includes a sustainability and resiliency lens	25.53%	24



## Q 35.1s there anything else the City should consider when defining character?

Answered 1822 Skipped 705



Answer Choices	Responses %	Responses #
No	71.73%	1307
Yes (please specify)	28.27%	515

Respondents	Response Date	Yes (please specify)	Tags
	Jan 24 2021 12:49 PM	Inclusion should trump character	n/a
		Building low-rise buildings and	
		housing complexes should be	
		emphasized instead of high-rise	
		condos. Plant more trees if possible.	
		Less emphasis on driving and more	
		emphasis on taking public transit,	
2	Jan 23 2021 12:03 PM	walking and/or cycling.	n/a
3	Jan 22 2021 07:08 PM	Lighting. Night time versus daytime	n/a
		How crowded and quiet and how	
		much sunlight in an area is are part of	
		its defining character and should be	
4	Jan 22 2021 06:03 PM	included.	n/a
5	Jan 22 2021 03:20 PM	Affordable housing	n/a
		Reduce subsidies housing in the	
		pocket, increase public security for	
		street day to day crime, organized	
6	Jan 22 2021 10:47 AM	violences, routine policemen	n/a
		"Character" is a way for privileged	
		incumbent ground-level homeowners	
		to exclude everyone else. It should be	
		reduced in importance as much as	
7	Jan 22 2021 10:37 AM	possible.	n/a
		Signage on storefronts (size, lighting,	
8	Jan 22 2021 12:47 AM	and aesthetics)	n/a
		preserving the existing culture "greek	
9	Jan 21 2021 09:22 PM	town"	n/a
		More exceptions for LANEWAY	
		HOUSES. The rules are TOO	
		STRICT and letting more get built	
10	Jan 21 2021 04:43 PM	would ease the housing shortage!	n/a
11	Jan 21 2021 01:44 PM	utilization of community spaces	n/a
12	Jan 21 2021 11:54 AM	Heritage Preservation	n/a
13	Jan 21 2021 09:40 AM	affordability	n/a
14	Jan 21 2021 08:34 AM	Heritage building	n/a
15	Jan 20 2021 05:08 PM	The history of the buildings.	n/a
		Street lighting. Does it integrate into	
		the design/style of the historical	
16	Jan 20 2021 04:19 PM	character of the neighbourhood?	n/a
	Jan 20 2021 03:22 PM	Current human uses?	n/a
- 1,		Through-lot access and rear lanes as	3.
		part of block structure. Massing and	
		bulk should be specified as part of	
18	Jan 20 2021 02:33 PM	built form.	n/a
	Jan 20 2021 01:56 PM	Preservation of older buildings	n/a
	Jan 20 2021 11:29 AM	safety of users	n/a

Respondents	Response Date	Yes (please specify)	Tags
	i i	This land is served by higher order	
		transit and as a result height/density	
21	Jan 20 2021 08:58 AM	shouldn't be so restricted.	n/a
		vibe/energy: if you go on a warm	
		Saturday evening this gives you a	
		sense of the great starting point for	
		this area. How do we extend that	
		energy to the rest of the area/week.	
		This is a place people want to go	
		precisely because of how nice it is to	
		shop, eat, and walk. Let's invest in	
22	Jan 20 2021 07:42 AM	that.	n/a
		Figure out a way to preserve small	
		retail units and prevent block busting	
		by Rexalls/Loblaws/Shoppers/etc	
		it's horrible when a bunch of retail	
		units become one blank wall of crappy	
23	Jan 19 2021 08:57 PM	Shoppers ads.	n/a
		The boundary of the study as shown	
		in this diagram makes no sense. Why	
		so tightly focused on Danforth? This	
		is once in a generation opportunity to	
		upzone and transform the community	
		within several hundred metres of this	
		major street with rapid transit	
		beneath. This study enables single	
		family homes to remain literally beside	
		Chester Station! Come on. Why are	
		we focusing the "missing middle" so	
24	Jan 19 2021 08:09 PM	tightly on the Danforth itself?	n/a
		Public amenities like washrooms and	
		water fountains; seating is important	
	Jan 19 2021 02:40 PM	too for older folks.	n/a
26	Jan 19 2021 02:07 PM	Go back to the way it used to be	n/a
		Financial incentive for the city vs	
27	Jan 18 2021 07:24 PM	crowding of the neighbourhoods.	n/a
		A study which determines the	
		reduction in pollution & traffic in rlation	
		to density, ie. how the number of	
		people living near a transit station	
	Jan 18 2021 07:17 PM	impacts these issues.	n/a
29	Jan 18 2021 07:12 PM	Speedlimits and width of road	n/a
		Expand landscaping to include green	
30	Jan 18 2021 05:21 PM	space	n/a
		Character of neighbourhoods can	
31	Jan 18 2021 05:15 PM	change. Multiuse zoning is critical.	n/a

Respondents	Response Date	Yes (please specify)	Tags
		Types of shops, socioeconomic	
32	Jan 18 2021 01:41 PM	factors of neighborhood	n/a
		Streetscape amenities (newspaper	
		boxes, bike parking, patios, awnings,	
33	Jan 18 2021 01:39 PM	signage, seating etc)	n/a
34	Jan 17 2021 11:18 PM	Lighting	n/a
		character of connecting streets that	
		are visible from/intersect with	
		Danforth (i.e. trees etc.); independent	
35	Jan 17 2021 03:51 PM	businesses vs. chain stores;	n/a
36	Jan 17 2021 10:48 AM	Impact on community	n/a
37	Jan 16 2021 11:59 PM	I don't know	n/a
		So many bars are unnecessarythey	
		are eyesores inside and	
		outsidecafes are more practical and	
		generally economically improve the	
38	Jan 16 2021 09:51 PM	cliental	n/a
		Cultural importance (religious	
39	Jan 16 2021 09:12 PM	buildings)	n/a
40	Jan 16 2021 05:44 PM	density allowed with each built form	n/a
41	Jan 16 2021 03:42 PM	Traffic signaling and traffic flows.	n/a
42	Jan 16 2021 11:21 AM	more space for walking	n/a
		Art work, something a tourist might	
		want to look at or to take a picture	
43	Jan 15 2021 09:35 PM	with.	n/a
44	Jan 15 2021 08:13 PM	Do not cut down trees	n/a
		Ethnic representation and diversity.	
45	Jan 15 2021 07:03 PM	Affordable residential.	n/a
46	Jan 15 2021 02:42 PM	Cyclist safety	n/a
		Review/asses and attempt to use	
		other public spaces within a block eg.	
		building laneway projects, including	
	Jan 15 2021 02:29 PM	park space and art	n/a
48	Jan 15 2021 01:24 PM	Size and number of retail units.	n/a
		Buildings- condos of 8 or 9 stories do	
		not belong or fit in the character of the	
		Danforth. They are for profit projects	
49	Jan 15 2021 12:37 PM	which benefit few, but affect many.	n/a
		how easy it is to cross the street,	
50	Jan 14 2021 05:51 PM	street art and buskers	n/a
		The future character that should be	,
51	Jan 14 2021 05:51 PM	aspired to.	n/a
		socio-demographics of the people	,
52	Jan 14 2021 05:17 PM	living/visit there	n/a

Respondents	Response Date	Yes (please specify)	Tags
		1) The types and square footage of	9
		businesses that are already open in	
		the area. Chains? Independents? The	
		types and square footage of	
53	Jan 14 2021 05:02 PM	businesses that are for lease.	n/a
		Expanding and improving the	
		connectivity of smaller streets that	
		connect to Mortimer, Gerrard, and	
54	Jan 14 2021 04:04 PM	Dundas.	n/a
55	Jan 14 2021 03:56 PM	More greenspace	n/a
	Jan 14 2021 03:49 PM	Less cars	n/a
	Jan 14 2021 12:45 PM	Affordable Housing	n/a
		It is normal for the look of areas to	
		evolve over time, and that public	
		orders requiring a certain look are	
		public measures compelling the	
58	Jan 13 2021 08:05 PM	private expenditure of funds.	n/a
		Keep Character Area "C" green, no	
		compromises such as the Shoppers,	
59	Jan 13 2021 12:58 PM	LCBO big box stores on N side.	n/a
		Average income, primary business	
		type (ie. retail, restaurants, etc),	
		diaspora communities and important	
		cultural services (ie. Ethiopian	
		diaspora services between	
60	Jan 13 2021 10:11 AM	Greenwood and Coxwell)	n/a
61	Jan 13 2021 04:49 AM	sense of community	n/a
		From Broadview to Donlands keep	
62	Jan 12 2021 10:53 PM	the buildings at 2-3 stories only.	n/a
		Allow major feature properties at	
		major intersections and nodes at	
		subway station locations and	
		especially at Broadview and Danforth	
		which can become a feature entry	
		point to the Danforth Avenue from the	
63	Jan 12 2021 04:21 PM	west.	n/a
		how to make high-rises part of the	
	Jan 12 2021 12:07 PM	character	n/a
65	Jan 12 2021 10:49 AM	Less gentrification, no more condos	n/a
		heights of buildings not to tower over	
	Jan 12 2021 10:15 AM	the streets and block sunlight	n/a
67	Jan 12 2021 10:13 AM	amount of sunlight and density	n/a

Respondents	Response Date	Yes (please specify)	Tags
		(J. 200 )	3-
		Amenities that these areas provide	
		and population growth patterns in	
		these areas. This will help inform what	
		areas are amenity-rich but are seeing	
68	Jan 12 2021 10:05 AM	decline or growth in population.	n/a
	0411 12 2021 10100 7 1111	Character doesn't need to be	11,7 4
		backward looking only. What is the	
		character of the street that we want to	
		achieve. There is a lot about the	
		character of the street now that	
		doesn't serve the community well, let	
69	Jan 12 2021 09:59 AM	alone the larger city.	n/a
		mixed housing and environmental	=
70	Jan 12 2021 12:16 AM	enhancements	n/a
10		Transit station upgrades providing	. ,, =.
71	Jan 11 2021 11:22 PM	more comfort	n/a
		Road and pedestrian safety. Pollution	., .
		either garbage or comercial publicity	
72	Jan 11 2021 09:52 PM	around.	n/a
		Ethnicity - continue to support and	
73	Jan 11 2021 09:36 PM	honour the Greek culture.	n/a
74	Jan 11 2021 09:23 PM	Art work, statues	n/a
		Proximity to nearby features – e.g. the	
75	Jan 11 2021 08:37 PM	Don Valley, Withrow Park, etc.	n/a
		Materiality / How/Where public	
		services are connected to the	
		building: For example gas metres are	
		everywhere along the face of the	
		current buildings along the Danforth.	
		They do no add to the aesthetics of	
76	Jan 11 2021 08:12 PM	the architecture or streetscape.	n/a
77	Jan 11 2021 08:05 PM	Existing uses and buildings	n/a
78	Jan 11 2021 07:34 PM	Sunlight	n/a
		Build form should also consider	
	Jan 11 2021 07:28 PM	residents behind them ( sunlight)	n/a
80	Jan 11 2021 07:26 PM	Mix of businesses and services	n/a
		To many buildings facade are not well	
		kept. Perhaps an incentive or demand	
		a certain level beauty (definition of	
		this is of course hard but should be	
81	Jan 11 2021 06:41 PM	possible)	n/a

Respondents	Response Date	Yes (please specify)	Tags
		width of streets, and use of streets,	
		both Danforth and feeder streets. Is it	
		a corridor or not? If its a destination,	
		support more options to allow park	
		and walk options. If its a corridor	
		across the city, then consider more	
		motor vehicle lanes, while still	
		increasing the sidewalk space for	
82	Jan 11 2021 06:35 PM	pedestrian and patio/business uses.	n/a
02	0411 11 2021 00:00 1 W	more public art and places for kids to	11/4
83	Jan 11 2021 06:27 PM	play, greenspace	n/a
-	Jan. 11 2021 00:27 1 W	Please consider the authentic	. ,, 🔾
		heritage and historical importance of	
		this neighborhood. We don't need to	
84	Jan 11 2021 06:27 PM	cram 8 storey buildings	n/a
	Jan 11 2021 06:27 PM	All weather cycling and walking.	n/a
		see previous answer re:	
		ethno/religious minorities. The various	
		communities that make up the	
		Danforth are very much part of the	
86	Jan 11 2021 03:49 PM	'character' of the Danforth	n/a
		signage, street furniture, scale of	
		commercial properties, capacity for	
87	Jan 11 2021 03:38 PM	increased residential development	n/a
		Cultural demographics of	
		neighbourhood(s); business &	
		resident recreational traffic &	
		transportation needs; projected	
		resident & visitor population density &	
		other key long range demographic &	
		environmental considerations and	
		data. Finally character enhancements	
		that recognize and mitigate or	
00	lan 44 0004 00:40 DM	increase accessibility during the cold	n/o
88	Jan 11 2021 03:12 PM	snowy winter months!	n/a
		Patio and dining spaces. Keep bike	
		lanes but perhaps monitor speeds	
00	Jan 11 2021 03:04 PM	and discourage ebikes and scooters in the lanes.	n/a
09	Jan 11 2021 03.04 PM	No gigh buildings stuck beside the	11/4
an	Jan 11 2021 02:56 PM	currebt buildings.	n/a
90	Jan 11 2021 02.00 PM	current nullulrigs.	11/a

Respondents	Response Date	Yes (please specify)	Tags
	·	In my opinion, if character has to be	
		kept WHEN BUILDING: Do not tear	
		down facades of old heritage	
		buildings but rather, integrate it into	
		the new design. For example: 197	
		yonge street (old dominion bank) or	
	Jan 11 2021 01:40 PM	28 linden street.	n/a
	Jan 11 2021 12:06 PM	Pollution	n/a
93	Jan 11 2021 08:46 AM	Increase density!	n/a
		Local registant demonstration and	
0.4	Jan 10 2021 03:48 PM	Local resident demographics and	n/o
34	Jan 10 2021 03.40 PW	socio-economic status; business types Some of the worst looking parts are at	II/a
		the eastern end between Main and	
		Victoria Park. This are needs more	
95	Jan 10 2021 01:14 PM	urgent attention.	n/a
	Jan 10 2021 12:43 PM	Art & Colour (Loving the murals)	n/a
		Related to built form and lot size. The	
		flexibility of street level development	
		should be a key consideration. In	
		many of the condominium build on	
		other parts of the city the street level	
		doesn't provide for the smaller	
		footprint units that characterizes the	
		Danforth and other parts of the city	
		(Queen, Leaside, etc). New buildings	
		that replace multiple smaller units should be designed to accommodate	
		these smaller units within a larger	
		building. Smaller footprints allow for	
		lower rents and therefore more	
		experimentation and flexible evolution	
		of the streetscape. If new, larger	
		buildings only provide large units at	
		the street level we will get what we	
		see elsewhere, which is corporate	
		stores that can afford the higher	
		rents. Also, the ability to	
		accommodate smaller units should	
		not preclude combining into larger	
		units - and vice versa. A related	
		consideration may be for street level	
		to have higher ceilings and potential	
		access to lower and second level	
		business activity. I strongly support	
	Jan 10 2021 11:46 AM	higher densities along the Danforth	n/a
98	Jan 10 2021 11:25 AM	parking availability	n/a

Adding green to the spaces: green roofs, trees, gardens, green walls, etc.  It's a joke, pretending the city cares about the architecture, history, people. We all know what is going to happen. Cheap ugly condos and a total lack of respect for aesthetics. Or the environment. Why do you bother	/ags
99 Jan 10 2021 09:27 AM roofs, trees, gardens, green walls, etc. n/ It's a joke, pretending the city cares about the architecture, history, people. We all know what is going to happen. Cheap ugly condos and a total lack of respect for aesthetics. Or	/a
It's a joke, pretending the city cares about the architecture, history, people. We all know what is going to happen. Cheap ugly condos and a total lack of respect for aesthetics. Or	/a
about the architecture, history, people. We all know what is going to happen. Cheap ugly condos and a total lack of respect for aesthetics. Or	
people. We all know what is going to happen. Cheap ugly condos and a total lack of respect for aesthetics. Or	
happen. Cheap ugly condos and a total lack of respect for aesthetics. Or	
total lack of respect for aesthetics. Or	
the environment Why do you better	
	,
100 Jan 10 2021 08:50 AM with this charade?	/a
i would think ethnicity would be	
significant in this case. I mean this is  101 Jan 09 2021 08:51 PM Greektown, yes?	10
101 Jan 09 2021 06:51 FM Greektown, yes? 17/ 102 Jan 09 2021 08:00 PM Types of businesses. n/	
future land uses that support	, a
economic development of local small	
business or sustainability focused	
103 Jan 09 2021 07:38 PM projects	/a
We do not want to see building	
heights great than 4 stories!! We	
need to maintain the appeal of this	
area and the one main appeal is that	
people can come and sit on a patio	
and still have access to sunlight, air	
and blue skies! If we keep building	
higher and higher how is this any diff't	
than feeling like you are in a concrete	
jungle? The Danforth is unique in that	
to have thus open space to enjoy	
sunlight and sky! This is why we	
<b>104</b> Jan 09 2021 05:14 PM moved to this area.	/a
Character and beauty of the buildings	
105 Jan 09 2021 04:34 PM themselves! n/	/a
historical / culturally unique &	
significant areas such as Greektown,	
Carrot Commons, and around the	
mosque should be recognized and supported n/	/0
	/a /a
Building use i.e. mix of residential and	, a
108 Jan 09 2021 02:17 PM business n/	/a
density. This is a low density area and	
109 Jan 09 2021 01:15 PM needs to stay that way	/a
Style and character of architecture;	
variation in facades as reflected in	
<b>110</b> Jan 09 2021 12:44 PM residential areas.	/a
Proximity to schools / kid friendly	
<b>111</b> Jan 09 2021 12:40 PM park spaces n/	/a

Respondents	Response Date	Yes (please specify)	Tags
rtespondents	Response Date	res (piedse specify)	rags
		Again, implementing Art in the public	
112	Jan 09 2021 11:17 AM	realm needs to be strongly considered.	n/o
	Jan 09 2021 11.17 AM	<u> </u>	n/a
		Green space	
	Jan 09 2021 09:00 AM Jan 08 2021 11:22 PM	keep the character and the old	n/a n/a
115	Jan 00 2021 11.22 PW	Traffic timing	п/а
		Keeping buildings appropriate to	
440		human scale to ensure the Danforth	,
	Jan 08 2021 08:41 PM	remains inviting for pedestrians.	n/a
	Jan 08 2021 05:14 PM	access to affordable housing	n/a
	Jan 08 2021 11:51 AM	Light	n/a
119	Jan 07 2021 11:44 PM	Greenspace	n/a
		That buildings are set back enough	
		from the sidewalk for aesthetic	
		reasonsespecially entrances. They	
		could be varied and pleasing, inviting	
		rather than cold and indifferent to the	
120	Jan 07 2021 05:12 PM	street.	n/a
		Signs on buildings/billboards which	
		can detract from architecture and	
121	Jan 07 2021 10:25 AM	character intentions	n/a
		The neighbourhood defines the	
122	Jan 07 2021 12:58 AM	character not some crappy planters	n/a
		Types of use (ie restaurant versus	
		commercial storefront versus	
123	Jan 06 2021 08:44 PM	residential)	n/a
		Parks might need more access from	
		the street maybe through secondary	
124	Jan 06 2021 04:28 PM	paths	n/a
		The homeless. Will there be any	
		benefit to them? Will these changes	
		make life easier or harder for them?	
		We need to consider their needs as	
		well, since they don't have easy acess	
125	Jan 06 2021 10:05 AM	to this survey.	n/a
126	Jan 06 2021 09:15 AM	Future-proofing	n/a
		Green spaces and its necessity in	
127	Jan 06 2021 08:23 AM	maintaining the environment.	n/a
		Keep the buildings in the area low to	
		mid-rise. Do not overwhelm the area	
128	Jan 06 2021 12:20 AM	with highrise buildings.	n/a
		Possibility for blvd style café	
129	Jan 05 2021 07:13 PM	environments.	n/a
		For any new construction there should	
		be priority for setbacks to improve the	
		streetscape and height restrictions	
130	Jan 05 2021 07:09 PM	and architectural cohesion.	n/a
		^	

Respondents	Response Date	Yes (please specify)	Tags
rtespondents	Response Date		Tays
404	lan 05 0004 06:00 DM	Relationships of buildings to nearby	n/a
131	Jan 05 2021 06:23 PM	houses	n/a
400		Consider demographics even if	,
132	Jan 05 2021 05:15 PM	largely diverse	n/a
		Utility - does it meet needs of its	
		public - or community - and how to	
133	Jan 05 2021 04:54 PM	safeguard	n/a
134	Jan 05 2021 04:54 PM	The types of businesses opening.	n/a
		Independent retail beyond cash	
135	Jan 05 2021 03:53 PM	money chains or pawn shops	n/a
		Hours of sunshine during each month	
		- this is what maintains foot traffic in	
136	Jan 05 2021 03:39 PM	the colder months.	n/a
130	Jan 03 2021 03.39 1 W		11/4
		Things that block pedestrians from	
		drivers view. The obvious thing is a	
		hydro pole on the side walk that	
		blocks a pedestrian from view at a	
		cross walk, but plants and trees often	
		block the car drivers view of	
137	Jan 05 2021 02:52 PM	pedestrians	n/a
138	Jan 05 2021 02:51 PM	supporting local businesses	n/a
		noise and resident's quiet enjoyment	
139	Jan 05 2021 01:09 PM	of their property	n/a
		traffic flow impact on surrounding	
140	Jan 05 2021 11:10 AM	residential core	n/a
		The ecology of this area, the	
		underground water ways, the flora	
141	Jan 05 2021 10:55 AM	and fauna.	n/a
171	0011 00 2021 10.00 AW	Built heritage, beyond merely "Built	11/a
142	Jan 05 2021 10:42 AM	form".	n/a
	Jan 05 2021 10:42 AM		n/a
143	Jan 05 2021 10.25 AW	Historical significance	II/a
		History (relationship to	
,		Brickworks/Quarry;	,
144	Jan 05 2021 10:13 AM	migration/immigration history)	n/a
		How we create a more consistent	
		character along the Danforth even	
		those stretches where there will be	
		lower income units and/or higher	
		density. My preference is for mixed	
		residential as opposed to	
		pockets/stretches of low income	
145	Jan 05 2021 09:53 AM	housing.	n/a
		The City should be cautious about	
		using Heritage designations in cases	
		where there is not a very strong case	
146	Jan 05 2021 09:36 AM	to do so.	n/a
140	0411 00 202 1 03.00 AW		11/0
4.47	lan 05 2021 00:26 AM	Lighting. Crosswalks. Garbage	n/o
14/	Jan 05 2021 09:26 AM	removal.	n/a

Respondents	Response Date	Yes (please specify)	Tags
	Jan 05 2021 08:24 AM	Accessibility	n/a
		Consider the unity of old brick	
		storefront preservation. That is the	
		character of Danforth. Build behind	
		storefront facades not tearing them	
149	Jan 05 2021 06:51 AM	down.	n/a
150	Jan 04 2021 11:04 PM	retail diversity - variety of businesses	n/a
		Traffic flow and increased motor	
		vehicle traffic related to condo	
	Jan 04 2021 10:45 PM	buildings and population density	n/a
152	Jan 04 2021 10:28 PM	Accessibility and Historical	n/a
		No high rise, low rise building , green	
153	Jan 04 2021 10:16 PM	space parks etc	n/a
		attention to the needs of people	
	Jan 04 2021 10:07 PM	walking.	n/a
	Jan 04 2021 09:40 PM	Public amenities	n/a
	Jan 04 2021 09:32 PM	it seems that money drives all	n/a
157	Jan 04 2021 09:29 PM	Vacant storefronts	n/a
450	L 04 0004 00.07 DM	Art installations, and the 'experience'	
158	Jan 04 2021 08:37 PM	of art while walking.	n/a
		Whether it's used for an arts or cultural reason - Toronto is known to kick out/demolish buildings that had an arts or cultural relevance and I think perserving those type of buildings should be weighted more	
159	Jan 04 2021 08:30 PM	than buildings for fast food restaurants	n/a
		Parking spots associated with each	
160	Jan 04 2021 08:18 PM	area	n/a
161	Jan 04 2021 08:05 PM	Changing the two floor or three floor buildings to encompass higher buildings between at least eight to twelve floors	n/a
.01		Green space - or at least more trees.	,
162	Jan 04 2021 07:35 PM	Density.	n/a
163	Jan 04 2021 07:32 PM	Types of businesses (chains, owner operated and of course what they sell and who they service (local or coming from elsewhere) I think parking is going to become a worse and worse problem and that helps no one. accessibility to seniors with mobility limitations; benches for seniors and	n/a
164	Jan 04 2021 07:22 PM	others to rest upon when taking walks on Danforth	n/a

Respondents	Response Date	Yes (please specify)	Tags
		Parking availability. Green P spots	
ACE	lon 04 2024 07:20 DM	should be integrated into new condo	2/2
165	Jan 04 2021 07:20 PM	development sites. green safe and beautifully designed	n/a
		spaces for residents, especially in	
		buildings or lower income housing, to	
166	Jan 04 2021 06:55 PM	congregate on the danforth	n/a
40-		Definitely not disturbing existing	,
167	Jan 04 2021 06:44 PM	businesses.	n/a
		We are on Aboriginal lands, please	
168	Jan 04 2021 06:41 PM	include Aboriginal content to planning.	n/a
169	Jan 04 2021 06:41 PM	Noise pollution	n/a
		An analysis of how much traffic the Danforth can handle. HOw many	
		cares can the intersection of	
		Broadview, Danforth (a major fork)	
		can hanlde. Already, with teh advent	
		of the very long street cars, Broadview Ave gets backed up when	
		street cars have to wait to get into the	
170	Jan 04 2021 06:30 PM	station.	n/a
		Consider encouragement of small	
		businesses over Big Box as the Danforth character is rooted through	
171	Jan 04 2021 06:14 PM	small business - an essential character	n/a
	04.101202100.1111	Encourage small businesses with	1,, 4
		incentives and the bigger chains with	
		higher funds pay higher fees. A two-	,
172	Jan 04 2021 05:57 PM	tiered system	n/a
		For lack of a better word, the SOCIOLOGY of the street ethnic /	
		racial / religous / age / gender and	
		the prevailing economic/commercial	
		base, eg. the type of stores,	
173	Jan 04 2021 05:55 PM	businesses or public enterprises	n/a
174	Jan 04 2021 05:54 PM	Sidewalks are a disgrace, unsafe for mobility devices	n/a
1/4	Jan 07 202 1 00.04 1 101	modificy devices	11/4
175	Jan 04 2021 05:52 PM	Accessibility, especially for the elderly	n/a
		Be aware of chaning needs for	
176	Jan 04 2021 05:47 PM	Electical car chargers	n/a
		Retail tenant diversity - specifically the viability for small independent	
177	Jan 04 2021 05:45 PM	businesses	n/a

Pospondents	Posponso Data	Vac (places enecify)	Togo
Respondents	Response Date	Yes (please specify)	Tags
		Overall style of the buildings and	
		development to form a cohesive	
		streetscape. Not just individual	
		architecture of style and type of	
178	Jan 04 2021 05:40 P	M building.	n/a
		Again, you have not considered the	
		disable people - I have seen old	
		people and disabled people not being	
		able to get out of vehicles safely on	
		either side and I have seen over 20	
		people hit by bikes driving through-	
		we do not need higher buildings and	
		you should be suppporting the small	
		business along the Danforth as lot of	
170	Jan 04 2021 05:39 P	_	n/a
	Jan 04 2021 05:38 P		n/a
100	Jan 04 2021 00.00 F	M public transport options Small businesses, not chains,	11/a
101	Jan 04 2021 05:32 P		n/a
101	Jan 04 2021 03.32 F	I think it's important to keep as many	II/a
		of the old facades as is feasible. They	
		add a great deal to the unique	,
182	Jan 04 2021 05:30 P		n/a
		Density should be increased by added	
		1-2 stories on every storefront	
		building for apartments. These	
		buildings are very similar throughout	
		and standardized methods could keep	
183	Jan 04 2021 05:29 P		n/a
		Yes keeping building heights at two	
		storeys. Building 8-9 storeys will	
		eliminate significant amounts of	
		sunshine/daylight through winter	
		months. Hire someone qualified to be	
		on the design panel. So far the city	
		has failed to maintain design integrity	
		through the design panel eg. MEC on	
184	Jan 04 2021 05:26 P	M Queen West among others	n/a
		Public art/amination of spaces/lighting	
185	Jan 04 2021 05:26 P	·	n/a
	Jan 04 2021 05:22 P	0, 0 0	n/a
	, , , , ,	Goal of creating a more diverse and	
		welcoming space with more green	
187	Jan 04 2021 05:22 P		n/a
	Jan 04 2021 05:14 P		n/a
100	Jan 07 2021 00.141	VI / NOOGGOIDIILY	11/ U

Respondents	Response Date	Yes (please specify)	Tags
	·	The space above the subway,	
		generally parking and parks, should	
		be integrated into study perhaps as it	
		could create some exciting public	
	Jan 04 2021 05:12 PM	space opportunities.	n/a
190	Jan 04 2021 05:06 PM	Urban forest (landscaping?)	n/a
		How the auxiliary/side streets flow will	
		be managed and/or eased in relation	
191	Jan 04 2021 05:03 PM	to the danforth	n/a
		Find ways to encourage occupation of	
		business real estate. Why do shops	
		remain empty so long? Does City still	
402	Jan 04 2021 05:01 PM	give a tax break to landlords who	n/o
	Jan 04 2021 05:01 PM	maintain empty buildings? the uses of perpendicular streets	n/a n/a
193	Jan 04 2021 04.33 MM	This has been a predominantly Greek	11/d
		area for many years and Danforth is a	
		destination street. Let's keep it that	
194	Jan 04 2021 04:57 PM	way.	n/a
104	0411 0 1 202 1 0 1.01 1 W	green space for relaxation and shade	11,4
		in between shopping experiences for	
		children and the elderly. Dad could	
		take the kids to green space while	
195	Jan 04 2021 04:53 PM	Mom shops	n/a
		Livability. The City favours	
		development and the destruction of	
196	Jan 04 2021 04:52 PM	streetscapes and communities	n/a
		Balance character with realistic	
		expectation of return on investment.	
		Many developers abandoned plans on	
		property due to onerous character	
197	Jan 04 2021 04:45 PM	stipulations leaving it vacant.	n/a
		cleanliness and orderliness on the	,
	Jan 04 2021 04:44 PM	streets, sidewalks and all public places	
199	Jan 04 2021 04:44 PM	Leave it alone.	n/a
200	Ion 04 2024 04:42 DM	Allowing trees to grow more fully on	n/c
200	Jan 04 2021 04:43 PM	Danforth vs replanting smaller trees  The character of the relationship of	n/a
		The character of the relationship of building size and front to human size.	
		This remains one of the few streets	
		where one can still see the sun set	
		but in an otherwise intense urban	
201	Jan 04 2021 04:38 PM	environment	n/a
201	UALI UT ZUZ I UT.JU F IVI	Types of establishments in area to	11/4
		ensure safety and beautification of the	
202	Jan 04 2021 04:37 PM	area	n/a
	= = =	<u> </u>	

Respondents	Response Date	Yes (please specify)	Tags
	Jan 04 2021 04:35 PM	Cultural Landscape	n/a
203	Jan 04 2021 04.55 FW	Sustainable development, green	II/a
204	Jan 04 2021 04:31 PM	building practices	n/a
	Jan 04 2021 04:31 PM	The area history	n/a
	Jan 04 2021 04:29 PM	Signage	n/a
	Jan 04 2021 04:29 PM	Need more park space for the kids	n/a
	Jan 04 2021 04:25 PM	Historical importance and relevance.	n/a
	Jan 04 2021 04:25 PM	Get rid of cannabis shops	n/a
209	Jan 04 2021 04.25 FW	Types of business allowed into area	II/a
		or cap limits on them. For example,	
		Danforth is being overcrowded with	
		fast food restaurants and further east,	
		credit loan services like money mart	
		that add little value to the community	
210	Jan 04 2021 04:24 PM	and its constituents.	n/a
210	0411 04 202 1 04.24 1 W	Architecture is a slippery slope and	11/4
		can be about "style or taste". What is	
		important is the scale at grade. Scale	
		of storefronts. As well as doors for	
211	Jan 04 2021 04:24 PM	walk up apartments.	n/a
	0411 0 1 202 1 0 1.2 1 1 W	Again, and new build should be	11/4
		passive house and be be preferably	
		be panel built offsite by passive house	
		panel makers - quantum passive	
212	Jan 04 2021 04:24 PM	house and elementfive	n/a
		the city should do everything in its	
		power to ensure that developers do	
213	Jan 04 2021 04:22 PM	not build condominium skyscrapers	n/a
		for planning new housing, ensuring	
		that there are sufficient public schools	
		and healthcare facilities to	
214	Jan 04 2021 04:20 PM	accommodate families in the area.	n/a
		Impact on traffic and traffic on	
215	Jan 04 2021 04:20 PM	sidestreets	n/a
216	Jan 04 2021 04:19 PM	Increase density	n/a
		I am hoping that development sites	
		will also be identified. East and West	
		of Pape there are different character	
		areas as the width of the street (or	
		perhaps its width of sidewalk)	
	Jan 04 2021 04:18 PM	increases	n/a
218	Jan 04 2021 04:14 PM	future growth needs	n/a
		Shadows over adjacent residential	
219	Jan 04 2021 04:14 PM	areas	n/a
		Preserving as much as possible the	
		character and look of old homes and	
220	Jan 04 2021 04:11 PM	businesses.	n/a

Respondents	Response Date	Yes (please specify)	Tags
		Stop screwing up our City. Urban	
		planners are morons. They are just	
		blindly following some textbook	
221	Jan 04 2021 03:44 PM	protocol with no context.	n/a
		signage and use of street level	
222	Jan 04 2021 03:34 PM	building units	n/a
000	I 04 0004 00 F0 DM	Encouraging small business growth	/ -
223	Jan 04 2021 02:56 PM	and success	n/a
		Users - Area A is a tourist destination	
		in addition to community; whereas	
224	Jan 04 2021 02:05 PM	Area B is largely community members	n/a
		Demographics (especially income	.,, .,
		range) for residents of the Danforth &	
225	Jan 04 2021 12:26 PM	adjacent areas	n/a
226	Jan 04 2021 11:58 AM	Street furniture	n/a
		why would you do this to the	
		Danforth? It didnt need any help.	
		Greek town was great, carrot	
007	I 04 0004 40.50 AM	common was great. you have totally	/
	Jan 04 2021 10:56 AM Jan 04 2021 08:17 AM	screwed the businesses	n/a n/a
220	Jan 04 2021 00.17 AW	cultural aspects  Community affinity - survey residents	II/a
229	Jan 04 2021 07:15 AM	and visitors.	n/a
	0411 0 1 202 1 01 . 10 7 401	Sidewalk traffic flow. Perhaps	11/4
		markings of some kind so people	
		know to walk on the right just luke you	
230	Jan 03 2021 11:34 PM	would if driving on the road.	n/a
		Aesthetic, seperate from architecture:	
	Jan 03 2021 10:35 PM	signage, street art, etc	n/a
232	Jan 03 2021 09:45 PM	Affordable housing	n/a
		Function of buildings if we have a	
		Function of buildings - if we have a grocery storey, where will loading be?	
		Will the built form guidelines support	
		different types of uses that we need	
233	Jan 03 2021 09:38 PM	along this stretch of danforth?	n/a
		Remove all the bike lanes. Bicycles	
234	Jan 03 2021 09:36 PM	should not be allowed on the steets	n/a
		I don't think it need to be based	
		heavily on current/historical culture.	
	1 00 0004 05 44 75	Everything east of Paper deserves an	,
235	Jan 03 2021 09:14 PM	opportunity for a new character.	n/a
		Who lives in the area, and who works	
236	Jan 03 2021 08:51 PM	and employs people in the area	n/a
230	0411 03 202 1 00.31 FW	and employs people in the alea	11/4

Respondents	Response Date	Yes (please specify)	Tags
Treopolidonto	Trooponoo Buto	The city should collect data on the	. a.g.o
		ownership of each parcel, and what	
		their motivations are: does the owner	
		operate a business in the building, or	
		is it an investment. The support and	
		interest in intensification may vary	
227	Jan 03 2021 08:40 PM	with the owner's situation.	n/a
	Jan 03 2021 08:40 PM	leave it as it is	n/a
	Jan 03 2021 08:09 PM	Air pollution	n/a
209	Jan 03 202 1 00.03 1 W	Increase density in new multi family	II/a
		buildings which is a good thing and	
240	Jan 03 2021 07:55 PM	density much higher	n/a
240	Jan 03 2021 07.33 FW	Traffic now moves slowere, due to the	II/a
		i i	
		reduced lane space, so I would	
244	Jan 03 2021 07:47 PM	suggest letting stoplights stay green longer on Danforth.	n/a
	Jan 03 2021 07:47 PM	•	
242	Jan 03 2021 00.39 PM	Preserving character  Age - take into account age of	n/a
		buildings as well when looking at	
		architecture. We can value longevity	
		as part of assessing significant	
0.40	lon 02 2024 02:42 DM	architecture, as long-standing	nla
243	Jan 03 2021 03:43 PM	structures are valuable to our history.	n/a
		Street parking availability as many	
		houses nearby have street parking	
		only, increased Danforth density	
244	lon 02 2024 04:25 DM	major concern as it's already very	n/a
244	Jan 03 2021 01:35 PM	difficult one street adjacent Assess socio-economic nature of	II/a
045	lon 02 2024 00:27 AM	design to avoid creating elite/high-	nla
245	Jan 03 2021 09:37 AM	income enclave  How character can be enhanced while	n/a
0.46	lan 02 2024 00:44 AM	adding housing density and diversity	n/o
246	Jan 03 2021 09:11 AM	of housing types.	n/a
		Retail floor plates - measures to encourage continued fine-grain retail	
247	lan 02 2021 10:40 DM	rather than big box (eg Shopper Drug	n/o
	Jan 02 2021 10:48 PM	Mart or LCBO)	n/a
240	Jan 02 2021 10:38 PM	Community feel  How built form will inform/influence	n/a
		resiliency and sustainability, ie solar	
		passive design, storm water	
0.40	lan 02 2021 10:26 DM	management, renewable energy	n/o
249	Jan 02 2021 10:36 PM	(solar/wind/microgrids with biogas)	n/a
		Hire new employees that have a brain	
050	lon 02 2024 00:42 DM	and know how to use it get rid of John	n/o
250	Jan 02 2021 08:43 PM	Tory he is a horrible mayor	n/a

Respondents	Response Date	Yes (please specify)	Tags
		More traffic calming and promoting	
251	Jan 02 2021 08:37 PM	bicycle safety	n/a
		Connection to transportation and	
252	Jan 02 2021 08:09 PM	transit infrastructure	n/a
	Jan 02 2021 08:04 PM	Traffic safety	n/a
		Increase parking enforcement and a	
254	Jan 02 2021 07:43 PM	higher police presence	n/a
		Built form should not increase. Also	
		we should remove big box companies	
		like McDonalds so that we can ensure	
		money can go into small businesses	
255	Jan 02 2021 03:36 PM	pocket	n/a
		Does existing land use encompass	
		the cultural communities that are	
		clustered within parts of this area? Or	
		one of the other categories? If not,	
256	Jan 02 2021 12:55 PM	add to the mix please.	n/a
		Remove the bike lanes and leave the	
257	Jan 02 2021 12:48 PM	danforth alone!	n/a
	Jan 02 2021 10:26 AM	No bike lanes! Too dangerous	n/a
259	Jan 02 2021 08:39 AM	Does traffic move	n/a
		Types of buildings (maybe this is land	
		use) - stores vs residential vs places	
260	Jan 01 2021 03:19 PM	of worship vs schools/daycares	n/a
		Take politicians out of city planning	
		decisions. The hunt for votes and	
		staying in power affects short and	
		long term decisions in a negative way	
261	Jan 01 2021 01:22 PM	for the city.	n/a
		Try to preserve the character of the	
		area and ot add new features to make	
		it distinctive to contune to make it a	
	Jan 01 2021 01:21 PM	destination in the city.	n/a
	Jan 01 2021 11:52 AM	Aesthetics, public safety.	n/a
	Jan 01 2021 11:46 AM	Public art	n/a
265	Jan 01 2021 11:10 AM	Green Space	n/a
	I 04 0004 40 45 434	Cleaning up empty buildings/ getting	
266	Jan 01 2021 10:45 AM	business' in them.	n/a
		Aggressive deterrents for graffiti	
007	Dec 24 0000 00:05 DM	including active management and	2/5
267	Dec 31 2020 06:35 PM	timely clean up	n/a
		Business type? (e.g. restaurant, bar,	
000	Dog 21 2020 04:20 DM	convenience stores). Business price	n/c
	Dec 31 2020 04:38 PM	point. "gentrification"	n/a
	Dec 31 2020 02:39 PM	Green and park spaces	n/a
2/0	Dec 31 2020 02:31 PM	pedestrian safety.	n/a

Respondents	Response Date	Yes (please specify)	Tags
		Economic realities of the people who	
		currently live there. Make the changes	
		to improve their lives, not to attract	
271	Dec 31 2020 01:06 PM	people	n/a
070	D 04 0000 40-50 DM	More trees, parks and public space to	/ -
2/2	Dec 31 2020 12:56 PM	sit/kids to play Brick colouring and materials. The	n/a
		new mid-rise building that has already	
		gone up does not fit cohesively with	
		the surrounding buildings and is	
		jarring to the landscape. I'm fine with	
		mid-rise, but it would be great if it	
		looked like the architecture and	
070	Dag 04 0000 44.55 AM	historic buildings we are hoping to	/
2/3	Dec 31 2020 11:55 AM	preserve. regentrification and again loss of	n/a
		sunlight/incresed wind due to higher	
274	Dec 31 2020 11:21 AM	buildings	n/a
275	Dec 31 2020 10:43 AM	Demographics and social fabric	n/a
276	Dec 31 2020 10:14 AM	History	n/a
	D 00 0000 00 07 DM	Public spaces that build community	/ -
277	Dec 30 2020 08:37 PM	rather than move people through them	n/a
		Uses (Occupancy Types). Maintain	
		the character of mixed use i.e. retail	
		and/or commercial at street level with	
		commercial and/or residential above.	
		Residential especially makes sense	
		given proximity of subway and also	
		renders the area safer ("eyes on the	
		street"). Therefore, in most cases, a residential component should be	
		mandated. No commercial should	
		should allowed above the 2nd floor,	
278	Dec 30 2020 06:17 PM	only residential.	n/a
		Blocking the Sun in the southern	
<b></b>	D 00 0000 05 04 5::	hemisphere, otherwise Danforth is a	
	Dec 30 2020 05:31 PM	unhospitable wind tunnel	n/a
	Dec 30 2020 04:19 PM Dec 30 2020 04:15 PM	Culture? how people relate to the space	n/a n/a
	Dec 30 2020 04:13 PM	Winter access & dogs walking	n/a
	= 13 00 = 00 00 1 W	The components you are proposing to	
		change or improve are already in the	
		Danforth, you want to crowd the	
283	Dec 30 2020 02:31 PM	Danforth	n/a

Respondents	Response Date	Yes (please specify)	Tags
		Architect Jan Gehl's books and work	
		on "Cities for People". Maintaining a	
		character of a place that has things to	
		attract the eye, that are not just	
		corridors where traffic rushes through.	
		On foot or on a bike, low-rises with	
		nice shop windows are nicer to look at	
	Dec 30 2020 02:28 PM	and walk by.	n/a
285	Dec 30 2020 01:51 PM	less building	n/a
		the south side is more important to	
		preventing sun blackage on street, so	
286	Dec 30 2020 01:28 PM	should be regulated differently	n/a
		Avoid street clutter. Plant more trees.	
		Encourage the development of lot	
		parking (by expropriating surplus,	
		available or derelict sites) to reduce	
		on street parking (Look to parking lot	
		at corner of Playter and Danforth as	
	Dec 30 2020 01:15 PM	an example).	n/a
288	Dec 30 2020 12:29 PM	Laneway homes	n/a
000	D 00 0000 40 47 DM	parks and green spaces, not just	,
	Dec 30 2020 12:17 PM	landscaping.	n/a
290	Dec 30 2020 11:46 AM	Increasing density	n/a
		Quality of life for those of us living in	
		the area. When we can't find parking	
		on the Danforth, when it is dangerous	
		getting in and out of our vehicles,	
		when traffic a noise and parking availability of the side streets is	
		•	
		impacted, that impacts our quality of life! Also, when you discourage	
		people from driving to get to the	
		Danforth, that has to have an impact	
291	Dec 29 2020 09:59 PM	on the businesses in the area!	n/a
201	200 20 2020 00.00 T W	density of living area compared to lot	11/4
292	Dec 29 2020 03:53 PM	size	n/a
			, ∽

Respondents	Response Date	Yes (please specify)	Tags
		Ensure that bike lanes don't dominate	
		the streets cape. Why do I suspect that the majority of planners are the	
		few cyclists advocating fo this usage?	
		Get back to the reality of those with	
		families and small kids as well as	
		elderly who would also like to safely	
		park on the Dan forth and be abl to	
		get out of their cards without being	
		killed on one side by oncoming traffic	
		and the other side by cyclists. I will	
		just have to take my large business	
293	Dec 29 2020 03:11 PM	and restaurant dinners elsewhere	n/a
		Every human cultural aspect of the	
		neighbourhood: needs of children, single adults and families, diversity of	
		population, evolution of	
		neighbourhood. It is not a static	
		"Greektown." Greatest attention	
		should go to affordability. to bring new	
294	Dec 29 2020 01:32 PM	people into the community.	n/a
		Opportunities for more extensive	
		greening and integrated pedestrian	
295	Dec 29 2020 12:04 PM	safety infrastructure.	n/a
	D 00 0000 40 04 AM	The mix of commerce (high % of	,
296	Dec 29 2020 10:34 AM	small businesses)	n/a
		Potential changes in land use (especially with demise of so many	
297	Dec 29 2020 09:58 AM	restaurants/bars because of Covid)	n/a
231	DCC 25 2020 05.50 AIVI	building lower on the south side of the	II/a
		street allows more sunshine to flow	
		into the street. light is important.	
		building higher would make the street	
298	Dec 29 2020 09:33 AM	more dark.	n/a
		Traditional land stewardship by First	
299	Dec 28 2020 12:45 PM	Nations	n/a
000	Dec 07 0000 40:00 DM	Cultural and ethnic make up of the	n/a
300	Dec 27 2020 12:23 PM	area	n/a
		Sunlight (ensure the streets aren't always in shadows also makes	
		patios more inviting \$\$); congestion	
		(encourage less car reliance with	
		added density need good reliable	
		transit, safe streets for	
		pedestrians/cyclists incl. more	
301	Dec 27 2020 11:59 AM	automated vs beg button)	n/a

Respondents	Response Date	Yes (please specify)	Tags
	·		
		doors and access( flush on sidewalk	
		or recessed porch type), balconies or	
302	Dec 21 2020 10:41 AM	none on upper floors, back yard patios	n/a
		Kind of - The City should stop caring	
		so much about existing "Character"	
		anyway, and move towards allowing	
		more varied types of buildings to be	
303	Dec 20 2020 12:19 AM	built, particularly along a subway line!	n/a
004	D 40 0000 40 00 DM	Celebrating diversity & supporting	,
304	Dec 19 2020 10:09 PM	local businesses	n/a
		Affordability and accessibility of	
205	Dog 10 2020 02:42 DM	housing (and containment of building	n/o
305	Dec 19 2020 02:43 PM	heights)	n/a
206	Dec 17 2020 10:07 PM	Existing mix of business types (i.e. restaurant district)	n/a
300	Dec 17 2020 10.07 PW	Spaces for art and places for	II/a
307	Dec 17 2020 06:53 PM	gathering.	n/a
301	DCC 17 2020 00.331 W	gatticing.	II/a
		the types of businesses that people	
		want/need in the area with the support	
		of smaller and independent shops.	
		having different demographics living	
308	Dec 17 2020 04:13 PM	within the community.	n/a
		,	
		shops and housing that is accessible	
		to a range of incomes. Otherwise we	
309	Dec 16 2020 08:44 PM	drift towards gentrification	n/a
310	Dec 15 2020 09:55 PM	Trees and greenspace	n/a
		existing demographics of residents	
	Dec 14 2020 11:06 PM	and users	n/a
	Dec 14 2020 07:27 PM	Maintaining our older buildings	n/a
	Dec 14 2020 11:56 AM	Heritage buildings	n/a
	Dec 14 2020 08:15 AM	NO HIGH RISES	n/a
315	Dec 13 2020 11:55 PM	Safety	n/a
040	Dec 42 2000 00:00 Dt4	Is it easy to define character? Do you	n/a
316	Dec 13 2020 08:33 PM	consider conditions?	n/a
		The 3 "Character Areas" are	
		suspiciously contiguous. Perhaps consider 1 or 2 social or scio-	
		economic criteria - type of use (not	
		just the Land's use); Include function	
317	Dec 13 2020 01:50 PM	as well as form	n/a
	Dec 13 2020 01:30 PM	Preserving older buildings	n/a
010	230 10 2020 10.27 / (IVI		. ,, ч
		Ethnic representation on architecture.	
		Greektown should look like greektown	
319	Dec 13 2020 03:34 AM	and not full of glass towers	n/a
310			

Respondents	Response Date	Yes (please specify)	Tags
	·	The overall look and quality of the	J
		streetscape. We often evaluate	
200	Doo 10 2020 00:22 DM	specific projects, but we need goals	n/a
320	Dec 12 2020 09:22 PM	for the overall look of the place. Increased heights on buildings along	n/a
321	Dec 12 2020 07:05 PM	the Danforth	n/a
		The outdoor / sidewalk dining and	
		sense of community thru the support	
		of small businesses is important as	
າາາ	Dec 12 2020 04:41 PM	well to create a culture where people	n/a
322	Dec 12 2020 04.41 PW	want to live work and play Please make every attempt to keep	II/a
		out businesses that are fronts for loan	
		sharks money laundering, and other	
		questionable things. for the last few	
		years we have had such business on	
		the Danforth and they became	
		associated with gun violence. I gather	
		there will be a new police station in	
		the area. I sincerely hope it will be a	
		model of community policing where	
		the police are intigrated into	
		community services all the various	
		communities in this region feel safe	
		as a result. Both real safety and a	
202	Doo 12 2020 02:46 DM	feeling of safety is necessary for this to work.	n/a
323	Dec 12 2020 03:46 PM	"Stickiness" & visual interest of	II/a
324	Dec 12 2020 02:44 PM	ground floor uses	n/a
	Dec 12 2020 02:44 PM	Parking and drop-offs/pick-ups	n/a
520	200 12 2020 02.20 1 III	i anning and alop one, plant apo	11,7 4
		EV charging stations. Need a plan to	
326	Dec 12 2020 01:48 PM	have them all across the neighborhood	n/a
327	Dec 12 2020 01:35 PM	Trees	n/a
		Affordable housing. Maintaining the	
	Dec 12 2020 12:59 PM	history of our neighborhood.	n/a
329	Dec 12 2020 12:52 PM	Population density	n/a
		how does the neighbourhood appeal	
		to folks within a range of income, how	
		do we maintain a community feeling,	
220	Doc 12 2020 14.50 AM	how do we avoid growth for the sake	n/a
330	Dec 12 2020 11:58 AM	of growth	n/a

Respondents	Response Date	Yes (please specify)	Tags
224	Dec 12 2020 10:54 AM	Make sure that we don't allow developers to change what we need. Like not allowing the corner of Mortimer and Broadview to go above 8 stories. They have a lot of property to work with and they don't have to go above 8 stories to be viable.	n/a
	Dec 12 2020 09:32 AM	Occupancy rates, businesses that lead to foot traffic	n/a
333	Dec 12 2020 09:16 AM	Again, affordable housing, especially for seniors.	n/a
	Dec 12 2020 09:01 AM Dec 12 2020 09:00 AM	Cost of entry. Can we afford to live and work in this community? no high-rises !!!	n/a n/a
	Dec 12 2020 08:10 AM	Human scale and light considerations	n/a
337	Dec 12 2020 06:41 AM	Too many condos, need more affordable housing Heights and architecture of buildings	n/a
338	Dec 11 2020 11:05 PM	must respect the homes on all side streets. There are more residents living on the "main" heavily trafficked streets than in single family homes. Together they pay more taxes yet suffer the effects of increased density, as health and studies of the physical and natural environment continually indicate.	n/a
220	Doc 11 2020 10:46 DM	Demographics and cultural backgrounds of residents and	n/a
	Dec 11 2020 10:46 PM  Dec 11 2020 09:57 PM	businesses Low Density. No more condos or building higher than 3 floors. Long term development rules that do not allow a condo to be made higher for 20. Global pandemics are here to stay it is stupid to increase density and then stick everyone on Public Transit. look at all the global issues the last 10 years. Look at how long COVID has already taken with no end in sight. Toronto is the single worst place in Canada for dealing with the congestion issues.	n/a
	Dec 11 2020 09:56 PM	Schooling, space for dogs, accessibility	n/a
341	DCC 11 2020 09.30 FW	accessibility	II/a

Respondents	Response Date	Yes (please specify)	Tags
Treopolidonio	Treoponed Butc	product openity)	1 ago
		Constancy of use, who is using the	
		space, frontage architecture, saving	
		all heritage buildings, character of the	
		street, neighbourhood appeal,	
		accessibility for visitors, accessibility	
		for people moving through the city.	
		Use of plants and trees instead of	
		paint and concrete. Keep the irregular	
342	Dec 11 2020 09:48 PM	setbacks and lots for interest.	n/a
	Dec 11 2020 09:40 PM	Safety - as in well-lit areas.	n/a
0.10	D00 11 2020 00:10 1 W	Fully accessible parks for kids who	III/G
344	Dec 11 2020 09:33 PM	use mobility devices	n/a
<b></b>	_ 30 1020 00.00 1 W	green infrastructure, permeable	.,,
345	Dec 11 2020 09:18 PM	surfaces, people density	n/a
340	253 2526 66. 16 1 101	Diversity and culture/ethnicity of	.,, \
346	Dec 11 2020 09:13 PM	certain areas	n/a
	Dec 11 2020 09:00 PM	demographics of the area	n/a
		Overall aesthetics, welcoming	
348	Dec 11 2020 08:35 PM	atmosphere, ambiance -	n/a
		Connection to various communities	
349	Dec 11 2020 08:32 PM	and ethnicities	n/a
		I love heritage buildings. But not all	
		old buildings are worth preserving.	
		And don't be distracted by complaints	
		about 'shadows' on the yards of	
350	Dec 11 2020 05:43 PM	neighbours. We live in a city.	n/a
		Retail footprint size (related to lot size	
351	Dec 11 2020 03:40 PM	but not identical); street width	n/a
		heritage and historical context - both	
		from an aesthetic and story	
		perspective. What elements of the	
		past define the character of the area	
		today and how can we preserve them	
352	Dec 11 2020 10:47 AM	through these developments?	n/a
		Greenspace, accessibility, diversity of	
		architecture and housing, using the	
		housing that's already there rather	
	D 40 0000 40 00 514	than building over. Green	,
353	Dec 10 2020 10:02 PM	development as much as possible!	n/a
054	Dec 40 0000 00:45 DM	Ethnic History in relation to Canada's	2/5
	Dec 10 2020 06:45 PM	commitment to multiculturalism.	n/a
355	Dec 10 2020 03:32 PM	ethnicity	n/a
		I've participated in laneway parties	
		and events in the past (west of	
256	Dec 10 2020 03:20 PM	Woodbine) and absolutely love the activations in summer time.	n/a
350	Dec 10 2020 03.20 PM	activations in Summer time.	n/a

Respondents	Response Date	Yes (please specify)	Tags
Respondents	Nesponse Date		Tays
0.57	D 10 2020 02:10 DM	the availability of rear laneways for	
357	Dec 10 2020 03:16 PM	businesses / residents	n/a
		I am not a fan of heritage sites	
		(unless the city buys and maintains	
		them), especially not of heritage	
		neighbourhoods (I believe they cater	
		to the very few that favour them). I	
		believe that the city has to come to	
		grips with building up, not out.	
		Nowhere do I see anything about	
		local employment; much of this is	
		about living locally, travelling less, but,	
358	Dec 10 2020 01:24 PM	with that, you need local employment.	n/a
359	Dec 10 2020 01:08 PM	heritage buildings	n/a
360	Dec 10 2020 12:06 PM	Biking facility and safe bike lanes	n/a
		Dumping - there is a small patch of	
		unclaimed pavement between my	
		house and a green p lot - there is	
		OFTEN garbage and old furniture left	
		here. which impedes the sidewalk.	
		I've been writing the city asking about	
361	Dec 10 2020 10:52 AM	a small community garden.	n/a
		An unobstructed view of the	
		downtown without the erections that	
362	Dec 10 2020 10:41 AM	stick out like a sore thumb	n/a
		Size of leased areas. Replacing 3 x	
		5000 SF spaces with 1 x 15000 SF	
		will degrade the character of a small	
363	Dec 10 2020 09:48 AM	business supported neighbourhood.	n/a
		Tree boxes should be leveled to make	
364	Dec 10 2020 05:15 AM	more space on sidewalks	n/a
365	Dec 09 2020 06:38 PM	Heritage/history of the area	n/a
		Aesthetically appealing structures	
		rather than a cookie cutter approach	
366	Dec 09 2020 05:59 PM	to increasing density	n/a
	Dec 09 2020 04:39 PM	Environmental aspect	n/a
	Dec 09 2020 11:16 AM	Public art	n/a
		There will be pushback from NIMBY	
		folks about height and density, but our	
		city is growing rapidly and needs	
		adequate housing supply. Don't be	
		bullied into reducing height on	
369	Dec 08 2020 09:05 PM	residential projects.	n/a
		. ,	
		Business type - something like a strip	
370	Dec 08 2020 09:02 PM	club would not fit on the Danforth	n/a
	Dec 08 2020 07:42 PM	population demographics	n/a
57 1	2 3 3 5 2 2 2 2 3 7 . TZ 1 W	population domographico	, u

Respondents	Response Date	Yes (please specify)	Tags
		There was nothing wrong with the	
		Danforth before. Greektown was	
		great, Carrot Common is great-why	
		the need to mess with it? Wht dont	
372	Dec 08 2020 07:18 PM	you let things happen organically??	n/a
		Use more colour on buildings. It looks	
373	Dec 08 2020 04:19 PM	very plain without lots of colour.	n/a
	Dec 08 2020 03:42 PM	safety of cyclists	n/a
		Ethnicity of various areas along the	
		Danforth with the objective of	
		preserving the defining characteristics	
375	Dec 08 2020 03:41 PM	of those areas.	n/a
	Dec 08 2020 01:48 PM	Parking plans	n/a
0.0	200 00 2020 0 11 10 1 IVI	Densification leading to increased	11/4
		gentrification, pricing out existing	
377	Dec 08 2020 01:42 AM	residents and businesses	n/a
· · · ·	200 00 2020 0 11 12 7 1111	Permaculture and heavily look at	11/4
378	Dec 07 2020 07:57 PM	environmental aspects	n/a
0.0	200 01 2020 01:01 1 W	Culture & commerce - if we just keep	11/4
		adding A&W's on every corner, the	
379	Dec 07 2020 07:56 PM	rest might not matter	n/a
010	D00 01 2020 01.00 1 W	More and larger street trees (more	11/4
		pleasant to walk) and more traffic	
380	Dec 07 2020 05:00 PM	calming measures	n/a
	D00 01 2020 00.00 1 W	Accessibility for persons with	11/ 04
381	Dec 07 2020 02:20 PM	disabilities as well as older people	n/a
	Dec 07 2020 02:19 PM	more trees.	n/a
		Accessibility for the disabled and	1.17 -
		elderly, parents with young children	
383	Dec 07 2020 01:09 PM	and strollers, pet owners etc.	n/a
	200 01 2020 0 1100 1 III	Eliminating Dive bars and ugly	11/4
384	Dec 07 2020 12:11 PM	storefronts.	n/a
	Dec 07 2020 11:41 AM	Parking for cars and bikes	n/a
			., _*
386	Dec 07 2020 11:25 AM	Future Pape Station Expansion/retrofit	n/a
	Dec 07 2020 11:21 AM	Road carrying capacity	n/a
	Dec 07 2020 10:44 AM	availability of patios	n/a
	Dec 07 2020 09:58 AM	Stop calling it greektown!	n/a
		Bring in more art and support the	
390	Dec 07 2020 09:56 AM	artists	n/a
	Dec 07 2020 07:45 AM	Traffic Flow	n/a
		Bioregion. Watershed. History of land	
392	Dec 06 2020 10:03 PM	use.	n/a
		architecture that encourages local	
		business and discourages big box	
393	Dec 06 2020 09:48 PM	and other cookie cutter retail	n/a
	Dec 06 2020 08:51 PM	public art	n/a
	Dec 06 2020 08:45 PM	Demographics	n/a
		<b>U</b> 1	

Respondents	Response Date	Yes (please specify)	Tags
		That we actually want the space to be	
396	Dec 06 2020 04:35 PM	useable and green in future.	n/a
	Dec 06 2020 04:01 PM	Occasional seating benches	n/a
		Even if certain buildings may be	
		considered character defining, it	
		should not prevent the city from	
		developing in these areas and ensure	
		it's easy to bring developers into	
		these areas to bring investment into	
		the community rather turning the	
		heritage preservation process into	
398	Dec 06 2020 02:56 PM	unnecessary red tape.	n/a
		Heritage or potential heritage	
399	Dec 06 2020 02:44 PM	architectural sites	n/a
		consider smaller mid-rises like 4-6	
400	Dec 06 2020 02:18 PM	storeys rather than a taller mid-rise	n/a
		Why not to woodbine? The	
		community around the woodbine area	
		(east Lynn park for example) is very	
401	Dec 06 2020 02:09 PM	Invloved in community development	n/a
		Trying to keep the historic feel of the	
400	D 00 0000 00 05 DM	nieghbourhood. Don't let Developer	,
402	Dec 06 2020 02:05 PM	dictate	n/a
		Neighbourhood history/evolution -	
		because ultimately the neighbourhood	
		character is defined by the people in it and their activities and	
402	Dec 06 2020 01:59 PM	interrelationships	n/a
	Dec 06 2020 01:33 PM	off street parking lot	n/a
404	Dec 00 2020 01.33 F W	Outdoor plazas for restaurants,	II/a
405	Dec 06 2020 01:23 PM	repurpose laneways.	n/a
400	230 00 2020 01.20 1 101	Each build needs to be considered	. 1, 4
		specifically for its particular fit with the	
406	Dec 06 2020 12:24 PM	landscape.	n/a
		historic architectural ambience and	
407	Dec 06 2020 12:14 PM	style	n/a
		Remove permanently all requirements	
		of fenced off patio areas particularly in	
		licensed establishments. They can do	
		it in Montreal Paris etc we can do it	
408	Dec 06 2020 12:14 PM	here	n/a
	Dec 06 2020 11:59 AM	green space, trees	n/a
410	Dec 06 2020 10:41 AM	Shade	n/a
		How the residents feel and should be	
411	Dec 06 2020 09:26 AM	able to vote on any changes	n/a
		Supporting Mixed income	
412	Dec 06 2020 08:57 AM	neighborhoods	n/a

Respondents	Response Date	Yes (please specify)	Tags
413	Dec 06 2020 08:51 AM	People. A pedestrian presence.	n/a
414	Dec 06 2020 07:32 AM	Ethnicity	n/a
415	Dec 06 2020 05:56 AM	•The push by developers 'to increase density'. Am aware that behind this matter there exists a hidden agenda by developers to buy out homeowners of small cottages along Craven Rd. For the purpose of building threestories high houses (to replace the cottages) on the block (east side) between Dundas Street East and Lower Gerrard East going north on Craven Road. • This wouldby force—involve cutting all the 100-year-old+ Manitoba Maple trees that line Craven Road bet. Dundas Street East & Lower Gerrard Street East.	n/a
	Dec 06 2020 05:56 AM  Dec 06 2020 12:18 AM	To be sure to support each Area to the greatest and most innovative ways possible that each proprieter has the oportunity to rech higher in the most supportive way possible.  Good for owners AND customers.	n/a
	Dec 06 2020 12:18 AM  Dec 06 2020 12:05 AM	Community use (frequency/reliance); nearby alternatives or lack thereof	n/a
<i>1</i> 40	Dec 05 2020 10:39 PM	Recognize our unique differences and advantages, like space, community, fresh air, safety, and create the best Toronto. Not interested in a copy of other cities with their problems and differences.	n/a
	Dec 05 2020 10:39 FM	Trees on sidewalks	n/a
	Dec 05 2020 04:51 PM	Vibrancy	n/a
	Dec 05 2020 04:34 PM	Noise reduction	n/a
	Dec 05 2020 02:19 PM	Access to parks, plazas, or other public gathering spaces.	n/a
423	Dec 05 2020 01:43 PM	The Danforth is no longer Greektown. This demographic has left/leaving and is rapidly aging out.	n/a
424	Dec 05 2020 01:39 PM	Increased density along transit corridors should be a goal Solar powered street lights like they	n/a
425	Dec 05 2020 01:34 PM	have on Bloor near Jane etc (Bloor West Village)	n/a

Respondents	Response Date	Yes (please specify)	Tags
	·	Small business (especially culturally-	
		specific and/or immigrant-owned)	
		should be prioritized over major	
		franchises and big-box stores (e.g.,	
		Starbucks, Shoppers). Starbucks and	
		Shoppers and similar are now so	
		ubiquitous in Toronto that they	
		constitute a kind of urban blight; they	
		remove character by displacing small	
		independent businesses, who can't	
426	Dec 05 2020 12:28 PM	afford to compete.	n/a
		Parks, should not be affected in any	
		way. In fact, if you put high rises, you	
		will need more parking, there is	
		already a problem with parking along	
		the Danforth. High rises should have	
		underground parking, so they do not	
		take away any more parking spots.	
		The High rises should give money to	
		the city to add more green space, as	
407	D 05 0000 40:00 DM	it will be taking away from the view of	/ -
427	Dec 05 2020 12:23 PM	the ky	n/a
		Figure out how to get much better	
		streetfront shop character than has	
420	Dec 05 2020 12:21 PM	been foist upon us for the last decade's-worth of midrise condos.	n/a
420	Dec 03 2020 12.21 FW	Accessibility for all. Some people are	11/a
		currently be avoiding use of Danforth	
		Ave. or using it less often due to	
		accessibility issues (e.g., safety,	
		ability to navigate the complexity of	
429	Dec 05 2020 12:21 PM	the street layout)	n/a
	Dec 05 2020 11:03 AM	Safety	n/a
		Keep the character of the	
		neighbourhood and reflect its long	
		diverse history of immigrant life in	
431	Dec 05 2020 10:17 AM	east TO	n/a
432	Dec 05 2020 10:16 AM	housing affordability	n/a
433	Dec 05 2020 10:04 AM	staying out of other people's business	n/a
		heritage and unique building features.	
		The danforth doesn't need to be	
	<b>D</b>	another bland street in toronto with	
434	Dec 05 2020 09:37 AM	glass high rises	n/a
		The manufact live in the 100 lives	
40=	D 05 0000 00 40 414	The people that live in the area. Kinda	-1-
	Dec 05 2020 08:19 AM	says a lot that that's not in the list.	n/a
436	Dec 05 2020 06:17 AM	Accessibility	n/a

Respondents	Response Date	Yes (please specify)	Tags
		The degree of intensification / growth	
137	Dec 05 2020 05:21 AM	the area can sustain without compromising quality of life/enjoyment	n/a
457	DCC 03 2020 03.21 AW	Increased traffic congestion with	II/a
		increased density and the effects on	
438	Dec 05 2020 02:49 AM	residential streets	n/a
		Danforth Ave., recently reduced to 1	
400	D 05 0000 04 40 AM	lane per direction, would not allow	,
	Dec 05 2020 01:12 AM Dec 05 2020 12:11 AM	densification Road use and size.	n/a n/a
440	Dec 05 2020 12.11 AW	Types of businesses: independent vs	II/a
		chains; those providing products &	
		services for the neighborhood as well	
		as those that are attractive and	
		unique enough to draw	
	Dec 04 2020 11:43 PM	visitors/shoppers/diners.	n/a
442	Dec 04 2020 11:42 PM	The distinct culture Storefront design. The 1920s	n/a
		storefront are the perfect height and	
		signage but condos fuck it up all the	
443	Dec 04 2020 11:30 PM	time.	n/a
	Dec 04 2020 10:29 PM	Green space	n/a
445	Dec 04 2020 09:57 PM	History	n/a
		Hi buildings relate to adjacent	
		neighborhoods - increased traffic which affects pedestrian and cycling,	
		and increased noise from garbage	
		pickup and rooftop mechanical	
	Dec 04 2020 09:53 PM	equipment	n/a
447	Dec 04 2020 09:35 PM	street furniture	n/a
440	Dec 04 2020 09:33 PM	Pack yard natio or between retail natio	n/o
448	Dec 04 2020 09.33 PM	Back yard patio or between retail patio Visual aesthetics. Some store owners	II/a
		take no pride is their physical	
		appearance, and it makes it look like	
449	Dec 04 2020 09:27 PM	a slum.	n/a
		Mix of land uses. There's too much	
		emphasis on building shapes and	
450	Dec 04 2020 09:27 PM	sizes and not enough on how they might be used.	n/a
	Dec 04 2020 09:27 PM	Vehicle traffic flow.	n/a
		Please do not create too much	
		density - this will ruin our	
	Dec 04 2020 09:00 PM	neighbourhood!!	n/a
453	Dec 04 2020 08:48 PM	Sightlines for local residents (visual)	n/a

Respondents	Response Date	Yes (please specify)	Tags
		Storefronts that open onto the streets	
		and create an inviting sidewalk, not	
		walls of concrete and glass (like the	
		tragedy the city allowed with the big	
		box Shoppers Drug Mart and LCBO).	
		Also, in exchange for development of	
		more condos, developers should be	
		required to build housing that will be	
		transferred to the city's ownership for	
454	Doo 04 2020 00:44 DM	public housing in the same	n/a
454	Dec 04 2020 08:44 PM	neighbourhood	n/a
AFF	Doo 04 2020 00:20 DM	Perhaps this falls under landscaping,	n/a
	Dec 04 2020 08:28 PM	but green space	n/a
	Dec 04 2020 08:16 PM	Human/comfortable lighting.	n/a
457	Dec 04 2020 08:05 PM	Pedestrian scale and safety.	n/a
		Cultural character - making room for	
450	Dag 04 2020 07:50 DM	small businesses and "ethnic"	n/a
458	Dec 04 2020 07:59 PM	stores/restaurants	n/a
		Current use and form that already	
450	Doo 04 2020 07:50 DM	meet community needs. Change for	n/o
	Dec 04 2020 07:58 PM	change sake is not always right. Use of the site	n/a n/a
400	Dec 04 2020 07:37 PM		II/a
		Is the layout simple and easy to understand. Is it pleasing to the eye	
161	Dec 04 2020 07:26 PM	and ear.	n/a
	Dec 04 2020 07:20 PM	Types of businesses	n/a
702	DCC 04 2020 00.37 1 W	Limit higher density of population with	11/4
463	Dec 04 2020 06:57 PM	no more roads axdeaa	n/a
400	D00 01 2020 00.07 1 W	Making people want to be on the	11/4
		street. More small shops. Food trucks	
464	Dec 04 2020 06:55 PM	in parks	n/a
		With the onslaught of front yard	
		parking pads with sloped entry	
		sidewalks, come winter & ice, &	
		hip/knee replacements, these are	
465	Dec 04 2020 06:47 PM	treacherous!	n/a
		Use of natural materials in all aspects,	
466	Dec 04 2020 06:37 PM	wherever possible.	n/a
467	Dec 04 2020 06:21 PM	cycling infrastructure	n/a
468	Dec 04 2020 06:21 PM	Storefront look	n/a
469	Dec 04 2020 06:21 PM	No more condos	n/a
470	Dec 04 2020 06:17 PM	Type of commerce/retail/food service	n/a
471	Dec 04 2020 06:13 PM	non-chain stores on ground floors	n/a
	Dec 04 2020 05:03 PM	Impact on transit. Green space.	n/a
473	Dec 04 2020 02:31 PM	Green space	n/a
		Population density. Infrastructure	
474	Dec 04 2020 02:28 PM	capabilities.	n/a

Respondents	Response Date	Yes (please specify)	Tags
		Concentration & diversity of business	
		types (e.g. number of restaurants vs.	
		number of grocery stores vs. number	
	Dec 04 2020 12:47 PM	of hardware stores, etc.).	n/a
476	Dec 04 2020 10:51 AM	Retail environment	n/a
		Visual Aesthetics, aesthetic appeal of	
	D 04 0000 07 40 AM	new buildings, new buildings looking	,
477	Dec 04 2020 07:16 AM	unique	n/a
470	D = = 0.4.0000 40.00 AM	Public Art - more work by	-1-
	Dec 04 2020 12:03 AM	StreetARToronto	n/a n/a
4/9	Dec 03 2020 10:43 PM	Cultural /religious diversity	n/a
490	Dec 03 2020 10:12 PM	The number and demographics of people who live on the Danforth.	n/a
400	Dec 03 2020 10.12 FW	Leave it alone. Danforth is already	II/a
		charming and doesn't need to	
		become another cookie cutter urban	
481	Dec 03 2020 10:02 PM	box	n/a
401	D00 00 2020 10.02 1 W	Draws to the area, density,	II/G
		demographics of Neighbourhood s	
482	Dec 03 2020 09:23 PM	(ie, age, # schools, etc)	n/a
		the character of the community IS the	
		community; prioritize affordable	
		housing and indoor/outdoor	
483	Dec 03 2020 07:56 PM	community spaces	n/a
484	Dec 03 2020 06:49 PM	mixed income housing	n/a
		Consider native plants wherever	
485	Dec 03 2020 06:35 PM	possible	n/a
		Encouraging more mixed use and	
		missing middle housing (supportive	
		zoning for building triplexes / walk-up	
486	Dec 03 2020 06:23 PM	apartments).	n/a
		The age of the building and if it has	
40=	D 00 0000 05 40 514	any significant reason why it should	1-
	Dec 03 2020 05:46 PM	remain.	n/a
488	Dec 03 2020 04:59 PM	Affordability for small business	n/a

Respondents	Response Date	Yes (please specify)	Tags
		QUALITY OF LIFE. ONE OF THE MOST IMPORTANT FACTORS IN DEFINING AN AREA'S CHARACTER: THE AMOUNT OF PEOPLE LIVING NEAR EACH OTHER. MORE MID RISE BUILDINGS WONT MAKE THE LIVES OF THE PEOPLE LIVING IN THE AREA BETTER. ANOTHER FACTOR IN QUALITY OF LIFE IS NOISE SUCH AS CONSTANT CONSTRUCTION. DINING ON PATIOS MID-DAY ISN'T ENHANCED BY CONSTANT CONSTRUCTION. IT MAKES PEOPLE NOT WANT TO GO TO THIS NEIGHBORHOOD. INTERESTING RESTAURANTS AND RETAIL BUSINESSES ADD TO A CHARACTER OF A HOOD. FESTIVALS ADD TO THE	
489	Dec 03 2020 02:23 PM	CHARACTER.	n/a
490	Dec 03 2020 01:09 PM	Why have the bike share gone in within two blocks of one another and why have it on street blocking ever scarcer parking?	n/a
		The number and variety of small	
	Dec 03 2020 12:39 PM  Dec 03 2020 12:39 PM	shops and restaurant on the Danforth Allow much increased densities, floor levels, heights, mixed uses at Broadview/Danforth node and lower parking requirements due to subway station and much further south on Broadview.	n/a n/a
	Dec 03 2020 12:39 FM	retail character	n/a
	Dec 03 2020 10:06 AM	Ethnicity and culture	n/a
495	Dec 03 2020 09:49 AM	a variety of archetectural styles.  DETAILS MATTER.	n/a
496	Dec 02 2020 09:28 PM	Maintain the street view if required to build up and back	n/a
	Dec 02 2020 08:42 PM	Painted pick-up & drop-off zones.	n/a
498	Dec 02 2020 01:16 PM	High rental rates and landlords who seem to be fine leaving buildings unoccupied (even before the pandemic)	n/a
	Dec 02 2020 01:10 PM	Densification and benefits thereof	n/a

Respondents	Response Date	Yes (please specify)	Tags
	Dec 02 2020 12:34 PM	Equity. The Danforth is an area where we celebrate diversity, different shops, lifestyles, incomes. Our community should be reflective of this, and so considerations which make for a more unequal, more inaccessible, more unaffordable, more gate-keeping community, these things should not be supported, especially when hidden behind other terms like heritage, built form, traffic, and the like. If the end result is we do not see a greater relative density of people and greater variety of incomes, then we cannot move forward with the things which create these consequences. The built form over top of the most famous and capacity-enabled transit infrastructure in the country is blatantly inappropriate as a fiscal decision, let alone a humanitarian one.  Heritage is not mentioned explicitly	n/a
501	Dec 02 2020 11:10 AM	but should be. We are seeing far too much of the city's limited heritage being bulldozed and then we complain afterwards about the loss.	n/a
	Dec 02 2020 10:51 AM	Public or cultural value	n/a
	Dec 02 2020 10:05 AM	Character can become an excuse to keep a neighbourhood static. We get that a lot in the Danforth area which was beginning to stagnate (especially Greek Town) before the street design changes. The focus of design should priotitize residents of the area over the businesses on the street. They want cars and parking for the families who come in for dinner on the weekends. We want to be able to live here and move around safely with green space (now so many Green P lots!).	n/a
	Dec 02 2020 05:53 AM	Residents	n/a
	Dec 02 2020 12:44 AM	What materials are used in all public areas - sidewalks, streets, lampposts, etc.	n/a

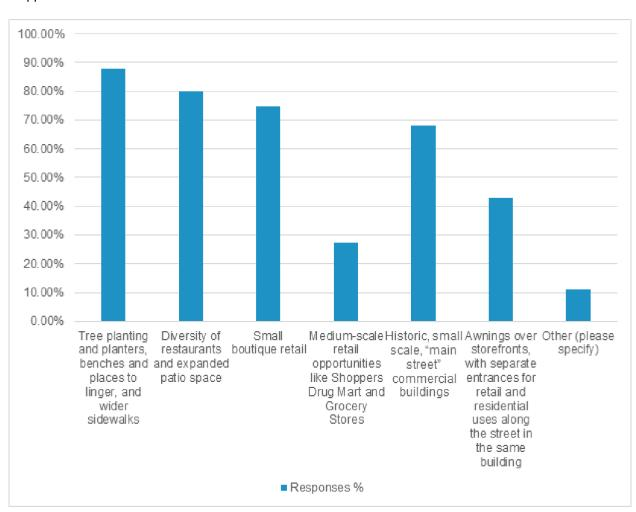
Respondents	Response Date	Yes (please specify)	Tags
		The opportunity to replicate the Carrot	
		Common alcove - very important	
506	Dec 01 2020 11:00 PM	community gathering spot	n/a
		I think the plan to increase density	
		while reducing lanes through the	
		Complete Streets is a recipe for grid	
		lock. Studies on how increased	
		density would impact infrastructure	
507	Dec 01 2020 09:36 PM	and transportation is important.	n/a
		enough safe parking spots off	
		Danforth, also widen the on-street	
		parking spots - they are not wide	
		enough to feel safe on the drivers	
		AND passenger side at the same time	
E08	Dec 01 2020 08:41 PM	-especially for children, seniors and those with accessibility needs	n/a
500	Dec 01 2020 00.41 FW	those with accessibility fleeds	11/a
		Maintaining neighborhood "character"	
		isn't necessary. Aim should be to	
509	Dec 01 2020 08:34 PM	improve the neighborhood	n/a
		density - this city is being over	
510	Dec 01 2020 08:27 PM	developed and too densified	n/a
		Size of business, so that large	
		businesses don't crowd out small	
511	Dec 01 2020 06:33 PM	businesses	n/a
		Relationship of buildings to the sky	
512	Dec 01 2020 06:28 PM	and how much light is available.	n/a
	D 04 0000 05 00 D14	Making sure there is sufficient space	/ -
513	Dec 01 2020 05:38 PM	for cyclist	n/a
F4.4	Dog 01 2020 04:09 DM	People - singles, family, age ranges,	n/o
514	Dec 01 2020 04:08 PM	income ranges	n/a
		City needs to consider how "character" in the Toronto context	
		often stems from the historic and	
		ongoing racism and discrimination	
515	Dec 01 2020 03:52 PM	that zoning bylaws uphold.	n/a
313	DCC 01 2020 03.32 FIVI	mat zoning bylaws upriolu.	11/4



## Q 36. What elements of the Character Areas are most appealing to you?

Select all that apply

Answered 1936 Skipped 591







## **Community Meeting 3 Survey Results**

Answer Choices	Responses %	Responses #
Tree planting and planters, benches and places to linger, and wider sidewalks	87.81%	1700
Diversity of restaurants and expanded patio space	79.91%	1547
Small boutique retail	74.64%	1445
Medium-scale retail opportunities like Shoppers Drug Mart and Grocery Stores	27.17%	526
Historic, small scale, "main street" commercial buildings	68.13%	1319
Awnings over storefronts, with separate entrances for retail and residential uses along the street in the same building	42.87%	830
Other (please specify)	10.90%	211

Respondents	Response Date	Other (please specify)	Tags
1	Jan 25 2021 12:23 PM	Condos	n/a
2	Jan 24 2021 12:49 PM	The midrise building guidelines are great and should be as of right throughout the neighbourhood	n/a
		Cultural character of Greektown and the emerging mix of cultures happening such as the cluster of Ethiopian restaurants near	
3	Jan 23 2021 07:21 PM	Coxwell.	n/a
4	Jan 23 2021 11:40 AM	Significantly more residential density is needed. This is a subway corridor. At least 6 stories by right along the entire danforth corridor. Anything less is exclusionary zoning.	n/a
		I like benches and window flower boxes, but not trees and sidewalk planters which waste sidewalk space. Fortunately, there is enough greenery in the nighbourhood not to miss a few scraggly trees on the Danforth, and	
	Jan 22 2021 06:03 PM	which are poorly maintained anyway.	n/a
	Jan 21 2021 04:43 PM	bike racks!	n/a
7	Jan 21 2021 01:37 PM	More brick, less glass on facades	n/a
8	Jan 21 2021 12:09 PM	low-rise buildings that retain the areas' characters and do not overshadow Danforth Av.	n/a
		Diversity of uses within a consistent urban	
9	Jan 20 2021 02:33 PM	form.	n/a
10	Jan 19 2021 10:41 PM	Benches are very importantneed more benches with proper backs comfortable	n/a
11	Jan 19 2021 05:41 PM	Public Square/Parkette spaces as a specific category; also entertainment venues (such as Danforth Music Hall, but in the future, at least one cinema would be nice!)	n/a
12	Jan 19 2021 02:40 PM	Public washrooms and water fountains	n/a
13	Jan 18 2021 09:02 PM	bicycle parking, storage, and lanes; ramps and other features for accessibility;	n/a
14	Jan 18 2021 07:17 PM	Density. Now is the time to build a sustainable Toronto for the future by allowing as many people as possible to live in close proximity to transit.	n/a
15	Jan 18 2021 05:21 PM	Abundance of independently owned retail is attractive and I also like the relative paucity of chain stores	n/a
16	Jan 16 2021 11:59 PM	variety of services/retail that allows me to shop locally by bicycle or walking	n/a
17	Jan 16 2021 09:51 PM	more uniformity in colour and curbside appeal	n/a

Respondents	Response Date	Other (please specify)	Tags
<u>-</u>	Jan 16 2021 09:12 PM	Small town feel	n/a
	0411 10 2021 00112 1 IVI	food and produce markets extending onto	11,4
19	Jan 16 2021 06:25 PM	street	n/a
	0 10 202 1 00.20 1	Native plants, shrubs, fruit trees, small food	.,, =
20	Jan 15 2021 07:05 PM	gardens or food forests	n/a
		Affordable housing. Ethnically diverse	., .
21	Jan 15 2021 07:03 PM	business.	n/a
	Jan 15 2021 02:42 PM	Bike lanes	n/a
	Jan 15 2021 02:29 PM	Walkability	n/a
		resto diversity but i dont care for the patio	
24	Jan 14 2021 05:17 PM	soace	n/a
		shady areas in the summer where you can	
		linger for a cool drink without having to sit on	
25	Jan 14 2021 05:11 PM	a patio	n/a
		I don't understand why "awnings" and	
		"retail/residential entrances" to the street are	
		in the same item, so having trouble	
		answering that one. Awnings can be	
		appealing. Usually their attractiveness	
		depends on the brand/signage. Residential	
		use along the street is appealinguseful and	
		supportive of public space when it's a	
00	In 44 0004 05:00 DM	doorway to a staircase, but not when it's a	
20	Jan 14 2021 05:02 PM	strip of private condo/townhouse doors/yards.	11/a
		I strongly think that densification and more-	
		than-low-rise buildings should be allowed and	
		given priority, either being incorporated into	
		character components via building facades,	
27	Jan 13 2021 08:05 PM	or dispensing with heritage requirements.	n/a
		, , , , , , , , , , , , , , , , , , , ,	
		I liked the idea of promoting 4-6 storey mixed	
28	Jan 13 2021 12:58 PM	retail/residential buildings along the street	n/a
		cheap, locally owned resto, local grocery	
29	Jan 13 2021 10:11 AM	markets, local bars & cafes	n/a
		Much higher densities, building heights,	
		flagship developments at major intersections	
		and subway nodes, especially Broadview and	
30	Jan 12 2021 04:21 PM	Danforth	n/a
	10.000445.55.5	All the above but not patios, they block the	,
31	Jan 12 2021 12:20 PM	already narrow sidewalk	n/a
		Medium-scale (mainstream) grocery stores	
	I 44 0004 00 00 D11	that meets the financial demographics of the	
	Jan 11 2021 09:36 PM	mixed income neighbourhood.	n/a
		More mixed use buildings - live, work play.	n/a
34	Jan 11 2021 08:20 PM	Venues such as the Danforth Music Hall	n/a

Respondents Response Date	Othe	r (please specify)	Tags
		small businesses that meet everyday	- <b>3</b> -
<b>35</b> Jan 11 2021 07:4		s, for example, Moberly Natural Foods	n/a
<b>36</b> Jan 11 2021 06:2		r and texture to the streetscape	n/a
00 0011 11 2021 00.2		ed sidewalks and/or outdoor heaters	Π/α
<b>37</b> Jan 11 2021 03:1		g the winter months/in cold weather	n/a
<b>37</b> 3411 11 2021 33.1		to force landlords to clean up poorly	II/α
		tained and ugly facades all along	
<b>38</b> Jan 10 2021 01:1		orth to Victoria Park	n/a
36 Jan 10 2021 01.		the diverse and unique shops and	II/a
		urants thriving. Transit is excellent but	
		make sure there is enough parking,	
		<u> </u>	
20 lon 10 2021 12:1		r traffic flow to encourage consumers to	2/2
<b>39</b> Jan 10 2021 12:1		e to this area and enjoy.	n/a
		ot against medium scale retail, but I	
		want to favour this type of development	
10 1 10 0004 44 4		is been the case with the downtown	,
<b>40</b> Jan 10 2021 11:4		o development.	n/a
		FORTH IS KNOWN FOR ITS SHOPS	
		CH ARE STRUGGLING. IF WE LOSE	
11 1 10 0001 11 0		BUSINESSES THE DANFORTH WILL	,
41 Jan 10 2021 11:3		HAVE ANYTHING LEFT	n/a
<b>42</b> Jan 09 2021 09:3		ssional, start-up spaces & facilities	n/a
42		Ma and Pa" character of this area, which	,
<b>43</b> Jan 09 2021 08:5		ign of diversity, is huge draw	n/a
44 1 00 0004 00 0		ty of shops, services, restaurants	,
<b>44</b> Jan 09 2021 06:3		rred- few chains/big box	n/a
<b>45</b> Jan 09 2021 01:1		se buildings	n/a
<b>46</b> Jan 09 2021 12:5			n/a
<b>47</b> Jan 09 2021 11:1			n/a
		ty of materials and sizes. No exhaust	
		directed to the street (like most new	
		ngs and fast food restaurants). Doors	
		open at grade with no step. Significant	
<b>48</b> Jan 09 2021 09:0		ng with no lifestyle graphics.	n/a
		anent bike lanes to promote a healthier	
		nto and provide transit relief (especially	,
<b>49</b> Jan 08 2021 07:1		g this pandemic)	n/a
<b>50</b> Jan 08 2021 10:4		9	n/a
		acter area C includes residential: single	
		y housing, apartments, townhouses,	
		detached. It belongs with character	
		A. Please come and have a walk	
	arour	nd. This is appalling that you are doing a	
		and aren't considering the entire	
<b>51</b> Jan 08 2021 09:1		bourhood	n/a
		that the area isn't over-run with foreign-	
		chain stores, or too many fast-food	
<b>52</b> Jan 07 2021 05:1	2 PM  chain	S.	n/a

Respondents	Response Date	Other (please specify)	Tags
respondents	response bate	Diversity of building sizes and architecture,	Tugs
		particularly with respect to architecture as	
<b>5</b> 2	Jan 07 2021 11:52 AM	art/design as opposed to simply for function.	n/a
33	Jan 07 2021 11.32 AW	Independent businesses given	II/a
EA	Jan 06 2021 12:58 AM	priority/preference over chains/big box	n/a
34	Jan 00 2021 12.30 AW	priority/preference over chains/big box	II/a
		Trees and planters, small retail stores and	
		some grocery stores. Shoppers Drug Mart is	
		useful, but it would help if they maintained	
		the character of the surrounding facades,	
EE	Jan 06 2021 12:20 AM	and use more subdued materials and lighting.	n/o
55	Jan 00 2021 12.20 AW	All of it! It's the mix that is so satisfying and	II/a
		, ,	
EC	lon 05 2021 04:54 DM	useful - I need the Shoppers and the	n/a
56	Jan 05 2021 04:54 PM	boutique optician.	11/4
E7	Jan 05 2021 03:39 PM	Privately owned businesses, low building	n/a
5/	Jan 05 2021 05:39 PM	heights	n/a
		I don't know if this applies to this section but	
		nothing about retail diversity can happen without addressing the egregiously high	
EO	lan 05 2021 02:51 DM		n/a
	Jan 05 2021 02:51 PM Jan 05 2021 02:24 PM	rental rates along Danforth.	n/a
		<b>J</b> ,	
60	Jan 05 2021 01:16 PM	New Building Design Requirements	n/a
C4	lam 05 0004 40.00 DM	bad quality for cycling from Danforth to	2/2
01	Jan 05 2021 12:38 PM	Riverdale Park	n/a
		Opportunity for high rise development	
60	Jan 05 2021 12:07 PM	overlooking the Don Valley and the Bloor Viaduct.	n/a
02	Jan 05 2021 12.07 PW	Not just "small boutique retail", small non-	II/a
		boutique, non-luxury, regular everyday retail	
62	Jan 05 2021 11:09 AM		n/a
	Jan 05 2021 11:09 AM		n/a
04	Jan 05 2021 10.55 AW		II/a
		Concerned about future of TDSB lands, plus	
		the extended recreational/Riverdale park and the cultural facilities, such as the TPL	
		Riverdale branch at Broadview & Gerrard.	
		That whole block of land east of the valley,	
		plus the east side of the park in	
		Cabbagetownthis huge block of various	
		categories of public lands should remain	
C.F.	lon 05 2024 40:42 AM	public, not handed off to developers or	n/o
65	Jan 05 2021 10:42 AM	gondolas.	n/a
		Low rise residential (maximum six stories).	
		Cohesive and integrated "look and feel" of	
		beautification efforts, as well as many	
		efforts/installations not sparse looking efforts, spread out. Beautification efforts	
		(murals, landscaping, planters, etc.) need to	
CC	Jan 05 2021 09:53 AM	be consistently maintained.	n/a
00	Jan 05 202 1 08.55 AM	De consistently maintained.	11/a

Respondents	Response Date	Other (please specify)	Tags
		small retail for necessities - i.e. independent	
		drug stores, independent grocery stores,	
67	Jan 05 2021 09:28 AM	convenience stores, delis	n/a
		Keep local businesses with wide range of	
		products from cheap like Canadian outlet to	
		higher end carrot common for local buying -	
68	Jan 05 2021 07:44 AM	less tourism	n/a
69	Jan 04 2021 11:07 PM	More pedestrian friendly	n/a
		There are MORE THAN ENOUGH Shoppers	
		Drug Marts. They are terrible for the	
70	Jan 04 2021 08:45 PM	streetscape. Please do not add anymore.	n/a
		Higher buildings which maintain the character	
71	Jan 04 2021 08:05 PM	of the street	n/a
		I don't think the sidewalks need to be any	
72	Jan 04 2021 07:35 PM	wider.	n/a
73	Jan 04 2021 07:32 PM	small business	n/a
74	Jan 04 2021 06:17 PM	Public Art, murals, sculptures, etc	n/a
		stores that sell cultural material eg. books,	
75	Jan 04 2021 05:55 PM	music, art	n/a
		retain these but add additional	
		height/residential above8 storey/midrise is	
76	Jan 04 2021 05:48 PM	fine.	n/a
		Longstanding public spaces such as The	
		Danforth Music Hall, multi-purpose churches,	
		Pape and Coxwell library branches and	
		ethnic neighbourhoods Greektown, Little	
77	Jan 04 2021 05:41 PM	Ethiopia	n/a
		I believe that diversity of restaurants is where	
		things have moved but the core of Character	
		Area A was always Greektown which is	
		starting to fade as more Greek oriented	
		establishments are closing. You cannot	
		force it to remain Greek but it was a draw for	
		that area. In order for the Danforth to	
		continue to draw interest it needs to maintain	
		a "village" character with a more unified	
78	Jan 04 2021 05:40 PM	streetscape.	n/a
		I am happy the way the Danforth was not	
79	Jan 04 2021 05:39 PM	what you did	n/a
		Some medium scale. But not a lot. Also -	
		informal, I fenced patios. Chairs in front of	<u>,</u>
	Jan 04 2021 05:32 PM	stores.	n/a
81	Jan 04 2021 05:30 PM	Beautification of buildings and sidewalks.	n/a

Respondents	Response Date	Other (please specify)	Tags
		I fear these very qualities of restaurant	
		diversity are threatened. In addition to food	
		chains locating there have been many	
		cannabis retailers that have opened through	
		the pandemic. There are many stories from	
82	Jan 04 2021 05:29 PM	Broadview to Jones.	n/a
83	Jan 04 2021 05:26 PM	2 storey height limit	n/a
84	Jan 04 2021 05:22 PM	walkability interest and diversity	n/a
85	Jan 04 2021 04:59 PM	public artworks	n/a
		Keep the old buildings, stop the square box	
		buildings and stores and no more than 4	
86	Jan 04 2021 04:53 PM	storeys.	n/a
		restaurants and patios are fine, but they	
		often encroach on the neighbouring	
		residential community harming it and the	
87	Jan 04 2021 04:52 PM	Danforth	n/a
		Safer bike lanes. Businesses were throwing	
		snow on bike lanes in December and people	
		were walking or stepping into bike lanes in	
		summer. Also have a mi I I'm speed limit for	
88	Jan 04 2021 04:37 PM	·	n/a
	0411 0 1 202 1 0 1101 1 III	KEEP THE BUILDINGS LOW RISE - ALL	117 G
89	Jan 04 2021 04:29 PM	ALONG THE DANFORTH	n/a
	0411 0 1 202 1 0 1120 1 W	Historically, Area C also had bathrooms to	11/4
		ensure people could be out in the city - this	
90	Jan 04 2021 04:24 PM	would be a public service	n/a
		more height to buildings to allow for more	,
91	Jan 04 2021 04:20 PM	residential above storefronts	n/a
	0 0 . 202 . 020	High density 20 story building with lots of	. ,,
92	Jan 04 2021 04:19 PM	parking	n/a
	Jan 04 2021 04:14 PM	density. optimize density.	n/a
	Jan 04 2021 03:44 PM	Just stop. Save our City!	n/a
	5 5 · 252 · 55 · 1 · 1 · 1 · 1	Limitation of retail/service spaces that are	
		specific to one group of society ( limit #	
		cannibis stores/methadone	
95	Jan 04 2021 03:34 PM	clinics/bars/daycares etc) a mix is essential.	n/a
		areas like carrot common that provide	
		ACCESS THROUGH to danforth from	
96	Jan 04 2021 11:45 AM	surrounding streets	n/a
	J 0 1 202 1 11110 7 1111	Mixture of 2-3 storey buildings with	4
		*potential* for taller set-back residential	
97	Jan 04 2021 10:57 AM	additions above (8-10 storeys);	n/a
	5 5 / 252 / 10.07 / W	Get rid of the bike lanes so that business can	4
		have their clients back. People cant get to	
98	Jan 04 2021 10:56 AM	their appts.	n/a
	Jan 03 2021 09:41 PM		n/a
- 33	5417 00 2021 00. <del>1</del> 11 W	TOOG TI GOILO	.,,u

Respondents	Response Date	Other (please specify)	Tags
		There is nothing good about the whole thing.	
100	Jan 03 2021 09:36 PM	It is a useless and withering project	n/a
101	Jan 03 2021 09:14 PM	Increased housing above store fronts	n/a
102	Jan 03 2021 08:09 PM	People talk to each other frequently.	n/a
103	Jan 03 2021 08:01 PM	Bicycle lanes	n/a
104	Jan 03 2021 07:55 PM	H	n/a
		Buildings that are less than four or five	
105	Jan 03 2021 01:55 PM	stories high	n/a
106	Jan 03 2021 05:17 AM	Mixed use housing/retail	n/a
		Liimited medium-scale pportunities ( like	
		Shoppers, LCBO, Loblaws on Broadview),	
	Jan 02 2021 10:48 PM	but not too maany.	n/a
	Jan 02 2021 09:41 PM	More public seating areas are needed	n/a
	Jan 02 2021 03:36 PM	Removal of McDonald's	n/a
110	Jan 02 2021 03:06 PM	ability to bike / lock bike to shop	n/a
		That the buildings aren't massively tall,	
	Jan 02 2021 03:05 PM	allowing smaller businesses to stay afloat	n/a
	Jan 02 2021 10:26 AM	Wider roads for cars no bike lanes	n/a
113	Jan 02 2021 08:39 AM	Ask whether traffic moves	n/a
		Green spaces are good but that means you	
		stop building more, less is more for green	
		spaces. Also have the city workers not bill the	
		public purse for "watering" a tree stump when	
		in fact they are out shopping for private	
	Jan 01 2021 01:22 PM	reasons or any other reasons.	n/a
115	Jan 01 2021 11:52 AM	Walking areas - but getting reduced.	n/a
		Maintaining the "character" of the Danforth	
		by using integrated building design/style and	
		height, and affordable to young people,	_
116	Dec 31 2020 12:56 PM		n/a
	<b>D</b> 00 0000 00 00 <del>D</del> 111	integration of the parking/parkettes north of	,
117	Dec 30 2020 09:30 PM		n/a
	D 00 0000 00 07 7::	I would like to see public squares with	,
118	Dec 30 2020 08:37 PM	restaurants and shops lining them	n/a

Respondents	Response Date	Other (please specify)	Tags
	· ·	avoid big box store formats. Uses like the	J
		Drug Mart are ok only if its confined to street	
		level, has a low floor to ceiling height and	
		must have other uses on floors above (i.e.	
		some commercial but mandated residential	
		too). Force them to partner with developer or	
		· ·	
		agency that provides housing Avoid big box	
		store formats. Uses like the Drug Mart are	
		ok only if its confined to street level, has a	
		low floor to ceiling height and must have	
		other uses on floors above (i.e. some	
		commercial but mandated residential too).	
		Force them to partner with developer or	
		agency that provides housing. Historic, small	
		scale "main street" commercial bldgs, of	
		sufficient architectural merit, could be	
		incorporated as a component of new	
	Dec 30 2020 06:17 PM		n/a
120	Dec 30 2020 05:31 PM		n/a
		Park squares on the street between	
121	Dec 30 2020 04:15 PM	Donlands and Greenwood.	n/a
		Winter use too needs to be incoporporated	
122	Dec 30 2020 03:59 PM	can one walk a dog & sit	n/a
		wide side walks for two peopl to walk side-by-	
		side. Patios have extended to far on	
123	Dec 30 2020 02:31 PM	sidewalks.	n/a
		During Covid I have been walking along the	
		lanes directly north of the Danforth. They are	
		full of character, but, as noted, mostly	
124	Dec 30 2020 02:05 PM	disappear west of Pape.	n/a
125	Dec 30 2020 01:28 PM	the sidewalks are wide enough	n/a
		green spaces and public squares along	
		Danforth, to add variety of activity, height,	
126	Dec 30 2020 12:17 PM	space and experience.	n/a
127	Dec 30 2020 11:46 AM	Trees!	n/a
		Withrow Park and Riverdale Park enhance	
		our lives. We consider them part of our own	
		living space, and they have been	
		indispensable during lockdown. I hope they	
		will be enhanced. In terms of public buildings,	
		could the city please, please provide	
		unlocked but safe public bathrooms. This has	
		been a significant problem for the community	
		during lockdown. We can't go outside without	
128	Dec 29 2020 01:32 PM		n/a
120	1 = 1 = 1 = 0 2 1 111	Interesting architecture and much more	
129	Dec 29 2020 12:04 PM		n/a
		J '9'	

Respondents	Response Date	Other (please specify)	Tags
		More mixed use residential/commercial	
130	Dec 29 2020 11:43 AM	developments less than 10 storeys.	n/a
131	Dec 29 2020 10:08 AM	More midrise condos needed	n/a
132	Dec 29 2020 09:24 AM	I like the ethnic character	n/a
		Independent shops but not expensive	
133	Dec 24 2020 12:43 PM	'boutique' shops.	n/a
134	Dec 19 2020 10:09 PM	Small outdoor fruit/veg markets	n/a
135	Dec 19 2020 02:43 PM	Animal accessibility and inclusion	n/a
		A) It should be easy to travel and get needed	
136	Dec 13 2020 08:33 PM	items B) It could be fun doing A).	n/a
		The Pilot has conflicts in use of the sidewalks	
		- patios allowed where existing planters are	
137	Dec 13 2020 01:50 PM	<b>J</b> .	n/a
		Mixed use of commercial and residential, with	
138	Dec 12 2020 07:05 PM	taller residential buildings	n/a
		An environment that encourages people to	
		slow down, sit, talk share smile. If there is	
		room, pretty murals can be good. Soothing	
		music in some places can cause people to	
139	Dec 12 2020 03:46 PM		n/a
		Integration of well-designed mid-scale	
	D 40 0000 40 44 DM	residential, expanding on the above store	,
	Dec 12 2020 12:14 PM	1	n/a
	Dec 12 2020 10:54 AM	. ,	n/a
142	Dec 12 2020 09:32 AM	Sunlight	n/a
		break up all the cement to allow tress to thrive - not containers or make the containers	
142	Dec 12 2020 09:08 AM		n/a
		Commerical on ground floor of apt buildings	n/a
144	Dec 12 2020 07.20 AM	Chinese, Greek, and Ethiopian cultures	II/a
145	Dec 11 2020 10:46 PM	·	n/a
143	Dec 11 2020 10.40 1 W	No more Shoppers Drug Mart except the	II/a
		Loblaws that is there. That is the single	
		biggest store that should be in the	
146	Dec 11 2020 09:57 PM		n/a
110		Toronto is known for its neighbourhoods and	•
		access to them. The initial try has destroyed	
		this. Larger condo's destroy a	
		neighbourhood. Look at the Beach disaster	
		with unchecked flat, cheaply built,	
		nonconforming buildings where the retail	
		space is so expensive that everything is	
147	Dec 11 2020 09:48 PM	, , , , , , , , , , , , , , , , , , , ,	n/a
		None at the expense of street parking and	
		car lanes. Do not want this area to be only	
148	Dec 11 2020 09:13 PM	bike and pedestrian access.	n/a

Respondents	Response Date	Other (please specify)	Tags
		Shoppers drug mart section near broad view	
		too big on streets cape makes walking past it	
149	Dec 11 2020 08:32 PM		n/a
		greater densities and heights on Danforth	
		while retaining buildings of design or	
150	Dec 11 2020 08:18 PM	historical value	n/a
151	Dec 11 2020 12:42 PM	Greekness	n/a
152	Dec 10 2020 04:21 PM	Nothing over three stories	n/a
		the sidewalks are already generously wide,	
153	Dec 10 2020 03:16 PM	they don't need widening.	n/a
		If we're going to flood sidewalks with stuff, it	
		would be nice to see an increase in places to	
		sit and wait (with an overhead covering to	
		protect from the sun and weather), for those	
		waiting for someone they're with to shop,	
	Dec 10 2020 01:24 PM	•	n/a
155	Dec 10 2020 10:41 AM		n/a
		No presence of high rises is very appealing	_
		to the neighbourhood feel	n/a
157	Dec 08 2020 07:18 PM	Just leave things alone!!	n/a
		Please limit box stores and restaurant	
		chains, they are destroying the character of	
158	Dec 07 2020 05:00 PM	this street.	n/a
4	D 07 0000 00 40 D14	The Danforth Music Hall. Nothing matters	,
		more to me in this city than live music venues.	
160	Dec 07 2020 11:21 AM	Nice road to drive along	n/a
		More pedestrian street crossings, more	
404	D 00 0000 00.50 DM	public spaces to gather (squares,	
161	Dec 06 2020 09:52 PM	'	n/a
		small parkettes (i.e. public space) with plants	
		where people can sit - gives a more lively	
160	Doo 06 2020 06:16 DM	and relaxed feel, rather than simply street to run errands	n/o
	Dec 06 2020 06:16 PM Dec 06 2020 04:35 PM		n/a n/a
103	DCC 00 2020 04.33 FIVI	Public space that isn't just green space, like	II/A
164	Dec 06 2020 02:52 PM	Alexander Parkette and Carrot Common.	n/a
	Dec 06 2020 02:00 PM		n/a
103	200 00 2020 02.00 T W	I will repeat my comments regarding by law	1η.α
		required patio fencing for licenced	
		businesses it's silly and diminishes the	
166	Dec 06 2020 12:14 PM	,	n/a
.00	_ 55 55 2525 (Z.1111 W	Keeping buildings low rise, forbidding garish	,
167	Dec 06 2020 09:27 AM		n/a
		Diversity of businesses in terms of both	
		offerings and ethnic culture; historic plaques /	
168	Dec 06 2020 08:56 AM		n/a
		Public services like libraries	n/a

Respondents	Response Date	Other (please specify)	Tags
		Crime control is missing. We now see open	
		drug deals on the Danforth sidewalk. Public	
		drunkenness. Arrogant bikers and	
		pedestrians with no respect for other or the	
170	Dec 05 2020 10:39 PM	rules. Bring back good behaviour.	n/a
		Community services, parks, and other public	
171	Dec 05 2020 10:02 PM	spaces / supports.	n/a
		I'd hate to see franschises taking over this	
172	Dec 05 2020 08:18 PM	place and buildings growing taller	n/a
		Not expanded patios, these already occupy	
173	Dec 05 2020 01:43 PM	too much of a limited sidewalk	n/a
		How do we increase vertical density? I hate	
174	Dec 05 2020 01:39 PM	the low big box LCBO and Shoppers!	n/a
		Solar powered street lights like they have on	
175	Dec 05 2020 01:34 PM		n/a
		Grocery should be prioritized, but small	
		businesses should be given priority over	
176	Dec 05 2020 12:28 PM		n/a
		Like the fact that Donlands to Broadvies,	
		there are no high buildings and it looks like a	
		town. You can see the sky. It feels like a	
		small community. Once this changes, it will	
177	Dec 05 2020 12:23 PM	become very sterile.	n/a
		Accessibility featuresthat have actually been	
		pre-tested with people with various	
		disabilities (e.g., just providing ramps to	
		buildings is simple not good enough; many	
4=0	D 05 0000 40 04 DM	more accessibility features need to be	,
178	Dec 05 2020 12:21 PM	· · · · · · · · · · · · · · · · · · ·	n/a
		TDSB owns too much underutilised land.	
		This neighbourhood has a large French	
		speaking population and they need land for	
470	Doo 05 2020 44:20 AM	schools. School land should be prioritized for	n/o
179	Dec 05 2020 11:28 AM	Viamonde and MonAvenit school boards.  Keep parking on Danforth and Broadview	n/a
100	Dec 05 2020 12:11 AM	and reduce parking on residential streets.	n/a
	Dec 04 2020 12:11 AM Dec 04 2020 11:30 PM		n/a
	Dec 04 2020 11:30 PM Dec 04 2020 09:27 PM		n/a
102	DCC 07 2020 03.21 F W	Limited height of buildings for visual	II/Q
183	Dec 04 2020 08:48 PM		n/a
	Dec 04 2020 08:24 PM	,	n/a
104	2 3 3 1 2 2 2 3 3 3 7 1 W	Not retail in new denser buildingsthese	🔾
		retail frontages are sterile and have no	
185	Dec 04 2020 07:58 PM	_	n/a
	Dec 04 2020 07:36 PM		n/a
		Mid rise buildings that make better use of	
187	Dec 04 2020 07:05 PM	_	n/a
		Places for small non-retail businesses	n/a

Respondents	Response Date	Other (please specify)	Tags
		NO MORE box stores and fast food.	3
		Prioritize unique dinning, shopping and	
189	Dec 04 2020 02:31 PM		n/a
100	D00 01 2020 02:011 W	Heritage Architecture, BIA brands and	II/ C
190	Dec 04 2020 10:51 AM		n/a
130	DCC 04 2020 10.51 AW	Tall condos to bring invested home owners of	Π/α
		means into the neighbourhood. 800-1000 sq	
101	Dec 04 2020 03:04 AM		n/a
191	Dec 04 2020 05.04 AW	physical and economic accessibility -	II/a
102	Doc 03 2020 07:56 DM	prioritize marginalized community members	n/a
	Dec 03 2020 07:02 PM		n/a
	Dec 03 2020 07:02 PM Dec 03 2020 06:35 PM	J	n/a
154	Dec 03 2020 00.33 PW		II/a
		All of the above, but to reiterate the	
		importance of streetscapes that feel "human	
		scale", that do not cast massive shadows,	
		that contribute to foot traffic at most hours of	
405	D 00 0000 00 00 DM	the day (important for women re: safety at	1
195	Dec 03 2020 06:23 PM	3 3	n/a
400	D 00 0000 05 00 DM	increased density to provide more low rise	,
	Dec 03 2020 05:22 PM	·	n/a
197	Dec 03 2020 02:23 PM		n/a
		Could have large scale developments that	
		break down into desired at grade level small	
	Dec 03 2020 12:39 PM	·	n/a
		limit the number of medium sized retail.	n/a
200	Dec 02 2020 08:33 PM	, ,	n/a
		Areas where mid-rise, density are being	
	D 00 0000 04 40 D14	incorporated (the former Beer Store site	,
201	Dec 02 2020 01:16 PM	<b>5</b> ,	n/a
		Ability to live, work, and play, and grant that	
202	Dec 02 2020 12:34 PM	access to more peoplethrough densification.	n/a
		I live in area A. Its changed a lot over the	
		years. High rents have driven out many of	
		the small businesses, to be replaced with	
		cheap eateries, and a few more upscale	
		restaurants. I think its important that the area	
		remain focused on locally owned businesses,	
		including the grocery stores like Foodland	
	Dec 02 2020 10:05 AM	3	n/a
204	Dec 01 2020 11:00 PM		n/a
		The heritage buildings and churches, I love	
		the Church on Gough and Danforth it stands	
205	Dec 01 2020 09:36 PM	out and reminds me of Europe	n/a
		Laneways behind businesses to facilitate	
		deliveries and store wate/garbage/recyclables	
207	Dec 01 2020 08:34 PM	Low street noise, low pollution	n/a

## Danforth Study - Community Meeting 3 Survey

Respondents	Response Date	Other (please specify)	Tags
208	Dec 01 2020 06:33 PM	Biking safety - seperated lane	n/a
		Lots of daylight on the sidewalks. Especially	
209	Dec 01 2020 06:28 PM	in the winter.	n/a
210	Dec 01 2020 06:20 PM	none	n/a
		A caveat to stores such as Shoppers and major grocery chains: While they are useful for those who live in the area there should not be too many of them. Also, is there a way to not have the retail all end up being large	
211	Dec 01 2020 02:33 PM	chains such as Tim Hortons, Subway, etc.	n/a



**Community Meeting 3 Survey Results** 

## Q 37.If you found a Character Area to be less appealing, please tell us why in 10 words or less.

Answered 535

Skipped 1992

Respondents	Response Date	Responses	Tags
	Jan 25 2021	Area B is less appealing for several reasons:  - Density and trendiness of restaurants and shops (somewhat subjective, depends on the individual)  - With the exception of the lot at Playter Boulevard (which should be developed as high rise housing!) there isn't a single surface parking lot fronting Danforth on either side between Broadview and Jones. This contributes massively to the walkability and neighbourhood feel of Area A. The Square Boy lot (technically in Area A) is a psychological marker of the end of the strip and a change to a more suburban built form. The surface lots in Area B should all be developed into affordable and market rate housing to	
	12:07 AM Jan 24 2021 07:42 PM	address the affordability crisis.  Shoppers Drug Mart and Chain Grocery stores: We need to support small businesses!	n/a n/a
	Jan 24 2021 12:49 PM	Some stretches are run down because they're trapped in their current form due to overly restrictive zoning and plans. Subway lines should be bustling places full of people, the zoning needs to be relaxed to permit more intensification as of right. Neighbourhood character requires people.	n/a
4	Jan 23 2021 07:21 PM	Many of the buildings are run down, and are underdeveloped for an area right over a major subway line. The whole street needs to be upzoned to allow for more residential and commercial uses!	n/a
5	Jan 23 2021 04:07 PM	Lots of big retailers present	n/a
6	Jan 23 2021 12:03 PM	I hope Area B will be more like Area A in the future With predominantly low-rise housing complexes with store fronts, plenty of trees, permanent bike lanes, wider side-walks.	n/a
7	Jan 22 2021 06:03 PM Jan 22 2021	Panhandlers, graffitti, dog poop, uncleared snow on sidewalks, slush & puddles at street corners and fences around outside eating patios  Park at Coxwell (south) is depressing. Some areas feel	n/a
8	04:55 PM	unsafe.	n/a
9	Jan 22 2021 01:03 PM Jan 22 2021	Clean, plants/flowers, places to sit  Road safety and pedestrian safety structure and street	n/a
10	10:47 AM	furniture's to be increased.  Giant parking lots inhibit walkability. Reflective low-E glass with no entrance into shops completely kills character. (I	n/a
11	Jan 22 2021 10:37 AM	know we need to be energy-conscious, but not at the cost of a horrible street-level experience.)	n/a

Respondents	Response Date	Responses	Tags
respondents	response Bate	Character Area C is full of ugly and distracting billboards at	rags
		the top of the DVP on-ramp, including at least one illegal	
	Jan 22 2021	billboard. (Source:	
12	12:47 AM	http://www.publicspace.ca/illegal_billboards)	n/a
	Jan 21 2021		,
13	04:43 PM	High rises	n/a
14	Jan 21 2021 04:06 PM	Pape to Greenwood is rundown and unattractive. There is no	n/a
14	Jan 21 2021	reason to go there.	II/a
15	01:37 PM	Buildings on danforth shouldn't be limited to 2-4 stories.	n/a
	Jan 21 2021		,
16	12:09 PM	keep 8 - 9 storey condos to a minimum, please	n/a
	Jan 21 2021		
17	09:40 AM	there are already 1000 Shoppers Drug Marts	n/a
	Jan 20 2021		,
18	09:30 PM	Long spans of unoccupied storefronts.	n/a
40	Jan 20 2021 04:19 PM	Cheap-looking modern light fixtures on Danforth 1 block east of Broadview.	n/a
19	04. 19 FW	Prefer less main stream commercial on the more touristy	II/a
	Jan 20 2021	parts. those larger retail could work in a scaled down	
20	03:23 PM	boutiquier version	n/a
	Jan 20 2021	Automotive sales and service uses should be limited. Scale	
21	02:33 PM	and access for these uses should be limited.	n/a
		Low rise buildings shouldn't be preserved unless the	
	Jan 20 2021	storefronts are integrated into a larger project. Densities	
22	08:58 AM	should be increased.	n/a
		where there are stores that close at 6 p.m. it does not add	
		life to the Danforth. we need stores open early to late for life on the street and to make this place remain a	
		DESTINATION. restaurants, cafes, shops open late - create	
	Jan 19 2021	a 'village' vibe or a thriving artistic healthy area to live and	
23	10:41 PM	visit	n/a
	Jan 19 2021		
24	09:14 PM	No big chains, support local	n/a
		Broadview. It's a total mess for pedestrians and cyclists; the	
	lon 10 2021	City needs to eliminate the parking, lower the speed limit,	
25	Jan 19 2021 08:57 PM	and install protected bike lanes and/or a dedicated streetcar right of way.	n/a
25	Jan 19 2021	right of way.	11/4
26	08:43 PM	Too many cars	n/a
		Character Area C because it has no character. Also, the car-	
	Jan 19 2021	oriented businesses and the large seniors tower near	
27	08:09 PM	Greenwood in Area B really kill the streetlife.	n/a
	Jan 19 2021	The west area, the DVP on-ramp has to go, that traffic can	
28	05:41 PM	be managed by other means.	n/a
200	Jan 19 2021	character area B is less appealing but is more interesting	2/2
29	04:51 PM	than area A	n/a

Respondents	Response Date	Responses	Tags
respondents	Jan 19 2021	Remove parking lots, car dealerships and auto garages	Tugu
30	10:05 AM	directly on Danforth	n/a
	Jan 19 2021		
31	08:41 AM	None	n/a
	Jan 18 2021	Limiting cars while limiting density is a lose lose situation for	
32	07:17 PM	the economy, the environment and the livability of this city.	n/a
	Jan 18 2021		
33	06:40 PM	Run down buildings or stores.	n/a
	Jan 18 2021	Character area C south of the Danforth is rough around the	,
34	05:21 PM	edges and needs beautification	n/a
25	Jan 18 2021	In the distriction of a single of a safety manufacture.	/ -
35	01:41 PM	low diversity of cuisine at restaurants	n/a
26	Jan 18 2021 11:01 AM	Why is Shoppers Drug Mart named specifically?	n/a
36	TT.UT AW	with is Shoppers brug Mart Harried specifically!	II/a
		Areas near Donlands Ave near the border between	
		Character Area A and Character Area B is not as enjoyable	
	Jan 18 2021	to walk or spend time on because feels "gritty" and it	
37	09:58 AM	diversity of outdoor patios, retail and small green spaces.	n/a
	Jan 17 2021	C. Apartment building is going to close in the Danforth,	
38	09:18 AM	further separating it from Bloor.	n/a
	Jan 16 2021	Area B has sketchy areas (Danforth & Greenwood) - too	
39	11:59 PM	many bars	n/a
	Jan 16 2021	Too many unsightly bars and dirty window front retail stores	
40	09:51 PM	cheapen the area.	n/a
44	Jan 16 2021		,
41	09:12 PM	Donlands to Coxwell is less safe at night.	n/a
42	Jan 16 2021 06:25 PM	restaurant patio spaces interfere with flow of street, and create bottlenecks and safety issues	n/a
42	Jan 16 2021	Medium scale retail oppurtunities- we do NOT need any	II/a
43	01:28 PM	more big chains or major corporations.	n/a
-43	Jan 15 2021	more sig channe of major corporations.	11/4
44	07:03 PM	Medium or large brand stores.	n/a
	Jan 15 2021		
45	02:29 PM	Area C, feels like it lacks character	n/a
		Character Area C because of the traffic- it is not as pleasant	
	Jan 15 2021	to walk and cycle where cars are going so fast off of the	
46	12:24 PM	highway and bridge.	n/a
	Jan 15 2021	Area C is definitely unappealing from a resident/walking	
47	12:00 PM	stand point.	n/a
	I 45 0004	Character area B has fewer appealing shops and	
40	Jan 15 2021	restaurants. There is really no reason to go to Character	n/c
48	10:44 AM	area C unless you live/go to school there.	n/a
10	Jan 15 2021 07:53 AM	Rundown, unclean	n/a
49	UI.JJ AW	randown, undean	11/4

Respondents Response Date	Responses	Tags
Jan 15 2021	responses	rugs
<b>50</b> 06:59 AM	Too many box stores, they were big and gaudy	n/a
Jan 14 2021	The many sex eleres, they were sig and gaday	11,704
<b>51</b> 05:51 PM	Old shabby buildings.	n/a
Jan 14 2021	area C is less appealing. Buildings are old and run down, no	
<b>52</b> 05:11 PM	greenery	n/a
Jan 14 2021 <b>53</b> 05:02 PM	Area C – unappealing because can't really be accessed at present. (10 words). More words: It's cut off by the on-ramp to the DVP and only entrance (cyclist/ped) is a parking lot for a school. If it is open to visitors (?), it's not clear it's accessible or welcome. (Are there public services, e.g. park washroom and water fountain, which would be minimums for a character area.) Crossing the DVP onramp there (cyclist/ped) is harrowing due to speed of cars.	n/a
Jan 14 2021		
<b>54</b> 04:55 PM	Less chain stores	n/a
Jan 14 2021 55 03:57 PM	medium scale retail takes over and pulls customers away from small businesses. Fruit stands and other specialized places offer better quality at similar prices.	n/a
Jan 14 2021 <b>56</b> 03:49 PM	Too many cars	n/a
Jan 14 2021	100 many data	TI/ G
<b>57</b> 12:54 PM	dislike auto uses	n/a
Jan 13 2021		11,7 4
<b>58</b> 08:05 PM	I do not think preserving character should be a guiding goal.	n/a
Jan 13 2021	1 3 3 3	
<b>59</b> 03:34 PM	Very unclear quesiton.	n/a
Jan 13 2021		
<b>60</b> 03:32 PM	Area B isn't very interesting.	n/a
Jan 13 2021 <b>61</b> 12:58 PM	Traffic Lights at top of ramp to DVP. Should only be in effect when the school is operating. Cuts access down into Riverdale park.	n/a
Jan 13 2021	The larger lots in character area B tend to be less interesting	
<b>62</b> 10:14 AM	for shopping and walking.	n/a
Jan 13 2021		
<b>63</b> 10:11 AM	No more medium scale development please	n/a
Jan 13 2021	type of stores like pot shops, money lenders, "spa" and	/
<b>64</b> 09:55 AM	massage places, stores that are not attractive	n/a
Jan 13 2021	C does not feel acts because of anadding even the Vistaria	n/o
65 08:37 AM Jan 12 2021	C does not feel safe because of speeding over the Viaduct.	n/a
66 08:55 PM	Not enough mixed use	n/a
Jan 12 2021	g	,, =:
67 12:20 PM	Greenwood to Pape, especially neglected and bleak	n/a
Jan 12 2021 <b>68</b> 12:07 PM	Character Area A needs to move into the 21st century	n/a

Respondents	Response Date	Responses	Tags
		Not enough greenery. Wideness of street creates a sense of	
	Jan 12 2021	distance from the other side and thus feels less connected.	
69	11:49 AM	Area B often feels like this.	n/a
		Small scale is nice, but could be accomplished in a higher	
		density building as long as designed properly. Maintaining	
	Jan 12 2021	independent stores will be challenging in new builds, but	
70	09:59 AM	important.	n/a
	Jan 12 2021		
71	09:36 AM	loss of unique building character due to condos	n/a
		Donlands to Greenwood is rather undesirable. There are	
	Jan 11 2021	new condo developments planned, but retail on that stretch	
72	11:46 PM	is thin and often looking very tired and uninviting.	n/a
	Jan 11 2021	Small old houses are unsustainable and hint that a	
73	10:19 PM	community will be unable to grow. It makes me sad.	n/a
	Jan 11 2021	and the same of th	=
74	09:52 PM	No diversity, road traffic and dirty neighborhood.	n/a
	Jan 11 2021	Area B. It appears to be less sought after. A bit more	
75	09:12 PM	neglected. Could use a facelift.	n/a
13	00.12 T W	Character Area C. Feels unappealing to be there, slightly	TI/ CI
		unsafe as a pedestrian and unsafe as a cyclist. It exists as a	
	Jan 11 2021	buffer/liminal area – you only go through it to get somewhere	
76	08:37 PM	else.	n/a
70	Jan 11 2021		II/a
77	08:29 PM	Not a fan of the gigantic planter boxes - take away valuable	n/a
11	Jan 11 2021	streetscape that should be used by people	II/a
70	08:21 PM	Less appealing architecture east of Pape. Two storeys	n/a
10	Jan 11 2021	instead of three and less character to the buildings.	II/a
70	08:20 PM	Area 3. Ugly, under utilized (TDSB building and land). It	n/o
79		must be addressed in parallel to Area B.	n/a
00	Jan 11 2021	Character B - big dull box like structures such as liquor store	/
80	08:16 PM	and nursing home west of Greenwood	n/a
	Jan 11 2021		,
81	07:37 PM	Area B seems to have more vacancies than Area C.	n/a
	Jan 11 2021		,
82	07:34 PM	Disorganized and badly maintained buildings	n/a
		I think the city should have other priorities right now. I think	
		that spending\$80,000 on each homeless person is a waste	
		of money. That money needs to go into Drug Rehab. Plain	
		and simple. I do realize that it's a federal issue but the City	
	1 44 0004	should be pushing for it. I see Tory pushing for hotels being	
	Jan 11 2021	turned into drug dens. Wrong wrong wrong. Fix that first, and	,
83	06:53 PM	then we can talk about fixing the Danforth.	n/a
	Jan 11 2021		
84	03:49 PM	box stores are tumours that eradicate the Danforth's soul	n/a
	Jan 11 2021		
85	03:44 PM	Character area C. Very little diversit.	n/a

Respondents	Response Date	Responses	Tags
Respondents	Response Date	Given that there's a subway beneath the Danforth, with well-placed stops, the need for greater density is obvious. This	rugs
86	Jan 11 2021 03:38 PM	can include adding on to existing buildings where feasible and/or new development.	n/a
87	Jan 11 2021 03:12 PM	N/A	n/a
88	Jan 11 2021 03:04 PM	Newer buildings seem out of place with older buildings	n/a
89	Jan 11 2021 12:29 PM	N/a	n/a
90	Jan 11 2021 12:10 PM	Very concerned about small businesses and restaurants being wiped out due to building of condos where you see chain businesses move in.	n/a
91	Jan 10 2021 05:19 PM	B feels more isolated due to type of businesses.	n/a
92	Jan 10 2021 04:43 PM	Empty lot, chain link fence no curb side appeal no greenery	n/a
93	Jan 10 2021 03:48 PM	Vacant storefronts in commercial areas	n/a
94	Jan 10 2021 01:14 PM	Old ugly facades of buildings not cared for properly or new buildings without any character - too much "glass and steel" or plain cheap designs and building materials	n/a
95	Jan 10 2021 12:43 PM	Support all of the above. Development will elevate the 'cache' of the east end. We've been living here for 18 years. Danforth needs a face-lift but don't lose artsy small-town feel.	n/a
96	Jan 10 2021 11:46 AM	Useless garden areas and street level residential: eg. beside LCBO, NW corner of Broadview & Danforth.	n/a
97	Jan 10 2021 11:36 AM	MORE HOUSING BRINGS VIBRANCY AND BUSINESS	n/a
98	Jan 10 2021 09:27 AM	There should be a uniformity in appearance and height of the buildings with 4-6 story the ideal height. Let's beautify as well as increase density to help keep up with the growth of people.	n/a
	Jan 09 2021 10:39 PM	Little or no greenery (trees/flowers)	n/a
	Jan 09 2021 09:33 PM	gambling clubs	n/a
101	Jan 09 2021 08:51 PM	all i have to say is that some of these areas are rather run down.	n/a
102	Jan 09 2021 08:07 PM	Bad road design - too wide, too many lanes, leading to speeding drivers. Sidewalks too narrow.	n/a
103	Jan 09 2021 08:01 PM	empty storefronts usually due to the fact that we do not have rent control for small businesses, too many junky dollar stores	n/a
104	Jan 09 2021 08:00 PM	Wish it continued east past Dawes	n/a

Respondents	Response Date	Responses	Tags
		B is less appealing visually/quality of businesses &	3-
	Jan 09 2021	storefronts/signage. It is showing signs of improvement,	
105	06:34 PM	however.	n/a
	Jan 09 2021	I'm disappointed Shoppers / LCBO at Ellerbeck are boring	
106	03:23 PM	generic warehouses.	n/a
	Jan 09 2021	It is critical to maintain the essence of the neighbourhood. I	
107	01:15 PM	oppose loosening the build guidelines	n/a
	Jan 09 2021		
108	01:06 PM	Too sparsely stocked with greenery	n/a
400	Jan 09 2021	Not enough greenery, narrow or dirty sidewalks. Too many	,
109	12:40 PM	pigeons.	n/a
440	Jan 09 2021	Area C feels too industrial with too many big corporates and	-1-
110	12:29 PM	disrupts the flow of the Danforth.	n/a
111	Jan 09 2021 11:17 AM	Broadview and Danforth is a bit of a disaster for non- motorists	n/a
111	Jan 09 2021	The 8-9 story buildings are reasonable, but anything taller be	11/d
112	09:18 AM	out of character of the area.	n/a
112	Jan 09 2021	The eastern portion is less dynamic, quieter, poorer quality	II/a
113	09:01 AM	retail.	n/a
110	Jan 09 2021	Totali.	11/4
114	09:00 AM	no high buildingslimit height of buildings	n/a
		Character B contains more areas that have a negative street	111 =
		appeal and break up the flow of the businesses. And there	
	Jan 09 2021	are more occasions of storefronts being far from well	
115	08:01 AM	maintained.	n/a
		I am horrified at the idea of 8 story buildings lining the	
	Jan 08 2021	Danforth. I am a walker and always breath a sigh of relief	
116	11:54 PM	when I cross the bridge back from downtown.	n/a
		Medium -to-large scale retailers that create dead zones, like the new Beer Store coming in at Danforth & Greenwood. Along the Danforth, all the windows are black glass (entrance is on Greenwood). Would have been nicer to have smaller stores cut into a bit of that space with still plenty of	
		beer store behind it. Or at least have some window displays to keep that long section of commercial space interesting to look at.   Consideration of the stores allowed to go into heritage	
117	Jan 08 2021 08:23 PM	buildings. Eg. Tim Hortons and Esso in the old theatre is plain sad. Replacing character with cookie-cutter. Same with the new A&W going into the curved building by the Coxwell TTC (where a diner used to be).	n/a
118	Jan 08 2021 06:07 PM	Little green space,	n/a
. 10	Jan 08 2021	Jp,	,, =-
119	05:14 PM	traffic moving too quickly	n/a
		5 1 3	

Respondents	Response Date	Responses	Tags
respondents	Jan 08 2021	responses	rags
120	11:51 AM	Area C is largely inaccessible.	n/a
120	Jan 08 2021	7 tion of the language in the control of the language in the langu	i i i u
121	11:17 AM	SDM-type may be useful but add nothing to the character.	n/a
	Jan 08 2021	Divitype may be deerd but and meaning to the character.	11,7 G
122	09:16 AM	see reply to 29	n/a
122	Jan 07 2021	Chains (ie A&W)□	II/G
123	08:58 PM	Too much parking/cars	n/a
120	Jan 07 2021	Too maon parking/care	11/4
124	05:43 PM	Sidewalks are wide enough	n/a
	Jan 07 2021	Heritage should be preserved with a few examples giving up	i i i u
125	02:48 PM	some frontage for needed residential development	n/a
.20	Jan 07 2021	Tomage for fielded regidential development	11,7 G
126	10:25 AM	no greenery, grafitti, unkept (i.e. garbage)	n/a
.20	Jan 07 2021	I think that there are way to many "medium scale" stores.	,
127	08:03 AM	Specifically in character A.	n/a
	Jan 07 2021		,
128	06:29 AM	Medium scale retail does not have appealing architecture.	n/a
	Jan 07 2021		
129	12:58 AM	There is no difference it all looks the same	n/a
		There's a stretch between Jones and Linnsmorecar rental,	
		parking lots, a few retail and residential buildings which don't	
		have a strong street presence or are fenced off from the	
	Jan 06 2021	danforth. therefore this "block" feels vacant (few	
130	11:10 PM	pedestrians) and unwelcoming.	n/a
		Character Area B is too spaced out, a lot of commercial, lots	
		are larger and the walk is much less pleasant than Area A. I	
	Jan 06 2021	tend to walk less between Greenwood and Pape than	
131	08:44 PM	between Pape and Broadview.	n/a
		I don't like large retail such as car washes, car dealerships	
		that are on Danforth east of Woodbine. There is no human	
		scale character there. Also I include large retail such as	
	Jan 06 2021	Shoppers that are not small in scale with the rest of the	
132	08:10 PM	shops and restaurants.	n/a
400	Jan 06 2021		,
133	03:52 PM	Donlands to Greenwood sadly feels like a dead zone.	n/a
404	Jan 06 2021	Ana a D has awards atoms from to binds to me assert	
134	02:04 PM	Area B has empty store fronts, high turnover	n/a
		In Creatitation was of artificial arrange around tree plantings in	
	Jan 06 2021	In Greektown use of artificial grass around tree plantings is	
125	01:43 PM	ugly. Large rounded stones or another more natural solution would have been more visually appealing and practical.	n/a
135	UT.43 FIVI	Character B has always attracted illegal activity. I don't know	11/a
		if it is because of a concentration of certain	
		businesses/services, the empty storefronts or if the landlords	
	Jan 06 2021	don't care who rents from them.	
136	09:54 AM	don't date who folid from them.	n/a
100	00.0 <del>T</del> / 11VI		11/4

Respondents	Response Date	Responses	Tags
	- Doponoo Batto	Area B can benefit from more trees and improved	9
	Jan 06 2021	architecture to make this section more appealing and	
137	12:20 AM	walkable.	n/a
		Large retail stores do not work! Commercial rent is too high	
		and these spaces come and go and then are vacant for	
		years. For example, the Tim Horton's at Danforth and Logan	
		closed down 2 years ago and moved to a smaller location.	
		This old space has now been vacant for over two years and	
		will likely be vacant for years to come. Another example is	
		Hone Fitness. It was a Mark's Work Warehouse, then a	
		Canadian Tire and now a gym. Many periods of vacancy in	
	Jan 06 2021	between and if the gym goes out due to Covid 19 and all the	
138	12:00 AM	shut downs this large retail space will be empty for years!	n/a
	Jan 05 2021		
139	07:09 PM	Usually architectural inconsistencies	n/a
	Jan 05 2021	L., .	
140	06:23 PM	We have enough Shoppers Drug Marts	n/a
4.44	Jan 05 2021		,
141	05:38 PM	vacant storefronts are a bummer	n/a
440	Jan 05 2021	Lack of charater buildings and the cleanliness make the	2/2
142	05:22 PM	area feel unpealling.	n/a
4.42	Jan 05 2021 04:54 PM	Donlands to Coxwell - street noise works against pedestrian	n/a
143	Jan 05 2021	enjoyment and desire to linger. Character Area C: the intersection is a nightmare for	11/a
144	04:53 PM	pedestrians/ cyclists.	n/a
	Jan 05 2021	Diversity of restaurants is not up to government, its up to	11/4
145	03:23 PM	market forces	n/a
	Jan 05 2021		
146	03:18 PM	Broken street walls (parking lots, blank building faces, etc)	n/a
	Jan 05 2021	new glass buildings be they condos or shoppers (or firkins)	
147	02:24 PM	bring boring uniformity.	n/a
		The Danforth over the past 20 years has lost the small retail	
		boutiques that drew people ie home decor and lighting,	
		floral, clothing etc to be replaced by Cash Money places,	
	Jan 05 2021	tons of cannabis, mobile phone/tech and vape stores. It's	
148	02:10 PM	lost its "destination" appeal almost completely.	n/a
		Character area B haws too many restaurants that function as	
		late night bars and draw crime to the area. There's a mix of	
		gas stations, car dealerships and car wash facilities that will	
		be difficult to make more liveable. There are few places to sit	
		and traffic moves much faster so it feels dangerous to walk on Danforth in this stretch. The new condos being	
	Jan 05 2021	constructed don't engage well with the street and add a	
149	01:16 PM	"corridor" feel with glass facades meeting the sidewalk.	n/a
1+3	01.101 W	Common Tool with glass lacades meeting the sidewalk.	. 1, u

Jan 05 2021 151 12:38 PM poor sidewalk quality to access back bridge to park Jan 05 2021 151 12:07 PM Intrusion of big box stores- LCBO, shoppers drugmart Jan 05 2021 Access to the area is not easy. Cut off from the rest of Jan 05 2021 The awning consideration is not important to me. Nice to have perhaps In Character B, the 8-9 storied condo at Greenwood does not fit with surrounding area. Condos should be limited to 4-5 stories. Jan 05 2021 Question is ambiguousassuming you mean "less Jan 05 2021 155 10:42 AM appealing" than before the study. Jan 05 2021 156 10:33 AM Id not like apartment buildings Jan 05 2021 157 10:08 AM stores and street life. Jan 05 2021 158 10:02 AM pan 05 2021 159 19:53 AM Danforth becomes less vibrant. Jan 05 2021 160 08:24 AM Lack of benches, some curbs create accessibility issue Jan 05 2021 161 08:11 AM Too many franchises Jan 05 2021 162 07:42 AM awful. Smaller boutique 10 units are fine. Jan 05 2021 163 11:34 PM Jan 04 2021 165 11:34 PM Jan 04 2021 166 11:24 PM Jan 04 2021 167 11:12 PM Less medium-scale businesses would be better Jan 04 2021 168 11:02 PM Less medium-scale businesses would be better  n/a Jan 04 2021 168 11:02 PM Less medium-scale businesses would be better  n/a Jan 05 2021 168 11:02 PM Less medium-scale businesses would be better	Respondents	Response Date	Responses	Tags
150 12:38 PM Jan 05 2021 151 12:07 PM Jan 05 2021 152 12:07 PM Jan 05 2021 153 11:10 AM Jan 05 2021 154 10:55 AM Jan 05 2021 155 10:42 AM Jan 05 2021 156 10:33 AM Jan 05 2021 157 10:02 AM Jan 05 2021 158 10:02 AM Jan 05 2021 159 10:42 AM Jan 05 2021 150 10:33 AM Jan 05 2021 150 10:33 AM Jan 05 2021 151 10:02 AM Jan 05 2021 152 10:02 AM Jan 05 2021 153 10:02 AM Jan 05 2021 155 10:02 AM Jan 05 2021 156 10:33 AM Jan 05 2021 157 10:02 AM Jan 05 2021 158 10:02 AM Jan 05 2021 159 10:02 AM Jan 05 2021 150 10:33 AM Jan 05 2021 151 10:02 AM Jan 05 2021 152 10:02 AM Jan 05 2021 153 10:02 AM Jan 05 2021 154 10:03 AM Jan 05 2021 155 10:02 AM Jan 05 2021 156 10:33 AM Jan 05 2021 157 10:08 AM Jan 05 2021 158 10:02 AM Jan 05 2021 159 10:02 AM Jan 05 2021 150 08:24 AM Jan 05 2021 151 14 M Too many franchises Jan 05 2021 152 14	rtoopondonto	-		rugo
Jan 05 2021 151 12:07 PM Jan 05 2021 Access to the area is not easy. Cut off from the rest of Danforth. Jan 05 2021 The awning consideration is not important to me. Nice to have perhaps In Character B, the 8-9 storied condo at Greenwood does Jan 05 2021 In Character B, the 8-9 storied condo at Greenwood does Jan 05 2021 In Character B, the 8-9 storied condo at Greenwood does Jan 05 2021 In Character B, the 8-9 storied condo at Greenwood does Jan 05 2021 In Character B, the 8-9 storied condo at Greenwood does Jan 05 2021 In Character B, the 8-9 storied condo at Greenwood does Jan 05 2021 In Character B, the 8-9 storied condo at Greenwood does Jan 05 2021 In Character B, the 8-9 storied condo at Greenwood does Jan 05 2021 In Character B, the 8-9 storied condo at Greenwood does Jan 05 2021 In Character B, the 8-9 storied condo at Greenwood does Jan 05 2021 In Jan 202	150		poor sidewalk quality to access back bridge to park	n/a
151 12:07 PM	100		poor orderiant quanty to decode back bridge to paint	117 04
Jan 05 2021 Access to the area is not easy. Cut off from the rest of Danforth.  Jan 05 2021 The awning consideration is not important to me. Nice to have perhaps not fit with surrounding area. Condos should be limited to 4-5 stories.  Jan 05 2021 Question is ambiguous—assuming you mean "less appealing" than before the study.  Jan 05 2021 Jan 05 2021 Before COVID, it was great to see Area B gaining more stores and street life.  Jan 05 2021 As you travel east between Donlands and Coxwell the Danforth becomes less vibrant.  Jan 05 2021 Jan 05 2021 Lack of benches, some curbs create accessibility issue n/a Jan 05 2021 High apartment condo buildings with block size density are awful. Smaller boutique 10 units are fine.  Jan 05 2021 High apartment condo buildings with block size density are awful. Smaller boutique 10 units are fine.  Jan 04 2021 Areas east of Jones with driveways, parking lots. Dangerous to walk Jan 04 2021 Helps and 4 2021 Helps and 4 2021 Alan 04 2021 Helps and 4 2021 Alan 04 2021 Less medium-scale businesses would be better n/a Jan 04 2021 Less medium-scale businesses would be better n/a Jan 04 2021 Less medium-scale businesses would be better n/a Jan 04 2021 Less medium-scale businesses would be better n/a Jan 04 2021 Less medium-scale businesses would be better n/a Jan 04 2021 Less medium-scale businesses would be better n/a	151		Intrusion of big box stores- LCBO, shoppers drugmart	n/a
152 12:07 PM Jan 05 2021 The awning consideration is not important to me. Nice to have perhaps In Character B, the 8-9 storied condo at Greenwood does not fit with surrounding area. Condos should be limited to 4-5 stories.  Jan 05 2021 Question is ambiguousassuming you mean "less appealing" than before the study.  Jan 05 2021 Before COVID, it was great to see Area B gaining more stores and street life.  Jan 05 2021 As you travel east between Donlands and Coxwell the Danforth becomes less vibrant.  Jan 05 2021 Jan 05 2021  160 08:24 AM Lack of benches, some curbs create accessibility issue n/a Jan 05 2021  161 08:11 AM Too many franchises Jan 05 2021 Franchises (the only businesses that can afford increasing rents) Jan 05 2021 High apartment condo buildings with block size density are awful. Smaller boutique 10 units are fine. Jan 04 2021 Jan 04 2021 Planters and garbage bin need to be more clean and maintain better n/a Jan 04 2021 Planters and garbage bin need to be more clean and maintain better n/a Jan 04 2021 Less medium-scale businesses would be better n/a Jan 04 2021 too many automotive shops and downmarket bars n/a				
Jan 05 2021  153 11:10 AM have perhaps  In Character B, the 8-9 storied condo at Greenwood does not fit with surrounding area. Condos should be limited to 4-5 stories.  Jan 05 2021  154 10:55 AM gapealing" than before the study.  Jan 05 2021  155 10:42 AM gapealing" than before the study.  Jan 05 2021  156 10:33 AM I do not like apartment buildings  Jan 05 2021  157 10:08 AM stores and street life.  Jan 05 2021  158 10:02 AM increases density  Jan 05 2021  159 09:33 AM Danforth becomes less vibrant.  Jan 05 2021  160 08:24 AM Lack of benches, some curbs create accessibility issue  Jan 05 2021  161 08:11 AM Too many franchises  Franchises (the only businesses that can afford increasing rents)  Jan 05 2021  163 06:51 AM Area C is bleah  Jan 04 2021  166 11:24 PM Jan 04 2021  167 11:12 PM Less medium-scale businesses would be better  Jan 04 2021  167 11:12 PM Less medium-scale businesses would be better  Jan 04 2021  168 11:02 PM too many automotive shops and downmarket bars  n/a  In Character B, the 8-9 storied condo at Greenwood does  n/a Reea. Storied condo at Greenwood does  n/a Reea. Storied condo at Greenwood does  n/a  In Character B, the 8-9 storied condo at Greenwood does  n/a In Character B, the 8-9 storied condo at Greenwood does  n/a  n/a  Jan 05 2021  The awning in the tity this surrounding area. Condos should be limited to 4-5  n/a  n/a  Jan 05 2021  The awning in the tity this surrounding area. Condos should be limited to 4-5  n/a  n/a  Jan 05 2021  The awning in the tity this surrounding area. Condos should be limited to 4-5  n/a  Jan 04 2021  The awning area. Condos should be limited to 4-5  n/a  The awning area. Condos should be limited to 4-5  n/a  The awning area. Condos should be limited to 4-5  n/a  The awning area. Condos should be limited to 4-5  n/a  The awning area. Condos should be limited to 4-5  n/a  The awning area. Condos should be limited to 4-5  n/a  The awning area. Condos should be limited to 4-5  n/a  The awning area. Condos area area B gaining more  n/a  The awning area. Condo	152		·	n/a
153 11:10 AM				- 1 - 1
In Character B, the 8-9 storied condo at Greenwood does not fit with surrounding area. Condos should be limited to 4-5 stories.  Jan 05 2021 Question is ambiguousassuming you mean "less appealing" than before the study.  Jan 05 2021 Ide not like apartment buildings Jan 05 2021 Before COVID, it was great to see Area B gaining more 157 10:08 AM stores and street life.  Jan 05 2021 Jan 05 2021  158 10:02 AM increases density Jan 05 2021 As you travel east between Donlands and Coxwell the Jan 05 2021 Jan 05 2021  159 09:53 AM Danforth becomes less vibrant.  Jan 05 2021 Jan 05 2021  160 08:24 AM Lack of benches, some curbs create accessibility issue Jan 05 2021 Franchises (the only businesses that can afford increasing rents) Jan 05 2021 Franchises (the only businesses that can afford increasing rents) Jan 05 2021 High apartment condo buildings with block size density are awful. Smaller boutique 10 units are fine.  Jan 04 2021 Jan 04 2021 Planters and garbage bin need to be more clean and maintain better  Jan 04 2021 Jan 04 2021  167 11:12 PM Less medium-scale businesses would be better Jan 04 2021	153		·	n/a
Jan 05 2021 not fit with surrounding area. Condos should be limited to 4-5 stories.  Jan 05 2021 Question is ambiguousassuming you mean "less appealing" than before the study.  Jan 05 2021  156 10:33 AM John of tike apartment buildings n/a  Jan 05 2021 Before COVID, it was great to see Area B gaining more stores and street life.  Jan 05 2021  158 10:02 AM stores and street life.  Jan 05 2021  As you travel east between Donlands and Coxwell the n/a  Jan 05 2021  160 08:24 AM Lack of benches, some curbs create accessibility issue n/a  Jan 05 2021  161 08:11 AM Too many franchises  Jan 05 2021 Franchises (the only businesses that can afford increasing rents)  Jan 05 2021 High apartment condo buildings with block size density are awful. Smaller boutique 10 units are fine.  Jan 04 2021 Planters and garbage bin need to be more clean and maintain better n/a  Jan 04 2021 Planters and garbage bin need to be more clean and maintain better n/a  Jan 04 2021  167 11:12 PM Less medium-scale businesses would be better n/a  Jan 04 2021  Less medium-scale businesses would be better n/a  Jan 04 2021			· · · ·	
Jan 05 2021 Question is ambiguousassuming you mean "less appealing" than before the study.  Jan 05 2021   Ido not like apartment buildings   Ido not like apartment like   Ido not like apartment ease Area B gaining more   Ido not like apartment like   Ido not like apartment ease Area B gaining more   Ido not like apartment ease Area		Jan 05 2021	not fit with surrounding area. Condos should be limited to 4-5	
155 10:42 AM appealing" than before the study.  Jan 05 2021 156 10:33 AM I do not like apartment buildings  Jan 05 2021 Before COVID, it was great to see Area B gaining more stores and street life.  Jan 05 2021 158 10:02 AM increases density  Jan 05 2021 As you travel east between Donlands and Coxwell the Danforth becomes less vibrant.  Jan 05 2021 160 08:24 AM Lack of benches, some curbs create accessibility issue n/a  Jan 05 2021 161 08:11 AM Too many franchises  Jan 05 2021 162 07:42 AM High apartment condo buildings with block size density are awful. Smaller boutique 10 units are fine.  Jan 05 2021 164 12:40 AM Area C is bleah  Area C is b	154	10:55 AM	stories.	n/a
Jan 05 2021 156 10:33 AM		Jan 05 2021	Question is ambiguousassuming you mean "less	
156 10:33 AM I do not like apartment buildings n/a  Jan 05 2021 Before COVID, it was great to see Area B gaining more stores and street life.  Jan 05 2021  158 10:02 AM increases density Jan 05 2021 As you travel east between Donlands and Coxwell the Jan 05 2021  160 08:24 AM Danforth becomes less vibrant.  Jan 05 2021  161 08:11 AM Too many franchises Jan 05 2021 Franchises (the only businesses that can afford increasing rents) Jan 05 2021 High apartment condo buildings with block size density are awful. Smaller boutique 10 units are fine. Jan 05 2021  164 12:40 AM Area C is bleah  Areas east of Jones with driveways, parking lots. Dangerous to walk□  Jan 04 2021 Planters and garbage bin need to be more clean and maintain better  Jan 04 2021  167 11:12 PM Less medium-scale businesses would be better Jan 04 2021  168 11:02 PM too many automotive shops and downmarket bars	155	10:42 AM	appealing" than before the study.	n/a
Jan 05 2021  157 10:08 AM stores and street life.  Jan 05 2021  158 10:02 AM increases density  Jan 05 2021  159 09:53 AM Danforth becomes less vibrant.  Jan 05 2021  160 08:24 AM Lack of benches, some curbs create accessibility issue n/a  Jan 05 2021  161 08:11 AM Too many franchises  Jan 05 2021  162 07:42 AM Endowment of the only businesses that can afford increasing rents)  Jan 05 2021  High apartment condo buildings with block size density are awful. Smaller boutique 10 units are fine.  Jan 04 2021  165 11:34 PM Jan 04 2021  166 11:12 PM Less medium-scale businesses would be better n/a  Jan 04 2021		Jan 05 2021		
157 10:08 AM stores and street life. n/a  Jan 05 2021  158 10:02 AM increases density n/a  Jan 05 2021 As you travel east between Donlands and Coxwell the  Danforth becomes less vibrant. n/a  Jan 05 2021  160 08:24 AM Lack of benches, some curbs create accessibility issue n/a  Jan 05 2021  161 08:11 AM Too many franchises n/a  Jan 05 2021 Franchises (the only businesses that can afford increasing rents) n/a  Jan 05 2021 High apartment condo buildings with block size density are awful. Smaller boutique 10 units are fine. n/a  Jan 05 2021  164 12:40 AM Area C is bleah n/a  Areas east of Jones with driveways, parking lots. Dangerous to walk□  Jan 04 2021 Planters and garbage bin need to be more clean and maintain better n/a  Jan 04 2021  167 11:12 PM Less medium-scale businesses would be better n/a  Jan 04 2021  168 11:02 PM too many automotive shops and downmarket bars n/a	156	10:33 AM	I do not like apartment buildings	n/a
Jan 05 2021  158 10:02 AM increases density n/a  Jan 05 2021 As you travel east between Donlands and Coxwell the  Danforth becomes less vibrant. n/a  Jan 05 2021  160 08:24 AM Lack of benches, some curbs create accessibility issue n/a  Jan 05 2021  161 08:11 AM Too many franchises  Jan 05 2021  162 07:42 AM rents) n/a  Jan 05 2021  High apartment condo buildings with block size density are awful. Smaller boutique 10 units are fine. n/a  Jan 05 2021  164 12:40 AM Area C is bleah n/a  Jan 04 2021  165 11:34 PM Jan 04 2021  Jan 04 2021  Jan 04 2021  167 11:12 PM Less medium-scale businesses would be better n/a  Jan 04 2021  168 11:02 PM too many automotive shops and downmarket bars n/a		Jan 05 2021	Before COVID, it was great to see Area B gaining more	
158 10:02 AM increases density n/a  Jan 05 2021 As you travel east between Donlands and Coxwell the Danforth becomes less vibrant. n/a  Jan 05 2021  160 08:24 AM Lack of benches, some curbs create accessibility issue n/a  Jan 05 2021  161 08:11 AM Too many franchises n/a  Jan 05 2021 Franchises (the only businesses that can afford increasing rents) n/a  Jan 05 2021 High apartment condo buildings with block size density are awful. Smaller boutique 10 units are fine. n/a  Jan 05 2021  163 06:51 AM Area C is bleah n/a  Areas east of Jones with driveways, parking lots. Dangerous to walk□  Jan 04 2021 Planters and garbage bin need to be more clean and maintain better n/a  Jan 04 2021  167 11:12 PM Less medium-scale businesses would be better n/a  Jan 04 2021  168 11:02 PM too many automotive shops and downmarket bars n/a	157	10:08 AM	stores and street life.	n/a
Jan 05 2021 As you travel east between Donlands and Coxwell the Danforth becomes less vibrant.  Jan 05 2021 160 08:24 AM Jan 05 2021  161 08:11 AM Jan 05 2021 Too many franchises Jan 05 2021 Franchises (the only businesses that can afford increasing rents) Jan 05 2021 High apartment condo buildings with block size density are awful. Smaller boutique 10 units are fine.  Jan 05 2021 Jan 04 2021 Jan 04 2021 Jan 04 2021 Planters and garbage bin need to be more clean and maintain better Jan 04 2021 Jan 04 202		Jan 05 2021		
159 09:53 AM Danforth becomes less vibrant. n/a  Jan 05 2021  160 08:24 AM Lack of benches, some curbs create accessibility issue n/a  Jan 05 2021  161 08:11 AM Too many franchises n/a  Jan 05 2021 Franchises (the only businesses that can afford increasing rents) n/a  Jan 05 2021 High apartment condo buildings with block size density are awful. Smaller boutique 10 units are fine. n/a  Jan 05 2021  164 12:40 AM Area C is bleah n/a  Areas east of Jones with driveways, parking lots. Dangerous to walk□  Jan 04 2021 to walk□  Jan 04 2021 Planters and garbage bin need to be more clean and maintain better n/a  Jan 04 2021  167 11:12 PM Less medium-scale businesses would be better n/a  Jan 04 2021  168 11:02 PM too many automotive shops and downmarket bars n/a	158	10:02 AM	•	n/a
Jan 05 2021 160 08:24 AM Jan 05 2021 161 08:11 AM Jan 05 2021 162 07:42 AM Jan 05 2021 163 06:51 AM Jan 05 2021 164 12:40 AM Jan 04 2021 165 11:34 PM Jan 04 2021			•	
160 08:24 AM Lack of benches, some curbs create accessibility issue n/a  Jan 05 2021  161 08:11 AM Too many franchises n/a  Jan 05 2021 Franchises (the only businesses that can afford increasing rents)  Jan 05 2021 High apartment condo buildings with block size density are awful. Smaller boutique 10 units are fine.  Jan 05 2021  163 06:51 AM Area C is bleah  Area C is bleah  Areas east of Jones with driveways, parking lots. Dangerous to walk□  Jan 04 2021 to walk□  Jan 04 2021 Planters and garbage bin need to be more clean and maintain better  Jan 04 2021  167 11:12 PM Less medium-scale businesses would be better n/a  Jan 04 2021  168 11:02 PM too many automotive shops and downmarket bars n/a	159		Danforth becomes less vibrant.	n/a
Jan 05 2021  161 08:11 AM  Jan 05 2021  Franchises (the only businesses that can afford increasing rents)  Jan 05 2021  High apartment condo buildings with block size density are awful. Smaller boutique 10 units are fine.  Jan 05 2021  164 12:40 AM  Area C is bleah  Areas east of Jones with driveways, parking lots. Dangerous to walk□  Jan 04 2021  165 11:34 PM  Jan 04 2021  Planters and garbage bin need to be more clean and maintain better  Jan 04 2021  167 11:12 PM  Less medium-scale businesses would be better  n/a  168 11:02 PM  too many automotive shops and downmarket bars  n/a				
16108:11 AMToo many franchisesn/aJan 05 2021Franchises (the only businesses that can afford increasing rents)n/aJan 05 2021High apartment condo buildings with block size density are awful. Smaller boutique 10 units are fine.n/aJan 05 2021Area C is bleahn/aJan 04 2021Areas east of Jones with driveways, parking lots. Dangerous to walk□Jan 04 2021Planters and garbage bin need to be more clean and maintain bettern/aJan 04 2021Planters and garbage bin need to be more clean and maintain bettern/aJan 04 2021Less medium-scale businesses would be bettern/aJan 04 2021too many automotive shops and downmarket barsn/a	160		Lack of benches, some curbs create accessibility issue	n/a
Jan 05 2021 Franchises (the only businesses that can afford increasing rents)  Jan 05 2021 High apartment condo buildings with block size density are awful. Smaller boutique 10 units are fine.  163 06:51 AM awful. Smaller boutique 10 units are fine.  Area C is bleah  Areas east of Jones with driveways, parking lots. Dangerous to walk□  Jan 04 2021 Planters and garbage bin need to be more clean and maintain better  Jan 04 2021  167 11:12 PM Less medium-scale businesses would be better  n/a  168 11:02 PM too many automotive shops and downmarket bars  n/a				,
162 07:42 AM rents) n/a  Jan 05 2021 High apartment condo buildings with block size density are awful. Smaller boutique 10 units are fine. n/a  Jan 05 2021  164 12:40 AM Area C is bleah n/a  Areas east of Jones with driveways, parking lots. Dangerous to walk□  Jan 04 2021 to walk□  Jan 04 2021 Planters and garbage bin need to be more clean and maintain better n/a  Jan 04 2021  167 11:12 PM Less medium-scale businesses would be better n/a  Jan 04 2021  Jan 04 2021  168 11:02 PM too many automotive shops and downmarket bars n/a	161		•	n/a
Jan 05 2021 High apartment condo buildings with block size density are awful. Smaller boutique 10 units are fine.  163 06:51 AM awful. Smaller boutique 10 units are fine.  164 12:40 AM Area C is bleah Areas east of Jones with driveways, parking lots. Dangerous to walk□  165 11:34 PM planters and garbage bin need to be more clean and maintain better  166 11:24 PM maintain better  167 11:12 PM Less medium-scale businesses would be better  168 11:02 PM too many automotive shops and downmarket bars  169 11:02 PM planters and downmarket bars  170 12 PM too many automotive shops and downmarket bars	100		, ,	,
awful. Smaller boutique 10 units are fine.  Jan 05 2021 164 12:40 AM  Area C is bleah  Areas east of Jones with driveways, parking lots. Dangerous to walk□  Jan 04 2021  Jan 04 2021  Planters and garbage bin need to be more clean and maintain better  Jan 04 2021	162		,	n/a
Jan 05 2021 164 12:40 AM  Area C is bleah  Areas east of Jones with driveways, parking lots. Dangerous to walk□  165 11:34 PM  Jan 04 2021  Jan 04 2021  Planters and garbage bin need to be more clean and maintain better  167 11:12 PM  Jan 04 2021  Jan 04 2021  Jan 04 2021  Jan 04 2021  168 11:02 PM  too many automotive shops and downmarket bars  n/a	462			2/2
16412:40 AMArea C is bleahn/aJan 04 2021 Jan 04 2021 Jan 04 2021to walk□n/a16511:34 PM Jan 04 2021 Jan 04 2021Planters and garbage bin need to be more clean and maintain bettern/a16711:12 PM Jan 04 2021 Jan	163		awiui. Smaller boutique 10 units are line.	n/a
Areas east of Jones with driveways, parking lots. Dangerous to walk□  165 11:34 PM  Jan 04 2021  Planters and garbage bin need to be more clean and maintain better  Jan 04 2021  168 11:02 PM  Less medium-scale businesses would be better  n/a  too many automotive shops and downmarket bars  n/a	164		Area C is block	n/o
Jan 04 2021 to walk□  165 11:34 PM  Jan 04 2021 Planters and garbage bin need to be more clean and maintain better  166 11:24 PM maintain better  Jan 04 2021  167 11:12 PM Less medium-scale businesses would be better  Jan 04 2021  Jan 04 2021  168 11:02 PM too many automotive shops and downmarket bars  n/a	104	12.40 AW		11/a
165 11:34 PM Jan 04 2021 Planters and garbage bin need to be more clean and maintain better n/a Jan 04 2021		lan 04 2021	• • • • • • • • • • • • • • • • • • • •	
Jan 04 2021 Planters and garbage bin need to be more clean and maintain better n/a  Jan 04 2021  167 11:12 PM Less medium-scale businesses would be better n/a  Jan 04 2021  Jan 04 2021  168 11:02 PM too many automotive shops and downmarket bars n/a	165		to wair	n/a
166 11:24 PM maintain better n/a Jan 04 2021 167 11:12 PM Less medium-scale businesses would be better n/a Jan 04 2021 168 11:02 PM too many automotive shops and downmarket bars n/a	100		Planters and garbage bin need to be more clean and	11,4
Jan 04 2021 167 11:12 PM Less medium-scale businesses would be better n/a Jan 04 2021 168 11:02 PM too many automotive shops and downmarket bars n/a	166			n/a
167 11:12 PM Less medium-scale businesses would be better n/a  Jan 04 2021  168 11:02 PM too many automotive shops and downmarket bars n/a				
Jan 04 2021 168 11:02 PM too many automotive shops and downmarket bars n/a	167		Less medium-scale businesses would be better	n/a
	168		too many automotive shops and downmarket bars	n/a
Jaii U4 ZUZ I		Jan 04 2021		
169 10:48 PM I find area C institutional and barren. n/a	169	10:48 PM	I find area C institutional and barren.	n/a
Jan 04 2021 big box retail 'out of character'□		Jan 04 2021	big box retail 'out of character'□	
170 10:17 PM high-rise on the south side of Danforth casting a shadow n/a	170	10:17 PM	high-rise on the south side of Danforth casting a shadow	n/a
Jan 04 2021		Jan 04 2021		
171 09:50 PM Big box stores, or significant incentives to drive/park. n/a	171	09:50 PM	Big box stores, or significant incentives to drive/park.	n/a

Respondents Resp	onse Date	Responses	Tags
Jan (	04 2021		
<b>172</b> 08:43	3 PM	N/a	n/a
	04 2021		
<b>173</b> 08:30	) PM	Awnings take up space from patios/walking space	n/a
		A lot of the buildings from donlands to coxwell are ugly old	
lan (	04.0004	and run down and there isn't much in terms of walkability	
174 08:24	04 2021 4 DM	enjoyment it's bland and needs city help to ensure it can become something better	n/a
174 00.24	+ F IVI	There has to be a significant increase in the residential	II/a
.lan (	04 2021	capacity to ensure that the various businesses on the	
<b>175</b> 08:09		Danforth are vibrant and profitable	n/a
	04 2021	Area B. Lack of retail, greenspaces & restaurants. Too many	.,
<b>176</b> 08:00		undeveloped lots.	n/a
	04 2021	·	
<b>177</b> 07:56	6 PM	area around donlands. very ugly	n/a
		Medium-scale retail has no place in the warm village	
	04 2021	atmosphere of the Danforth $\square$	
<b>178</b> 07:45			n/a
	04 2021		
<b>179</b> 07:38		More local, less mass retail.	n/a
	04 2021		,
180 07:33		Speeding over the viaduct continues to be a concern	n/a
Jan 0	04 2021	Plance no more chains like channers I	nlo
101 07.23	J PIVI	Please no more chains like shoppers!	n/a
Jan (	04 2021	How about affordable housing for homeless in the empty St.	
<b>182</b> 07:22		Catharine of Sienna church on Danforth, near Donlands?	n/a
.02			
		Area B -slowly developing . The neighborhood has changed	
Jan (	04 2021	and should be able to support more of the characteristics of	
<b>183</b> 07:17	7 PM	Area A (restaurants, walking appeal, niche retail)	n/a
	04 2021		
<b>184</b> 06:4		Bad modernization/renovation to exterior of buildings	n/a
	04 2021	Area B - reluctant to see buildings higher than 6 storeys on	,
<b>185</b> 06:37		Danforth, unless with significant set-back.	n/a
	04 2021	Box stores like Shoppers. Simply because the design is	n/o
<b>186</b> 06:30		standard and has nothing to do with the neighborhood.	n/a
187 06:17	04 2021 7 PM	Big bucks business are less appealing. I prefer to support individual, family owned businesses.	n/a
107 00:17	r FIVI	The Danforth's street front doesn't have as much historic	11/d
		charm/character as other areas of the city. Many of the	
		buildings are in poor shape. The character of the street is	
		informed much more by patio culture than the architecture.	
		For the Danforth to remain a destination it□	
Jan (	04 2021	needs to be walkable with lots of □	
<b>188</b> 06:09	9 PM	places (public and private) to sit and chat.	n/a

Respondents	Response Date	Responses	Tags
		I don't hate Shoppers and Foodland, but prefer to support	
	Jan 04 2021	individually owned or small local chains when I can. There	
189	06:07 PM	used to be more choice in food retailers.	n/a
	Jan 04 2021		
190	06:07 PM	Allow for condos with 1st floor retail	n/a
	Jan 04 2021	Area C appears to be just another residential area which	
191	05:55 PM	should not be compared with areas A or B.	n/a
	Jan 04 2021		
192	05:47 PM	Run down buildings along Character Area B	n/a
	Jan 04 2021	From Donlands to Linsmore, development is slow and	
193	05:41 PM	requires extra support/investment.	n/a
	Jan 04 2021	Character Area B has fewer small general interest buildings,	
194	05:38 PM	more 'institutional' requiring a parking lot.	n/a
		I find parts of Character Area B to be less appealing	
		because of the large apartment building with no storefronts	
		on the north side of the Danforth, and now on the south side	
		of the Danforth at Greenwood. I was hoping that this area	
		would be "cleaned up" with the addition of some small	
		boutique storefronts in the new building but it looks like most	
	Jan 04 2021	of that space is going to a beer store. And not much	,
195	05:33 PM	happening on the north side at that spot.	n/a
400	Jan 04 2021		,
196	05:32 PM	Too many of one type of shop	n/a
407	Jan 04 2021	_ , , , , , , , , , , , , , , , , , , ,	,
197	05:30 PM	Expanded patios take up already precious walking spaces	n/a
400	Jan 04 2021	Character area B is less appealing because of the height	
198	05:26 PM	variation and tasteless design of >2 storey buildings	n/a
400	Jan 04 2021	Area east of Donlands is uninspiring and needs streetscape	/
199	05:26 PM	enhancements	n/a
200	Jan 04 2021	B - feels colder, inconsistent - some too institutional/big box ,	2/2
200	05:24 PM	some too worn out	n/a
204	Jan 04 2021 05:22 PM	more corporate and big-box type stores that are everywhere	n/o
201	U5.22 PIVI	else.	n/a
		Lack of diversity; ownership of buildings determines what goes in. Too many chains going in, too many cash for gold	
		type places, now a big pawn shop is going in east of Pape.	
	Jan 04 2021	No character. At least the pilot project has helped to	
202	05:22 PM	minimize suburban feeling of 4 lane wide Danforth.	n/a
202	Jan 04 2021	Thirming of 4 lane wide Damorth.	11/4
203	05:16 PM		n/a
203	Jan 04 2021	Area west of Broadview is featureless except for the	11/4
204	05:14 PM	apartments and other buildings.	n/a
204	Jan 04 2021	Some of the institutional stuff in area B kills the life of the	11/4
205	05:12 PM	street.	n/a
203	00.12 1 101	ou oot.	11/4

Respondents	Response Date	Responses	Tags
		Summer patios crowd the sidewalk for pedestrians.	
		Landlords are able to keep storefronts empty (and claim it as	
	Jan 04 2021	a loss). THERE SHOULD BE A LAW AGAINST EMPTY	
206	05:11 PM	STOREFRONTS.	n/a
		Character Area A (and to a lesser extent C) has a homeless	
	Jan 04 2021	problem and is generally crowded (at from a COVID	
207	05:03 PM	standpoint)	n/a
	Jan 04 2021		
208	05:01 PM	So many empty shops	n/a
	Jan 04 2021	B seems not as well cared for. Needs some TLC. Perhaps	
209	04:57 PM	their BIA not as strong.	n/a
	Jan 04 2021	I don't visit B or C as frequently as A and am less motivated	
210	04:53 PM	to explore. C even more so than B.	n/a
		Depends what Character? Old is good! This has been a	
	Jan 04 2021	Greek area for many years and although I am not Greek, I	
211	04:53 PM	love the feel.	n/a
	Jan 04 2021	Area C is isolated from the adjacent neighbourhood, and the	
212	04:52 PM	park is underutilized	n/a
	Jan 04 2021	Retailers and restaurants need to keep their properties	
213	04:51 PM	looking smart and enticing	n/a
	Jan 04 2021		
214	04:47 PM	Big box stores, chain stores like Shoppers	n/a
	Jan 04 2021	Too many abandoned buildings around Broadview.	
215	04:45 PM	Restrictions too onerous	n/a
	Jan 04 2021		
216	04:44 PM	Shoppers drug marts are huge not small.	n/a
	Jan 04 2021	No apartment building should be built on the Danforth. The	
217	04:41 PM	avenue cannot support the traffic, both vehicle and foot.	n/a
	Jan 04 2021		
218	04:38 PM	No LCBO & Shoppers Drug Mart-style store fronts.	n/a
	Jan 04 2021		
219	04:37 PM	Business such as some bars or cafes that attract derelicts	n/a
	Jan 04 2021		
220	04:35 PM	Big box stores. le shoppers drug mart.	n/a
	Jan 04 2021	There's no interest at Area C. If I don't go to the school, the	,
221	04:31 PM	area isn't interesting.	n/a
	Jan 04 2021		
222	04:29 PM	Dirty, people lounging around the buildings outside	n/a
	Jan 04 2021		,
223	04:29 PM	AREA B - buildings of 8-9 stories are too high	n/a
	Jan 04 2021	We don't need big box, bright, glassy big retail. This is very	,
224	04:24 PM	meh and not relatable to the pedestrian realm.	n/a
		Loblaws site had huge unused parking lot that is an eyesore.	
	Jan 04 2021	Shoppers and LCBO should have never been allowed to	
225	04:24 PM	build one story factory buildings.	n/a
	Jan 04 2021 04:21 PM	large parking lots e.g. by shoppers / mcDonalds	n/a

Respondents	Response Date	Responses	Tags
	Jan 04 2021		1 4.90
227	04:21 PM	Medium scale opportunities are best served off Danforth	n/a
	Jan 04 2021		
228	04:18 PM	Lack of vegetation/places to gather	n/a
	Jan 04 2021		
229	04:16 PM	dumpy/shabby looking stores	n/a
	Jan 04 2021		
230	04:14 PM	C: create a bridgepoint kind of use. Dramatic, Exciting.	n/a
	Jan 04 2021		
231	04:13 PM	Empty store fronts and/or predominantly major chains	n/a
		Too modern, too many people, no parking, big retail stores	
	Jan 04 2021	coming in as rent is to high- not small diverse businesses or	
232	04:05 PM	restaurants.	n/a
	Jan 04 2021	New architecture is terrible. It's all fashion over function and	
233	03:44 PM	big corporate chain stores with no heart.	n/a
		Danforth between Donlands and Cowell - run down and not	
	Jan 04 2021	a lot of boutique retail or functional retail (shoppers/grocery	
234	03:34 PM	etc) to draw foot traffic	n/a
	Jan 04 2021	Large residential or office buildings with no ground level	
235	02:56 PM	storefront are less appealing	n/a
	Jan 04 2021		
236	02:03 PM	Stop letting in so many chains. No more Shoppers!!	n/a
	Jan 04 2021		,
237	01:14 PM	Buildings to be modern and kept tidy	n/a
		The strip between greenwood and linsmore ave, on the	
	lam 04 2024	north side of the Dan forth, In Character area B has too	
220	Jan 04 2021 12:57 PM	many bars that attract weird energy but I doubt there is much to be done about that.	n/a
230	Jan 04 2021	to be done about that.	п/а
220	12:26 PM	Encroachment of condo developments; chain retail	n/a
239	Jan 04 2021	Elicioaciilient oi condo developinents, chain retail	11/a
240	10:57 AM	Lack of large trees along Danforth	n/a
240	IU.UI AIVI	Things should happen organically. Parks ect will attract	11/4
	Jan 04 2021	people if they want to go there. You continue to force the	
241	10:56 AM	issues.	n/a
	Jan 04 2021		.,, \
242	10:50 AM	Some areas are poorly maintained or vacant buildings	n/a
L7L	10.00 / 11/1	Some arous are poorly maintained or vacant bandings	. 1, u

Respondents	Response Date	Responses	Tags
	Jan 04 2021	Large scale stores like LCBO and Shoppers reduce the street character, and increase the walking distance between stores. Major chains, such at Tim Hortons, A&W, Starbucks, etc., reduce opportunities for the local small scale entrepreneurs. Future development must not be constrained only to national chain stores that can commit to a lease prior to building construction instead, development and development financing must commit the majority of their commercial space to small business. Without these commitments, the Danforth will lose it's appeal and simply	
243	09:54 AM	become a street of chain stores.	n/a
244	Jan 04 2021 08:17 AM Jan 04 2021	Please continue to fight the chain retailers. One of the best aspects of Toronto's neighbourhoods is the uniqueness of the shopping.  Character Area C is dangerous to travel in/out of due to	n/a
245	07:15 AM	onramps.	n/a
	Jan 03 2021	I like how this area emphasizes multiple narrow storefronts. This should be maintained as large businesses or institutions, especially if the windows are covered, feel like unwelcoming "blank" spaces to pedestrians. (Bigger businesses should be encouraged to either go deep or go two-story rather than wide.) Though not in the same area, the Employment Service near Woodbine takes up approximately 5 store fronts and all the windows are covered which makes that whole block feel "closed" to the general public. As a short woman, these type of areas also feel a bit	
246	11:34 PM Jan 03 2021	unsafe.	n/a
247	09:45 PM Jan 03 2021	With planters and expanded patio, it is hard to see what is in the front while cycling	n/a
248	09:45 PM	Nothing medium-scale about Shoppers along the Danforth	n/a
249	Jan 03 2021 09:41 PM	I lack the understanding of policy implications on various types and sizes of businesses. So can't comment	n/a
250	Jan 03 2021 09:38 PM	Character area A should include entire block of Erindale and Ellerbeck (Green P lot looks to be excluded)	n/a
251	Jan 03 2021 09:36 PM Jan 03 2021	Remove all the bike lanes. Bicycles shouldn't be allowed.	n/a
252	09:21 PM Jan 03 2021	Lack of Street art.	n/a
253	08:51 PM Jan 03 2021	Keep it a destination area for local economy	n/a
254	08:49 PM Jan 03 2021	too many big box stores is not appealing Area C is disconnected and featureless - a missed	n/a
255	08:40 PM Jan 03 2021	opportunity	n/a
256	08:27 PM	The bike lanes make it less appealing	n/a

Respondents	Response Date	Responses	Tags
rtoopondonto	Jan 03 2021	Planters along Woodbine Danforth are full of weeds unless	rago
257	08:09 PM	adjacent businesses plant their own.	n/a
	Jan 03 2021	,	
258	08:01 PM	Vacant/boarded up lots	n/a
	Jan 03 2021	•	
259	06:29 PM	Too many shoppers and chains already	n/a
	Jan 03 2021	Charcater C: separated, no personality, feels too functional.	
260	04:37 PM	Uninteresting.	n/a
	Jan 03 2021	Area B - less building diversity, "historical main street" feel, &	
261	04:06 PM	walkability	n/a
	Jan 03 2021	Character area B (as opposed to A) had less public art,	
262	03:43 PM	public spaces/greenspaces, patios, great building design	n/a
	Jan 03 2021		
263	01:55 PM	Character Area C is less appealing due to lack of access.	n/a
264	Jan 03 2021 11:04 AM	Character area C. The apartment's lawn area is looking quite forlorn. The turn to Cambridge also feels a bit silly and i'm not sure why it's there (it works as a shortcut that i am guilty of using. but do we want a residential street as a shortcut?). That area has little to no feel to it.	n/a
204	Jan 03 2021	Lack of shade; covered street-facing windows; patio over-	TI/ CI
265	10:27 AM	encroachment onto sidewalk; shabby street furniture.	n/a
266	Jan 03 2021 10:07 AM	Area B is less welcoming and less appealing than Area A because of the larger 8-9 story buildings. but has better parking and more sidewalk space.	n/a
267	Jan 03 2021 09:37 AM	Big box style buildings and businesses e.g. Shoppers Drug Mart. Whoever approved the Shoppers at Ellerbeck should be named and shamed.	n/a
268	Jan 03 2021 09:26 AM	All good.	n/a
269	Jan 03 2021 04:04 AM	Empty storefronts.	n/a
270	Jan 02 2021 11:38 PM	Medium-scale: There is already a proliferation of chains for groceries & pharmacies in Toronto. I would prefer more independent business	n/a
271	Jan 02 2021 10:48 PM	Character Area C is less appealing than Area A due to the DVP on-ramp and no retail - right now it's an area to pass through rather than linger.	n/a
272	Jan 02 2021 10:10 PM	Don't do anything that's going to add more congestion to the Danforth or other secondary streets for God sakewe already have enough issues with traffic and density .s Focus on supporting businesses so they don't shut down because of the rising effects of Covid .	n/a
273	Jan 02 2021 08:49 PM	No comment	n/a
274	Jan 02 2021 08:13 PM	Area c is dangerous where cyclists move into car lanes	n/a

Respondents	Response Date	Responses	Tags
	Jan 02 2021		- J
275	08:09 PM	Medium-scale retail change the character of the street	n/a
	Jan 02 2021	Ŭ	
276	07:43 PM	I didn't like the Covid patios that forced cyclists into traffic.	n/a
	Jan 02 2021	·	
277	07:40 PM	None	n/a
278	Jan 02 2021 07:36 PM	It just seems like having all of these things makes for an even more congested Danforth. It is already fairly congested in the summer	n/a
279	Jan 02 2021 07:36 PM	Fountain area at Logan is not appealing to me and I think could use more energy	n/a
	Jan 02 2021 04:21 PM Jan 02 2021	Appearance of Chain stores such as Shopper's Drug Mart selling groceries, Dollarama, at the expense of independents.  McDonalds has to go. Creates a hole for money in the area	n/a
281	03:36 PM	to go to big biz rather than folks that live around here.	n/a
282	Jan 02 2021 12:21 PM	No to more than 3 storey buildings	n/a
283	Jan 02 2021 11:56 AM	Don't like low rise buildings.	n/a
284	Jan 02 2021 11:40 AM	I believe a 6 storey maximum throughout is more practical in the long term.	n/a
005	Jan 02 2021	Languisite to Danforth due to demonstrate bile langu	
285	10:26 AM	Less visits to Danforth due to dangerous bike lanes	n/a
000	Jan 01 2021	Character C is hard to access and feels cut off from the	/
286	11:53 PM	Danforth.	n/a
287	Jan 01 2021 11:04 PM	Need more medium to high rise	n/a
288	Jan 01 2021 06:43 PM	Buildings without character or charm	n/a
289	Jan 01 2021 03:19 PM	Area C - there's no reason for me to ever go there	n/a
290	Jan 01 2021 10:45 AM	Run down empty buildings	n/a
291	Dec 31 2020 05:11 PM	Need more density similar to Condo's in Leslieville	n/a
292	Dec 31 2020 03:23 PM	Vacant store fronts leading to spread, and fewer pedestrians	n/a
293	Dec 31 2020 02:31 PM	It looks worn down.	n/a
294	Dec 31 2020 12:56 PM	Lack of trees, monochronistic buildings, no pride of owners to make building look better	n/a
295	Dec 31 2020 10:14 AM	Institutional buildings, corporate storefronts and chains (eg. recall, shoppers, pizza pizza etc)	n/a

Respondents	Response Date	Responses	Tags
- to portalonto	Tooponoo Bato		1.090
		The least appealing parts of the character areas are narrow	
		sidewalks and lack of patios. Also large commercial buildings	
	Dec 31 2020	like Shoppers Drug Mart take up too much street front space	
296	08:29 AM	and ruin the character of the street.	n/a
	Dec 30 2020		
297	10:12 PM	Empty store fronts, too much shade and narrow sidewalks.	n/a
		For the architecture, rather than a consistent look, as that	
	Dec 30 2020	doesn't exist now, nor should it in future, I feel consistency needs to rest with the planning expectations (height, set	
298	07:10 PM	backs, retail at the base, etc.) versus the aesthetic	n/a
290	Dec 30 2020	lots of medium-scale retail, new condo buildings, no green	II/a
299	06:17 PM	space	n/a
200	Dec 30 2020	ориос	11/4
300	06:17 PM	New, low rise construction should not be permitted.	n/a
	Dec 30 2020		
301	05:46 PM	Some buildings run down	n/a
	Dec 30 2020	Donlands-Coxwell - less appealing because of type of	
302	05:38 PM	retail/restaurants	n/a
	Dec 30 2020		
303	05:31 PM	Traffic Movement of Goods and Services	n/a
	Dec 30 2020	Character Area C - doesn't support activities, just a pass	
304	04:44 PM	through	n/a
225	Dec 30 2020	I would like to see the number of larger retail stores kept to a	,
305	04:23 PM	minimum.	n/a
206	Dec 30 2020 04:15 PM	Lack of setback.	n/a
306	04. 13 FW	For an area with so many churches Donlands To Greenwood	11/a
	Dec 30 2020	could be much more attractive. I love the small squares with	
307	04:15 PM	gardens and benches, put one there.	n/a
	Dec 30 2020	gardene and penenee, partene anere:	117 CA
308	03:27 PM	Safety and aesthetic	n/a
	Dec 30 2020	Distinctness, small unique businesses, narrow sidewalks,	
309	02:31 PM	less parking	n/a
		There's a dead zone between Pape and Greenwood, empty	
		lots, empty storefronts, not a lot of trees, car rental that takes	
		up a lot of space. Sidewalks are narrow where the church	
	Dec 30 2020	and mosque are and the LCBO, not very pleasant to walk by	
310	02:28 PM	them. It's feels more rundown.	n/a
244	Dec 30 2020	Cheap or gaudy signage on business marquees. Fast food chains.	n/c
311	01:15 PM Dec 30 2020	CHAIRS.	n/a
312	12:56 PM	Nothing	n/a
312	12.00 1 IVI	Character Area C could have much better use. There must	11/4
	D 00 0000		
	Dec 30 2020	be beautiful views and opportunities for careful development	

Pospondonts	Response Date	Responses	Tage
Respondents	Dec 30 2020	Responses	Tags
31/	09:21 AM	Franchise stores	n/a
314	03.21 AW	There is no density on the Danforth. Paris is pretty much 6	11/4
	Dec 29 2020	stories and that seems to create critical mass. Keeps the	
315	10:48 PM	streetscape diverse and alive.	n/a
010	Dec 29 2020	otroctodepo divordo dila dilvo.	11/4
316	09:59 PM	The bike lanes are less appealing!	n/a
0.0	Dec 29 2020	too few storefronts. Too tall/imposing buildings, too new	,
317	04:57 PM	(nothing historical)	n/a
	Dec 29 2020	Apartment or condo buildings that don't have shops or	
318	04:13 PM	publicly available amenities on the ground level.	n/a
		The Danforth is still littered with street killing big box retail	
		like LCBO and Shoppers/Rexall — Planning needs to find a	
		way to enforce against the block busting and blank walls that	
	Dec 29 2020	they're allowing all over the place. It's killing what makes the	
319	12:04 PM	Danforth special.	n/a
		Medium scale retail should be moved away from main	
	Dec 29 2020	streets along character areas; there's general over	
320	10:52 AM	abundance of drug stores and bank branches.	n/a
	Dec 29 2020		
321	10:08 AM	Can be squat and showing its age in parts.	n/a
		Medium scale retail opportunities - don't want to force out the	
	Dec 29 2020	smaller independent stores & restaurants that make the	
322	09:54 AM	Danforth unique and special	n/a
	Dec 29 2020	pretty bleak near Greenwood and Donlands; very good from	
323	09:24 AM	Jones to Broadview	n/a
	Dec 27 2020		,
324	12:23 PM	Area B is more derelict with empty storefronts	n/a
005	Dec 27 2020	More storefronts/restuarants on main street tend to get more	/ -
325	11:59 AM	pedestrian traffic vs commersial use.	n/a
	Dag 00 0000	I was very dissapointed years back when shoppers DM took	
226	Dec 26 2020 11:12 AM	over the historic Tull Funeral home and left only a vague facade of it's existence.	n/a
320	Dec 26 2020	lacade of it's existence.	II/a
327	10:34 AM	Extending Patio size prohibits walking	n/a
321	10.54 AW	parking lots located in front of building (e.g. former budget	II/a
		rental site); garbage/recycling receptacles often dirty; trees	
	Dec 24 2020	and tree pits are not well designed - even new ones in the	
328	03:43 PM	east end	n/a
0_0	Dec 24 2020	larger retail/business fronts detract from warmth/intimacy	,
329	02:58 PM	promoted by many new design elements.	n/a
	Dec 24 2020	, , , , , , , , , , , , , , , , , , , ,	
330	12:43 PM	The Broadway end of the area is filling up with chain stores.	n/a
	Dec 22 2020	3 1	
331	10:05 AM	Fewer fun or useful businesses in area B than A	n/a
	Dec 21 2020	Greenwood Towers is breaking the continuity of the avenue,	
332	10:41 AM	no more such large frontage on Danforth	n/a

Respondents	Response Date	Responses	Tags
	Dec 19 2020	If it's too run down, neglected, and if it doesn't enable	-3-
333	09:38 AM	community activity	n/a
	Dec 18 2020	, ,	
334	01:49 PM	need denser streetfront with residential above	n/a
		Character area B is less appealing due to the new 8-9 story buildings and fewer restaurants□	
335	Dec 17 2020 10:07 PM	Character area C is unappealing due to big box store and large towers	n/a
336	Dec 17 2020 06:53 PM	Big box stores/chains. Ugly architecture - facades. Where design was maximized for cars and not people.	n/a
337	Dec 16 2020 08:44 PM	only shops and housing for high income earners	n/a
	Dec 15 2020 01:48 PM	Too open. Not enough greenery. Buildings without storefronts.	n/a
	Dec 14 2020	because they don't really look like such a happy street, it's	
	08:44 PM Dec 14 2020	more like dark and broken and not so appealing	n/a
340	08:43 PM	Area B is darker and driver's go faster	n/a
341	Dec 14 2020 08:15 AM	TALL UILDINGS	n/a
342	Dec 13 2020 11:55 PM	Not sure why it stops at Dawes. Extend it.	n/a
343	Dec 13 2020 09:35 PM	Where bigger stores like the LCBO and Shoppers have been built the character of the street has been destroyed.	n/a
344	Dec 13 2020 08:33 PM	Garbage + not all items and services are nearby.	n/a
345	Dec 13 2020 07:47 PM	I like to see the small town approach to the Danforth are. Keep it walkable.	n/a
346	Dec 13 2020 03:54 PM	Area B has long 'dead' zones (church, mosque, vacant lot, funeral home, senior's home, low income housing facing endon to Danforth, BORING) with minimal commercial interest. Makes walking/shopping/window shopping tedious.	n/a
347	Dec 13 2020 01:50 PM	Area C. Not integrated into The Dan	n/a
348	Dec 13 2020 03:34 AM	Large footprint retailers like Shoppers and LCBO and Now Mc donalds are slowly destroying character of the neighbourhood.	n/a
349	Dec 12 2020 09:46 PM	An area with big box type stores - like Shoppers Drug Mart and LCBO beside one another create a vacant feel to the street.	n/a
350	Dec 12 2020 09:22 PM	Trashy look to too many buildings. Could be improved with relatively little money, but some aesthetic standards.	n/a
351	Dec 12 2020 11:10 AM	C-On ramp to DVP cuts off Eastbound cyclists. Terrifying and dangerous! □	n/a

Pospondonts	Posnonso Dato	Pagnangag	Tage
Respondents	Response Date Dec 12 2020	Responses	Tags
252	10:49 AM	empty store fronts	n/a
332	Dec 12 2020	Fast motor vehicle traffic and the exhaust fumes that come	II/a
353	10:45 AM	with it.	n/a
000	Dec 12 2020	Too many Greek restaurants. I love a few, but please more	11/4
354	09:21 AM	diversity.	n/a
	Dec 12 2020	no high rises as they destroy overall ambiance and create	
355	09:00 AM	too much shade	n/a
356	Dec 12 2020 05:14 AM	A is most appealing. C is cut off from the main drag and B can sometimes feel too set back and with a dearth of retails. By the time one gets to the big box stores further east, the street loses intimacy	n/a
357	Dec 12 2020 02:05 AM	Medium scale retail is ugly mass produced buildings. O.K. if they fit architecturally and the corporate facade was hidden or very muted.	n/a
	Dec 12 2020		
358	12:08 AM	Character area c seems to have less historic appeal.	n/a
359	Dec 11 2020 09:57 PM	Gerrard Square area. Park needs help and area is needing a refresher than is more for the average person. the South Riverside area is one of the richest in the city and doesn't need any more money spent on them. At least 2 of the roads should be without speed bumps if you are going to ruin the Danforth.□	n/a
	Dec 11 2020 09:48 PM	Danforth gets more unappealing as you go east due to the boring, flat, even builds that do not attract anyone. The people that live east on the Danforth migrate to Greek town for that warm fuzzy feeling of a neighbourhood with value.	n/a
	Dec 11 2020	, , ,	
361	09:18 PM	too much emphasis on "growth"	n/a
	Dec 11 2020	Too much traffic in west of Broadview region, feels unusable	
362	09:00 PM	/ dangerous to pedestrians	n/a
202	Dec 11 2020	Navy and at an any and has noted with a street access	/
	08:15 PM  Dec 11 2020 07:57 PM	New condo at greenwood has retail with no street access beginning to be too many franchise stores and lower quality foods as rents too high for best chefs/restaurants. Used to like food on danforth but now choose leslieville over eating at danforth because of quality of boutique chef owned restaurants.	n/a n/a
	Dec 11 2020		
365	12:42 PM	The B area is more sketchy to walk along at night	n/a
366	Dec 11 2020 11:49 AM	Area B looks ugly (sorry!) Gas stations, car rental lits, auto repair, institutional buildings with 'dead' streetscape. The area gets better east of Linsmore	n/a
367	Dec 10 2020 06:55 PM	large chain restaurants take away from diversity of area	n/a
		J 122222 2012 2012 J WITCH GITTER	.,

Respondents	Response Date	Responses	Tags
	Dec 10 2020	I find "Character Area B - Donlands to Coxwell" to be more in	9
368	06:28 PM	need of improvement in many areas that the other areas	n/a
000	Dec 10 2020	inode of improvement in many arous that the other arous	11,4
360	04:35 PM	Lack of architectural character in Character Area B.	n/a
303	Dec 10 2020	Lack of architectural character in originates.	II/a
270	04:21 PM	Kaan law riga. Kaan affardahla	nlo
370		Keep low rise. Keep affordable.	n/a
074	Dec 10 2020		
3/1	03:32 PM	colours would be in black and white and few shops-stores	n/a
	Dec 10 2020		
372	03:20 PM	Stores for lease, garbage on street, noisy with cars.	n/a
	Dec 10 2020		
373	12:06 PM	Historic, small scale	n/a
374	Dec 10 2020 10:41 AM	Corner of Greenwood / Danforth as a result of the condominium sue to height, more shade, extra lighting extending higher in the sky is very distracting from the view of the downtown.	n/a
	Dec 10 2020		
375	09:48 AM	Too many large scale spaces, too modern look, lots condos	n/a
	Dec 10 2020		
376	09:20 AM	vacant store fronts.	n/a
	Dec 09 2020		
377	07:41 PM	Large patios often crowd out pedestrian walkspace	n/a
	Dec 09 2020 06:38 PM	In character area B, there are currently a disproportionate amount of fast money lenders and "dive" bars that make the area less appealing and feel less safe.	n/a
379	Dec 09 2020 05:59 PM	Having medium scale retailers move in increases rent on the Danforth driving small size mom & pop stores away. The character of the Danforth has changed by having retailers overtake storefronts.	n/a
	Dec 09 2020		
380	04:39 PM	no gentrification please	n/a
	Dec 09 2020	Unshaded, undecorated sidewalks adjacent to high traffic	
381	10:15 AM	streets. minimal variety in shopping and restaurants	n/a
	Dec 08 2020	C - accessibility to the area is difficult, never think about	
382	11:45 PM	going to this area	n/a
	Dec 08 2020	You mess with things that took generations to develop and	
383	07:18 PM	force unatural elements into an area that doesnt need it.	n/a
	Dec 08 2020 01:48 PM	Between Pape and Greenwood is full and depressing, would like to esp see upgrades to revitalize this space. Honour and maintain the small character/longtime diners and grocery stores	n/a
	Dec 08 2020		
385	11:03 AM	east of pape, lack of continuity in built form typology	n/a
	Dec 08 2020	To many tall building that block nature lighting and create	
	10:14 AM	wind tunnels	n/a

Respondents	Response Date	Responses	Tags
rtespondents	Dec 08 2020	responses	rags
387	01:42 AM	Big boxes and high rises unwelcome.	n/a
00.	Dec 07 2020	2.19 25X65 and mgm ness and section	11/4
388	08:31 PM	Area B is less appealing. Empty lots, deteriorating stores.	n/a
		I'd prefer the Shopper's and 'big box stores' to be off	
	Dec 07 2020	Danforth Avenue, or behind it, kind of like the Valu-Mart near	
389	07:57 PM	Danforth and Woodbine is.	n/a
	Dec 07 2020	Some infill building between Donlands & Coxwell do not	
390	07:24 PM	create street life and create areas with little street activity	n/a
	Dec 07 2020		
391	05:00 PM	Too many box stores/chains, small sidewalks, anemic trees	n/a
	Dec 07 2020		
392	05:00 PM	B - between donlands and greenwood needs help to revitalize	n/a
000	Dec 07 2020	Cement wasteland. Planters and trees make all the	1
393	04:28 PM	difference.	n/a
204	Dec 07 2020 02:20 PM	Rarely go to Character Area B. Stores, restaurants and	n/a
394	U2.20 PIVI	appearance not appealing. As a driver as I pay my road taxes, I do not agree with the	II/a
		bike lanes especially in the winter and having to close it to	
	Dec 07 2020	one lane. It is absolutely absurd and I have an issue with	
395	01:07 PM	this.	n/a
	Dec 07 2020	Small independent shops and restaurants are always a good	,
396	12:01 PM	thing versus big box stores	n/a
		BETWEEN DONLANDS AND GREENWOOD NEEDS REAL IMPROVEMENT   SO MANY BARS/RESTAURANTS BETWEEN COXWELL	
	Dec 07 2020	AND GREENWOOD ARE QUITE OFF PUTTING DUE TO THEIR FACADES. ALSO AFTER HOUR BARS ARE QUITE PREVALENT AND LATE NIGHT I AND MY FAMILY ARE QUITE INTIMIDATED WHEN WE AND IF WE HAVE TO PASS BY. I SEE SO MANY BRAWLS OUTSIDE THE BARS BETWEEN MONARCH PARK AND LINNSMORE. I DO NOT INVITE FRIENDS TO DINE WITH US IN THESE	
397	11:32 AM	SPOTS MUCH AFTER EIGHT OR NINE PM	n/a
000	Dec 07 2020	and the color of the Champans is a second state and of the	
398	11:25 AM	medium scale eg the Shoppers is completely out of character	n/a
200	Dec 07 2020 11:21 AM	Some stretches Hodge Podge looking	n/a
333	Dec 07 2020	Johns stretches Houge Fouge looking	11/a
400	11:08 AM	Higher-story buildings	n/a
	Dec 07 2020	Area C: feels like just big buildings and just cars and roads  □ Area A: Between Jones and Greenwood doesn't have a	
401	10:44 AM	great street feel. Sidewalks are narrow and doesn't have "destinations" to visit and linger in.	n/a
		··-· ··· ··· ··· ··· ··· ··· ··	

Respondents	Response Date	Responses	Tags
	Dec 07 2020	Area B between Donlands and Greenwood needs the most	
402	10:33 AM	help.	n/a
	Dec 07 2020	Greektown signage—really not helpful to branding. Nobody I	
403	09:58 AM	knows calls it that!	n/a
40.4	Dec 07 2020		,
404	09:09 AM	Not enough green.	n/a
405	Dec 07 2020 08:44 AM	Nood to keep oberester and individuality	n/a
405	00.44 AW	Need to keep character and individuality	II/a
	Dec 06 2020	I do not want to see any more Shopper's Drugmarts and	
406	09:48 PM	other cloned retail eroding the unique character of Danforth.	n/a
100	Dec 06 2020	3	
407	09:17 PM	Lower retail density - surface parking lots, etc	n/a
408	Dec 06 2020 08:20 PM	I would not mind if some larger condo buildings were constructed along Danforth, and/or maybe some senior living/assisted living spaces, that had a max of say 6 or so floors. It would be nice to encourage more senior living opportunities here, in higher rise or low-rise buildings, as it's an area that so amenable to elderly, but mostly to those who live with families in homes in the area. Something like what was developed for seniors in Regent Park.	n/a
	Dec 06 2020		
409	07:28 PM	East of Donlands: blah	n/a
410	Dec 06 2020 06:16 PM	I like that there are many easily accessible small businesses along the Character Areas A and B - I find it gives a sense of liveliness and variety. With that bias, I find Character Area C less appealing, likely because it does not seem as relevant to the public or have much happening.	n/a
	Dec 06 2020		
411	04:44 PM	Some needing repair and refresh	n/a
412	Dec 06 2020 02:56 PM	The area between Donlands and Victoria Park although may be considered to have certain heritage characteristics attracts undesirable an citizen segment preventing further investment into this area. If the city doesn't make it easy for developers, this section of the Danforth will continue to be a throughway.	n/a
	Dec 06 2020		
413	02:52 PM	Not enough street plantings for shade, windbreaks	n/a
	Dec 06 2020		,
414	02:05 PM	Stong urban design always makes for strong economy	n/a
415	Dec 06 2020 02:00 PM	Area B has less characters and also contains the high rises	n/a
416	Dec 06 2020 01:39 PM	Area C - hemmed in by fast moving traffic.	n/a

Respondents	Response Date	Responses	Tags
	Dec 06 2020	Basement wells on the front street are less attractive and	
417	12:24 PM	seem to attract low quality businesses	n/a
	Dec 06 2020	Density in areas A-B should be increased particularly on the	
418	12:14 PM	south side of Danforth. Doubled to 8 stories.	n/a
	Dec 06 2020	Area B is less appealing than A because the aesthetics are	,
419	12:14 PM	left to the BIA which is clearly less affluent.	n/a
	Dec 06 2020	Character B. Seems to be harder to maintain and allow for	
420	12:05 PM	older buildings to get run down	n/a
	Dec 06 2020	3 3	
421	12:01 PM	Parking lots	n/a
		Coxwell area is dirty and there is dog shit everywhere and a	
		funny smell. Too many homeless people and drug addicts	
	Dec 06 2020	walking around. Where are the services for these people	
422	11:58 AM	around here? They're all downtown.	n/a
	Dec 06 2020		
423	11:47 AM	Needs more density. Businesses are struggling	n/a
		Traits like empty, un renovated spaces, more chains (like	
		A&W, Popeyes, etc) popping up in old small business	
	Dec 06 2020	spaces, and garbage stations that aren't maintained/and are	
424	11:36 AM	broken/spewing out some garbage.	n/a
	Dec 06 2020		
425	09:27 AM	8-9 storey buildings too high, poor architecture	n/a
		Character area C is not terribly nice, it seems too car	
	Dec 06 2020	focused and it has one of the ugliest supermarkets in east	
426	08:56 AM	Toronto.	n/a
		Character C and B need work. I never go west of broad view	
	Dec 06 2020	and east of Donlands to cox well is also a bit of a mix bag	
427	08:51 AM	(go away u haul parking lot!)	n/a
400	Dec 05 2020		,
428	10:37 PM	Area B is kind of ugly with very uniform buildings.	n/a
400	Dec 05 2020	The area of Pape to Greenwood is especially run down and	,
429	01:43 PM	bleak. It has no character or appeal. It is a dead zone.	n/a
400	Dec 05 2020	Character area A too little consists and in state	2/2
430	01:39 PM	Character area A - too little consistency in style	n/a
121	Dec 05 2020 01:34 PM	Large parking lots are visually unappealing	n/a
431	UI.J4 FIVI	I worry a lot about the homogenization of box stores and fast	11/4
	Dec 05 2020	food. We need to preserve character if we want to be a	
132	12:26 PM	destination.	n/a
432	Dec 05 2020	ucounation.	11/a
<b>433</b>	12:23 PM	Broadview, looks sterile; most do not like to walk there.	n/a
433	Dec 05 2020	Leaving only facades of heritage buildings, Not fully	11/4
434	12:21 PM	accessible.	n/a
734	Dec 05 2020	accessible.	11/4
435	11:42 AM	Character area B, poor quality of store front and signage.	n/a
700	1 1. T. / \(\VI	Character and b, poor quality of store front and signage.	. I, G

Pagnandanta	Bosponso Data	Beenenees	Togo
Respondents	Response Date	Responses closed □	Tags
	Dec 05 2020	_	
136	11:35 AM		n/a
430	11.00 AW	conform the store fronts. Right now it's a mish mash of new	II/a
		and old and mangy. It would be great if it felt like more of an	
		old time district. Awnings-I would be more inclined to spend	
		time there on danker days. The Patio set up feel like cheap	
		pop ups at some places. Vendors should invest in making	
	Dec 05 2020	these areas more comfortable and inviting if they are to	
437	10:34 AM	remain.	n/a
	Dec 05 2020	Medium-scale retail buildings are designed generically and	
438	10:17 AM	look out of character and unappealing	n/a
	Dec 05 2020	is a control of character and anappearing	
439	10:15 AM	Big box stores like Shoppers, LCBO, Dollar Store.	n/a
.30	Dec 05 2020	5	= 1
440	10:04 AM	big box stores like LCBO and Shoppers drug mart	n/a
	Dec 05 2020	5	
441	09:37 AM	interesting, diverse, unique, character driven and memorable	n/a
	Dec 05 2020	Area A: neglected, rundown, parking lot/big box store out of	
442	08:54 AM	character.	n/a
		Area C. Overall more intimidating area with more aggressive	
	Dec 05 2020	traffic, more massive sized buildings. A place to travel	
443	08:12 AM	through rather than spend time at	n/a
		We need ways to remove beggars from the streets; we	
	Dec 05 2020	should look to Singapore or Tokyo for lessons in how to	
444	07:38 AM	create safe and appealing public spaces.	n/a
	Dec 05 2020		
445	07:38 AM	Not enough bike locking opportunity	n/a
	Dec 05 2020	Character b - empty lots and buildings that are poorly	
446	06:17 AM	maintained.	n/a
	Dec 05 2020	Medium scale retail takes away from the character and	
447	05:21 AM	appeal of visiting the area.	n/a
	Dec 05 2020		
448	01:12 AM	Area B feels unsafe at night, some dodgy spots	n/a
	B 05 2222	Residential streets are loaded with parked cars and no	
	Dec 05 2020	space left for people to bike. Danforth needs parking for	
449	12:11 AM	business/customers, residential streets do not.	n/a
		Big store chains, such as Shopper's Drug Mart and LCBO,	
		while necessary, ruin the landscape and character of the	
	D 04 0000	street due to their size and usually unattractive architecture.	
450	Dec 04 2020	Require better architecture or place them within walking	n/o
450	11:43 PM	distance but not right on the main street.	n/a
	Dec 04 2020	Fuck the Honda and Car wash. Wasted space. And the	
<i>1</i> 51	11:30 PM	townhouses too. Fuck those guys. Dead walking space. Have to have storefronts all the way along Danforth.	n/a
401	Dec 04 2020	Trave to have storenonts all the way along Daniotti.	11/4
452	10:12 PM		n/a
432	IV. IZ FIVI		11/a

Boonandanta	Boononee Dete	Beenenees	Togo
Respondents	Response Date Dec 04 2020	Responses	Tags
450		The hig hay stores are ruining Denforth	n/o
453	09:57 PM	The big box stores are ruining Danforth	n/a
AEA	Dec 04 2020	aidevalle viidtha vaatvietad due ta natio aimaa	20
454	09:35 PM	sidewalk widths restricted due to patio sizes	n/a
455	Dec 04 2020	A lot of Character B looks like a slum. The owners do not	
455	09:27 PM	take the same pride in the appearance of their businesses.	n/a
		B - the north side of Danforth between Donlands and Greenwood has too many really bad bars populated by very	
	Dec 04 2020	drunk people all day every day with overgrown lots in	
456	09:25 PM	between.	n/a
400	Dec 04 2020	Area B depressing because street/traffic dominates	11/4
457	09:25 PM	experience	n/a
401	Dec 04 2020	охроненое	11/4
458	09:00 PM	Please do not create too much density	n/a
400	33.00 1 141	Do not like idea of Med-Large businesses driving up the	.,, 4
	Dec 04 2020	rental cost potentially pushing out independent business (like	
459	08:52 PM	in the Beach)	n/a
100	Dec 04 2020	Area B still has sketchiness pockets, visual ugliness in	
460	08:50 PM	buildings between Donlands & Linsmore	n/a
	00.001 111	When high-rises are built in residential neighbourhoods, it	.,,
		looks disjointed and ugly. It's better for buildings to be	
	Dec 04 2020	consistently low to mid-rise across the board. Makes for	
461	08:48 PM	better sightlines for all residents in the neighbourhood.	n/a
	Dec 04 2020	Too continuously flat fronted. No breaks in the buildings or	,
462	08:14 PM	developments.	n/a
		The patios take up too much space, leaving people forced to	
	Dec 04 2020	merge into narrow areas in order to pass. Not good in a	
463	08:07 PM	pandemic, and leading to congestion at busy times.	n/a
	Dec 04 2020		
464	07:53 PM	No more condos or retail opportunities like Shoppers.	n/a
	Dec 04 2020	Main gravel / dirt paths in Riverdale Park for mountain bikes	
465	07:48 PM	and cyclocross bikes. Everything is getting paved.	n/a
		Character Area B has too many empty spaces - parking lots,	
	Dec 04 2020	vacant lots, abandoned commercial space. Particularly	
466	07:46 PM	between Donlands & Greenwood.	n/a
	Dec 04 2020	Area B. not as nice to walk along. Much "seedier" feeling in	
467	07:36 PM	areas.	n/a
	Dec 04 2020		
468	07:34 PM	Tasteless street furniture, lighting, etc. without uniformity	n/a
		The current layout that is part of the study is ugly and not	
		safe. I tend to avoid Danforth now. I want to support the	
		business owners but the way it is now makes the whole	
		commercial strip less appealing. One can't even pick up a	
		heavy bag of cat food without a plan before one sets out. It	
	Dec 04 2020	forces people like me to shop online which I would prefer not	
469	07:26 PM	to.	n/a

Respondents	Response Date	Responses	Tags
	Dec 04 2020	·	
470	07:08 PM	Lack of parking.	n/a
	Dec 04 2020		
471	07:05 PM	Pedestrians cross bike lane without looking.	n/a
	Dec 04 2020		
472	06:42 PM	Less big box and specifically A&Ws	n/a
	Dec 04 2020		
473	06:41 PM	The sidewalks are too narrow on busy weekends.	n/a
474	Dec 04 2020 06:37 PM	Area B looks generally shittier than the other areas. It needs help but NOT in the form of buildings greater than five stories.	n/a
475	Dec 04 2020 06:34 PM	Too many chain stores. Let those abominations take over the suburbs and leave us alone. The Danforth is losing character with each A&W and Starbucks.	n/a
476	Dec 04 2020 06:31 PM	Donlands going east, right now it feels empty, no sense of neighborhood.	n/a
477	Dec 04 2020 06:26 PM	The addition of new buildings 6-8 stories is unappealing on a street where almost every building is 2 storeys. Keep the scale smaller. Area C is not well maintained. Public areas, parkland around buildings could be beatified and put to better use.	n/a
478	Dec 04 2020 06:22 PM	Hoping there's a way to make the bike lane appear more permanent.	n/a
479	Dec 04 2020 06:21 PM	Please no more condos	n/a
480	Dec 04 2020 06:21 PM	Areas of large frontages/ no fine grade retail east of Donlands	n/a
481	Dec 04 2020 06:20 PM	Too many Shoppers Drug Marts	n/a
482	Dec 04 2020 06:17 PM	Parking	n/a
483	Dec 04 2020 06:17 PM	Character area 3 and traffic intersection is ugly	n/a
484	Dec 04 2020 06:17 PM	C is isolated hard to access ☐ B has less character or style to buildings and less trees	n/a
485	Dec 04 2020 02:31 PM	As above - too many box stores and fast food restos	n/a
486	Dec 04 2020 02:28 PM	Out of place development.	n/a
487	Dec 04 2020 12:56 PM	No	n/a

Respondents	Response Date	Responses	Tags
488	Dec 04 2020 10:51 AM	Character Area C is unappealing because it feels physically separate from the rest of the street. It lacks a main street feel, the roadway is too wide, ground uses are not active, the City Adult Learning Centre creates a boring dead space due to its lawn and considerable distance from the street, and the buildings do not have a common identity. This area also fails to create a welcoming entrance to the iconic Bloor Viaduct. I hope this could be changed in the future.	n/a
489	Dec 04 2020 03:04 AM	Yes, it's a nice idea.	n/a
490	Dec 03 2020 10:43 PM	Empty storefronts	n/a
491	Dec 03 2020 10:12 PM	A little variety in some new and higher buildings to break some of the monotony east of Pape Ave. That section (only) is drab and unsafe looking.	n/a
492	Dec 03 2020 10:02 PM	Danforth is already charming and doesn't need to be redone	n/a
493	Dec 03 2020 09:23 PM	Parking lot at Danforth not on side street, trees blocking store signs, empty storefronts, too many medium scale, big name retail ie dollaramas, ShoppersDrug Marts etc	n/a
494	Dec 03 2020 07:56 PM	boutique retail - people with \$\$\$ don't need more; prioritize people with less	n/a
495	Dec 03 2020 07:54 PM	Planters impeded walkability, would favour in ground trees	n/a
496	Dec 03 2020 07:32 PM	I don't like big box scale like Shoppers.	n/a
497	Dec 03 2020 07:22 PM	Upgrade and revitalize Area B. Too transient	n/a
498	Dec 03 2020 06:23 PM	Across all character areas there has to be allowances for slightly higher heights of mixed use buildings along Avenues. These locations offer huge potential for creating more live/work spaces and affordable rental close to transit. Provided that the appropriate design is used (set backs, stepping down of heights, etc.), there are opportunities to increase density.	n/a
	Dec 03 2020 06:22 PM	I don't like the word 'lingering' I know it's not intended in a negative way but for some reason I think of it that way	n/a
	Dec 03 2020 05:20 PM	The overall appearance of the area could be improve.	n/a
501	Dec 03 2020 03:49 PM	Vacant storefronts are the least appealing to me.	n/a

Respondents	Response Date	Responses	Tags
	Dec 03 2020	Ugly planter boxes in the way of cyclists don't give character. We don't need more Medium scale retail shops. We already have 3 Shoppers Drug mart between Broadview and just east of Coxwell. Condos and retirement homes with no	
502	02:23 PM Dec 03 2020	stores on the bottom level aren't interesting.	n/a
503	01:53 PM	retail/restaurant clutter	n/a
504	Dec 03 2020 01:34 PM	some parts of danforth feature empty lots that look seedy and less appealing. Turning those lots into buildings or parkettes would make them much more appealing.	n/a
505	Dec 03 2020 01:23 PM	Area B has some bigger building blocks with larger setbacks and no retail/restaurant at ground level.	n/a
506	Dec 03 2020 01:09 PM	Because franchises are ever creeping and condos need stores at street level.	n/a
507	Dec 03 2020 12:55 PM	Character Area C: DVP on-ramp is very dangerous for cyclists!	n/a
508	Dec 03 2020 12:35 PM	I find the new patio areas on the street to be super busy and distracting. Patio areas on the sidewalks are annoying for pedestrians who want a thruway on the sidewalk. I preferred the old Danforth which was much less visually crowded/messy.	n/a
509	Dec 03 2020 10:55 AM	lack of housing opportunity nearby	n/a
510	Dec 03 2020 10:12 AM	I get that Character Area C is weird and has a lot of constrictions, but I do think there could be creative reimagining	n/a
511	Dec 03 2020 10:06 AM	I hate the big brutalist buildings on the south side between Pape and Donlands.	n/a
512	Dec 03 2020 08:52 AM	Large retail stores and parking are less appealing	n/a
513	Dec 02 2020 11:59 PM	Don't try to overdo it by changing its original configuration.	n/a
514	Dec 02 2020 09:28 PM	The vibe & look of the area are equally important	n/a
515	Dec 02 2020 06:52 PM	Area C desolate, high traffic, unsafe bike lane, unsafe intersections	n/a
516	Dec 02 2020 06:19 PM	Parking lots, gas stations, and residential without retail are not appealing	n/a
517	Dec 02 2020 01:16 PM	Missed opportunities to add residential spaces above bigger retail such as the Shoppers and LCBO at Playter. Please look to incorporate for future development.	n/a
518	Dec 02 2020 01:07 PM	Area C: is a physically segregated island due to the surrounding roads	n/a
519	Dec 02 2020 01:04 PM	Some ugly buildings! And why is the LCBO so big and without a tower on top?	n/a

Respondents	Response Date	Responses	Tags
rtoopondonto	Dec 02 2020		rago
520	12:34 PM	Exclusion by way of red herrings like heritage, built form.	n/a
521	Dec 02 2020 12:19 PM	Large retail stores really take away from the character. Also, developments that don't take into account the existing style and character.	n/a
522	Dec 02 2020 11:52 AM	For character area B, there is not enough density to enhance the profile of the neighbourhood	n/a
523	Dec 02 2020 11:12 AM	lack of green spaces	n/a
524	Dec 02 2020 10:51 AM	Character Area B is less appealing as there is a greater concentration of disused/empty buildings and things that do not contribute to a vibrant main street, such as carwashes and car dealers. As well, the presence of a very large religious building on south side of Danforth appears to have disincentivized retail development on either side of this building on the block in which it is located.	n/a
	Dec 02 2020		
525	12:44 AM	Area C is an islandnot appealing at all to live or visit there.	n/a
526	Dec 01 2020 09:36 PM	C is a bit of a wasteland. Not sure what can be done about it though.	n/a
527	Dec 01 2020 09:36 PM	Area C has high rises in it. I find the high rises do not fit beyond this point.	n/a
528	Dec 01 2020 08:34 PM	Too much concrete everywhere	n/a
529	Dec 01 2020 08:29 PM	Before the bike lanes were installed some stretches were like a highway	n/a
530	Dec 01 2020 06:36 PM	We don't need more chain stores	n/a
531	Dec 01 2020 06:33 PM	Medium size businesses	n/a
532	Dec 01 2020 06:20 PM	Danforth bike lanes have caused severe traffic congestion and should be removed	n/a
533	Dec 01 2020 04:44 PM	B feels very industrial	n/a
534	Dec 01 2020 03:52 PM	The "highway" feel of the Danforth makes the area unappealing, but this is being addressed with the Danforth complete street pilot.	n/a
535	Dec 01 2020 02:33 PM	Area C really feels like a waste land you have to navigate to walk downtown.	n/a



**Community Meeting 3 Survey Results** 

## Q 38. What else would you like us to consider in the different character areas?

Answered 492

Skipped 2035

Respondents	Response Date	Responses	Tags
		clients from different socioeconomic classes and	rugo
1	Jan 24 2021 01:53 PM	ethnic groups.	n/a
2	Jan 24 2021 12:49 PM	about how to nudge change to be the most positive.	n/a
		various neighbourhoods. Greektown is very	
3	Jan 22 2021 09:47 PM	greek, what other neighbourhoods exist on Danforth?	n/a
4	Jan 22 2021 06:03 PM	Consider pedestrian pinch points and level of visibility with the street.	n/a
5	Jan 22 2021 04:55 PM	Maximize foot traffic in "B".	n/a
6	Jan 22 2021 01:21 PM	the street. The amount and size of potential new retail units with preference towards smaller units that will attract small and independent retailers rather than big box stores.	n/a
7	Jan 22 2021 01:03 PM	Keep Greek vibe	n/a
	Jan 22 2021 01.03 FW	Street crimes, gun violations in the public areas,	II/a
8	Jan 22 2021 10:47 AM	tourism and green spaces.	n/a
9	Jan 21 2021 09:47 PM	the larger buildings will take away sunlight from the street.	n/a
10	Jan 21 2021 04:43 PM	More laneway houses!	n/a
44	Jan 21 2021 09:40 AM	Accessibility and equity - for eg affordability of food/retail options, public washrooms, etc	n/a
	Jan 21 2021 09.40 AW	Prefer more small businesses mixed with	II/a
12	Jan 20 2021 09:30 PM	established businesses.	n/a
		theses areas? How do BIAs relate to these	
13	Jan 20 2021 02:33 PM	character areas?	n/a
14	Jan 20 2021 11:29 AM	parking	n/a
15	Jan 20 2021 11:09 AM	Especially between Donlands and Greenwood where there is very minimal activity (beyond the mosque and some nearby eateries) and lots of vacancy. Are rent prices too high there? Why is there such little development in this little pocket.	n/a
	Jan 20 2021 07:42 AM	much of what I need can I get along this stretch? This is what could make the area great. Everything is close by. We just need to make sure that people actually enjoy hitting up Main Street rather than going elsewhere.	n/a
17	Jan 19 2021 10:41 PM	on the danforth. □ we need local non chain restaurants with patios to keep character of danforth as a place to stroll and have affordable but non chain restaurant meals	n/a

Respondents	Response Date	Responses	Tags
18	Jan 19 2021 09:14 PM	Design for Disability	n/a
19	Jan 19 2021 05:41 PM	These are often much narrower than Danforth sidewalks and a particular problem when Shuttle Buses come into play.	n/a
20	Jan 19 2021 08:41 AM	None	n/a
21	Jan 18 2021 09:01 PM	north and south. We need more housing near transit.	n/a
22	Jan 18 2021 07:17 PM	close to subway stations. More houses cannot be built on the land however more residences sure can be built in the sky.	n/a
23	Jan 18 2021 05:15 PM	Allow for the rezoning of some residential areas for commercial retail use.	n/a
24	Jan 17 2021 11:18 PM	TDSB would be great as another educational campus (Ryerson, George Brown, Centennial)  More rental housing along the whole area. How many condos do we need?	n/a
25	Jan 17 2021 03:51 PM	Horton's site at Logan) detract from character what is root cause? greedy landlord? high property taxes?	n/a
26	Jan 17 2021 09:18 AM	Lower building heights.	n/a
27	Jan 16 2021 11:59 PM	variety of services/retail. Limit number of bars.	n/a
28	Jan 16 2021 01:28 PM	Value of alleys and laneways	n/a
29	Jan 15 2021 07:05 PM	climate breakdown	n/a
30	Jan 15 2021 07:03 PM	Diversity, pedestrian friendly, public space.	n/a
31	Jan 15 2021 03:26 PM	Limit fast food chain restaurants, dollar stores and payday loan businesses	n/a
32	Jan 15 2021 02:29 PM	The people on the street	n/a
33	Jan 15 2021 12:55 PM	How you can create a cohesive streetscape plan despite the different character areas	n/a
34	Jan 15 2021 07:53 AM	affordable housing	n/a
35	Jan 15 2021 07:28 AM	Bike lanes and patios	n/a
36	Jan 14 2021 05:17 PM	green space but not just planters that get in the way of sidewalks, if at all somehow possible	n/a
37	′ Jan 14 2021 05:11 PM	More greenery - more places to sit with plants around us.	n/a

Deenendente	Baananaa Bata	Beamanas	Tava
Respondents	Response Date  Jan 14 2021 05:02 PM	Responses  for smaller businesses. Would be wonderful if condo buildings were held to the guarantee of small business spaces at street-side. Public art towards gallery spaces (which are enlivening),	Tags
30	Jan 14 2021 05.02 PW	rather than sculptures.	n/a
39	Jan 14 2021 04:06 PM	Functional parks and lighting to feel safe Nightlife appeal, was greatly increased this	n/a
40	Jan 14 2021 03:59 PM	summer with the new patios	n/a
41	Jan 13 2021 08:05 PM	Densification and modernization.	n/a
42	Jan 13 2021 03:32 PM	storefronts. We do not want tall towers where it turns into St. Jamestown. preferably fewer patches of grass, we need	n/a
43	Jan 13 2021 12:58 PM	shrubbery and (mature) trees. Riverdale was all about trees 20-30 years ago.	n/a
44	Jan 13 2021 10:14 AM	TDSB building and there could be more connection with the nature path that goes down to Riverdale park.	n/a
45	Jan 13 2021 10:11 AM	Danforth in recent years that I don't like happens with the support of people who own homes nearby (sometimes 5-6 blocks away from the actual Danforth) thinking new development, condos, and gentrification will improve their property value without considering what makes a city great. Culture and diversity have always been values praised by the leaders of this city, and I think any new development needs to also consider the diversity of incomes, jobs, and leasing opportunities, otherwise we will lose all the things that make our area and city wonderful, and we will become some sort of reverse-Vaugn or something. There is a reason to live in the city, and a reason people live in cities vs suburbs, and it sucks to see city blocks coming to resemble	n/a
	Jan 13 2021 09:55 AM	office buildings with larger stores below like Shoppers and grocery stores	n/a
	Jan 13 2021 08:37 AM	the concentration of bars and predominantly alcohol-selling establishments. for instance, the block between linnsmore and greenwood has many cheap bars and the area suffers as a result.	
48	Jan 12 2021 10:53 PM	Family friendly & accessible shops. Supporting local businesses.	n/a
49	Jan 12 2021 09:12 PM	local business or small store NOT big box or chain stores.	n/a
50	Jan 12 2021 08:55 PM	n/a	n/a

Respondents	Response Date	Responses	Tags
	Jan 12 2021 07:41 PM	The importance of increasing density of jobs and residential	n/a
52	Jan 12 2021 04:44 PM	If possible, retail variety; too many awful sushi places, nail shops etc.	n/a
53	Jan 12 2021 04:21 PM	Much higher densities, building heights at mojor intersections and subway nodes like Broadview and Danforth.	n/a
54	Jan 12 2021 12:28 PM	etc are expressed in the public realm, adding to Toronto's cultural diversity. Ex. Calling to prayers for a specific holiday.	n/a
55	Jan 12 2021 12:20 PM	see above	n/a
56	Jan 12 2021 11:49 AM	Don't allow gentrification to outprice modest income earners. Variety along the entire area is part of its strength and charm.	n/a
57	Jan 12 2021 11:14 AM	Just avoid the big name stores/establishments. Keep it local.	n/a
	Jan 12 2021 10:13 AM	Density. This neighbour's parks, schools, transit access, and public facilities are overburdened	n/a
59	Jan 12 2021 09:47 AM	Specific sites appropriate for taller midrise or highrise sites should be identified.	n/a
		Danforth by allowing condo/new buildings that replace 'main street' storefronts with new, uniform (and often vacant) street level	
60	Jan 12 2021 09:36 AM	storefronts.  I like patio and planters on the curb. More flowers	n/a
61	Jan 11 2021 09:52 PM	and green areas please! :)	n/a
62	Jan 11 2021 09:36 PM	especially for pedestrians with dogs that they don't want to leave tied up to a pole and/or cyclists who don't have a lock/chain for their bike (or a bike rack is not close by).	n/a
63	Jan 11 2021 09:12 PM	Especially when the lower section close to the houses resembles the house style like 3 story townhomes with parallel parkette.	n/a
64	Jan 11 2021 08:37 PM	Historic venues – e.g. concert halls and theatres, community centres/society buildings	n/a
65	Jan 11 2021 08:20 PM	Higher density at two subway stations: Broadview, and Pape.	n/a
66	Jan 11 2021 08:18 PM	murals, art on walls, more trees	n/a
67	Jan 11 2021 07:58 PM	Accessibility needs of citizens living in areas	n/a
68	Jan 11 2021 06:27 PM	more public art and community spaces	n/a

Respondents	Response Date	Responses	Tags
	Jan 11 2021 03:49 PM	Maintaining historical architecture and ensuring that new builds reflect and maintain the older more historic forms of building construction. So no super modern styles beside older historic forms like the RBC bank at Papa and Danforth. □	n/a
	Law 44 0004 00 40 DM	for the small to medium range retailers, boutique enterprises and community services; with its signature [Toronto-style] Greek-Horn of Africa-Asian-Caribbean-Euro	
	Jan 11 2021 03:12 PM Jan 11 2021 03:04 PM	-Canadian cultural mosaic  Have a cohesive look and preserve the existing character.	n/a n/a
	Jan 11 2021 12:29 PM	N/a	n/a
73	Jan 10 2021 04:43 PM	Consistency should be allowed especially near transit stations as long as they have street level retail/commercial or other public space	n/a
74	Jan 10 2021 03:21 PM	(theatre/art studio/small business such as architects or lawyers)	n/a
	Jan 10 2021 01:14 PM	Any new buildings should have character and style with nice building materials. Also, existing landlords should face rules to maintain facades. Careful not to over develop the Danforth. Some streets in west end became 'condo alleys'. The high concentration of condo developments make streets feel more ominous. Buildings cast dark	n/a
	Jan 10 2021 12:43 PM Jan 10 2021 12:11 PM	shadows & soon it doesn't feel safe to walk.  Homage to the area's history. Enhanced tribute to the ethnic contributions of an area	n/a n/a
	Jan 10 2021 11:46 AM	The health of the underground environment for growing larger trees. If they can do it NYC and London why can't we do it here?	n/a
79	Jan 10 2021 11:36 AM	10 - 15 STOREY AS OF RIGHT DEVELOPMENT The nature of the establishments. eg. The pot-	n/a
	Jan 10 2021 11:25 AM Jan 10 2021 08:50 AM	related store in the neighbourhood is regularly visited by the police later in the evening. biodiversity. It needs to stop building and to nurture what already exists. So tired of small businesses dying to make way for more cheap ugly condos.	n/a n/a
82	Jan 09 2021 09:33 PM	specialty, high-tech startups, venture capital, modern meeting places	n/a

Respondents	Response Date	Responses	Tags
nooponuomo	reception Duto	achieved on each block in context of MTSA intensification. Opportunities to reduce road	rugo
83	Jan 09 2021 08:07 PM	space dedicated to cars.	n/a
84	Jan 09 2021 08:00 PM	Planters that don't stick into the bike lanes.	n/a
85	Jan 09 2021 06:34 PM	do not become wind corridors where taller buildings are added. Prefer 6-7 storey rather than up to 9 storeys.	n/a
26	Jan 09 2021 05:14 PM	across the Danforth. Any hotel her and you'll ruin the appeal in character of the area. This city has already become a concrete jungle enough already! This area is unique bc of the low rise the ability of families to walk and eat and shop with sunlight! You go higher to 6,7 or 8 stories and this area becomes like every other area in the concrete city. More and more density equates to more problems! This area cannot sustain a	n/a
00	Jan 09 2021 05.14 PM	doubling of population! There aren't enough "arcade" that functionally expands the street	п/а
87	Jan 09 2021 03:23 PM	edge, as is the plaza at Logan. We should look for more opportunities like these.	n/a
88	Jan 09 2021 01:15 PM	green spaces. They continue to shrink and we need more of them	n/a
89	Jan 09 2021 01:06 PM	Spend money on landscaping	n/a
90	Jan 09 2021 12:29 PM	Maintain the heritage of the Danforth. NO midrise buildings should be allowed	n/a
91	Jan 08 2021 11:54 PM	Why people want to live in this area in the first place!	n/a
92	Jan 08 2021 11:22 PM	Buildings themselves that are beautiful. More artistic feel, not just visual arts as decorations. Better performing arts stages.	n/a
93	Jan 08 2021 08:23 PM	Use of heritage buildings - to allow occupancy by businesses unique to this area, not for multinationals. Those suck the life out.	n/a
94	Jan 08 2021 07:17 PM	Bike lanes	n/a
95	Jan 08 2021 04:33 PM	More density eg mid rise mixed use building □ More attention to public realm Better greening - street trees or ~ sustainable gardens□	n/a

Desmandants	Bassassas Bata	Bassassas	Tana
Respondents	Response Date	Responses and would love to see more of this along further	Tags
		east sections of Danforth. Main Square is also	
		very under-utilized in my opinion. I think it's	
		private space but there should be some	
		requirement for this kind of space to be better	
		utilized and allow for greater use of the public	
		including seating, greenery. There are obvious	
		socio-economic differences between	
96	Jan 08 2021 02:39 PM	Logan/Danforth and Main/Danforth and I'm	n/a
		Inclusion of green spaces like parkettes.	
97	Jan 08 2021 01:58 PM	Bike racks.	n/a
	I 00 0004 44 54 AM	I would support further study of TDSB lands with	
98	Jan 08 2021 11:51 AM	a view to accessibility.	n/a
		local restaurants. The Danforth is becoming over-	
99	Jan 08 2021 11:35 AM	commercialized as small business owners get forced out	n/a
99	Jan 00 2021 11.33 AW	loiced out	II/a
100	Jan 08 2021 09:16 AM	see reply to 29	n/a
100	001100202100.107111	lead Topiy to 20	11/4
101	Jan 07 2021 11:44 PM	Less chain stores and restaurants	n/a
		small businesses & start-ups can afford rents	
		and thus are able to exist. The fact that the	
		buildings are so old, and perhaps family-owned	
102	Jan 07 2021 05:12 PM	and unmortgaged may figure in that.	n/a
103	Jan 06 2021 07:13 PM	More parking less bike lanes	n/a
		tunnels on Danforth from new construction over 3	
		stories. Avoid medium-scale	
		businesses/franchises which encourage car use	
104	Jan 06 2021 05:54 PM	and parking , lead to congestion and pollution	n/a
		similar streetscape such as lighting, bicycle	
105	Jan 06 2021 04:28 PM	paths, patio structure and size, colours etc.	n/a
		property/buildings, maybe look to some of the	
400	In a 00 0004 04:40 DM	beautiful art work done in Montreal on the sides	
106	Jan 06 2021 01:43 PM	of their buildings.	n/a
		elderly. The disabled, and the homeless. ☐ And I would like to see multilingual signs.	
		Toronto is a tourist spot, but that is not reflected	
		in its signage, which is primarily in one language,	
107	Jan 06 2021 10:05 AM	English.	n/a
		J .	,

Respondents	Response Date	Responses	Tags
		the sidewalk. The sidewalks are already narrow.  A concentration of taller buildings will also block out the sun and any landscaping will not survive.  I grew up in Character A when it had the same issues that Character B is facing now. I feel safer at night walking in 'A' than in 'B'. If there is more pedestrian traffic during the evening hours then	
108	Jan 06 2021 09:54 AM	hopefully crime will be reduced.	n/a
109	Jan 05 2021 07:13 PM	Openness space from buildings to curb.  Pedestrian-only squares, e.g. Alexander the	n/a
110	Jan 05 2021 06:23 PM	Great parkette	n/a
111	Jan 05 2021 05:59 PM	How about some honesty in this, pretending to take community input when we all know this has already been decided and rubber-stamped	n/a
112	Jan 05 2021 05:22 PM	mixed use low rise condos and refacing some buildings	n/a
113	Jan 05 2021 03:56 PM	Remember commercial and residential objectives are in conflict example noises	n/a
114	Jan 05 2021 02:24 PM	instead of 2 or 10 stories, how about 6-8 stories all along the Danforth. preferably without razing everything to build boring glass boxes	n/a
115	Jan 05 2021 02:10 PM	ages and incomes. Require store owners to maintain a street view that makes the whole length of the Danforth look inviting and well cared for.	n/a
116	Jan 05 2021 01:16 PM	condos being constructed should be set back from the sidewalk and have fountains, wider sidewalk or angled corners to improve visibility. The new building at Greenwood and Danforth completely fills the lot and there's limited visibility for pedestrians at this busy corner plus it blocks sunlight. It's a very poor addition to the street.	n/a
		Is the bike transfer on Danforth going east as	
	Jan 05 2021 12:38 PM	good as can be? Always a bit sketchy as a rider.	n/a
118	Jan 05 2021 12:07 PM	High rise residential development.  Professional, in good repair and a significantly	n/a
119	Jan 05 2021 11:10 AM	clean appearance to all elements of the areas	n/a
120	Jan 05 2021 10:58 AM	lighting and signage	n/a
121	Jan 05 2021 10:55 AM	significance of some of the buildings along the Danforth What about plaques that identify and explain. Also, what about plaques that identify the underground water ways?	n/a

Despendents	Boonenee Data	Bassassas	Taga
Respondents	Response Date	Responses  Maintaining access to the great sun God. Don't	Tags
		allow the Danforth to become another cavern of	
		condo towers. Make those developers include	
122	Jan 05 2021 10:47 AM	green space instead of concrete to concrete.	n/a
		to as the "TDSB lands", the Adult Education	
		Centre property, which, plus the extended	
		recreational/Riverdale park and as far south as	
		the health and cultural facilities, such as the	
		Bridgepoint Hospital and the TPL Riverdale	
		branch at Broadview & Gerrardthat whole	
		massive block of land east of the valley, plus the	
		east side of the park in Cabbagetownthis huge	
		block of various categories of public lands should	
		remain in these various capacities public, not	
		handed off to condo developers or gondolas.	
		Likewise the City of Toronto's seniors residence	
		at 80 Broadview, corner with Danforth, which was	
400	Jan 05 2021 10:42 AM	historically architecturally a lot more intricate with	n/o
123	Jan 05 2021 10.42 AW	gracious aspects and landscaping, much of that	n/a
124	Jan 05 2021 10:33 AM	keep things low rise, mixed use and lots of green	n/a
124	Jan 05 2021 10.55 AW	space more places to congregate (benches), more	II/a
125	Jan 05 2021 10:13 AM	trees! public washrooms near parks	n/a
120	0011 00 2021 10:10 7 1111	Support small business and maintain the	11/4
		neighbourhood character.	
		Really pay attention to cyclists needs - the recent	
		lanes were a great idea but with the weaving	
		around patios and parking was quite dangerous	
		for cyclists and pedestrians. There are a lot of	
		commuter cyclists going the car speed limit.□	
		Also, the environment is critical - cleaning up	
		plastics and cigarette buts (so they don't go into	
126	Jan 05 2021 10:08 AM	lake ontario) and managing drainwater.	n/a
		Wider sidewalks where possible. No store tent	,
127	Jan 05 2021 09:56 AM	signs: they restrict pedestrian traffic.	n/a
400	In 05 0004 00 50 AA4	Abundant, integrated and cohesive beautification	
128	Jan 05 2021 09:53 AM	efforts.	n/a
400	lon 05 2024 00:26 AM	Density should be encouraged; there is a transit	n/c
129	Jan 05 2021 09:36 AM	line	n/a
400	lan 05 2021 07:44 AM	Residential buildings with balconies necessary for fresh air	n/o
130	Jan 05 2021 07:44 AM		n/a
		and that retail should be appealing and rents low enough so small businesses can thrive. □	
		New condo developments: streetscape should	
		remain more or less the same with upper stories	
131	Jan 05 2021 07:42 AM	set back from street	n/a
101	04/1 00 202 1 07.72 AW	oot baok from on oot	11/4

Respondents	Response Date	Responses	Tags
Ttoopondonto	Tresponde Bate	Keep brick facade buildings and add to them with expansion from behind. Keep heights of new	1490
132	Jan 05 2021 06:51 AM	builds under 6 stories.	n/a
133	Jan 04 2021 11:34 PM	More trees	n/a
134	Jan 04 2021 10:17 PM	on longer blocks, more walkways to the north and south in future	n/a
135	Jan 04 2021 08:45 PM	Mid rise development with street level retail and upper floor residential is ideal.	n/a
136	Jan 04 2021 08:43 PM	N/a	n/a
137	Jan 04 2021 08:30 PM	Percentage of local business to corporation and having more local business be present	n/a
138	Jan 04 2021 08:05 PM	As the Danforth is a major artery to ensure that development is allowed for higher buildings with additional residential units	n/a
139	Jan 04 2021 07:49 PM	the light, either the sunlight on the area or at night, with the street lighting.	n/a
140	Jan 04 2021 07:45 PM	buildings and small-scale businesses - as well as  developing more of the the open village square gathering places on street corners and elsewhere as we see present in some places now	n/a
141	Jan 04 2021 07:25 PM	Socializing and Greenspace	n/a
142	Jan 04 2021 07:24 PM	Reducing CO2 emissions. Is solar panels. More recycling stations.	n/a
143	Jan 04 2021 07:22 PM	category, but I see the importance of affordable housing near subway stops, and I want to call attention to this opportunity.	n/a
144	Jan 04 2021 07:11 PM	No need to limit heights of buildings. Better to build higher buildings surrounding subway stations as long as affordable housing is included	n/a
145	Jan 04 2021 07:09 PM	How it supports locally owned, independent businesses over chains stores and franchises	n/a
146	Jan 04 2021 07:06 PM	Asthetics cultural and architectural histor	n/a
147	Jan 04 2021 06:44 PM	Laneway housing	n/a
148	Jan 04 2021 06:41 PM	Art Murals	n/a
149	Jan 04 2021 06:32 PM	Limit the ability of developers from buying and changing the small scale feeling	n/a
150	Jan 04 2021 06:30 PM	If higher rise buildings are proposed, how will the Danforth handle the traffic.	n/a

Respondents	Response Date	Responses	Tags
151	Jan 04 2021 06:23 PM	Differentiating each area.	n/a
152	Jan 04 2021 06:17 PM	community based businesses and more public art.	n/a
153	Jan 04 2021 06:07 PM	Allow for condos with 1st floor retail	n/a
154	Jan 04 2021 05:57 PM	Planting suitable trees in large concrete containers!	n/a
155	Jan 04 2021 05:48 PM	Having lots of greenery is important to me.	n/a
156	Jan 04 2021 05:47 PM	More green space.	n/a
157	Jan 04 2021 05:41 PM	spaces is vital to community building and leads to a sense of belonging and wellbeing. When neighbourhoods maintain supports for public spaces, arts and culture and a thriving civic life (including accessibility/affordability for non-profit groups) can flourish. This is as important to me as commercial development in my	n/a
158	Jan 04 2021 05:40 PM	While it is not the focus of this study the ability for landlords to leave properties vacant or in a state disrepair needs to be addressed.	n/a
159	Jan 04 2021 05:39 PM	Consider getting rid of the bike lanes	n/a
160	Jan 04 2021 05:38 PM	getting from A to B with no interest in the street itself.	n/a
		open after 6 pm. There are stretches (e.g. in Character Area B) where I don't feel safe walking at night because nothing is open. The stretch from Donlands to Greenwood for instance on the north side is a good example, and while I am a great fan of daycares (my son being an ECE worker) these places close at 6 pm, so the stretch from Coxwell to Monarch Park can be	
161	Jan 04 2021 05:33 PM	quite desolate after this hour, with very few  Consider that a large segment of the population	n/a
162	Jan 04 2021 05:30 PM	is leaving the area in light of the new remote work paradigm resulting from Covid lockdowns as well as the affordability gap that has seen the middle class shrink from a majority to a minority.	n/a
163	Jan 04 2021 05:26 PM	Public art and pedestrian scale lighting (nice night lighting)	n/a
	Jan 04 2021 05:26 PM	Establishing the Danforth as the chief historically relevant/accurate East core neighbourhood of the City of Toronto	n/a
165	Jan 04 2021 05:22 PM	Vehicle traffic, maintaining roads	n/a

Respondents	Response Date	Responses	Tags
		middle development — hopefully limited high	
		rises — then sidewalks need to be able to	
		accommodate the volume at peak times. Patios,	
		vegetable stands have people walking into the	
		bike lane, esp during Covid and it's not to say	
		this will be the last pandemic we see —	
		designing for a pandemic used to be a rare	
		scenario, maybe not so much now?	
		**Congested sidewalks really detract from enjoyment of the space.** Might be fine on Bay	
166	Jan 04 2021 05:22 PM	Street but people need space to breath a bit	n/a
100	Jan 04 2021 05.22 FW	East park system, maybe envisioning a better	II/a
		way to integrate the Danforth into the Valley	
		besides the existing entrance at the pedestrian	
167	Jan 04 2021 05:12 PM	bridge at the south end of Riverdale Park East.	n/a
107	JULI 0 1 202 1 00.12 1 W	INDEPENTDENT businesses and renters. WE	71, G
		DO NOT NEED ANY MORE CORPORATE BOX	
		STORES. DON'T TURN The Danforth into	
168	Jan 04 2021 05:11 PM	Queen West.	n/a
		Design review panels to make sure that	
		development proposals are of high quality and	
		not basic trash buildings like liberty village.	
		Intensifying them his area needs to add to the	
169	Jan 04 2021 05:08 PM	quality of this stretch of the danforth	n/a
		A has old-style buildings which give it more	
170	Jan 04 2021 04:57 PM	character. Please do not destroy!	n/a
		keep the old world feel so the younger	
		generation can feel like they are traveling and	
		learn a bit of culture before it is lost to a generic	
171	Jan 04 2021 04:53 PM	nothingness.	n/a
172	Jan 04 2021 04:52 PM	More open/green space everywhere.	n/a
	1 04 0004 04 74 74	Don't allow buildings higher than 8 stories and	,
173	Jan 04 2021 04:51 PM	those should be few, not every block	n/a
4	Inn 04 0004 04 44 DM	Make it look beautiful and more patios and	-1-
174	Jan 04 2021 04:44 PM	European style.	n/a
4==	lan 04 0004 04:44 DM	The need to preserve the ability for small	2/2
175	Jan 04 2021 04:41 PM	businesses to thrive.	n/a
470	lon 04 2024 04:40 DM	atroot art	n/c
1/6	Jan 04 2021 04:40 PM	street art	n/a
		DO NOT create the glass & concrete fronts and	
477	Jan 04 2021 04:38 PM	heights now installed on Queen East between Broadview and Carlaw	n/a
177	Jan 04 2021 04.30 FIVI		11/4
		Minimize the big chain stores like Shopoers and Zebulon Barn and keep it to smaller more quaint	
179	Jan 04 2021 04:37 PM	establishments like Bloor st West near High Oark	n/a
170	Jan 04 2021 04.37 FIVI	Colabiloriniento like bioor ot West Hear High Oak	11/4

Respondents	Response Date	Responses	Tags
179	Jan 04 2021 04:35 PM	Limiting huge cavernous buildings like the shoppers drug mart at ellerbeck and Danforth.	n/a
180	Jan 04 2021 04:31 PM	Sustainable development	n/a
181	Jan 04 2021 04:29 PM	neighbourhood feeling" out of the neighbourhoods. It's pitiful what is happening to this city.	n/a
182	Jan 04 2021 04:25 PM	Ease of accessibility to Transit.	n/a
183	Jan 04 2021 04:24 PM	ease of cycling	n/a
184	Jan 04 2021 04:24 PM	Rhythm of residential doors verses storefronts.	n/a
185	Jan 04 2021 04:24 PM	should be only passive house built in prefab sections - cheaper, positive carbon capture and less energy used.	n/a
		buildings blocked development of housing going forward. This enormous stretch of low-rise buildings along the subway line is ripe for densification so that people can live and work in areas that support use of public transportation	
186	Jan 04 2021 04:24 PM	and close proximity to walkable small businesses. more height to buildings to allow for more	n/a
187	Jan 04 2021 04:20 PM	residential above storefronts	n/a
188	Jan 04 2021 04:20 PM	Make sure that this area remains to have a strong community based residential area	n/a
189	Jan 04 2021 04:18 PM	Opportunities for off street connectivity.	n/a
190	Jan 04 2021 04:14 PM	increasing density. variety of housing size options for vulnerable persons.	n/a
191	Jan 04 2021 04:13 PM	limit number of major chains per block	n/a
192	Jan 04 2021 04:12 PM	I think Donlands to Linsmore needs to be looked at, increase small retail	n/a
193	Jan 04 2021 04:05 PM	over everything- how many starbucks does one city need? Big chains will abandon their less trafficked areas and move in to this area leaving the other areas less desirable	n/a
194	Jan 04 2021 03:44 PM	John Tory is a bad Mayor.	n/a
195	Jan 04 2021 02:56 PM	Penalties for landlords without tenants. Persuade them to lower rent.	n/a
196	Jan 04 2021 12:57 PM	say commissioning more artists to paint empty storefronts or buildings that look unkept, as I saw recently near donlands where the 7-11 used to be.	n/a

Respondents	Response Date	Responses	Tags
	Jan 04 2021 12:26 PM	Prevalence of big-box or major chain retail/restaurants (e.g. Shoppers, Starbucks)	n/a
137	Jan 04 2021 12.20 FW	transformational potential (e.g. Broadview & Danforth intersection as gateway/plaza); patterns of usage and enjoyment by residents (incl. stats of transience/permanence); linkages/connections	II/a
198	Jan 04 2021 10:57 AM	to adjacent communities	n/a
199	Jan 04 2021 10:56 AM	Take away bike lanes	n/a
200	Jan 04 2021 08:17 AM	If the cable car is indeed going to go forward, could there be an information piece in Playter Park AND in the area of the EBW shuttle stop?	n/a
201	Jan 04 2021 07:15 AM	Community opinion.	n/a
202	Jan 04 2021 12:32 AM	Population	n/a
202	Law 02 2024 44-24 DM	Some stores are cute, but others just have basic boring signs or worse, gaudy primary yellow signs with bright red lettering. Could there be some kind of overall street aesthetic guidelines	-1-
203	Jan 03 2021 11:34 PM	made up?  Fix the right turns on the cycle track. It's not safe	n/a
204	Jan 03 2021 10:24 PM	and hard to tell who has the right of way.	n/a
205	Jan 03 2021 09:45 PM	Increasing residential density; increasing heights to 4-5 stories	n/a
206	Jan 03 2021 09:45 PM	Consider having two ways bike lanes on one side of the street	n/a
207	Jan 03 2021 09:38 PM	proximity to neighbourhoods. Should be less restrictive for those establishments that close at a reasonable hour.	n/a
208	Jan 03 2021 09:36 PM	be allowed on the streets. Bicycles NEVER could be replaced with cars. The majority of the people will Never use the bicycles for transportation. All the streets are for cars and the city should prioritize tge cars.	n/a
209	Jan 03 2021 09:14 PM	Ways to increase housing, and develop a new character that makes it a city destination - something more distinct for the city and novel	n/a
210	Jan 03 2021 08:51 PM	Consult businesses and landlords as well	n/a
211	Jan 03 2021 08:23 PM	No large condo developments. The density is too much now.	n/a
212	Jan 03 2021 08:11 PM	leave it as it is	n/a
213	Jan 03 2021 07:27 PM	Vic Park. Eye sore with planters/trees by Mosaic BIA	n/a

Respondents	Response Date	Responses	Tags
214	Jan 03 2021 04:06 PM	Shade and appeal for walking	n/a
215	Jan 03 2021 03:43 PM	Another public square (or more than one) along the Danforth, like the Logan Street (Alexander the Great) Parkette	n/a
216	Jan 03 2021 11:30 AM	The amount of vacancies along the street	n/a
217	Jan 03 2021 10:07 AM	two to four storey buildings and the lot pattern variety. It would lose all of its appeal if these buildings disappeared. Most newer buildings in the area result in dead spots where the character of the street is no longer present.	n/a
		How to encourage small businesses and to avoid	
	Jan 03 2021 09:37 AM	corporatization.	n/a
219	Jan 03 2021 09:26 AM	No	n/a
220	Jan 03 2021 04:04 AM	i think you have done a great job on this portion,	n/a
221	Jan 02 2021 11:59 PM	and my biggest concerns have been addressed.	n/a
222	Jan 02 2021 11:51 PM	Add Coxwell to Main army character area.	n/a
223	Jan 02 2021 10:48 PM	Limited live street music (without amplification), e.g. at Alexander the Great Parkette	n/a
224	Jan 02 2021 10:48 PM	struggling than Area A - ways to help it feel more vibrant and encourage connection to Area A would be good. Eg. there are a few auto body shops, gas stations, and parking lots just east of Donlands that seem to break the flow of the	n/a
225	Jan 02 2021 10:36 PM	You should mandate stepbacks street side after 2-3 stories.	n/a
	Jan 02 2021 09:41 PM	More areas to sit and enjoy the neighbourhood with more benches all along Danforth. With COVID being an issue and restaurants closed for seating it would be nice to take a break or rest.	n/a
227	Jan 02 2021 08:49 PM	No comment	n/a
228	Jan 02 2021 08:13 PM	Safety for cyclists and pedestrians	n/a
	Jan 02 2021 08:09 PM	Maintaining enough room for pedestrians	n/a
	Jan 02 2021 07:43 PM	Allow sufficient space for social distancing in the spring and summer months.	n/a
231	Jan 02 2021 07:40 PM	Nothing	n/a

Respondents	Response Date	Responses	Tags
232	Jan 02 2021 07:08 PM	Car-less streets. Pedestrian and cyclists only.	n/a
233	Jan 02 2021 04:21 PM	Wider sidewalks to reduce congestion around patios.	n/a
234	Jan 02 2021 03:05 PM	How new developments will allow the area to flourish without pricing out everyone who lives and works the in area now	n/a
235	Jan 02 2021 10:26 AM	No bike lanes	n/a
236	Jan 02 2021 08:39 AM	Whether traffic moves along danforth. We lose business because its a nightmare to drive here	n/a
237	Jan 01 2021 11:04 PM	Need more medium to high rise  Community spaces are essential- both indoor	n/a
238	Jan 01 2021 06:43 PM	and outdoor	n/a
239	Jan 01 2021 03:19 PM	What the buildings are used for (e.g commercial, school, residential) and population demographics	n/a
240	Jan 01 2021 12:06 PM	hold building height to 4 levels and less	n/a
241	Jan 01 2021 11:52 AM	Family pedestrian.	n/a
242	Dec 31 2020 06:35 PM	Limiting cannabis shops so our neighborhood doesn't become a destination for cannibis	n/a
243	Dec 31 2020 05:33 PM	Number of public services for drug addicts, ex convicts etc . We have high density of these negative influences near Coxwell	n/a
	Dec 31 2020 03:23 PM	and why. Underutilized sections of the areas, for example on the south side of Danforth at Donlands. Appropriateness of certain types of businesses in this area and others.	n/a
245	Dec 31 2020 02:31 PM	Better manageme?nt of empty storefronts. Have I mentioned pedestrian safety	n/a
246	Dec 31 2020 12:56 PM	Affordable housing. Million dollar condos on the Danforth aren't the answer.	n/a
247	Dec 31 2020 11:21 AM	re gentrification and again loss of sunlight/increased wind due to higher buildings	n/a
248	Dec 31 2020 10:43 AM	Social fabric- people makes characters of places	n/a
249	Dec 31 2020 10:14 AM	Social uses of space - play areas, amphitheatre, skateboard area, etc	n/a
250	Dec 31 2020 08:59 AM	no high rise building!	n/a
251	Dec 30 2020 10:12 PM	Encourage, incentive small business	n/a

Respondents	Response Date	Responses	Tags
		Donlands to Greenwood should be considered a different character area as it differes greatly from	
252	Dec 30 2020 09:30 PM	the rest of the area it is included in. businesses and discourage chains for moving in	n/a
253	Dec 30 2020 08:37 PM	would be good when parked, even opening the driver's door is	n/a
254	Dec 30 2020 08:04 PM	difficult. this area. Less new small scale retail	n/a
255	Dec 30 2020 07:11 PM	opportunities store in this area. Less retailers and residentials in the same building because there is a risk in these type of buildings.	n/a
256	Dec 30 2020 06:17 PM	Diversity and mixed uses.	n/a
257	Dec 30 2020 05:56 PM	spots that make passing others challenging due to street furniture / infrastructure / patios / store items	n/a
	Dec 30 2020 05:46 PM	buildings. Ensure development enhances sidewalk and streetscape	n/a
259	Dec 30 2020 04:23 PM	public spaces	n/a
260	Dec 30 2020 04:15 PM	More squares with gardens.	n/a
261	Dec 30 2020 04:15 PM	How people relate to the areawhat's the perception.	n/a
262	Dec 30 2020 03:27 PM	Safety and aesthetic and type of stores	n/a
263	Dec 30 2020 02:28 PM	Traffic calming, make it feel less like walking next to a busy arterial road but walking in a nice area with shops. Less cars means hearing other sounds like people, bicycles, birds!	n/a
264	Dec 30 2020 01:28 PM	those big planters can be pushed and moved into the bike lane and if one hits the corner of one it would be very dangerous	n/a
		anchor each area (for example, Gap, LCBO, Shoppers Drug Mart)□ □	
265	Dec 30 2020 01:15 PM		n/a
266	Dec 30 2020 12:56 PM	Nothing	n/a
267	Dec 30 2020 12:17 PM	Ensure height restrictions to avoid a tunnel effect of wind and buildings. Ensure building heights don't create unwanted shade for nearby	n/a

Respondents	Response Date	Responses	Tags
	Dec 30 2020 11:46 AM	the plan to have mixed retail/low rise dwellings. This will ensure livelihood of neighbourhood and increased quality of life.	n/a
	Dec 30 2020 09:21 AM	properties at street level to allow for outdoor areas (patio/market) that are protected by overhang from second floor. This will allow for unobstructed pedestrian traffic and possibly increase width of cycle path to allow bicycle	n/a
270	Dec 29 2020 10:48 PM	See above	n/a
271	Dec 29 2020 04:13 PM	Danforth and on the side streets. Having new midrise or highrise buildings include shops or publicly available amenities (pool, climbing gym, library, etc).	n/a
		there is some dispute about the nature of "main street" but I'd like to see new bright, affordable apartments built above the shops and restaurants that are family sized ie at least two bedroom, possibly three. Not slum places, but appealing places. Young families are increasingly leaving the neighbourhood and city due to impossible price of housing, even when they earn good incomes and have savings. My own daughter and her family moved to Hamilton last month although they would have preferred to	
	Dec 29 2020 01:32 PM	stay in Toronto. The most important aspect is Ways to improve articulation of building fronts	n/a
	Dec 29 2020 12:04 PM  Dec 29 2020 10:52 AM	and to prevent block busting by big box retail.  maintain the original building facades and set back the development above by a few metres.  The goal being to retain the original character at street level, the human scale of the current 2 to 3 storey buildings, and as much light penetration to the streetscape as possible.	n/a n/a
	Dec 29 2020 10:52 AM	Bicycle parking, ability to use free floating car share in adjacent areas	n/a
276	Dec 29 2020 10:08 AM	including midrise buildings on Danforth and smaller (3-5 storey) multi unit residential buildings on nearby streets.	n/a
277	Dec 29 2020 10:03 AM	Affordability and limits on gentrification - do not squeeze out lower income residents and services supporting those redidents	n/a
278	Dec 29 2020 09:33 AM	Vibrancy = people walking	n/a
279	Dec 28 2020 12:45 PM	Housing density, biodiversity, urban agriculture, First Nations housing and stewardship	n/a

Respondents	Response Date	Responses	Tags
- toopondonto	Treoponeo Bato	More late hours (many stores are closed before I	1 490
280	Dec 27 2020 11:59 AM	get done work - 7/8pm).	n/a
		Where space allows clusters of bike parking.	
204	Dec 26 2020 11:12 AM	Please create something with interest and	n/o
201	Dec 26 2020 11.12 AW	chaterter. (like parking posts outside the ROM	n/a
282	Dec 26 2020 10:34 AM	Safety concern with the Bike lane and people walking and close to patios.	n/a
283	Dec 24 2020 03:43 PM	seating!	n/a
		development/design elements versus less	
	<b>D</b> 0400000000000000000000000000000000000	humanizing elements such as heavy traffic, large	
284	Dec 24 2020 02:58 PM	buildings/retailers.	n/a
285	Dec 24 2020 12:43 PM	boutique retail and big-box / national brands (eg. Shoppers, Dollarama).	n/a
		drive-through area it encourages vehicle traffic,	
		and despite the addition of bollards and paint on	
		the road, the rules of the road (in regards to	
000	D 04 0000 44 00 4M	pedestrian priority) could be more clear (due to	,
286	Dec 21 2020 11:26 AM	vulnerability of those walking).	n/a
007	Dog 21 2020 10:44 AM	alley and back street pedestrian access, doubling	n/c
287	Dec 21 2020 10:41 AM	retail area of avenue	n/a
		homeless, poor, marginalized people trying to survive on the streets, particularly during COCID-	
288	Dec 19 2020 10:09 PM	19.	n/a
200	200 10 2020 10.00 1 W	left in Toronto it has lost a lot of its "character"	. ,, u
		recently with longstanding community-staple	
		businesses closing due to lack of support under	
		COVID-19. Ensuring that businesses like these	
		can remain part of the community without it	
		becoming homogenized with the oversaturation	
		of Starbucks, McDonald's, and other chains that	
		are sitting on financial cushions is essential to	
		keeping the vibrancy of this community in tact.	
289	Dec 19 2020 02:43 PM	Otherwise, what is incentive to continue choosing	n/a
		should be more density close to subway access	
290	Dec 18 2020 01:49 PM	points	n/a
		Character A small stores, we need to keep the	
		ability to have small stores - we don't need more	
		Shoppers/LCBO/Banks. These are the only	
291	Dec 17 2020 10:07 PM	companies that can afford street-level rent in new builds.	n/a
		Places for gathering. Parks, benches, areas	
		where people can sit and gather. Areas where	
292	Dec 17 2020 06:53 PM	musicians can setup and play for people openly.	n/a
000	Doo 16 2020 00:44 DM	aumort for non profits, effected by a service	n/a
293	Dec 16 2020 08:44 PM	support for non-profits, affordable housing	n/a

Posnondonto —	Response Date	Posnonsos	Tage
Respondents	Response Date	Responses mitigate urban heat island effects see Paris'	Tags
294	Dec 15 2020 09:55 PM	greening plan.	n/a
205	Dec 14 2020 08:44 PM	That maybe in some areas that there's less shops or more opportunities in that area	n/a
295	DGC 14 2020 00.44 F WI	Donlands to Coxwell needs some sprucing.	11/a
296	Dec 14 2020 08:58 AM	There are areas that look and feel less safe.	n/a
297	Dec 14 2020 08:15 AM	GET RID OF BIKE LANES	n/a
298	Dec 13 2020 09:13 PM	No big box stores □ No high rises	n/a
299	Dec 13 2020 08:33 PM	Safety was a concern in previous questions. ☐ How can one help when help is needed?	n/a
300	Dec 13 2020 07:47 PM	no sure	n/a
301	Dec 13 2020 03:54 PM	Heritage features now hiding behind later facades like the former inn near Dawes.	n/a
302	Dec 13 2020 03:34 AM	Limit to the number of dispensaries popping up in the neighbourhood.	n/a
303	Dec 12 2020 09:46 PM	Size variations of establishments. Very large locations have a high rent which can usually only be afforded by chain stores.	n/a
304	Dec 12 2020 09:22 PM	No more fast food outlets.	n/a
		If possible, create court yards along the way with green space. there are some of these downtown	,
305	Dec 12 2020 03:46 PM	and they are wonderful.	n/a
306	Dec 12 2020 01:48 PM	Need to embed EV charging stations.	n/a
307	Dec 12 2020 11:10 AM	Keep out the big chain stores and restaurants.	n/a
	Dec 12 2020 10:54 AM	Not having spaces like Broadview and Mortimer north east corner, staying messed up like it's been for some time. Looks awful.	n/a
309	Dec 12 2020 09:32 AM	street more welcoming so it's important in community building	n/a
310	Dec 12 2020 08:30 AM	Would like to see uniformity between BIAs. Same planters, same light posts, same trees, clean up damage promptly, remove dangling electrical outlets (get rid of them all together!)	n/a
311	Dec 12 2020 08:10 AM	Maintaining historical character of neighbourhood.	n/a
312	Dec 12 2020 02:05 AM	south side is cold and uninviting. Needs more inviting businesses and buildings close to the street.	n/a
313	Dec 12 2020 12:20 AM	Area A is known as Greektown. Try to keep the Greek character intact.	n/a

314 Dec 12 2020 12:08 AM  Historic uses  north and south of Danforth must be integrated into an overall area plan. This includes transportation, traffic, parking, noise levels, too much density. Green spaces need to have separate, diverse, of specialized designations for children, for walking trails, for biking trails and for appreciation of and learning about physical	/a
into an overall area plan. This includes transportation, traffic, parking, noise levels, too much density. Green spaces need to have separate, diverse, of specialized designations for children, for walking trails, for biking trails and for	
	,
315 Dec 11 2020 11:05 PM nature - plants, animals, birds, dog parks. Nature - plants, animals, birds, dog parks. Nature - plants, animals, birds, dog parks.	/a
316 Dec 11 2020 09:57 PM accessible needs and community. n/s the bike lanes off the street. In Germany the	/a
bikes share the walkways with rules that all the pedestrians/bikers know and respect. They are not sandwiched in between dining and the road so that the drivers cannot see them. The trees and flower beds not only separate the cars from the vulnerable bikers and pedestrians but add	
317 Dec 11 2020 09:48 PM beauty, oxygen and protection from the traffic water feature - fountains (like Alexander the	/a
318 Dec 11 2020 09:40 PM Greek Parkette) n/s	/a
Mental health murals would be great to see and break stigma	/a
Diversity and culture/ethnicity. Safety concerns, such as better lighting.	/a
<b>321</b> Dec 11 2020 09:12 PM Pedestrian sundays n/a	/a
Those of us living west of Broadview are part of this neighbourhood and should be included in this study and specifically sought out	/a
Less parking on the street make wider intersections with more green space incorporated and real pedestrian boulevard feel.	/a
along transit. The development should support the local neighbourhoods to allow a walkable distance to stores and shrives and increased housing	/a
325 Dec 11 2020 07:57 PM more plazas - European like gathering places n/a	/a
Change building codes by removing requirements for parking, loading bays, extrabroad firelanes, etc. If NYC can do it, so can we.	/a
<b>327</b> Dec 11 2020 12:42 PM nothing in particular n/a	/a

			_
Respondents	Response Date	Responses	Tags
		heritage should not get in the way. Low rise buildings do. It make sense here, mid rise	
328	Dec 11 2020 12:34 PM	preferred.	n/a
		Keep it a neighbouhood. Ideally focused on folks	
		who live on or near the Danforth. Find a smaller	
329	Dec 11 2020 11:49 AM	alternative to the taste of the Danforth.	n/a
		order to create a continuous side-walk and then build out the TDSB structure to the street with	
		retail, restaurants etc. at street level, residential	
		above and the school and plenty of parking	
		provided behind with a clear connection to the	
330	Dec 10 2020 04:35 PM	park lands to the south.	n/a
224	Dec 10 2020 04:21 PM	Subsidized housing.	n/a
331	DGC 10 2020 04.21 FIVI	let us know the significance of this area with	11/4
332	Dec 10 2020 03:32 PM	signs, historic landmarks	n/a
		the sidewalks are already generously wide, they	
333	Dec 10 2020 03:16 PM	don't need widening.	n/a
		I'm wondering how provincial accessibility	
		legislation has been addressed in this plan. □	
		One example, in plain language, is that by	
		throwing way more stuff on sidewalks, those with	
		disabilities that use wheelchairs and scooters	
334	Dec 10 2020 01:24 PM	have a greater difficulty getting around.	n/a
335	Dec 10 2020 01:08 PM	maintaining height restrictions	n/a
		people vs cars; walk cycle transit. Not possible to	
336	Dec 10 2020 11:53 AM	have more cars.	n/a
		or electrical boxes helps to beautify the	
337	Dec 10 2020 10:52 AM	neighbourhood, share a story and prevent tagging.	n/a
337	DCC 10 2020 10.32 AW	design more appealing to the eye. No more	11/4
		boxes on top of boxes. What happened to the	
		diversity of architecture design, not just different	
000	D 40 0000 40 44 454	boxes.□	/-
338	Dec 10 2020 10:41 AM	afterthought in terms of maintenance and repair.	n/a
		The roadway was in disrepair before the bike	
		lanes were added and during the installation of	
		them, the surfaces of the roadway along the	
339	Dec 10 2020 10:41 AM	curbs were not repaired.	n/a
340	Dec 10 2020 09:48 AM	Small business support	n/a
		less likely to be Sysco system type franchises.	
		Rent affordability is big issue, landlords love big	
341	Dec 09 2020 07:36 PM	box, multi-location businesses.	n/a

Respondents	Response Date	Responses	Tags
	Dec 09 2020 06:38 PM	Using as models many of the places/businesses that bring value and help make the Danforth a safe place to walk, meet, dine, and shop.	n/a
	Dec 09 2020 05:59 PM	Parks and playgrounds!! Is there anything equivalent to Riverdale Park & Withrow Park between Donlands & Coxwell????	n/a
344	Dec 09 2020 04:39 PM	Environmental effects	n/a
345	Dec 09 2020 10:49 AM	foot or by bike. Bakeries, fruit stores, more LCBOs would be great.	n/a
346	Dec 09 2020 10:15 AM	Enhance the neighbourhood feel of the street on the east end.	n/a
347	Dec 08 2020 10:29 PM	Future of change in areas - for example, as gentrification moves East the character of the easternmost sections may need to change.	n/a
348	Dec 08 2020 09:05 PM	improving the public realm — we frequently found ourselves meandering the street on foot or bicycle and enjoying our time. This momentum of shifting away from a car thoroughfare should continue full steam ahead!	n/a
	Dec 08 2020 09:02 PM	Building height	n/a
	Dec 08 2020 07:18 PM	Why the need to falsely inflict stuff? What is wrong with it now.?	n/a
351	Dec 08 2020 01:48 PM	Keeping rents affordable for retailers and residents. Specifying that developers include affordable integrated housing of at least 20%. Also remove tax deduction that allows for owners to have vacant storefronts for extended periods.	n/a
352	Dec 08 2020 11:03 AM	Character A should be defined from Broadview to Pape only. East of pape has totally different character will les heritage buildings	n/a
353	Dec 08 2020 10:14 AM	set any taller building back from the side walk and maintain the original store fronts	n/a
354	Dec 08 2020 01:42 AM	Preserve existing densification levels.	n/a
355	Dec 07 2020 08:31 PM	Diversity of use. Access to transit.	n/a
356	Dec 07 2020 07:24 PM	trees can grow large. Tree pits should also be used as green infrastructure and be used to capture, detail and infiltrate stormwater, along with passively irrigating street trees.	n/a
357	Dec 07 2020 05:00 PM	cultural sensitivity to people who live here, such as muslim and asian populations	n/a

Respondents	Response Date	Responses	Tags
Respondents	Response Date	neighbourhood character. Larger sidewalks with	rags
		patios, bigger street trees, traffic calming. Making	
358	Dec 07 2020 05:00 PM	it a place you want to be.	n/a
		Help to integrate with areas north and south so	
359	Dec 07 2020 04:28 PM	the space available is expanded.	n/a
		uses residents have called for but not been	
360	Dec 07 2020 02:00 PM	realized	n/a
004	D 07 0000 44 00 AM	DEALITICIOATION OF COME BUILDINGS	/ -
361	Dec 07 2020 11:32 AM	BEAUTIFICATION OF SOME BUILDINGS	n/a
		Would very much like to see 4 story buildings to add more apartments above stores/restaurants.	
		Find the Shoppers and LCBO model a huge	
362	Dec 07 2020 10:15 AM	waste of land that could have been multi-use	n/a
		Green. More attention to trees, planters, taking	.,
		out unnecessary concrete/pavement to make	
363	Dec 07 2020 09:09 AM	more room for plants.	n/a
364	Dec 07 2020 08:44 AM	No high-rises	n/a
	D 07.0000.00.00.414		,
365	Dec 07 2020 08:08 AM	more residential fronts - 4-6 high rise	n/a
366	Dec 06 2020 10:03 PM	Vegetation. Supporting homeless.	n/a
	D00 00 2020 10.00 1 W	rich and eroding the character of our	Ι Ι, Ι
367	Dec 06 2020 09:48 PM	neighborhoods.	n/a
		Encouraging a variety of retail and not just chain	
368	Dec 06 2020 08:20 PM	stores, if possible.	n/a
		building up; encourge building of third and fourth	
		level to existing two storey buildings. encourage	
000	D 00 0000 07 44 DM	private awnings, movable signage, planters on	,
369	Dec 06 2020 07:11 PM	public sidewalk outside buildings	n/a
		access the amenities (e.g. the space per person on the sidewalk). While I love that there are so	
		many amenities along the Danforth, it feels more	
		crowded as a pedestrian in Character A, and so	
		would suggest to consider how having 2-3 times	
		the number of people on the sidewalk might	
370	Dec 06 2020 06:16 PM	affect the experience of the area.	n/a
		The residents that live there. Culture and	
371	Dec 06 2020 04:44 PM	community	n/a
		More sidewalk space, more greenery, more bike	
		lanes. These should be about the people who	
272	Doc 06 2020 04:25 DM	live here and giving others access in sustainable	n/o
3/2	Dec 06 2020 04:35 PM	ways like walking, cycling, and public transport buildings of 5 to 10 storeys, particularly on	n/a
		south side where shadows will cause less	
373	Dec 06 2020 04:01 PM	concern for existing residents	n/a
3.0			=-

Respondents	Response Date	Responses	Tags
	Dec 06 2020 02:53 PM	character defining, it should not prevent the city from developing in these areas and ensure it's easy to bring developers into these areas to bring investment into the community rather turning the heritage preservation process into unnecessary red tape.	n/a
	Dec 06 2020 01:33 PM	More pedestrian space on sidewalks rather than allowing so much to be restaurant patios. There are sections where barely b2 people can pass between patios and concrete it other planters.	n/a
	Dec 06 2020 01:33 PM		n/a
	Dec 06 2020 01.23 PM	Increasing density Increased density will be better for businesses. Ensure purpose built rental housing. I don't want all my neighbours to be lawyers and doctors.	n/a
378	Dec 06 2020 12:14 PM	for more craptastic condo or business structures that do not suit the aesthetic of the danforth's red brick look.	n/a
379	Dec 06 2020 12:05 PM	Grants to smaller businesses to be able to maintain storefronts and reduce disrepair are open longer at night add more character to a	n/a
380	Dec 06 2020 11:58 AM	neighborhood.	n/a
381	Dec 06 2020 11:47 AM	More density Please consider holding the landowners of	n/a
382	Dec 06 2020 11:36 AM	commercial spaces in these character areas to a higher standard to maintain their spaces.	n/a
		which makes it hot in the summer and cold in the winter, reducing the amount of time many will spend out and about.   Sidewalk pinch points — some locations are quite narrow with lots of obstructions/clutter like news stands, e.g. south side just west of Pape.	
383	Dec 06 2020 10:41 AM	This is distinct from overall width, which I think is Mid rise mixed residential and retail with included	n/a
384	Dec 06 2020 08:57 AM	parking on the Danforth	n/a
385	Dec 06 2020 08:51 AM	would be really great - right now the benches sit by the cars and it's not super nice especially since they are often next to stinky garbage bins. Hideaway green nooks or public green roof gardens would be amazing.	n/a
300	=	J	,

Respondents	Response Date	Responses	Tags
		Am aware that behind this matter there exists a	
		hidden agenda by developers to buy out	
		homeowners of small cottages along Craven Rd.	
		For the purpose of building three-stories high	
		houses (to replace the cottages) on the block	
		(east side) between Dundas Street East and	
		Lower Gerrard East going north on Craven Road. □	
		• This wouldby force—involve cutting all the	
		100-year-old+ Manitoba Maple trees that line	
386	Dec 06 2020 05:56 AM	Craven Road bet. Dundas Street East & Lower	n/a
		Support with flexibility when unexpected issues	
207	D 00 0000 40 40 AM	arise for the shop and restaurant owners in the	,
387	Dec 06 2020 12:18 AM	most reasonable and cost-efficient ways possible.	n/a
000	Doo 05 0000 40:00 DM	No idea. There has been no effective	2/2
388	Dec 05 2020 10:39 PM	communication or discussion.	n/a
200	Dec 05 2020 10:37 PM	Different community peode/wents	n/a
303	Dec 03 2020 10.37 FW	Different community needs/wants  Maybe that "character" itself can be a loaded	II/a
300	Dec 05 2020 10:02 PM	term, especially if used in an exclusionary way?	n/a
390	Dec 03 2020 10.02 FW	term, especially if used in an exclusionary way:	11/a
391	Dec 05 2020 07:56 PM	Shading created by new structures.	n/a
		traffic demographic, e.g. are there more cyclists,	,
392	Dec 05 2020 07:38 PM	or more children, or more accessibility needs?	n/a
		,	
393	Dec 05 2020 04:34 PM	As said above, noise reduction	n/a
		Keep building height low (less than 10 storey	
394	Dec 05 2020 02:54 PM	building)	n/a
		Access to parks, plazas, or other public gathering	
395	Dec 05 2020 02:19 PM	spaces.	n/a
		different distinct sections, the huge leap, for	
		example from east of Pape to west of Pape is	
		huge, different planets. Closer to Broadview is	
	D 05 0000 04 40 D14	much more 'upmarket,' east of Coxwell has also	,
396	Dec 05 2020 01:43 PM	changed because of the focus/impact of DECA.	n/a
		buildings to be further back to ensure that the	
		sidewalks don't become gloomy.	
		Um also very electical about anous removal. Will	
		I'm also very skeptical about snow removal. Will we still be able to clear the streets and bike	
207	Dec 05 2020 12:26 PM	lanees.	n/a
391	DCC UG ZUZU TZ.ZU F IVI	Any high rises that are constructed, should	11/4
		contain, underground garages, so they do not	
302	Dec 05 2020 12:23 PM	take away what is presently there today.	n/a
030	2 3 3 3 2 2 2 2 7 2 2 2 7 1 1 1 1 1 1 1 1 1 1 1	Figure out how to get much better streetfront	. ,, 4
		shop character than has been foist upon us for	
399	Dec 05 2020 12:21 PM	the last decade's-worth of midrise condos.	n/a
		.22.22	

Respondents	Response Date	Responses	Tags
		save only only facades of such buildings. Save the whole structure so that we can see/understand something of he past that we are building upon to create our present and future-this helps to create and preserve our sense of	
400	Dec 05 2020 12:21 PM	community continuity.	n/a
401	Dec 05 2020 11:58 AM	Small-medium spaces for people to gather for small-scale live music and/or small-scale outdoor market (like it Kensington)	n/a
402	Dec 05 2020 11:28 AM	Given the large number of French speakers and French and French immersion students in this area, a French language community hub would highlight a distinct character of this community.	n/a
403	Dec 05 2020 11:03 AM	Less retail, more low rise residential, and safety.	n/a
404	Dec 05 2020 10:17 AM	Enhance community-orientation and maintain unique character of the neighbourhood	n/a
405	Dec 05 2020 09:37 AM	a place for older folks in the community, they are often left out and something for pets, again unique and art and horticulture	n/a
406	Dec 05 2020 08:19 AM	The many addicts and homeless people who need help, especially this time of year	n/a
407	Dec 05 2020 08:12 AM	new buildings impact to changes in light and wind to pedestrians and cyclist. Blocking of sun and increased tunnel affects of wind (much like yonge eGlinton and other built up area) would detract from the pleasant atmosphere of the street.	n/a
	Dec 05 2020 06:45 AM	Accessibility and controls on developments using glass and cheaper construction mayerials	n/a
409	Dec 05 2020 06:43 AM	Maintain historic storefronts of the few remaining	n/a
410	Dec 05 2020 05:53 AM	park. ex. Fence up the grassy area at Pottery Rd & Broadview.	n/a
411	Dec 05 2020 05:21 AM	Accessibility to shops for persons with disabilities	n/a
412	Dec 05 2020 02:49 AM	Get rid of the 'shady' bars and cafes	n/a
413	Dec 05 2020 01:12 AM	its low rise, semi-urban character. Danforth Avenue's infrastructure would not support further densification	n/a
414	Dec 05 2020 12:11 AM	Parking and use of space on residential streets.	n/a
415	Dec 04 2020 11:43 PM	Do not build on them - they are well-used both to sit/play, and as a way to bypass Danforth and its crowds.	n/a

Respondents	Response Date	Responses	Tags
- 100 portaonto	- Soponeo Buto	More public art and parquettes like the Greek	1.4.90
416	Dec 04 2020 11:30 PM	fountain. And more street patio space.	n/a
417	Dec 04 2020 11:23 PM	quickly to the Danforth. How will this be impacted?	n/a
418	Dec 04 2020 09:57 PM	Sicilian strips. □ History incl the parks & origin of the TPA because subway construction. Important venues incl Danforth Music, The Roxy/Apollo, Linsmore	n/a
419	Dec 04 2020 09:32 PM	cuisines and small stores / community spaces really make the Danforth special and give it it's character.	n/a
420	Dec 04 2020 09:27 PM	Low rises above the retails spaces. Budgets to keep things looking put together so residents take pride in their strip of the Danforth.	n/a
421	Dec 04 2020 09:15 PM	Easier access to Riverdale Park	n/a
422	Dec 04 2020 09:10 PM	Nothing	n/a
423	Dec 04 2020 09:10 PM	More affordable residential buildings.	n/a
424	Dec 04 2020 08:48 PM	Consistency in visually 'matching' buildings to what already exists (within reason).	n/a
425	Dec 04 2020 08:30 PM	improvements all the time while still looking for ways to make it even better. Do we need surveys for this? I'll only vote for someone who believes in doingness not just process.	n/a
426	Dec 04 2020 08:16 PM	restaurants and shops. More green, wider sidewalks and interesting and alternatives to traditional concrete.	n/a
427	Dec 04 2020 08:05 PM	Permeable paving	n/a
428	Dec 04 2020 07:53 PM	Shoppers Drug Marts with no parking are not medium retail - they are just stupid and cause many traffic and parking issues.	n/a
429	Dec 04 2020 07:36 PM	Keeping small eclectic businesses.	n/a
430	Dec 04 2020 07:26 PM	sufficient space for cars, bikes, and pedestrians but our plan seems to be done on the cheap. I see bikes running over pedestrians, pedestrians stepping into traffic with near misses as they are walking out between the parked cars. Surely there are some other urban planning solutions.	n/a
431	Dec 04 2020 07:13 PM	Always add more green spaces and maybe even some public washrooms	n/a
432	Dec 04 2020 07:08 PM	More seating	n/a

Respondents	Response Date	Responses	Tags
	Dec 04 2020 06:50 PM	Theatre, the old churches, and a few random historic buildings I find the architecture and density highly over-rated. Buildings of up to 8 stories would provide more housing and the loss of the mostly dreary existing buildings would be an upgrade visually and in usefulness. □	n/a
434	Dec 04 2020 06:47 PM	that vehicles are allowed to have BLINDING HEADLIGHTS that stay ON, requiring no consciousness to know when to put them ON & when to TURN them OFF, no wonder more pedestrians are getting 'hit' EYES do not adjust to LED quickly put that in front of a pitch black backdrop PERFECT STORM scenario! I don't now how auto manufacturers got away with this!!! Have you seen some of the new	n/a
435	Dec 04 2020 06:37 PM	Putting all overhead wiring underground.	n/a
436	Dec 04 2020 06:34 PM	please keep the community housing in the area. Don't gentrify in a way that hurts others.	n/a
437	Dec 04 2020 06:31 PM	Having space for new small business to start and grow.	n/a
438	Dec 04 2020 06:28 PM	allowing Shoppers and LCBO for example to be two storey visually but one storey inside - lost opportunity for small commercial or residential on upper floor.	n/a
439	Dec 04 2020 06:26 PM	nothing	n/a
440	Dec 04 2020 06:22 PM	More solid looking planters. The new rectangular ridged ones look too plastic. Prefer the large, taller resin ones that have been along the Danforth for a few years. This is a preference over materials. The shape of the new ones is fine.	n/a
441	Dec 04 2020 06:21 PM	Visual look of store fronts and signage	n/a
442	Dec 04 2020 06:21 PM	No more chain fast food restaurants	n/a
443	Dec 04 2020 06:20 PM	More housing around subway stations.	n/a
444	Dec 04 2020 06:17 PM	Increase mid rise residential density	n/a
445	Dec 04 2020 05:03 PM	Mix of small businesses (grocery, hardware, pharmacies) that are not part of chains.	n/a
446	Dec 04 2020 02:31 PM	Street entertainment	n/a
447	Dec 04 2020 12:56 PM	Na	n/a

Respondents	Response Date	Responses	Tags
		Sidewalks are unappealing, some storefronts are not attractive & vibrant, street lighting is utilitarian, BIA lighting changes often and is inconsistent, some areas feel abandoned and dead, and there aren't enough trees.	
		Also, please consider architecture that complements and enhances the character areas with careful materials and expression. Long, uninterrupted glass or concrete walls (all blanks walls) should be avoided as this could create an alienating and suburban-like space. Small business should be prioritized over large retailers. In order to create a successful main street, it must feel genuine - similar to Queen St West. The authenticity of Queen St West should be replicated here, because that is what makes people love these places.	
448	Dec 04 2020 10:51 AM	If someone wants to build a 15 stomy building	n/a
449	Dec 04 2020 03:04 AM	If someone wants to build a 15 story building while maintaining the historic store front, the city should support that.	n/a
450	Dec 03 2020 10:02 PM	Nothing leave it alone	n/a
451	Dec 03 2020 09:23 PM	in design, inclusive to community use. We have lack of indoor community spaces other than churches and libraries.	n/a
452	Dec 03 2020 07:56 PM	access and diversity of community members and community spaces	n/a
	Dec 03 2020 07:32 PM	Where and how to increase density.	n/a
454	Dec 03 2020 07:22 PM	Limit the size of mosques and churches	n/a
455	Dec 03 2020 06:22 PM	Character of current neighborhood	n/a
456	Dec 03 2020 05:25 PM	Clear the cement blocks, bike lanes and planters off Danforth.	n/a
	Dec 03 2020 05:22 PM	more emphasis on housing of all types7-8 storey buildings with apartments above, offices and retail on lower levelswhen i sell my house i want to live in a quality condo in the hood!!	n/a
458	Dec 03 2020 04:54 PM	Bike parking	n/a

Respondents	Response Date	Responses	Tags
		storefronts with active businesses and people entering and exiting, small parkettes, patios, etc.	
		I dislike (and feel less safe) walking by areas with vacant storefronts, building facades without	
459	Dec 03 2020 03:49 PM	windows, or large parking lots where cars	n/a
460	Doo 02 2020 02:22 DM	weekends. Reduce the number of chain stores allowed in the area from Broadview to Donlands. Not allowing mid-size buildings. It will ruin the character. Danforth from Broadview to Donlands is more of a small town "high street" and putting in condos takes away from that character. You don't see that in neighborhoods in London or Paris. This part of Danforth Ave. is more like	0/0
460	Dec 03 2020 02:23 PM	Kensington Market. The people who live in the Building front setback, block sizes and current	n/a
461	Dec 03 2020 01:23 PM	block use/zoning.	n/a
462	Dec 03 2020 01:10 PM	Independently owner and operated small businesses, and a diversity of retail options.	n/a
463	Dec 03 2020 01:09 PM	without survey being tilted for predetermined outcome.	n/a
464	Dec 03 2020 12:55 PM	public transit as set out in the City's planning documents. Lowering speed limits on Danforth would be helpful.	n/a
465	Dec 03 2020 12:39 PM	amenities that can be integrated to the benefit of the neighbourhood.	n/a
466	Dec 03 2020 12:35 PM	old buildings. Do not destroy large blocks of retail buildings for ugly condos per Queen East at Logan. If new condo buildings are added, they should complement the current character.	n/a
467	Dec 03 2020 10:55 AM	diversity in business types	n/a
468	Dec 03 2020 10:12 AM	The city has enough Shoppers Drug Marts	n/a
469	Dec 03 2020 09:49 AM	Shoppers Drug Mart buildings might be inexpensive but they are cold. ☐ The original architecture is not so great, either. We need detailed features. ☐ *********** Some sections have laneways that could become small, pedestrian streets. Look at Melbourne. These laneways are hugely	n/a
470	Dec 03 2020 08:56 AM	Long term strategy to transition to high-density development whilst retaining the character and heritage of the neigbourhood.	n/a
	Dec 03 2020 08:52 AM	housing buildings with small retail or not for profits in base.	n/a

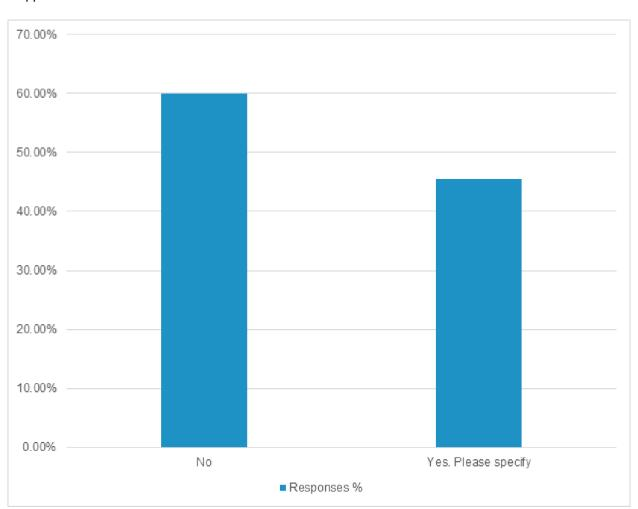
Respondents	Response Date	Responses	Tags
472	Dec 02 2020 11:59 PM	Nothing at this time.	n/a
473	Dec 02 2020 09:28 PM	Less chains like Shoppers / Tim's / Dollar stores Get rid of 1 and 2 story buildings. Should be 6	n/a
474	Dec 02 2020 06:19 PM	story MIN! 8 story probably max.  Missing middle look at adding up to 5/6 storeys	n/a
475	Dec 02 2020 01:16 PM	such as south side of Queen west of Broadview. smaller community institutions is to bring more community (people) of diversity (of all types) into it, and this requires density and a scaling of the city. If a building form on the Danforth came from its heritage as being built in 1900 when Toronto was ~200,000 people, its built form for future developments needs to reflect Toronto today at 3,000,000 residents, as well as reflecting that we will look back at this decision in 2040, 2060, 2080, and 2100, and we cannot pin our city to the first built form it ever experienced, unless our true heritage is the continual rise of inequality,	n/a
476	Dec 02 2020 12:34 PM	and the kicking out of the ladder of opportunity the moment we individually have climbed it, and designating the grass on which it stood as	n/a
477	Dec 02 2020 12:19 PM	Focus on enabling space for small business rather than allowing large retailers  Hopefully under the revitalization plan the city will stop allowing zoning to accommodate things like	n/a
	Dec 02 2020 10:51 AM  Dec 02 2020 10:05 AM	carwash, car dealer, and enormous religious buildings right on primary 'main street' avenues. Increased density, such as the condo at Greenwood, is positive. Its surprising how little density there is, even around Pape station. The Green P lots could be apartment buildings, even lower rise ones say five stories. Then the smaller buildings on the main street are maintained, as they make the street feel more walkable and accessible, but we increase the population density in the area.   When we moved here 30 years ago there was more diversity of character in the neighbourhood there was a very mixed, vibrant population.	n/a
480	Dec 02 2020 12:44 AM	cultural landmarks, cultural heritage.	n/a
481	Dec 01 2020 10:26 PM	More street parking	n/a
482	Dec 01 2020 09:36 PM	density through height restrictions of buildings this area.	n/a

Respondents	Response Date	Responses	Tags
483	Dec 01 2020 09:36 PM	between Broadview and Bowden. Ugly, unnecessary (5 pharmacies very close by), a lost opportunity, no character. Should have been low- rise condos.	n/a
484	Dec 01 2020 09:23 PM	Maintaining the mixed culture presence in each area. I feel this I an inherent characteristic of the Danforth and should be preserved.	n/a
485	Dec 01 2020 08:56 PM	n/a	n/a
486	Dec 01 2020 08:41 PM	part of the study. It's a whole different topic to my mind, but since it's here I'd like to comment. I recently rediscovered the access to the area from Riverdale park with a longtime local who never saw it before in spite of being a regular walker in that area. The trails in the area should be more accessible, built up (paved). It would be great to have historical info (plaques and old pictures). (I'm thinking comparable to Charles	n/a
487	Dec 01 2020 08:34 PM	noise/pollution by reducing vehicle numbers and speeds	n/a
488	Dec 01 2020 08:29 PM	Fewer car lanes made the Danforth feel more like a neighbourhood and less like a thoroughfare.	n/a
489	Dec 01 2020 06:33 PM	Aesthetics and beauty of buildings from a street level	n/a
490	Dec 01 2020 06:20 PM	Danforth bike lanes have caused severe traffic congestion and should be removed	n/a
491	Dec 01 2020 04:48 PM	great but not if they substantially encroach on the sidewalks / bike lanes	n/a
492	Dec 01 2020 02:33 PM	encourage owner-operated retail rather than large chains.	n/a



## Q 39. Given the growth estimates described above, are there any other considerations you would like to provide?

Answered 948 Skipped 1579



Answer Choices	Responses %	Responses #
No	60.04%	948
Yes. Please specify	45.54%	719

Respondents	Response Date	Yes. Please specify	Tags
	·	Higher density housing in the immediate vicinity of	
		transit nodes. Pape, Donlands, Greenwood and	
1	Jan 25 2021 12:13 AM	Coxwell stations, in particular.	n/a
		High rise development is a real culture killer. Post	
		covid the small businesses that make this	
		neighborhood special will be hanging on by a	
		thread. A rent bump of any kind, or pressure from	
2	Jan 24 2021 09:50 PM	redevelopers will have them falling like dominos	n/a
		Context of overall growth of city, esp related to	
3	Jan 24 2021 05:40 PM	transit access and income (ie equity lens)	n/a
		This isn't nearly enough. Permit more as of right,	
		not just on Danforth but in the neighbourhoods.	
		Focus on making change and growth the best it	
4	Jan 24 2021 12:53 PM	can be, not on trying to stifle it.	n/a
		Will this enable for other 9 storey buildings be	
		build along the danforth in the future? how will this	
5	Jan 23 2021 02:01 PM	affect street appeal?	n/a
		The added height and density needs to also	
		extended a few blocks in each vertical north/south	
		of Danforth. It should not be limited to only the	
		Danforth. These are all walking distances to	
6	Jan 23 2021 11:44 AM	subway stations.	n/a
	Jan 22 2021 09:49 PM	Affordable housing	n/a
<u>.</u>	04 == =0= . 000	greater density around transit stations, even high	,
8	Jan 22 2021 09:09 PM	rise (NIMBY detached home owners be damned)	n/a
		This may be what city planners want us to want,	
		but you should condider what we would want,	
9	Jan 22 2021 06:09 PM	independent of being told what to want.	n/a
	Jan 22 2021 03:23 PM	8-9 storeys is too high	n/a
		Can local schools support that many new	
		students. Will there be affordable housing in the	
11	Jan 22 2021 01:46 PM	new buildings, or just more condos?	n/a
12	Jan 22 2021 12:06 PM	High quality apartment options	n/a
		Road Traffic management and transportation	
13	Jan 22 2021 10:52 AM	system	n/a
		What would be the expected affordability of the	
		resultant housing (\$/sq ft/month or \$/rental	
		unit/month) and storefront rental (\$/unit/month)	
14	Jan 22 2021 10:38 AM	based on a pro-forma model at the different sizes.	n/a
15	Jan 22 2021 09:07 AM	Infrastructure; it's already a congested area	n/a
		Increase density as much as possible, including	
		the use of Mid-Rise and Transition Zones. Around	
16	Jan 22 2021 12:54 AM	MTSAs, build even higher, 10-15 storeys.	n/a
		As stated before - the higher the building, the	
		bigger the impact on surrounding area from	
17	Jan 21 2021 04:46 PM	shadows/wind	n/a

Respondents	Response Date	Yes. Please specify	Tags
	Jan 21 2021 04:08 PM	They can also be ugly	n/a
	0411 2 1 202 1 0 1:00 1 W	They dair also so agry	Tir G
		The Danforth is a lovely street to walk along	
		precisely because of it's low-rise, small-scale main	
		street commercial orientation. Building up, even to	
		the current As-of-Right, would take from this and	
		change the feel of the street. While increasing	
		density is necessary, especially close to high-	
		order transit such as the subway, let's conserve	
		the feel of this wonderful main street and gently	
		push density back, into the surrounding	
		neighbourhood. There is tons of space here, and	
		it's still quite close to the subway. Moving density	
		here wouldn't overshadow people's enjoyment of	
		this main street. It's really just the owners of the	
		single detached homes that would have a problem	
		with it. But there is honestly nothing wrong with	
		extending the current as-of-right on the Danforth	
		to the surrounding area, and even "gasp!" putting	
19	Jan 21 2021 02:53 PM	in a few mid-rises.	n/a
		Can this area support this many new people? I.e.	
	L 04 0004 40 40 DM	is there physical room on sidewalks, in stores, in	,
20	Jan 21 2021 12:13 PM	schools, etc?	n/a
24	Jan 21 2021 09:43 AM	maintaining street-level small/medium commercial	n/a
21	Jan 21 2021 09.43 AM	spaces. No empty condo lobbys!	II/a
		mid rise only in proximity to subway stations. The midrise buildings that I see across the city have	
		only limited success in renting out ground floor	
22	Jan 21 2021 08:19 AM	commercial tenants.	n/a
	0011 21 2021 00.13 7 NV	We should NOT encourage more 8-9 storey	Πηα
23	Jan 20 2021 05:10 PM	buildings. Keep them to 4-5 storey max.	n/a
	04.120 2021 00.101 111	With that type of growth and density, i would be	11,7 G
24	Jan 20 2021 03:24 PM	worried about constant traffic jams	n/a
		Higher buildings would need more articulation of	
		built form with more frequent setbacks and	
25	Jan 20 2021 02:46 PM	emphasis of retail at grade.	n/a
		Properties around the subway stations should be	
		allowed to build 12-15 stories to realistically	
		accomodate our growing population, reduce	
26	Jan 20 2021 01:54 PM	vehicles and pollution.	n/a
27	Jan 20 2021 01:35 PM	cycling infrastructure including bike parking	n/a
		the safety for pedestrians and drivers with the new	
		bike lanes is very challenging. The safety risks	
28	Jan 20 2021 11:33 AM	will increased with more people	n/a

Respondents	Response Date	Yes. Please specify	Tags
		Increase density: the success of other main	
		streets in the city is due in part to the greater	
		density in those areas. Danforth is on a major	
		subway line and that is where more and more	
29	Jan 20 2021 07:45 AM	people want to live.	n/a
		Shading by buildings on the north side of the	
30	Jan 19 2021 10:38 PM	street needs to be considered	n/a
		minimum wage and temporary jobs do little to	
		improve long-term community outcomes - jobs	
31	Jan 19 2021 09:19 PM	must pay living wage (22.10/h or more)	n/a
		Eliminate angular plane requirements. It's patently	
		nuts that single family home owners are the only	
32	Jan 19 2021 08:59 PM	people City Planning really cares about.	n/a
		It is comical that the single family homes	
		immediately to the rear of the mocked-up	
		developments in this rendering are not planned for	
		intensification. There should be a transition zone	
		of at least a couple hundred metres away from	
		Danforth to permit, say, the current as-of-right	
		zoning on the Danforth itself of 4-5 storeys. This	
		would be more than appropriate near the Danforth	
33	Jan 19 2021 08:13 PM	and the rapid transit stations under it.	n/a
		Allow higher as-of-right zoning, but do not allow	
		street-deadening massive podiums. The Danforth	
		frontage of larger buildings must preserve the	
		illusion of smaller buildings by varying colour and	
34	Jan 19 2021 05:51 PM	material.	n/a
		Given the experience that we have from the	
		gentrification of Yorkville, Queen West and East,	
		which have become less interesting and vital over	
		time, consideration should given to plan for	
		maintaining availability to startups and other low	
		budget businesses to be able to start and on this	
		street. Or else it will just turn into another Yorkville	
		You have done it successfully with 401 Richmond	
35	Jan 19 2021 05:02 PM	Street	n/a
		Growth along Danforth is key to relieve	
		development pressure in other parts, i.e.	
36	Jan 19 2021 02:43 PM	Yonge/Eglinton	n/a
		What would these buildings be? If residential,	
37	Jan 18 2021 09:07 PM	please consider affordability.	n/a
		Consider allowing for increased density in	
38	Jan 18 2021 09:04 PM	neighbourhoods beyond the avenue.	n/a
		The area cannot take that kind of population	
		growth. No new schools are being built or	
		mentioned. Most of those jobs will be gone when	
39	Jan 18 2021 07:31 PM	the project is complete.	n/a

Respondents Response Date	Yes. Please specify	Tags
	Diagram and 45 stories. This will positively	
<b>40</b> Jan 18 2021 07:23 PM	Please consider 11-15 stories. This will positively impact Toronto for the next 50 years at least.	n/a
3aii 10 2021 07.23 FW	Suitability of increasing population when line 2 is	II/a
<b>41</b> Jan 18 2021 06:04 PM	inherently unreliable.	n/a
	I am amenable to midrise and the increased	
	density it would create as Danforth Ave. is aligned	
	with Subway Line B, and the transit investment hasn't been mirrored by intensification. That being	
	said, new developments should be required	
	preserve leasing requirements and physical space	
	characteristics that will allow independent retail to	
<b>42</b> Jan 18 2021 05:26 PM	continue to flourish.	n/a
	How did you come up with 11000 jobs? On 1	
<b>43</b> Jan 18 2021 05:13 PM	build?	n/a
	sunlight, shadow and wind! Taller buildings make	
	pedestrian conditions more stark unless properly	
<b>44</b> Jan 18 2021 01:41 PM	designed. Also ensuring the public transit capacity.	n/a
	Increasing density should avoid loss of natural	
	light and should be accompanied by increased	
45 1 40 0004 40 07 444	amenities and greenspace in order to help reduce	,
<b>45</b> Jan 18 2021 10:07 AM	resident vehicle traffic.  Let's start with 5 or 6 storeys please. 8 or 9 is too	n/a
	high. The 'setback' illusion is a deception. Trying	
	to hide and extra 4 or 5 storeys up top makes the	
	building look worse, makes it more intrusive, more	
	invasive, uglier and it is really unfair to those in	
	the direct impact zone. It is too bad those of us	
<b>46</b> Jan 17 2021 11:22 PM	outside of the 400' don't even matter or get a notice to give input.	n/a
40 Jan 17 2021 11.22 FW	notice to give input.	II/a
	please make sure transit is better designed! i.e.	
	Ontario Llne should be a true subway; Broadview	
<b>47</b> Jan 17 2021 03:56 PM	station should have indoor streetcar area, etc.	n/a
48 Jan 17 2021 03:20 PM	car traffic, pollution, net zero	n/a
<b>49</b> Jan 17 2021 10:49 AM <b>50</b> Jan 17 2021 12:04 AM	Not enough community feedback ensure there's a balance of green space	n/a n/a
51 Jan 16 2021 09:14 PM	Higher buildings casting shadows	n/a
2.	Neighborhood character. Will taller buildings	
<b>52</b> Jan 16 2021 03:44 PM	disrupt the neighborhood feel.	n/a
		,
53 Jan 16 2021 01:43 PM	I don't want too many mid rises to contest the area	n/a
<b>54</b> Jan 16 2021 01:40 PM	Protect residential homes  Public, social and community housing in mid-rise	n/a
	buildings, NOT "affordable" units within private	
<b>55</b> Jan 16 2021 01:31 PM	developer condo projects	n/a

Respondents	Response Date	Yes. Please specify	Tags
		I am concerned about the infrastructure support in this growth in people / businesses. For example:	
56	Jan 16 2021 12:11 PM	parking, schools, congestion - cars and walking	n/a
	0411 10 2021 12.1111 111	Ability to supply increased services (water	11,4
57	Jan 16 2021 10:45 AM	sewage) and transit (before the new Pape line)	n/a
58	Jan 15 2021 07:06 PM	affordable housing	n/a
59	Jan 15 2021 02:43 PM	Bike lanes	n/a
60	Jan 15 2021 02:32 PM	If more than 4 stories, ensure that upper stories are set back from the street	n/a
		Remove parking minimums for these	
		developments. Developers should be able to build	
		along this avenue with 0 parking stalls without	
		pushback from the city as this is directly on top of	
	Jan 15 2021 01:29 PM	a subway line	n/a
62	Jan 15 2021 01:16 PM	Increased transit and road usage	n/a
		Office space is needed less and less, people are	
63	Jan 15 2021 12:41 PM	working from home and this trend will continue.	n/a
		Im not sure how a taller residential structure leads	
		to more jobs in the area. In terms of growth I	
		would be concerned about the impact on public	
64	Jan 15 2021 12:07 PM	transit.	n/a
		Ensuring there is a mix of affordable housing	
		included in all character areas. Ensuring that any development includes units that are reasonably	
		sized to encourage less turnover (ie. at least 2	
		bedrooms rather than bachelors or 1 bedrooms).	
		This encourages people to stay rather than	
		looking to move out immediately to find more	
65	Jan 15 2021 10:49 AM	space.	n/a
		TRANSIT!! I don't think density should increase	
00	In 45 0004 00:04 AM	before transit has proper funding and is updated	-1-
00	Jan 15 2021 08:31 AM	to handle this extra load  No parking for residents, streets still be crowded	n/a
67	Jan 15 2021 07:01 AM	with so many new residents	n/a
		Mid rise buildings are too high for the surrounding	
68	Jan 14 2021 09:20 PM	area.	n/a
		Buildings should be multi-use	
		businness/community at bottom and affordable	,
69	Jan 14 2021 07:39 PM	housing on top	n/a
		cap the maximum streetfront width of any one	
		individual store. for example, a shoppers drug  Mart would be allowed but it would have a small	
		entrance at street level and extend back or up in	
		the building, allowing more storefronts to have	
70	Jan 14 2021 05:53 PM	space on the sidewalk	n/a

Respondents Respons	se Date	Yes. Please specify	Tags
		ANy growth MUST include green space. We have	
		1000s of dogs in the hood and yet very few green spaces for people to go with them. The pandemic	
		has also demonstrated how people enjoy getting	
		out in urban nature, yet we have too little of it. If	
		we intensify the Danforth are there blocks, EVEN	
		on the AVENUE iteself, that can be preserved for	
		green space development? Imagine what a different experience that would be! A green oasis	
		in the midst of all the mid-rise apartments and	
<b>71</b> Jan 14 2	021 05:13 PM	shops	n/a
		Love the mid-rise, but care must be taken not to	
		kill the street life, e.g. by having empty or too- large retail space at the bottom, or by having	
<b>72</b> Jan 14 2	.021 05:06 PM	private condo/townhouse yards at ground floor.	n/a
	021 04:16 PM	I find this may impact character development	n/a
<b>74</b> Jan 14 2	021 04:05 PM	This is not dense enough.	n/a
		While I am not clear what changes are currently	
		proposed as part of zoning, I am generally supportive of shifting to zoning that supports and	
		facilitates greater densification and higher	
		buildings along the Danforth corridor, AND several	
<b>75</b> Jan 13 2	021 09:33 PM	blocks back at least.	n/a
<b>76</b> Jan 13 2	.021 08:00 PM	I'm not in favour of the large population growth considerations.	n/a
70 0011 10 2	.021 00.001 1	We must avoid tall buildings that can create	TI/ G
<b>77</b> Jan 13 2	021 03:40 PM	shadows and overburden schools	n/a
		This is an awful idea. The density would	
<b>78</b> Ian 13 2	.021 03:36 PM	fundamentally change the character of the neighbourhood.	n/a
70 0011 10 2	.021 00.001 W	Consider allowing more density away from the	11/α
<b>79</b> Jan 13 2	021 10:16 AM	main avenue to increase number of residents	n/a
00 1 40 0	0004 40.45 ANA	Income, quality of building proposed, both	n/a
<b>80</b> Jan 13 2	021 10:15 AM	structurally and culturally, affordability increase density! I live one street south of the	n/a
		Danforth and I would like to see more density,	
		bigger condos for small families to move into	
		because about 1/4 of the houses on my street are	
		owned by single older women such as myself; would be good to turn these houses into duplexes	
<b>81</b> Jan 13 2	021 10:06 AM	or allow smaller backyard houses	n/a
		Please pay special attention to the parking needs	
		of the extra thousands of people that would inhabit the developmentwill it clog the area and	
<b>82</b> Jan 13 2	021 08:40 AM	make things less safe for pedestrians and cyclists?	n/a

Respondents	Response Date	Yes. Please specify	Tags
		It's really important to keep the character of	J - J -
		Danforth (from Broadview to Donlands) as it is	
83	Jan 12 2021 10:57 PM	now.	n/a
		These larger buildings (8+ storeys) harm the	
		character of the Danforth, and discourage myself	
		and others from lingering and enjoying the space,	,
84	Jan 12 2021 09:16 PM	often discourage smaller businesses etc	n/a
0.5	In 40 0004 00.57 DM	The range of 4000-8000 is quite a large	/
85	Jan 12 2021 08:57 PM	difference. There should be an overall set figure.	n/a
		With increased number of people and jobs coming to the Danforth is public transit sufficient, will	
		neighbourhoods be compromised by noise, traffic,	
86	Jan 12 2021 04:56 PM	illegal parking etc.	n/a
00	0411 12 2021 04.00 1 W	inogai parking cto.	ΠII
		Allow much higher densities and more floors	
87	Jan 12 2021 04:27 PM	levels at mojor intersection and at subway nodes.	n/a
		Public washrooms and public spaces like the	
88	Jan 12 2021 12:33 PM	Carrot Common space.	n/a
		Mixed heights, do not let the Danforth become a	
89	Jan 12 2021 12:26 PM	wind corridor	n/a
		How can you justify 8-9 stories on a subway line	
90	Jan 12 2021 12:09 PM	and expect there to be sufficient affordable units??	n/a
		When you go up you need more open communal	
		spacesnot fewer. All new development should	,
91	Jan 12 2021 11:55 AM	consider green roofs.	n/a
00	lon 10 0001 11:17 AM	Avoid mid rise. It's crowded enough here already.	2/2
92	Jan 12 2021 11:17 AM	And NO MORE CONDOS.  The area considered should be extended	n/a
		North/South of the Danforth to prevent all the	
		development being along one street. Spreading	
		the development across the neighborhood may	
93	Jan 12 2021 10:22 AM	help preserve the character of the Danforth.	n/a
		Make sure infrastructure can accommodate this	., =-
94	Jan 12 2021 10:22 AM	new influx of people.	n/a
		Please do not allow this. It would ruin the	
		danforth. 4-5 stories is the max. It would destroy	
95	Jan 12 2021 10:15 AM	the sunlight and ruin the Danforth.	n/a
		I assume you'll get to this, but density needs to	
		increase greatly among the transition zones	
96	Jan 12 2021 10:02 AM	behind danforth on both sides.	n/a

Respondents	Response Date	Yes. Please specify	Tags
		How can we exceed the high end of the range? It	
		is not enough of a contribution to the housing	
		needs of the City. Danforth is a subway line and	
		should be considering options to contribute more to the housing crisis and affordable housing crisis	
		in Toronto. If Danforth can only contribute this	
		much, that worrying for the City as a whole, given	
		the anticipated population growth at the City over	
97	Jan 12 2021 09:55 AM	the next several decades.	n/a
		I don't believe a building of that size is in keeping	
		with the neighbourhood DNA. Introducing	
		buildings of 8-9 stories will forever change the	
		Danforth and reduce its local appeal, there will be	
		little to separate it from neighbourhoods further downtown. Aesthetically sensitive designs can be	
		achieved at 4-5 stories, but in an area populated	
		by almost exclusively 3 floor buildings, a 9 floor	
98	Jan 11 2021 11:56 PM	mid-rise is unacceptable.	n/a
		The aesthetic of having larger looming buildings	
99	Jan 11 2021 11:35 PM	over much shorter ones.	n/a
400	I 44 0004 40:00 DM	Your growth estimates are extremely	
100	Jan 11 2021 10:23 PM	conservative. 30 storeys should be the minimum.  Areas for farmers markets and local food share	n/a
101	Jan 11 2021 10:11 PM	development sites,	n/a
101	0411 11 2021 10.111 W	If it will be more population around, how you will	II/a
		manage public transportation and public schools?	
		And parking right now; how are you going to make	
		less crowded areas like taking the bus is crowded	
102	Jan 11 2021 10:03 PM	already!	n/a
		Remain at 8-9 storeys as the highest building	
		development. The sky scraper buildings create a	
		crowded/closed-in environment. Good example of	
103	Jan 11 2021 09:44 PM	what is not appealing is the "condo wall" along the Gardiner/Lake Shore.	n/a
103	0411 11 2021 05. <del>11</del> 1 W	The shorter A of R seems more ideal although	II/a
		developers will push for more. Structures could	
		be built with potential for extra floors if the need	
	Jan 11 2021 09:26 PM	should arise 25 years later.	n/a
105	Jan 11 2021 09:24 PM	Infrastructure	n/a
		Go taller. In a fast-growing city like Toronto, as	
		much growth as possible should be facilitated in	
400	Jan 11 2021 09:12 PM	well-connected and well-serviced areas like the Danforth.	n/a
106	Jail 11 2021 03.12 PIVI	City should allow for greater densities. More	11/d
		density of residents and workers will better	
107	Jan 11 2021 08:49 PM	support local business.	n/a
	= 3=	11	

Respondents	Response Date	Yes. Please specify	Tags
		Would love to see the single family residential	
		also considered for low to mid rise residential	
		development. This would also potentially reduce	
		some pressure on the Danforth and slow	
108	Jan 11 2021 08:46 PM	development somewhat.	n/a
		Midrise development is not sufficient - this is only	
		planning for the needs of Toronto in 2021, but	
109	Jan 11 2021 08:29 PM	does not plan for the city's future.	n/a
		Redevelopment economics - area is not built out	
		to permitted density because it doesn't make	
		sense to tear down a 2-storey building to replace	
		with a 4-5 storey one. Hopefully it will work for an	
110	Jan 11 2021 08:27 PM	8-9 storey one.	n/a
		Businesses should be serviced from rear	
111	Jan 11 2021 08:25 PM	laneways to avoid congestion on Danforth Avenue.	n/a
		consider higher density, high rises in certain	
112	Jan 11 2021 08:20 PM	locations, especially near transit stations.	n/a
		Concern about shading of the Danforth that takes	
113	Jan 11 2021 08:19 PM	away from walkability and enjoying patios.	n/a
	Jan 11 2021 08:07 PM	positive environmental impact of denser living	n/a
		Prefer no buildings that are higher than the	
115	Jan 11 2021 08:01 PM	current zoning 4-5 stories	n/a
		Shading of Danforth makes it less pleasant most	.,, _,
116	Jan 11 2021 07:41 PM	of the year, summer excepted.	n/a
	Jan 11 2021 07:35 PM	Yes don't want mid rise allowed in, stay as it is.	n/a
• • • • • • • • • • • • • • • • • • • •	0411 11 2021 07:00 1 W	res den i wani ma nes anewea m, stay as icio.	TI/ G
118	Jan 11 2021 07:35 PM	New ttc cars to address crowding and cleanliness	n/a
	oa 11 202 1 01 100 1 111	It is not at all clear in how this has been presented	11/4
		if we have to roll over and accept mid-rise	
		development. I would far prefer As of Right zoning	
119	Jan 11 2021 07:34 PM	(the second option).	n/a
. 10	J	( 3000.10 opilo11).	, .
		Don't forget that more people means more pupils	
120	Jan 11 2021 06:50 PM	in schools and more people on transit and in cars	n/a
		Mid-rise buildings of 8-9 stories are too high and	
121	Jan 11 2021 06:36 PM	dense.	n/a
	Jan 11 2021 05:19 PM	Public Transit options	n/a
		you build into the sky and you will lose the charm	,
		of the close knit street	
		living/working/shoppingsometimes too many	
123	Jan 11 2021 04:40 PM	people is not a good thing.	n/a
.20	J 11 2021 0 1.10 1 W	I think adding a mid-rise type of development	.,, 4
		would have an negative impact as it takes away	
124	Jan 11 2021 04:09 PM	the quaintness of the current style.	n/a
127	Jan 11 LOLI O 1.00 I WI	8-9 story buildings fundamentally change the the	,
		streetscape and character - please don't do this. 4-	
125	Jan 11 2021 03:53 PM	5 stories is the max	n/a
123	0411 11 202 1 00.00 1 W	O Stories is the max	11/4

Respondents	Response Date	Yes. Please specify	Tags
	·	architectural and aesthetic appropriatenes of new	
126	Jan 11 2021 03:43 PM	development or redevelopment	n/a
127	Jan 11 2021 03:10 PM	Stepbacks on buildings over 2 storeys	n/a
		Higher buildings which are condos end up really	
		compromising communities as I have seen in	
		other areas like in Leslieville. Small businesses	
		disappear since they cannot afford the rents that	
		end of up being charged. A&W, Freshii and Circle	
		K stores have taken over Queen East in the retail	
		areas of condo buildings and that is super	
		depressing to think this could happen to the	
128	Jan 11 2021 12:13 PM	Danforth.	n/a
		I think this kind of building size should be in an	
		area that needs redevelopment like Cosburn, still	
129	Jan 11 2021 12:09 PM	close to the subway	n/a
		Yes should be high rise as well. On a subway	
130	Jan 11 2021 08:48 AM	line!!!	n/a
		I feel a couple buildings like this carefully located	
		would be good - but too many will ruin the	
	Jan 10 2021 10:07 PM	character and nature of Danforth	n/a
132	Jan 10 2021 05:22 PM	Don't like the idea of mid rise buildings	n/a
		Building type - Would new buildings on Danforth	
		Avenue be residential condominiums? If so, they	
		should consider mandating the size of each	
		residential unit (to incentivize the creation of more	
		family friendly condos). The city should also	
		consider placing restrictions on the size of new	
		commercial rentals on the ground floor of	
		Danforth Avenue. Large, expensive commericla	
		spaces favour chain stores.restaurants, which in	
100	1 10 0001 00 51 51	my opinion is the anti-thesis of the heart and soul	,
	Jan 10 2021 03:54 PM	of the Danforth.	n/a
134	Jan 10 2021 01:20 PM	5-6 storeys should be the maximum height	n/a
		Mid rice buildings are acceptable if used engringly	
		Mid-rise buildings are acceptable if used sparingly and are high quality. Current developments seem	
125	Jan 10 2021 01:07 PM	to go up too fast & I question the quality.	n/a
133	Jan 10 2021 01.07 FM	Concerned about too much traffic!!! More strain	11/4
		on transit. Not enough schools to support the	
		growing number of new residential properties	
136	Jan 10 2021 12:19 PM	being built.	n/a
130	JULI 10 2021 12.10 1 W	See my previous note about street level design	11/4
137	Jan 10 2021 11:49 AM	and flexibility.	n/a
			, =-

Respondents	Response Date	Yes. Please specify	Tags
		The danforth is known for its retail and business,	
		we will lose our fine grain retail with development.	
		city planning must allow for development to occur	
		in areas not just on the avenue becuase we will	
		lose what made it appealing in the first place.	
		planning policies are inherently contradictory and	
		are failing our city. allow 6 storey development in	
138	Jan 10 2021 11:40 AM	the neighbourhoods and save danfroth for retail.	n/a
		Parking; Time limits on when drivers can park in	
		the adjacent neighbourhoods to ensure that there	
		is sufficient parking available for permit-holders in	
139	Jan 10 2021 11:27 AM	the neighbourhood.	n/a
140	Jan 10 2021 09:52 AM	Transit and infrastructure	n/a
		The third estimate would make for a very dark	
		avenue. Please consider second option - 4-5 story	
141	Jan 10 2021 09:29 AM	with lots of trees.	n/a
		I think we must do whatever it takes not to turn	
		this diverse "ma and pa" area into a strip mall of	
		commercial properties, ie banks, shoppers dm,	
142	Jan 09 2021 08:58 PM	fast food chains and the lik	n/a
		More intensification in n'ghds to reduce	
		development pressures on the Danforth.	
		Townhouses and walk-up apartments should be	
		allowed as-of-right on all side streets within 1km	
143	Jan 09 2021 08:11 PM	of the subway line	n/a
144	Jan 09 2021 06:43 PM	perhaps underground parking periodically	n/a
		more green roofs, more solar initiatives, fruit	
145	Jan 09 2021 05:21 PM	bearing trees available for the taking.	n/a
		NO! 8-9 stories is an absolutely ridiculous concept	
		for this unique area! No higher than 4 stories!!	
		This area cannot sustain that level of pop.	
		Growth!!! This will crear an abundance of	
146	Jan 09 2021 05:21 PM	problems.	n/a
		Buildings above 4 stories will destroy the heritage	
147	Jan 09 2021 04:57 PM	and main-street feel of the strip	n/a
		More site -specific setbacks. The shading is more	
148	Jan 09 2021 03:27 PM	important from the south side of the street.	n/a
		Supporting infrastructure e.g water, sewer,	
		parking, subway capacity and increase of wear	
		and tear on increased us of infrastructure. I don't	
		want to see the mess of the impact of Liberty	
		Village explosion of population on infrastructure	
149	Jan 09 2021 02:24 PM	and services	n/a
		Impact on green spaces, schools which are	
150	Jan 09 2021 01:17 PM	already above capacity and green spaces.	n/a
		Nothing over 5 stories. Stop in-fill of large homes	
151	Jan 09 2021 12:51 PM	and concentrate housing in 4 - 5 story buildings.	n/a

Respondents	Response Date	Yes. Please specify	Tags
152	Jan 09 2021 12:49 PM	Subway, school and hospital capacity. Need more public space, city programs, facilities, child care spaces to accommodate larger population.	n/a
153	Jan 09 2021 12:32 PM	Do NOT allow this. It would destroy the Danforth. I strongly oppose midrise development. We will leave the area and no longer spend time or money on the Danforth if this goes ahead.	n/a
154	Jan 09 2021 11:20 AM	Mid rise should also be considered on the residential streets but I know for rich homeowners that is out of the question. It is a shame all density has to be intensified only on Danforth, which eventually will be a sunless street because of it.	n/a
	Jan 09 2021 09:21 AM	The retail space in these mid-rise buildings should be attainable for small, independent businesses, as well as a few commercial grocers, etc.	n/a
156	Jan 09 2021 09:02 AM	limit # of mid rise buildings	n/a
157	Jan 09 2021 09:02 AM	Inclusionary zoning for affordable units.	n/a
	Jan 09 2021 04:24 AM	clarify "mid-rise" buildings (condos or much needed rental units)	n/a
·		Anthony Bourdain says of Toronto when he lands here, "It's an ugly city." It looks as though you are eager to make the Danforth look like downtown Toronto. After Covid do you seriously think we are going to need more office buildings. The ones we	
	Jan 09 2021 12:00 AM	have will go begging.	n/a
160	Jan 08 2021 11:25 PM	Childcare	n/a
161	Jan 08 2021 06:13 PM	Enough green space & parks to deal with the	n/a
	Jan 08 2021 05:15 PM	increase of people. access to affordable housing	n/a
		Main Street character & maximum sunlight/airflow should be achieved with step backs having	
	Jan 08 2021 12:03 PM	Affordable housing should be prioritized in midrise building developments. Green space, green transport (cycling, walking, TTC), and affordable housing should be the biggest priorities. I don't care about medium or large commercial businesses and I do not want new mid-rise buildings to become hubs for those sorts of businesses. The Danforth should be people-	n/a
164	Jan 08 2021 11:43 AM	focused.	n/a
165	Jan 08 2021 10:51 AM	Save the existing businesses FORCED to close in December while Walmart was allowed to stay open!	n/a

Respondents	Response Date	Yes. Please specify	Tags
		Why not allow for taller buildings? There are	
		several sites to the in section B and around Pape	
166	Jan 08 2021 10:34 AM	station	n/a
		Additional jobs and people are great. Improved	
		traffic flow (vehicles, cyclist, foot traffic and public	
		transit) would be great for the increase of	
167	Jan 08 2021 10:34 AM	population.	n/a
168	Jan 08 2021 09:17 AM	services need to be in place	n/a
169	Jan 07 2021 11:49 PM	It would be a shame not to see down the avenue	n/a
		Presumably green buildings with discrete services	
		(bin removal, receiving, etc.) that will not disrupt	
		the quality of life for those living in family-size	
170	Jan 07 2021 05:18 PM	housing nearby.	n/a
171	Jan 07 2021 11:59 AM	No 8-9 Storey buildings	n/a
		I DO NOT support increasing building height	
		along the Danforth. It would completely change	
		the more quaint character, create more shade for	
		patios and detract from the high street feel	
172	Jan 07 2021 10:31 AM	creating another urban jungle.	n/a
173	Jan 07 2021 09:57 AM	Ample parking for the additional people.	n/a
		Shadow impact on adjacent properties, wind	
		tunnel affect. But overall supportive of up to 8	
174	Jan 06 2021 08:46 PM	storeys on Danforth Ave	n/a
		effect on traffic/congestion; losing the heritage	
		'look' of the area; price gauging for rental space.	
175	Jan 06 2021 08:29 PM	There are so many empty storefronts as it is.	n/a
		There should be as it seems there are plans for -	
		more employment opportunities such as business	
		offices so that people can live and work in the	
		same area and eliminate the need for long auto	
		drives. This also keep people here during the	
		daytime and supports local restaurants during	
		lunch hours. It also provides 'eyes on the street'	
		and reduces the need for law enforcement to be	
176	Jan 06 2021 08:14 PM	necessary.	n/a
		mid-rise buildings will reduce the attractiveness	
		and potentially the use of patios and parks due to	
177	Jan 06 2021 05:59 PM	their shadows and walls	n/a
		9 stories seem too high. maybe 7 with that 5M	
178	Jan 06 2021 04:31 PM	setback from the street.	n/a
		Every developer who wants to build should have	
		to ensure they include community benefits as well	
179	Jan 06 2021 03:55 PM	like a little park on the property.	n/a
		This could impact the amount of people travelling	
		to and from the area; we'd need to increase	
		access to subways with more entrances and	
	Jan 06 2021 08:25 AM	provide more bus lines.	n/a

Respondents	Response Date	Yes. Please specify	Tags
	·	with danforth traffic already slowed up, increasing	
181	Jan 06 2021 01:29 AM	growth doesn't make any sense.	n/a
		Can you explain why more people and more jobs	
182	Jan 06 2021 12:28 AM	are beneficial for the area.	n/a
		But all these jobs would be temporary! And the	
		burden on the existing transit and streets would	
		be significant by adding thousands of new	
183	Jan 06 2021 12:04 AM	residents.	n/a
		I'm concerned about the influx of people to the	
		area. The traffic seems already busy within this	
		stretch. Adding this many jobs and people with the	
		existing lane reduction may create significant	
		congestion issues. There are also few larger	
		grocery stores on the Danforth aside from Sobey's	
		near Main and Danforth and a couple shoppers	
		drug mart. The nearest larger grocery stores are	
		in Leaside, Leslieville and Gerrard Square. None	
		of these are particularly easy to get to by transit	
184	Jan 05 2021 11:06 PM	creating more need for people to drive.	n/a
		Increase of noise with increased population,	
185	Jan 05 2021 10:14 PM	traffic, etc.	n/a
		affordable housing should be included in all new	
	Jan 05 2021 09:03 PM	developments.	n/a
187	Jan 05 2021 08:08 PM	concerned about transit managing higher density	n/a
		Diago the grouth in the suburbe. The density here	
		Place the growth in the suburbs. The density here	
		is in line with the feel you wish to enhance or preserve. You are destroying a good thing and	
100	Jan 05 2021 07:17 PM		n/o
100	Jan 05 2021 07.17 PW	eliminating the character that you wish to improve.  This development will kill the local feel and vibe of	n/a
190	Jan 05 2021 07:12 PM	the DANFORTH and Riverdale.	n/a
	Jan 05 2021 07:12 PM	Are these residential or commercial/mixed use?	n/a
130	3411 03 202 1 00.27 1 W	I'm fine with adding midrise - but to maintain it as	II/a
191	Jan 05 2021 06:05 PM	a mix with lowrise.	n/a
191	0411 00 2021 00:00 1 W	a mix with lowned.	11/4
		I think adding additional stories to buildings along	
		the Danforth is a great way to increase the	
192	Jan 05 2021 05:41 PM	streetlife and make local businesses more viable.	n/a
		6-7 stories feel more appropriate for the Danforth	
193	Jan 05 2021 05:24 PM	Ave Step back is a good option	n/a
		Once you put in these taller buildings, you will	
		reduce the hours of sunshine on the Danforth.	
		This will slowly destroy the retail sector. Just look	
		at the foot traffic patterns in cold months -	
194	Jan 05 2021 03:55 PM	everyone walks on the North side.	n/a
195	Jan 05 2021 03:55 PM	How to keep traffic moving	n/a
196	Jan 05 2021 03:26 PM	Tax revenue	n/a

Respondents	Response Date	Yes. Please specify	Tags
		As the major east-west route, the higher level of	
407	I 05 0004 00:00 DM	development is appropriate for Danforth but	
197	Jan 05 2021 03:26 PM	should be leveraged to provide a better built form.	n/a
		I'd like to know in what those jobs consist, outside	
		of construction jobs which are, by their very nature, time constrained. In what would 7200 -	
		11,600 permanent jobs consist as created by this	
100	Jan 05 2021 03:01 PM	sort of development?	n/a
130	Jan 03 2021 03.011 W	Any upzoning must preserve store widths and not	II/a
		result in loss of retail units. Otherwise, I do not	
199	Jan 05 2021 03:01 PM	care about the height too much.	n/a
	Jan 05 2021 02:16 PM	Where would the jobs be coming from?	n/a
200	0011 00 2021 02.10 1 W	Keeping the village main street feel of Greektown	11/4
201	Jan 05 2021 01:13 PM	by maintianing low rise buildings	n/a
		Dozens or hundreds of tenants will be evicted -	
		what protections exist to protect housing stock at	
202	Jan 05 2021 12:43 PM	the same pricepoints?	n/a
		Maintain an adequate number of affordable	
203	Jan 05 2021 12:10 PM	business units	n/a
		Height can be significantly higher at sites that do	
204	Jan 05 2021 12:09 PM	not create shadowing effect.	n/a
		in order to keep the character of this special	
		street, pls. stick with As-of-Right Zoning, If you go	
		to Mid-Rise, it will be a nightmare of traffic, biking	
		accidents and parking (plus noise and air	
205	Jan 05 2021 11:14 AM	pollution). Keep it small!	n/a
		Survey the people who live on or within one block	
		of the Danforth if they want current zoning or mid-	
200	1 05 0004 44 00 484	rise. Assess need for and allocation of apartments	,
206	Jan 05 2021 11:02 AM	versus condos which is a different kind of build.	n/a
		That's an intimidating image of "massing". Step-	
		back, perhaps even greater than 5 m, must be	
207	Jan 05 2021 10:52 AM	required in order to preserve the neighborhood character and walkability.	n/a
	Jan 05 2021 10:50 AM	No to mid rise!	n/a
200	0011 00 2021 10.00 AW	there is insufficient capacity to support more foot	11/ CI
209	Jan 05 2021 10:34 AM	traffic, public transit and vehicle density	n/a
	Jan 05 2021 10:04 AM	looks good	n/a
210	55 55 2521 15.0 T/ (W)	Your jobs numbers seem inflated. If they	
		represent construction, acknowledge those are	
		short-term. Please revisit the criteria in your jobs	
211	Jan 05 2021 10:01 AM	estimate formula.	n/a
	Jan 05 2021 09:33 AM	Mobility	n/a
		Residential space/character, traffic influx, noise	
213	Jan 05 2021 08:27 AM	issues	n/a

Respondents	Response Date	Yes. Please specify	Tags
		Cost ratio between development and jobs dollar	
		for dollar they should not be astronomically far	
214	Jan 05 2021 07:50 AM	apart	n/a
		Keep heritage or Danforth character street	
215	Jan 05 2021 01:14 AM	frontage on any new building.	n/a
		Honestly I don't believe there is sufficient benefit	
		to adding more mid-rise buildings and increasing	
216	Jan 04 2021 11:46 PM	density along the Danforth corridor.	n/a
217	Jan 04 2021 11:45 PM	do not want buildings of such height	n/a
218	Jan 04 2021 11:27 PM	Building should be not more then 5 storey	n/a
		If you allow mid-rise development, please ensure	
		design is important and in keeping with the	
219	Jan 04 2021 11:12 PM	neighbourhood	n/a
		Increased traffic due to more vehicles owned by	
		residents of the buildings. Concerns for space in	
220	Jan 04 2021 11:01 PM	local schools.	n/a
		I do not wish to see 8-9 storey buildings on	
221	Jan 04 2021 10:57 PM	Danforth.	n/a
		I do not support introducing mid rise building	
222	Jan 04 2021 10:52 PM	developments.	n/a
		Traffic considerations. Where does the influx of	
		traffic go- DVP? to the gardiner? Etc. The	
		roads/highways need to be able to accommodate	
223	Jan 04 2021 10:47 PM	the influx of potential vehicle traffic.	n/a
224	Jan 04 2021 10:35 PM	light access	n/a
		I'd like to see higher 9-11 floors 1-2 per block near	
225	Jan 04 2021 10:32 PM	subway stops.	n/a
		No high rise or mid rise building, the current	
226	Jan 04 2021 10:20 PM	zoning is good	n/a
227	Jan 04 2021 10:09 PM	too crowded	n/a
228	Jan 04 2021 10:07 PM	How many affordable housing units	n/a
229	Jan 04 2021 09:39 PM	it all sounds like too much development	n/a
		I'd like to see such developments include a clear	
		plan for resident parking, or to be clear that	
		residents can't have vehicles at all if there is none	
		and a focus on electric charging support where	
230	Jan 04 2021 09:30 PM	there is parking.	n/a
		Don't take away the big sky with buildings higher	.,
231	Jan 04 2021 08:39 PM	than the current 2-4 storey height.	n/a
231	5 5 . 252 i 66.00 i iii	The state of the s	=
232	Jan 04 2021 08:31 PM	This looks like gentrification at its finest - STOP IT	n/a
		Street and sidewalk traffic relative to sidewalks	
233	Jan 04 2021 08:24 PM		n/a
233	Jan 04 2021 08:24 PM	and lanes being reduced or narrowed.	n/a

Respondents	Response Date	Yes. Please specify	Tags
	·	The Danforth should be allowed to develop	
		buildings that have greater capacity for residential	
		units such as the building on Danforth and	
		Woodbine so that the buildings are significantly	
234	Jan 04 2021 08:09 PM	higher.	n/a
		can the public transit system accommodate this	
		growth? What would it mean for traffic, by car,	
235	Jan 04 2021 07:51 PM	bike lanes or foot traffic in the area?	n/a
		No mid-rise buildings! Terrible and destructive	
		idea - especially in this already depressed	
236	Jan 04 2021 07:50 PM	economy!	n/a
		I don't like the taller buildings as they do block out	
		the sun. And with one lane of traffic in each	
		direction instead of two, it will feel like a boxed in,	
237	Jan 04 2021 07:45 PM	narrow tunnel which is not inviting at all.	n/a
		parking - lots for ride shares ? So many people	
		have dogs in this neighbourhood. Is there space	
		for them? More access to the ravine network from	
238	Jan 04 2021 07:38 PM	this area.	n/a
		Please keep growth to a minimum. The area	
		already feels quite dense. Over the years the	
		traffic has increased dramatically. Also the lineups	
		in any store/business. If it gets too dense, it	
239	Jan 04 2021 07:38 PM	simply becomes unlivable.	n/a
		Vary height and density along Danforth. A mix of	
		low and mid rise with a tight limit on mid-rise to	,
240	Jan 04 2021 07:30 PM	maintain character of area	n/a
		Any buildings should be required to have reduced	,
241	Jan 04 2021 07:27 PM	carbon emissions, and green spaces in	n/a
0.40	I 04 0004 07:00 DM	Don't want these on the street. I don't agree with	
242	Jan 04 2021 07:26 PM	the concept of constant growth.	n/a
0.40	lan 04 2024 07:42 DM	No need for height limits. There could be high rise	2/2
	Jan 04 2021 07:13 PM	buildings around subway stations	n/a
244	Jan 04 2021 07:11 PM	Environmental impact, noise greater step back from street and corners with	n/a
		green space and other well designed public	
245	Jan 04 2021 06:59 PM	access features up front	n/a
	Jan 04 2021 06:46 PM	Not displacing existing small businesses.	n/a
240	UGIT UT ZUZ T UU.4U F IVI	Street fronts should remain low and additional	11/ CI
2/17	Jan 04 2021 06:45 PM	stories to building be set back off the street.	n/a
	Jan 04 2021 06:33 PM	Yes. TRAFFIC!	n/a
	Jan 04 2021 06:33 PM	Don't want high rises	n/a
	Jan 04 2021 06:26 PM	Affordable housing.	n/a
	Jan 04 2021 06:22 PM	Too big.	n/a
201	5 0 1 202 1 00:22 1 W	Please don't add these mid rise buildings - it will	.,, \
252	Jan 04 2021 06:16 PM	destroy the feel of the Danforth	n/a
202	54 5 : 252 : 55. 15 : W	accas, the look of the Balliotti	. ,, G

Respondents	Response Date	Yes. Please specify	Tags
253	Jan 04 2021 06:14 PM	Putting tall buildings on the south side will darken the street in winter and discourage pedestrian traffic and outdoor eating in spring and fall.	n/a
	Jan 04 2021 05:59 PM	Encouragement for unique small businesses.  More challenged financially	n/a
	Jan 04 2021 05:55 PM	When existing parts of the Danforth are underdeveloped, I prefer to see a plan that addresses the slow growth in these areas rather more condo developments, which 8-9 storeys would likely result in.	n/a
	Jan 04 2021 05:53 PM	Ensure that the over aesthetic of the Danforth is maintained. There is a 9 story building on the Danforth where I live and it creates lots of shadows. If many buildings are like this, it is important to include increased lightings	n/a
257	Jan 04 2021 05:50 PM	if you are to build up, do so only on the north side of the street so as to not block light coming into the avenue from the south	n/a
258	Jan 04 2021 05:50 PM	Love the Mid rise option!	n/a
259	Jan 04 2021 05:50 PM	Costs to live and work. Do not want to see this area price out the majority of residents and businesses.  I don't think highrises should be on the Danforth -	n/a
260	Jan 04 2021 05:46 PM	3 to 4 storey is enough	n/a
	Jan 04 2021 05:41 PM	why do we have to encourage so much growth? I believe that such growth will destroy the uniqueness and livability of this area. You need look no further than Main and Danforth to see what ugliness looks like. Why can't we do "gentle densification" with 4-5 stories? Also your diagram does not suggest storefronts on the bottom. This should be an absolute requirement for such new developments. I am also concerned about the additional traffic such developments will create. The Danforth is already a very busy street and congested with traffic jams at certain times of the day. Such huge developments will only intensify this traffic. h	n/a
	Jan 04 2021 05:41 PM	Impact on traffic, or public transport	n/a
263	Jan 04 2021 05:36 PM	Keep lower level in character with existing buildings. Height above is too high. Would ruin flavor of the neighbourhoid. Need architecture guidelines. For example, new building on southwest corner of Danforth and Logan is one everyone likes	n/a
		- · · · <b>,</b> · · · · · · · · · · · · · · · · · · ·	

Respondents	Response Date	Yes. Please specify	Tags
		Environmental sustainability - i.e. carbon budget	
264	Jan 04 2021 05:36 PM	limits	n/a
		Walking spaces need to accommodate increased	
		volume of people. Sidewalks on Danforth are	
265	Jan 04 2021 05:35 PM	already congested.	n/a
		Too tall for the area. I do not want the east to look	
266	Jan 04 2021 05:35 PM	like the west end.	n/a
		I'm offended you take us for such fools. The	
		height increases will result in residential	
		opportunities. There will be little to no jobs	
		created. This is a ploy to assist developers-	
267	Jan 04 2021 05:35 PM	everyone knows this.	n/a
		Consider that a large segment of the population is	
		leaving the area in light of the new remote work	
		paradigm resulting from Covid lockdowns as well	
		as the affordability gap that has seen the middle	
268	Jan 04 2021 05:35 PM	class shrink from a majority to a minority.	n/a
		More stepping back of building floors from the	
		street to preserve the pedestrian scale of the	
		streetscape. More tree planting in the streetscape	
269	Jan 04 2021 05:32 PM	to reduce the scale of the larger future buildings	n/a
		It seems to me that what is proposed would	
		destroy the character of the street. Because you	
		show just one building, but it wouldn't be just one	
		building, soon all buildings would be that high,	,
270	Jan 04 2021 05:26 PM	cutting off the sunlight.	n/a
		what corporate model of growth are you	
074	L 04 0004 05 04 DM	assuming? Where's sustainability in this	
	Jan 04 2021 05:24 PM	planning???	n/a
212	Jan 04 2021 05:24 PM	Infrastructure keeping pace with density	n/a
		Do we have sufficient transit for these increases?	
979	Jan 04 2021 05:24 PM	Will this large building ruin the neighbourhood feel	n/a
	Jan 04 2021 05:24 PM	and quality? Concern about loss of natural light	n/a
214	Jan 04 2021 05.16 F W	I don't know what makes a street work vs not	II/a
		work, but many of the streetscapes in Toronto	
		where the development is higher is very bad for	
275	Jan 04 2021 05:16 PM	street life. Street life is essential for the Danforth.	n/a
213	Jan 04 2021 00.10 F M	If buildings go to 8-9stories they should have	11/4
		commercial space on ground level of be setback	
276	Jan 04 2021 05:14 PM	further from the sidewalk.	n/a
210	OGIT OT 2021 OO. 14 1 IVI	There needs to be sufficient infrastructure for	11/4
277	Jan 04 2021 05:08 PM	more people (schools, transit, childcare)	n/a
	Jan 04 2021 05:04 PM	Managing neighbourhood traffic	n/a
270	0411 07 2021 00.04 1 W	Internating heighbourhood traffic	11/4

Respondents	Response Date	Yes. Please specify	Tags
		Do not allow more that 4 storey's high. We are	
		congested as it is. Let this be a destination, not a	
		residence. People can fill all of those condo's	
		build downtown and create a life down town again.	
		We don't want any more people here in our	
279	Jan 04 2021 05:03 PM	neighbourhood.	n/a
		against going higher than current permissions, will	
		change the street too much no matter what you	
280	Jan 04 2021 05:00 PM	do at ground level	n/a
		Larger #s also means more green space needed,	
		more transit, more amenities, and more to	
281	Jan 04 2021 04:58 PM	consider for future pandemics.	n/a
		where are these people going to park? Can the	
		schools handle this influx? The current small	
		grocery stores cannot handle a large influx.	
		There's a need for at least one supermarket	
282	Jan 04 2021 04:57 PM	between Pape and Coxwell.	n/a
		The City is far to eager to build density without	
		providing transit. The city is incapable of making	
283	Jan 04 2021 04:56 PM	big ticket transit commitments	n/a
		I'd like to hear what is being considered with	
284	Jan 04 2021 04:54 PM	regards to night life & entertainment?	n/a
		Don't build any mid rise buildings on this area.	
		There are enough people here and it wouldn't	
285	Jan 04 2021 04:48 PM	make any more jobs. No to mid rise condos.	n/a
		Sorry, mid-rise buoldings ruin neighbourhoods	
		and sidewalk life. Step backs need to be placed	
		from the 2nd floor upwards, not way up where you	
		can't see them on the sidewalk. Your model is	
286	Jan 04 2021 04:45 PM	exactly the wrong approach	n/a
		Before you build up, make sure you have the	,
287	Jan 04 2021 04:44 PM	capability to support vehicle and foot traffic.	n/a
000	Inn 04 0004 04:40 DM	Generous Setbacks on upper floors above 4th	-1-
288	Jan 04 2021 04:42 PM	floor	n/a
000	lon 04 2024 04:44 DM	Traffic congestion and parking for this area if we	n/c
289	Jan 04 2021 04:41 PM	increase growyh	n/a
		Buildings that go beyond the traditional mid-rise form should be permitted at intersections of	
		form should be permitted at intersections of subway stops, especially given the future Ontario	
200	Jan 04 2021 04:38 PM	Line	n/a
290	Jan 04 2021 04.30 FIVI	Five-story max on north side of Danforth, lower on	11/a
201	Jan 04 2021 04:37 PM	south side	n/a
	Jan 04 2021 04:34 PM	Growth does not equal quality of life.	n/a
232	JAN 07 202   07.07   W	My main concern is pedestrian space, as the	11/4
293	Jan 04 2021 04:32 PM	sidewalks already seem well used.	n/a
233	CALL OT LOCAL OT. OC 1 IVI	Affordable housing, diverse mix of unit types and	71, U
		sizes for families (not just pricey one bedroom	
294	Jan 04 2021 04:32 PM	units)	n/a
237	JAH OH ZOZ I OH.OZ I WI	unito)	11/ G

Respondents	Response Date	Yes. Please specify	Tags
295	Jan 04 2021 04:30 PM	These mid-rise buildings tend to indicate further gentrification that allow landlords to increase rent, and kill small businesses, which are the backbone and build the character of the street.	n/a
	Jan 04 2021 04:27 PM	8-9 stories is not feasible, go higher and include affordable housing opportunities and or alternate housing typologies, NO more shoeboxes. Don't be afraid to demand better more creative options. what about LIVE WORK?	n/a
		The only way to support the restaurants will be in	
297	Jan 04 2021 04:26 PM	mixed use.  Vehicles that bring goods to larger developments	n/a
200	Jan 04 2021 04:25 PM	can cause noise and congestion on neighbourhood streets a problem on Bellefair in the Beaches when the Shoppers and LCBO went	n/a
290	Jan 04 2021 04.23 FW	Make sure that the residential houses do not	II/a
	Jan 04 2021 04:24 PM	transform themselves to business places	n/a
300	Jan 04 2021 04:23 PM	Keep zoning to maximum 5 stories  Can you please clarify how many years you are	n/a
301	Jan 04 2021 04:22 PM	assuming the build out of these development scenarios? the statement "A mid-rise building type of development could generate approximately 4,000 to 8,000 people and 7,200 to 11,600 jobs." is not correct - one development can provide 10 jobs (retail) and say 100 people how many development sites does your proejction assume and over how many years. What sites are included and do you consider sites that are "hertiage" and thus more difficul/not able to be redeveloped?	n/a
302	Jan 04 2021 04:21 PM	Setback at podium level to encourage articulation of storefronts.	n/a
303	Jan 04 2021 04:21 PM	Lots more underground parking and eliminate street parking	n/a
304	Jan 04 2021 04:21 PM	Accessibility must be implemented	n/a
305	Jan 04 2021 04:17 PM	I have significant concern that new developments will destroy the character of the strip. New developments typically have a poor relationship to the sidewalk, and the large square footage of new condos is conducive to big box stores that can afford large square footage, not "mom and pop" or independent retailers. There are also legitimate concerns about parking and shadows over adjacent residential areas.	n/a

Respondents	Response Date	Yes. Please specify	Tags
		One lane of traffic but you want to add more	
		people to the area? How will the area facilitate	
		these people getting to and from it? The city has	
306	Jan 04 2021 04:07 PM	to admit that people drive in this city.	n/a
		Gentrification is lame. You are driving the poor out	
307	Jan 04 2021 03:46 PM	of the City.	n/a
		Facilitate lower per unit parking requirements to	
308	Jan 04 2021 03:26 PM	promote public transit use.	n/a
		if most developments are condos, how will you	
309	Jan 04 2021 03:23 PM	achieve 11,600 jobs?	n/a
		Guidelines for exterior design that maintain	
		avenue character. Monotonous, cookie-cutter	
		designs are markers of commercial gentrification	
		that harm community pride and ultimately depress	
310	Jan 04 2021 03:21 PM	neighbourhood desirability.	n/a
		Ensure affordable housing is a part of every new	
311	Jan 04 2021 02:58 PM	build	n/a
312	Jan 04 2021 02:08 PM	TTC access and service levels	n/a
		They should be spaced out as much as possible	
		to preserve character. A strip full of these mid rise	
		buildings would be an eye sore and out of place	
		on the danforth. The lower level should be	
313	Jan 04 2021 01:12 PM	dedicated to small businesses and retail.	n/a
		What kinds of jobs are being created, whether the	
		people that are working them live locally or are	
		being pushed further out of the niegbourhood by	
314	Jan 04 2021 12:28 PM	rising rents	n/a
		We live very close to the Danforth. Building height	
		and stepbacks are important so that	
		neighbourhood houses are not in shadow in	
315	Jan 04 2021 11:14 AM	winter months.	n/a
		The shift to allow for mid-rise 8-9 storey buildings	
		would be a *modest* transformation and long	
		overdue. The Danforth *should* permit mid-rise	
		and higher (esp at intersections with major and	
040	lan 04 0004 44 04 484	anticipated mass-transit hubs, like Pape &	-1-
316	Jan 04 2021 11:04 AM	Danforth).	n/a
		Still need to consider impact on existing	
		residential buildings. Houses are very close to the	
		avenue. Also, transit should be able to	
047	lon 04 2024 40.54 AM	accommodate growth in population. Not sure that	nla
	Jan 04 2021 10:54 AM	is the case.	n/a n/a
318	Jan 04 2021 10:01 AM	Housing, we really need more family housing.	II/a
240	Jan 04 2021 08:46 AM	Any new building needs to have retail/restaurant	n/a
319	Jan 04 2021 00.40 AN	opportunities at the street level.	11/a
220	Jan 04 2021 08:20 AM	Lane developments - beautification, 2nd-storeys	n/a
320	Jan 04 202 1 00.20 AN	on garages, etc.	11/a

Respondents	Response Date	Yes. Please specify	Tags
		Encourage non-car transport by converting car	
		parking into park space or active transit	
321	Jan 04 2021 07:17 AM	infrastructure.	n/a
		Just concerned about already packed transit and	
322	Jan 04 2021 12:17 AM	already limited parking.	n/a
		I'm please to see that gathering demographic data	
		is a key component of this study because i think	
		the continued growth in this area will also lead to	
		an increase in children. And at this time, there is	
		insufficient daycare to meet the needs (I realize	
		this is a city-wide issue but just thought I should	
		bring it up). This area attracts a lot of young	
		families and is for the most part very family-	
		friendly with the exception of there not being	
		enough licensed childcare spaces for even the	
323	Jan 03 2021 09:55 PM	current demographic.	n/a
		Affordable housing criteria need to be introduced	
		along with maintaining space for small	
324	Jan 03 2021 09:50 PM	independent retail	n/a
		Does the rendering of the mid-rise building comply	
		with the mid rise guidelines? Should there be a	
		rear angular plane? How do these buildings look if	
		there were developments side by side? Can units	
325	Jan 03 2021 09:44 PM	be laid out with only N and S windows?	n/a
		Why not low rise buildings to mitigate shocks to	,
	Jan 03 2021 09:43 PM	neighbourhood?	n/a
327	Jan 03 2021 09:39 PM	No residents should be allowed to use bicycle.	n/a
		The subway in non pandemic times is jammed,	
000	I 02 2024 00:25 DM	more people, more congestions. The bike lanes	
328	Jan 03 2021 09:25 PM	are helping.	n/a
		PLEASE incentivize more sophisticated building	
		design & materials. Something closer to European avenues - everything in Toronto is made of cheap	
		glass + aluminum spandrel with uninspired	
320	Jan 03 2021 09:19 PM	architecture.	n/a
329	Jan 05 2021 09.19 Fivi	architecture.	II/a
		The City should track the amount (area) of ground	
		floor retail or commercial space, and the amount	
		of above grade GFA possible in each scenario.	
		The City should track the possible incremental	
		property taxes from the potential development, as	
		incremental development can support improved	
330	Jan 03 2021 08:48 PM	amenities and affordable housing.	n/a
		Yes I oppose any rezoning to allow for more	
331	Jan 03 2021 08:28 PM	density or more stories	n/a
	Jan 03 2021 08:24 PM	This building is too large for the area.	n/a
333	Jan 03 2021 08:12 PM	leave it as it is	n/a

Respondents	Response Date	Yes. Please specify	Tags
	·	Please consider focusing growth around the	
		future Ontario Line-Line 2 interchange station at	
334	Jan 03 2021 08:03 PM	Pape	n/a
		Your estimates are not based on all the	
		restaurants and stores closing due to covid. You	
335	Jan 03 2021 08:01 PM	can not predict how many will return.	n/a
336	Jan 03 2021 07:57 PM	More Height and more density please	n/a
337	Jan 03 2021 07:48 PM	Traffic impact with such growth	n/a
338	Jan 03 2021 07:30 PM	Parking will be an issue especially on side streets.	n/a
		Utility capacities. Parking capacities. Adequate	
	Jan 03 2021 07:13 PM	schools/parks/public space for new residents.	n/a
340	Jan 03 2021 07:01 PM	Change in neighborhood character	n/a
341	Jan 03 2021 03:49 PM	I would like the study to consider how the retail shop rents might change if there were larger buildings renting out retail space at ground level. Concerned that large buildings/developers will charge large rents, which will change the character of the shops along the Danforth at ground level. For example, small shops like the used book/music store Circus Books at Danforth and Jones would likely no longer be able to pay high rents and have to close - but these are the very stores that make our neighbourhood distinct and special, as opposed to larger chain stores. Density is a concern, and parking this would	n/a
		cause even more major parking concerns on streets nearby Danforth which is a major current	
342	Jan 03 2021 01:37 PM	issue	n/a
0.40	lon 02 2024 44:05 AA4	Less soulless condos/walk-ups like you're seeing	2/2
343	Jan 03 2021 11:05 AM	going up east of Donlands.	n/a
344	Jan 03 2021 10:37 AM	Concerns re: new builds are that they're ugly (generic, functional design) and street-level unfriendly (usually tenanted by corporate franchises).	n/a
		Are the projected new jobs low wage / part time /	
345	Jan 03 2021 09:43 AM	precarious or living wage / full time / stable?	n/a
		How can density be increased on the adjacent	
346	Jan 03 2021 09:16 AM	residential streets within steps of the Danforth?	n/a
		more people means more cars and there are now	
347	Jan 03 2021 06:22 AM	fewer places to park.	n/a

Respondents	Response Date	Yes. Please specify	Tags
240	lon 02 2021 12:06 AM	Does the Danforth really need this much new density? I cant be called a NIMBy because I live all the way on the other side of the city. Im all for replacing characterless buildings and parking lots, but the Danforth doesn't really need to be changed. There are neighborhoods in the city that need density to help their mainstreet more than the Danforth.	n/a
	Jan 03 2021 12:06 AM Jan 02 2021 11:20 PM	Affordable housing units	n/a n/a
		I think some special attention should be paid to Danforth and Pape given the plans for the Ontario Line, to thoughtfully define what that area will look	
	Jan 02 2021 10:53 PM Jan 02 2021 10:50 PM	like Do not overwhelm the area and its small businesses in the pursuit of growth for growth's sake.	n/a n/a
	Jan 02 2021 10:38 PM	density of traffic and future movement of people	n/a
	Jan 02 2021 10:38 PM	We'll need better subways and stations.	n/a
	Jan 02 2021 10:11 PM	Traffic consider the fact this will add kore congestion if it remains the way the streets are now	n/a
255	Jan 02 2021 10:01 PM	While I understand the importance of densifying the area, we should be mindful of the individuals who are being displaced from residential units in buildings being torn down and rebuilt. Many people in this city are long term residents of rent controlled apartments and would suffer from being evicted to have their two storey mixed use residential/commercial home replaced with 4/5 storey LCBO with condos on top.	n/a
	Jan 02 2021 10:01 PM	Property tax values on existing commercial buildings must NOT be based on future development!!!	n/a
	Jan 02 2021 08:17 PM	That type of population growth could overwhelm the streets, so let's lock down cycle paths and wider sidewalks so that people can safely enjoy not driving everywhere.	n/a
358	Jan 02 2021 08:12 PM	Given current rate of vacancies, where are these new businesses and jobs going to come from? No point in creating more spaces that will be empty	n/a
	Jan 02 2021 07:48 PM Jan 02 2021 07:10 PM	No high rises. No big box warehouse style stores.  It wrecks the character of the area.  More staggering between higher structures	n/a n/a
	Jan 02 2021 03:38 PM	I don't buy these results. Is this all going to be commercial real estate?	n/a

Respondents	Response Date	Yes. Please specify	Tags
		bigger buildings prevent the sun from shining on	
		the danforth, which retracts from its beauty. Also	
		concerns about rental prices increasing due to	
		gentrification caused by these new builds, pushing	
		existing residents out of our beautiful	
362	Jan 02 2021 03:11 PM	neighbourhood	n/a
		How the addition of these large buildings and	
		subsequent increasing rents will effect current	
	Jan 02 2021 03:09 PM	tenants	n/a
	Jan 02 2021 11:41 AM	More lowrise	n/a
365	Jan 02 2021 11:17 AM	Set back should start on lower on the floors	n/a
		As long as small, local businesses are not	
		negatively impacted by chain stores or the need	
	Jan 02 2021 10:48 AM	for real estate	n/a
367	Jan 02 2021 10:28 AM	No bike lanes	n/a
		Buildings need to fit in with the others. Particularly	
		height. They should cast a large shadow and	
368	Jan 01 2021 11:57 PM	prevent sun.	n/a
		Definitely support the mid-higher rise on the	
		danforth. Reserve the Ground to 3rd floors for	
		businesses and the levels above that for rental	
	Jan 01 2021 11:06 PM	apartments	n/a
370	Jan 01 2021 06:51 PM	Ttc considerations! System is overwhelmed.	n/a
371	Jan 01 2021 03:41 PM	school occupancy considerations as well as traffic	n/a
		1	
		Keep the buildings low - no higher than the big	
		church. Do not try to add height to every building.	
		Some should be low so we don't feel	
		claustrophobic and still get some. I also love	
		seeing stones on buildings that say "1927" - it's	
372	Jan 01 2021 03:23 PM	really cool to see old/original buildings repurposed.	n/a
		Less density is better so stop building more. You	
		don't need more people to get more taxes in, stop	
373	Jan 01 2021 01:27 PM	this stupidity.	n/a
374	Jan 01 2021 12:08 PM	hold the hieght levels to 4 floors and less	n/a
375	Jan 01 2021 11:55 AM	Improved parking on back streets.	n/a
		increasing density is a good idea, but would	
		appreciate investment in building architecture that	
		is interesting - not just the usual Toronto boring	
376	Jan 01 2021 11:50 AM	glass cube buildings.	n/a
		Can current transit support the increase in	
		ridership? Can current urban planning support	
		demand for more personal parking spaces and/or	
		traffic on the single lane avenue if transit is not	
		capable of supporting/successfully diverting that	
377	Jan 01 2021 08:48 AM	traffic?	n/a

Respondents Response Date	Yes. Please specify	Tags
	To support small businesses vs allowing big	
	corporate chains to take over, the rent needs to	
	be controlled for commercial tenants. We have	
	lived here four 20 years and have seen landlords	
	lose great tenants because the rents are too high	
	only to have the unit sit vacant and then	
<b>378</b> Dec 31 2020 06:37 PM	vandalized with graffiti	n/a
<b>379</b> Dec 31 2020 05:13 PM	4-6 stories would be more appropriate	n/a
	New building should contain affordable housing,	
	apartment rentals as well as condo purchase	
	options. Buildings should have facades that match	
<b>380</b> Dec 31 2020 04:45 PM	the existing make up of the Danforth.	n/a
	This makes total sense to me, and should	
	maximized along this key avenue. With a subway	
	running right below, it makes sense that density	
	should be increased as much as possible along	
<b>381</b> Dec 31 2020 03:28 PM	the Danforth.	n/a
	growth is good. howver mid-rise buildings will	
<b>382</b> Dec 31 2020 02:36 PM	irreparably change the streetscape.	n/a
	Impact on existing infrastructure such as water	
<b>383</b> Dec 31 2020 01:00 PM	and sewers	n/a
	This is a lot of people to move into a	
	neighbourhood whose transportation is already	
	bursting. I frequently have to wait for two	
	subways to pass during weekday rush hour in	
	order to get to work, and, frankly, Broadview	
	subway station is currently anxiety-inducing. Are	
	you going to build a second subway line? The	
<b>384</b> Dec 31 2020 12:00 PM	system is overloaded.	n/a
	how it's going to affect the community. There's a	
	level when community decreases with too many	
<b>385</b> Dec 31 2020 11:23 AM	people crammed in	n/a
	Sun and feel of openness - no wind tunnels or	
<b>386</b> Dec 31 2020 10:17 AM	canyons	n/a
<b>387</b> Dec 31 2020 09:01 AM	no high rise buildings!	n/a
	Any new development should maintain the	
<b>388</b> Dec 30 2020 08:31 PM	historical integrity of the street	n/a
	Should be mixed use bldgs e.g. retail and/or	
	commercial at street level, commercial and/or	
	residential at the 2nd level and only residential	
	above the 2nd level. Appropriate institutional	
	uses (e.g. schools, libraries) would be an	
<b>389</b> Dec 30 2020 06:35 PM	exception for the lower floors.	n/a
	· ·	
	building of new dvlp should be kept to a max of 4	
<b>390</b> Dec 30 2020 05:40 PM	stories	n/a
<b>390</b> Dec 30 2020 05:40 PM <b>391</b> Dec 30 2020 05:39 PM	· · · · · · · · · · · · · · · · · · ·	n/a n/a

Respondents	Response Date	Yes. Please specify	Tags
		that would change, for the worse, the character of	
		the street. what about instead increasing the	
		intensity to 4 stories and then have this extend	
	Dec 30 2020 04:19 PM	further off Danforth to 1 block back.	n/a
394	Dec 30 2020 03:29 PM	Infrastructure for increased people and use	n/a
305	Dec 30 2020 02:39 PM	Over crowding and for sidewalks and roads as well as lack of parking.	n/a
333	Dec 30 2020 02.33 1 W	l'm not against density but it is really important to	II/a
		maintain the character of a human-scale area.	
		Mid-rises are less nice to walk by. See also Jan	
		Gehl's work or Mikael Colville Andersen (TVO)	
396	Dec 30 2020 02:33 PM	and Brent Toderian's work.	n/a
		The TTC is already overcrowded during rush	
	D 00 0000 00 00 D14	hour. Without a good relief line, this will make it	,
397	Dec 30 2020 02:09 PM	Worse.	n/a
200	Dec 30 2020 01:33 PM	8 stories on the south side will kill the street's	nlo
390	DEC 30 2020 01.33 PIVI	access to daytime sun. This is a vibe killer.  Opposed to mid-rise building heights along	n/a
		Danforth. Maintain 3 - 4 stories to ensure a sense	
399	Dec 30 2020 12:18 PM	of neighbourhood.	n/a
		AFFORDABLE HOUSING, AFFORDABLE	
		HOUSING, AFFORDABLE HOUSING. Every	
		single residential unit needs to be deeply	
		affordable and amenable for all types of families	
400	Dec 30 2020 11:03 AM	and households.	n/a
		For new developments, inset commercial	
		properties at street level to allow for outdoor areas	
		(patio/market) that are protected by overhang	
		from second floor. This will allow for unobstructed	
		pedestrian traffic and possibly increase width of	
401	Dec 30 2020 09:32 AM	cycle path to allow bicycle passing.	n/a
402	Dec 29 2020 10:50 PM	Trees. And look after them.	n/a
		On street parking to be able to get to retail	
		spaces. No point in making any changes that	
		dissuade people from wanting to come down to the Danforth. Something that all my friends and	
403	Dec 29 2020 10:02 PM	relatives complain about all the time!	n/a
400	200 20 2020 10.02 1 101	don't destroy old character buildings. Use set	, ,, u
404	Dec 29 2020 04:59 PM	backs to not make taller buildings too imposing.	n/a
		make sure no balconies over street - people could	
405	Dec 29 2020 03:56 PM	throw chairs on pedestrians!	n/a
		If this plan proceeds, with more people in rental	
		apartments or condos along Danforth, we need a	
		growth in green outdoor space. This is where we	
406	Dec 29 2020 01:46 PM	live, outside. So new small parks and courtyards where people can gather.	n/a
400	DEC 23 2020 01.40 FIVI	where people can gainer.	11/a

Respondents	Response Date	Yes. Please specify	Tags
		The cost of not allowing more density; this is all way too unambitious if Planning is going to continue to protect the Yellow Belt above all other	
	Dec 29 2020 12:06 PM	considerations.	n/a
408	Dec 29 2020 10:55 AM	Transit load on Line 2. Parking and traffic.	n/a
		The area will need more bike stations & amenities	
	Dec 29 2020 10:38 AM	to encourage mix modal transportation	n/a
	Dec 29 2020 10:09 AM	Affordable housing as a rule not exception	n/a
411	Dec 29 2020 10:05 AM	Access to greenspace	n/a
412	Dec 29 2020 09:35 AM	higher buildings on the south side of the street will make the street darker and it may loose some of its attraction	n/a
	Dec 29 2020 09:28 AM	too many tall, tall condos on Broadview/ should boost access to the Don Valley ravine. It's hard to get to, and hidden	n/a
414	Dec 29 2020 09:25 AM	More density needed near subway stations	n/a
<i>4</i> 15	Dec 28 2020 12:48 PM	Want to see housing density increase but not personal vehicle density. There should not be parking spaces added.	n/a
413	DOO 20 2020 12.70 1 W	Whether or how the existing infrastructure	11/4
		(utilities, transit, etc.) can support the increased	
416	Dec 27 2020 12:28 PM	density	n/a
417	Dec 27 2020 12:05 PM	My understanding is that many of these buildings will not have a lot of parking ie to encourage transit/cycling etc but this may backfire as condo residents will park on sidestreets or on Danforth so taking up spots for existing residents / shoppers.	n/a
		leisure and green space to accomadate the nearly tripling of local residents and businesses as well	11/4
418	Dec 26 2020 11:19 AM	as increased foot traffic.	n/a
419	Dec 24 2020 03:06 PM	re current zoning permissions and mid rise options, I think part of the potential impact is not just the height of these building buts also how many of these types of buildings are allowed per block or per study area. The occasional one might not negatively impact character of neighbourhood. If they are too numerous it could have a negative impact on the character of area.	n/a
		Please stick to the 4 to 5 storey buildings. It's a	
420	Dec 24 2020 12:46 PM	good scale for the street yet still allows density.	n/a
421	Dec 22 2020 10:06 AM	That the retail spaces are not completely overtaken by big/chain businesses like Shoppers Drug Mart	n/a
422	Dec 21 2020 04:14 PM	Yes. Our transit system and our neighbourbood cannot support this many people. It is not a downtown neighbourhood.	n/a

Respondents	Response Date	Yes. Please specify	Tags
		more people means a larger variety of retail offers	
423	Dec 21 2020 10:45 AM	to people	n/a
		Potential gentrification that could drive up costs,	
		cater to relatively more affluent demographic while	
40.4	D 40 0000 40 40 DM	discouraging affordable housing, increasing daily	/ -
424	Dec 19 2020 10:16 PM	living costs  Danforth is a community where people live	n/a
		trying to turn it into a Queen West or King St. with	
		taller buildings could fundamentally alter the	
		history and community bonds that exist here.	
		Retaining its localized character should be a	
425	Dec 19 2020 02:43 PM	consideration embedded into all decisions.	n/a
426	Dec 19 2020 09:43 AM	Please include community space/opportunities	n/a
		Impacts on traffic and the ability of the area to	
407	D 40 0000 05 07 DM	handle increased traffic as in overflow on	,
427	Dec 18 2020 05:07 PM	surrounding streets  Transitions systematic. The suburguing tag moderate	n/a
428	Dec 18 2020 02:52 PM	Transit improvements. The subway is too packed (pre COVID) during rush hour	n/a
420	Dec 10 2020 02.32 FW	I'm all for more people and density, but not at the	II/a
		loss of the retail/restaurant character of the	
		neighbourhood. Danforth is a 'destination' and I	
		fear that a bunch of new condo buildings will lead	
429	Dec 17 2020 10:09 PM	to a loss of street-level activity.	n/a
		I'm against approving mid-rise buildings in most of	
420	Dec 17 2020 09:08 PM	Danforth. It could block light and wind flow. Could	n/a
430	Dec 17 2020 09.00 FW	create a wall. 9 stories is too high for Danforth  Amount of light the street gets. Any taller	II/a
431	Dec 17 2020 08:01 PM	buildings should be on north side of street.	n/a
		Light is important. To be mindful of blocking light	
432	Dec 17 2020 06:56 PM	to other areas.	n/a
		If this growth is for residents, I am concerned that	
		parking will be a bigger issue in this area. Green	
		space in this area is also inadequate for people	
422	Dog 17 2020 06:51 DM	already living there. How would this be addressed? Schools in this area are also full.	nlo
433	Dec 17 2020 06:51 PM	If we up-zone and increase property value, we	n/a
		need to capture that value and direct it into	
		affordable housing and affordable retil space	
434	Dec 16 2020 08:48 PM	(e.g., artscape but for non-profit retailers)	n/a
		Is 8 plus stories the most climate resilient building	
		structure? Could six stories, that operate as walk	
10 =	D - 45 0000 00 50 DM	ups in addition to having elevators, be a more	/ -
435	Dec 15 2020 09:59 PM	sustainable way to achieve density?	n/a
126	Dec 15 2020 02:17 PM	no buildings that overwhelm surrounding neighbourhoods and/or adjacent buildings	n/a
430	Dec 13 2020 02.17 PIVI	neighbourhoods and/or adjacent buildings	11/d

Respondents	Response Date	Yes. Please specify	Tags
	·	Danforth is a crowded place, why are we trying to	
437	Dec 14 2020 07:29 PM	fit more people there?	n/a
		Can the current transit system accommodate that	
		much growth? I don't think soit's crowded as it	
		is. This type of density should not be considered	
		until the Downtown Relief Line is complete or well	
	Dec 14 2020 11:58 AM	underway.	n/a
439	Dec 13 2020 09:39 PM	People may live in basements.	n/a
		Density is needed but ensuring that small	
		business, restaurants and retail take priority over	
		large chains is essential. Ground floor retail space	
	Dec 13 2020 09:39 PM	should be affordable and not too large.	n/a
441	Dec 13 2020 07:48 PM	I strong dislike highrise buildings & condos	n/a
		Don't let it become the high rise neighborhood of	.
442	Dec 13 2020 04:18 PM	Younge and Eglinton	n/a
		Adequate water and sewage infrastructure.	
	_	Parking issues. Delivery/moving trucks blocking	,
443	Dec 13 2020 03:58 PM	traffic.	n/a
		Be more flexible on height & density. The Dan is	
		served by the subway and should be able to	
444	D = 40 0000 04 50 DM	accommodate more intensive residential and	
444	Dec 13 2020 01:58 PM	officie /commercail floor area.	n/a
AAE	Dec 13 2020 12:24 PM	We need more housing. Go for higher density,	n/a
440	Dec 13 2020 12.24 PW	especially on what's already a key transit line.  These buildings change the look and character of	II/a
		the street. Often do not have enough retail space	
		under them and create a wind tunnel and unsafe	
446	Dec 13 2020 10:27 AM	feeling when walking by them.	n/a
440	DOG 10 2020 10.21 7 (W)	Be aware of impact of mid rise buildings on traffic	II/ G
		patterns, sun/shade on the danforth and	
		businesses (especially restaurants and outdoor	
447	Dec 13 2020 10:08 AM	patios), and gentrification.	n/a
		safety in the neighbourhood. Concerned with	.,
448	Dec 13 2020 03:48 AM	increses in crime rates.	n/a
		Public transportation. Our system can't handle	
449	Dec 12 2020 09:51 PM	that kind of growth. Neither can schools.	n/a
		No mega projects. Even mid-rise will degrade the	
450	Dec 12 2020 09:25 PM	area.	n/a
		Dan forth Avenue is still missing much greenery	
451	Dec 12 2020 04:48 PM	and artwork	n/a

Respondents	Response Date	Yes. Please specify	Tags
		These can be okay, so long as they arn't merely a stepping stone to an ugly highrise. they need to be spaced strategicly, and carefully designed so they don't push and shove small businesses out. Typically, these little businesses cannot afford the rent. so all the owrkwork put into the changes ends up by defeating it. Also we now know, from Jane Jacobs work that having people live in a shopping zone close to the ground is your best defence against local crime as they visually patrol the neighbourhood. they can provide places that can serve the community in a meaningful way and provide space back a bit from the street as a	
452	Dec 12 2020 04:07 PM	refuge from the noise and bustle while still being safe depending on design.	n/a
	Dec 12 2020 02:48 PM	I like the midrise option, but it would need to be paired with increased social, TTC and active transportation infrastructure	n/a
454	Dec 12 2020 01:50 PM	Limit high of buildings to 5 stories	n/a
455	Dec 12 2020 01:04 PM	This building, like all the other condos in toronto will destroy the neighborhood. These new condo developments are a virus in our city and are eroding it's character.	n/a
456	Dec 12 2020 12:54 PM	Density	n/a
457	Dec 12 2020 12:18 PM	The restriction of development to lots facing Danforth limits the nature of new residential development. The study area should be extended to the subway ROW to permit more imaginative mixed use development.	n/a
		We need to have a really good reason for growth, not simply growth for growth's sake. Bigger is not necessarily better. However, diverse options for a range of incomes and populations could be a strenght. How can new features meet diverse needs, rather than push one population out while	
458	Dec 12 2020 12:02 PM	inviting a new one in.	n/a
459	Dec 12 2020 11:14 AM	Sunlight and wind- more high buildings cause wind tunnel effect. Tall buildings shade street.	n/a
460	Dec 12 2020 11:03 AM	Please make sure that new buildings have a good bit of greenery all around them. We need more green space.  INCREASED STREET CLEANING AND SNOW	n/a
461	Dec 12 2020 10:04 AM	REMOVAL	n/a

Respondents	Response Date	Yes. Please specify	Tags
	·	Street level should be saved for retail and	
		restaurants to maintain foot traffic appeal, ensure	
		south side of street sidewalks still get good	
		daylight. Will people even need as many offices	
		with the influx of remote work? Large truck	
462	Dec 12 2020 09:40 AM	loading zones in back alleys?	n/a
		I have a preference for maintaining the 4-5 storey	
		Scenario with allowance for special zoning for	
		larger buildings. The uses of buildings is not clear.	
		Live work? Condos? Offices?as the world returns	
		to work post pandemic I would not want to see big	
		empty structures dominating a 'neighbourhood'.	
		Understanding the integration of	
		work/shop/live/entertain would influence my	
463	Dec 12 2020 09:14 AM	decision on size and density.	n/a
		any new boilings should have green roofs and	
	Dec 12 2020 09:13 AM	building codes	n/a
465	Dec 12 2020 09:02 AM	no higher than three stories!!!	n/a
		Need to provide for vastly better public transit	
		before increasing population density. You are	
466	Dec 12 2020 08:16 AM	making the city livable.	n/a
		Watch height, commerical at store front and no lot	
467	Dec 12 2020 07:23 AM	line archit	n/a
		A set back is good. One needs to consider	
		sunlight in months like November and February	
	_	not just the equinoxes because people walk the	,
468	Dec 12 2020 05:16 AM	streets then too	n/a
		Developers finish said size buildings in favour of	
		Developers fight mid-rise buildings in favour of	
		high-rises. They point to their profits and existing	
		high rises in the neighbourhood most of which	
		were built many years before there were good city	
		guidelines. Most developers do not live with the	
		consequences of their work in the neighbourhood. The surrounding streets, roads and parks must be	
460	Dec 11 2020 11:40 PM	part of an overreaching vision for this area.	n/a
709	Dec 11 2020 11.40 1 W	Gentrification. This sounds like it will be geared	I I/a
470	Dec 11 2020 10:49 PM	towards rich white people.	n/a
470	D00 11 2020 10.10 1 W	Ok, so far you have: 1. cut the driving space in	11/4
		half. 2. Endangered the bikers. 3. Are polluting	
		the diners. 4. Narrowing the side walks. 5	
		Reducing the parking. Now you want to flatten	
		the landscape, take the sun away, strain the	
		subway system and double the population!!! This	
		doesn't even look or feel like good planning	
471	Dec 11 2020 10:05 PM	unless you are planning a disaster to happen.	n/a

Respondents	Response Date	Yes. Please specify	Tags
	·	This is not supported by anyone except condo	
		developers and politicians. Stop trying to stuff	
472	Dec 11 2020 10:02 PM	more people in this area.	n/a
		I am not interested in the population of the	
		neighbourhood doubling or tripling. Again, we	
473	Dec 11 2020 09:19 PM	need an alternative to "more."	n/a
		Light/shadows - taller buildings will reduce the	
		amount of sunlight on the street and patios. The	
		taller the buildings, the less of a community feel	
474	Dec 11 2020 09:17 PM	you get.	n/a
		I'm fine with the addition of midrise buildings as	
		long as additional parking is also considered as	
		part of the premises and not relying on City or	
475	Dec 11 2020 09:17 PM	public parking.	n/a
		public transit needs, loss of sunlight on the street	
		with increased height of buildings, density of	
	Dec 11 2020 09:04 PM	schools	n/a
	Dec 11 2020 08:55 PM	too many people/buildings too tall	n/a
	Dec 11 2020 08:38 PM	8-9 stories too high 4 max	n/a
	Dec 11 2020 08:35 PM	Don't take any building doen	n/a
	Dec 11 2020 08:31 PM	Mid rise	n/a
481	Dec 11 2020 08:22 PM	Not too many 8-9 story buildings. Too big.	n/a
		Would prefer step back to be lower, maybe 3	
482	Dec 11 2020 08:18 PM	stories.	n/a
		the idea of potential build form with 5 m stepback	
		okay but would prefer it stays at 4 stories (as of	
400	D 44 0000 00 04 DM	right) as the danforth will lose sun and walking	,
	Dec 11 2020 08:01 PM	enjoyment will be lessened	n/a
484	Dec 11 2020 07:46 PM	I do not wish to see any higher buildings	n/a
		Llave the services to impore self experiented	
405	Dec 11 2020 05:11 DM	Have the courage to ignore self-appointed	n/a
465	Dec 11 2020 05:44 PM	residents' associations that block all densification.	n/a
		Need to consider, for intensification, that in normal	
		times subway transit is already close to capacity.  There's not a strong argument for significantly	
		increasing residential density. Also, the idea that	
		mid-rise would introduce jobs is dubious, unless	
		spaces are zone exclusively for comercial. Finally,	
		if the entire Danforth was 8-9 storeys it would be a	
		dull, tunnel-like expanse that loses its appeal. Any	
		zoning changes have to be made with the	
		assumption that eventually the entire street will be	
486	Dec 11 2020 03:48 PM	filled in.	n/a
.30		Traffic is terrible and reduced to one lane because	
		of the implementation of the bike lanes. This will	
		only become worse with additional people in the	
487	Dec 11 2020 03:25 PM	area.	n/a

Respondents	Response Date	Yes. Please specify	Tags
		Encouraging active transportation and	
		discouraging car ownership. Let's include car	
		share and bike share in design with electrical	
488	Dec 11 2020 12:37 PM	provided for car share.	n/a
489	Dec 11 2020 11:53 AM	I would prefer 6 stories as a limit	n/a
		ensure that affordable living options are	
		incorporated into new residential developments,	
		and that transit infrastructure (including bike share	
490	Dec 11 2020 10:49 AM	availability) is adjusted for growth	n/a
		My priority is not more people and jobs. Low rise	
		buildings make life better for all. I am extremely	
491	Dec 10 2020 10:05 PM	against high rise buildings on the Danforth.	n/a
		Given the population density concerns of the city	
		and region, I think we need to consider having	
492	Dec 10 2020 06:31 PM	some high-rises in these areas	n/a
	Dec 10 2020 05:30 PM	Don't do this	n/a
		The setback and angle of plane on the side facing	
		the residential lots is critical. 7-9 stories with a	
		sheer wall face next to a 2.5 storey house is not	
494	Dec 10 2020 04:39 PM	an acceptable "feathering in" of massinig.	n/a
	Dec 10 2020 04:23 PM	Nothing over 3 stories.	n/a
	Dec 16 2626 6 1126 1 111	The rights of existing property owners to preserve	11,704
		the appeal and tone of the neighbourhood as they	
496	Dec 10 2020 03:19 PM	see it.	n/a
	Dec 10 2020 03:13 PM	Why stop at 8-9 floored bldgs?	n/a
437	Dec 10 2020 01:00 1 W	medium density housing; will it ever come;	TI/ CI
498	Dec 10 2020 11:54 AM	permanent bike lanes	n/a
400	DGG 10 2020 11.017(W)	I have concerns that this would open the gates for	II/G
		many more building this height to be built, which	
		eventually impedes the sun, views of the city,	
		affects birds, and the sidewalk become MUCH	
499	Dec 10 2020 10:57 AM	busier in a relatively small neighbourhood.	n/a
400	Dec 10 2020 10.07 / ((v)	you changed the heights of new buildings and	TI/ CI
500	Dec 10 2020 10:46 AM	changed the view downtown .	n/a
000	Dec 10 2020 10.40 / ((v)	allow the community of children in danforth to	TI/ CI
		have their say, as they will do so sincerely without	
		taking into account political, social or economic	
501	Dec 10 2020 09:51 AM	aspects	n/a
	Dec 10 2020 09:50 AM	I'm a NIMBY but recognize this is good planning	n/a
	Dec 10 2020 09:38 AM	Step back is critical for allowing light to street	n/a
503	550 TO 2020 00.20 AIVI	Consider replacing some of the single-family	II, U
		homes to the north and south with multi unit	
504	Dec 09 2020 07:46 PM	buildings	n/a
304	DCC 03 2020 07.40 1 W	Concerned about growth at all costs, and driven	11/4
		by tax base. And unimaginative developers who	
		build crappy buildings. More moderate growth can	
EOF	Dec 09 2020 07:43 PM	b	n/a
	Dec 09 2020 06:07 PM	Laneway housing; regulated rooming housing;	n/a
500	Dec 09 2020 00.07 PM	Laneway nousing, regulated rooming housing,	11/a

Respondents	Response Date	Yes. Please specify	Tags
- toopenaonto	Trooponoo Buto	better transit is essential. this includes TTC but	rago
507	Dec 09 2020 10:51 AM	safer walking and cycling is key.	n/a
307	Dec 03 2020 10.0174W	Can public transit, traffic, parking accommodate	II/ G
508	Dec 09 2020 10:19 AM	this growth?	n/a
000	2020 10.10741	increase the number of storeys in buildings along	TI/ G
		Danforth Avenue to increase density; Toronto's	
		perception of density along one of it's biggest	
		corridors of public transport (subway) is way too	
509	Dec 08 2020 11:47 PM	low	n/a
000	2020 11:17 1 W	Transit volumes and traffic in general will be major	II/ G
		concerns if the upper range of the estimates are	
510	Dec 08 2020 10:34 PM	hit. Also Pape Station volume!	n/a
0.0	200 00 2020 10:011	How future developments are designed from	11, 4
		behind so as to not abruptly tower of the low-	
511	Dec 08 2020 09:16 PM	density neighbourhoods in behind	n/a
J.1.	2 2 3 3 2 2 2 2 3 3 3 1 7 1 1 1 1 1	Tall buildings would affect homes that are directly	, 🔾
512	Dec 08 2020 09:05 PM	behind them	n/a
	Dec 08 2020 06:42 PM	get on with it	n/a
		transit capacity needs to increase as we increase	
514	Dec 08 2020 04:16 PM	density	n/a
		If the maximum height could be kept to between 4	
		and 5 stories and a building's streetscape	
		designed to be inviting (i.e. not blank walls, no	
		exclusive spaces, etc.), the appeal of the Danforth	
515	Dec 08 2020 03:45 PM	would be better preserved	n/a
		The Greenwood Towers area should be taken into	
		consideration because I believe that with these	
		improvements and new condos being built, it will	
		transform the space into a more high income area	
		and so, disperse the low income or homeless	
		people. I'm also concerned that the designs of	
		open areas will be unfriendly. for instance, a	
		bench with unnecessary arm rests that make it	
		uncomfortable or impossible to sit or lay down for	
		extended periods of time. I understand that a park	
		bench is not to be slept on but I still feel the	
		people that will be displaced by these	
516	Dec 08 2020 12:26 PM	developments should be taken into consideration.	n/a
		Retail at grade is necessary, but not Big box retail	
517	Dec 08 2020 11:08 AM	, first floor height shouldn't bee 20+Ft	n/a
		How ugly all of the current attempts to reach this	
		densification target have turned out. The 5m	
		stepback is laughable and every single building	
		looks like a ridiculous steel and glass jumble that	
		a 5 year old threw together from a Revit pre-fab	
	Dec 08 2020 01:44 AM	collection.	n/a
519	Dec 07 2020 08:35 PM	appropriate outdoor space for higher density.	n/a

Respondents	Response Date	Yes. Please specify	Tags
		This height only makes sense close to transit	
		hubs (ie at Broadview, Pape) and out in the burbs	
520	Dec 07 2020 08:00 PM	where there is little character	n/a
521	Dec 07 2020 07:59 PM	Reaffic islands in the middle of every croissing	n/a
		The other day I walked along the north side of the	
		Danforth in mid-afternoon. The new building at the	
		corner of Greenwood cast a shadow right across	
		the street. If all buildings were at that height, the	
		Danforth would have little sunlight for most of the	
522	Dec 07 2020 05:39 PM	day making it less pleasant for walking	n/a
		Please do NOT change the face of the Danforth	
		by adding these "mid-rise " buildings. Let's make	
523	Dec 07 2020 05:35 PM	sure we can support the existing businesses.	n/a
		Careful consideration to maintain privacy and	
524	Dec 07 2020 05:22 PM	enjoyment for current residents.	n/a
		prioritize affordable housing for families as	
		opposed to large big chain stores. also affordable	
525	Dec 07 2020 05:03 PM	grocery shopping facilities (small grocers)	n/a
		Please encourage more 3 bed apartments so	
		families can afford to live here. 6+ stories is ok	,
526	Dec 07 2020 05:03 PM	anywhere on Danforth.	n/a
	D 07.0000.04.04.DM	Keep building heights at 4-5 storeys. Beyond that	,
	Dec 07 2020 04:34 PM	the wind becomes unpleasant!	n/a
528	Dec 07 2020 04:32 PM	We don't need a Soby's on the Danforth.	n/a
		how we manage density while keeping everyone	
<b>5</b> 20	Dec 07 2020 02:03 PM	safe and ensuring access to amenities/community	nla
529	Dec 07 2020 02:03 PW	resources Set for a more stan back for the front of the	n/a
		Set for a more step back for the front of the	
E20	Dec 07 2020 11:45 AM	building from the street to allow more	n/a
530	Dec 07 2020 11.45 AW	walkway/pedestrian waiting/gathering area AS LONG AS ITS DONE CAREFULLY AND IT IS	II/a
		NOT ONLY ONE DEMOGRAPHIC IE; LOW OR	
<b>524</b>	Dec 07 2020 11:33 AM	HIGH INCOME ETC.	n/a
331	DOG 07 2020 11.00 AW	ensure they are pedsetian friendly at the street	11/4
532	Dec 07 2020 11:28 AM	level. Shading MUST be addressed	n/a
	Dec 07 2020 11:22 AM	Parking availability	n/a
	_ 55 0 CEO   1.22 / \ V	Traffic impact, capacity of hospital and police	.,,
534	Dec 07 2020 10:36 AM	services	n/a
30.		re-evaluate parking minimums! with a transit line,	,
		cycle tracks and nice sidewalks current parking	
		minimums would allow too many extra vehicles	
535	Dec 07 2020 10:13 AM	into the neighborhood!	n/a
		I don't think we should build high-rises. Lots of	
		empty retail. It is nice to see the sky taller	
536	Dec 07 2020 08:46 AM	buildings take that away	n/a
	= 13 C. = 0= 0 C. 10 7 MVI		,

Respondents	Response Date	Yes. Please specify	Tags
	·	Transit-Oriented Development. Permit higher	
537	Dec 06 2020 10:07 PM	buildings near subway stops.	n/a
		Keeping buildings at a scale that would invite	
		pedestrians to stroll, and allow small boutique	
538	Dec 06 2020 09:58 PM	businesses to continue to be on the Danforth	n/a
		I strongly disagree with the premise that putting	
		big buildings in that totally change the character of	
		the street so the city can get more tax revenue	
		and developers can get richer is a benefit to the	
539	Dec 06 2020 09:53 PM	local economy	n/a
		Mid rise buildings would lose the small town feel	
	Dec 06 2020 08:49 PM	of the area and thus its appeal.	n/a
541	Dec 06 2020 08:44 PM	Affordable rental housing	n/a
		Transit and infrastructure/services. For transit -	
		whether the increased residents and jobs would	
		require more transit infrastructure (TTC, parking,	
		etc.) - or could residents and workers walk? And for infrastructure/services, whether water mains,	
		sewers, parks, community centres, etc. would be	
		able to handle the additional people, or what kind	
542	Dec 06 2020 07:13 PM	of investments would be required.	n/a
U-12	DCC 00 2020 07.10 1 W	Don't build higher than 4 stories to keep the	11/4
543	Dec 06 2020 04:48 PM	character of the neighbourhoods	n/a
	200 00 2020 0 11 10 1 111	Increasing density is a good idea as long as it	1,, 4
		comes with the necessary upgrades to biking and	
		public transport. We need wider cycling lanes to	
		have more space for multiple bikes to pass each	
		other. Sidewalks should be even wider too. It also	
		needs to be affordable. It also needs to have	
		upgrades to community services. It also needs to	
		come with increased recreational and public	
544	Dec 06 2020 04:39 PM	spaces (parks mainly)	n/a
		Right to sunlight. Too many tall buildings, 8-9	
545	Dec 06 2020 03:04 PM	stories, will blocked the sun.	n/a
		Please do not allow high rises in the area. They	
EAC	Dag 06 2020 02:00 DM	block sun and congest traffic. I moved to this area	n/a
540	Dec 06 2020 03:00 PM	to get away from the skyscrapers.	n/a
		I think nine stories is too high. I think building heights should be limited to 5 to 6 stories. I	
		concerned about existing retail and if they will be	
		displaced. Often with these new midrise	
		developments the square areas of the retail space	
		provided is too large. There should be more and	
		smaller spaces provided in the first floors of these	
		new structures. Just look at the failure of retail to	
		take hold in the Queen East Beaches new	
547	Dec 06 2020 02:31 PM	midrises.	n/a

Respondents	Response Date	Yes. Please specify	Tags
		I would hate to see the Danforth lined with buildings of this height as it would decrease the	
		pleasure of walking in the area with its impact on	
548	Dec 06 2020 02:21 PM	light exposure etc.	n/a
549	Dec 06 2020 02:14 PM	Parking?	n/a
		The Danforth is currently a sunny open street. I	
	D 00 0000 00 00 DM	have a concern that too many 8-9 story buildings	,
550	Dec 06 2020 02:09 PM	will create a shaded wind tunnel.	n/a
551	Dec 06 2020 02:02 PM	parking, social distancing incorperation, green space	n/a
331	DCC 00 2020 02.02 1 W	the higher the buildings the more sun is blocked,	II/a
552	Dec 06 2020 01:50 PM	houses are shaded, wind tunnels created.	n/a
		SETBACK FACING NEIGHBOURHOOD	
	Dec 06 2020 01:47 PM	SHOULD INCREASE ON UPPER FLOORS	n/a
554	Dec 06 2020 01:25 PM	Why stop at 8 or 9?	n/a
		please do not ruin the danforth with new tall buildings. Please do not ruin the danforth by	
		changing the building height restrictions. I wish	
		toronto would curb these careless property	
	Dec 06 2020 12:39 PM	developers.	n/a
556	Dec 06 2020 12:25 PM	Would like to maintain the low rise building	n/a
557	Dec 06 2020 12:19 PM	Please speed up the development process so this doesn't take a generation to complete.	n/a
558	Dec 06 2020 12:13 PM	Ensuring there supports for this growth. Currently by Main and Danforth community resources are stretched thin eg. Librarys, community centers, some schools at or near capacity, traffic on roads in area at or near capacity, parking and other infrastructure improvements need to be made to accommodate brining more people into the area.	n/a
559	Dec 06 2020 12:03 PM	Walk up apartments	n/a
	<b>D</b> 00 0000 / D 00 000	Improve Line 2 of the TTC - better cars, ATC and	,
560	Dec 06 2020 12:03 PM	more frequent service	n/a
EG1	Dec 06 2020 12:00 PM	improvements to public transit, improved bike lanes	n/a
	Dec 06 2020 12:00 PM	No building on the lot beside Riverdale library	n/a
	Dec 06 2020 11:42 AM	I don't think you should be building mid rise buildings on The Danforth. No more than 2-4 stories. It would make a real dent in the character of the neighbourhood.	n/a
	Dec 06 2020 10:46 AM	The Danforth is extremely lucky to have high quality rapid transit access, zoning should allow for much greater density to capitalize on existing transportation infrastructure.	n/a
565	Dec 06 2020 09:30 AM	Street congestion	n/a

Respondents	Response Date	Yes. Please specify	Tags
		Danforth is dense enough. All these added people	
566	Dec 06 2020 09:30 AM	will put strain on the existing infrastructure.	n/a
		I don't think we should just build to reflect	
		estimates of growth. I'm in favor of keeping all	
567	Dec 06 2020 08:59 AM	buildings to 5 storeys or less.	n/a
		There should be a hard cap on zoning heist	
568	Dec 06 2020 08:41 AM	exemptions. Nothing over 6 stories.	n/a
		•The push by developers 'to increase density'. Am	
		aware that behind this matter there exists a	
		hidden agenda by developers to buy out	
		homeowners of small cottages along Craven Rd.	
		For the purpose of building three-stories high	
		houses (to replace the cottages) on the block	
		(east side) between Dundas Street East and	
		Lower Gerrard East going north on Craven Road.	
		• This wouldby force—involve cutting all the 100-	
		year-old+ Manitoba Maple trees that line Craven	
		Road bet. Dundas Street East & Lower Gerrard	
569	Dec 06 2020 05:58 AM	Street East.	n/a
	Dec 06 2020 12:23 AM	Parks and green spaces.	n/a
		Having enough essential businesses in the area	
571	Dec 06 2020 12:08 AM	to support the increase in population	n/a
• • • • • • • • • • • • • • • • • • • •		No 8 story buildings, max 4 stories, but rebuild	
		the entire length of the Danforth. Think bigger	
		and better. Also, need full public disclosure (Web	
		Sites,) of everyone who is being paid and how	
572	Dec 05 2020 10:48 PM	much - developers,	n/a
V. =		That's fantastic. Toronto needs more housing	.,, =
573	Dec 05 2020 10:05 PM	availability.	n/a
0.0	200 00 2020 10.00 1 111	condo buildings often have more expensive retail.	1170
		I would not like to see a decrease in independent	
574	Dec 05 2020 08:32 PM	small business on Danforth.	n/a
0	200 00 2020 00.02 1 111	I really hate tall building, hope they don't come to	11704
575	Dec 05 2020 08:23 PM	the Danforth	n/a
0.0			
		I'm more concerned about the streetscape being	
576	Dec 05 2020 05:54 PM	overwhelmed by a plethora of 8-9 story buildings	n/a
	Dec 05 2020 05:38 PM	Infrastructure to support this planned growth	n/a
	Dec 05 2020 02:42 PM	No high-rises	n/a
3.0		I am worried this is a 'build it and they will come'	.,
		(a Field of Dreams approach). The Danforth is a	
		depressing place to visit. I am not sure how much	
579	Dec 05 2020 01:47 PM	of this accommodation will occupied.	n/a
510		Need transit capacity estimates to think about	, 🕳
580	Dec 05 2020 01:43 PM	these questions	n/a
		Yes, ensuring there is sufficient affordable	
581	Dec 05 2020 01:36 PM	housing.	n/a
301	_ 13 00 2020 0 1.00 1 W		. ı, u

Respondents	Response Date	Yes. Please specify	Tags
		Solar powered street lights like they have on Bloor	
582	Dec 05 2020 01:36 PM	near Jane (Bloor West Village)	n/a
583	Dec 05 2020 01:19 PM	Danforth Ave does not have very deep sidewalks and building tall buildings, even just a few stories high will visually squeeze the street as has happened in the Beaches west of Woodbine.	n/a
584	Dec 05 2020 12:36 PM	I'm a major proponent of mixed-use zoning, which could increase the availability of purpose-built rental housing. Any zoning adjustments that present an opportunity to increase purpose-built rental housing is something to investigate, in my opinion.	n/a
585	Dec 05 2020 12:32 PM	If you are supporting these high rises, I think it will be a disaster, considering you have these bike lanes that are being underused. Also you will loose the character that the Danforth presantly has, a town in stead of a city. This is what attract people to the Danforth.ly hasylk	n/a
586	Dec 05 2020 12:31 PM	Managed growth. I would hate to see darker streets. Also, the way the trees are planted now is inefficient. They don't have enough soil to thrive.	n/a
587	Dec 05 2020 12:27 PM	Restrict square footage of buildings. No massive 4 storey buildings Absolutely no buildings taller than 4 storeys (just look at waht happened on Carlaw Ave now we have super wind tunnels fro tall buildings which make it unpleasant for pedestrians). No stepped buildings (4 storeys at sidewalk and 9+ storeys atsetback).	n/a
<b>E</b> 00	Dec 05 2020 12:25 PM	Pay special attention to how the buildings engage with the street. The degradation of existing fine grain character, as played out in the past decade's worth of midrise condos, is what most residents object to.	n/a
		Please ensure affordability of new rental/condo	
	Dec 05 2020 12:09 PM  Dec 05 2020 11:57 AM	units. mid rise buildings should have retail space on the ground floor and the upper floors be set back from the street somewhat so as not to overshadow the streetscape.	n/a n/a
	Dec 05 2020 11:48 AM	Architecture that won't make the relatively narrow width and east/west orientation of the Danforth feel like a dark tunnel of buildings.	n/a
	Dec 05 2020 11:09 AM	Pedestrian and traffic congestion and safety	n/a

Respondents	Response Date	Yes. Please specify	Tags
		Where would the jobs come from? Any newer building should be mixed use. Store fronts on the main floor with office use on the second. NO minimum setbacks. Every entrance should be set	
593	Dec 05 2020 10:43 AM	back to allow for space for walkers and people living in the building to enter and exit without congestion in front of the building	n/a
		Overcrowding the streets, given the study	
594	Dec 05 2020 10:22 AM	objectives discussed earlier ensuring a good percentage of new building are	n/a
595	Dec 05 2020 10:21 AM	affordable	n/a
596	Dec 05 2020 10:17 AM	Sustainability and the ability of the transit system to support this kind of growth	n/a
597	Dec 05 2020 09:43 AM	Increased car traffic could be a problem. Subways are also very crowded during rush hour. Doubling the number of people without public transit support would be a problem	n/a
331	Dec 03 2020 03.43 AW	your set backs this area set a dangerous precedent with rooftop gardens, I can tell you its a horror show, you should stop it from continuing or this is just going to ruin this entire area, don't allow it anymore and limit height so people can enjoy their homes that already exist close to	Tira
598	Dec 05 2020 09:41 AM	danforth  No smaller buildings removed to make way for	n/a
599	Dec 05 2020 09:32 AM	mid rise condos	n/a
600	Dec 05 2020 08:51 AM	I'm more comfortable with the 4-5 storey buildings than with the 8-9 storey ones.	n/a
601	Dec 05 2020 08:24 AM	Why would we want more people in the area? That would ruin the beauty of the east end.	n/a
	Dec 05 2020 08:15 AM	Parking and increased traffic	n/a
603	Dec 05 2020 07:54 AM	Lack of infrastructure specifically TTC, but also public parking, bike locking to accomodate growth	n/a
604	Dec 05 2020 06:50 AM	Yes, public transit and vehicle parking already at capacity do don't see how possible without increasing these aspects. Please learn for m mistakes at Yonge/Eglinton and don't replicate. Please!!!	n/a
605	Dec 05 2020 05:23 AM	Congestion - pedestrians cars cyclists	n/a
606	Dec 05 2020 02:52 AM	Make all these codo developers include green space around the buildings instead of concrete to concrete	n/a
607	Dec 05 2020 01:22 AM	Limited infrastructure, worsening traffic issues, too high to architecturally integrate with the existing urban texture	n/a

Respondents	Response Date	Yes. Please specify	Tags
		some maintenance of the lower skyline too	
		many mid rise =less perception of light and less	
608	Dec 05 2020 12:49 AM	open sky at street level	n/a
		Keep it less than 6 stories and do not add	
609	Dec 05 2020 12:14 AM	corporate franchises. Allow for local businesses.	n/a
610	Dec 04 2020 11:46 PM	Increased traffic and that this size building doesn't generally fit with the current aesthetic of the low rise. I think the low rise is a feature of this area.  Look at the change in pedestrian and shopping	n/a
		traffic in places that have added mid-sized (or larger) buildings. They change the streetscape and feeling considerably, and do not appear to keep or attract more pedestrians. Pedestrians seem just to by-pass them. Be extremely careful that you don't ruin the character of Danforth with buildings that are out of character, in size and architecture. The new larger buildings can go on the north/south main streets (Pape, Jones,	
611	Dec 04 2020 11:44 PM	Coxwell etc.).	n/a
612	Dec 04 2020 11:33 PM	9 is too much. 8 max. 8 is perfect. 9 is fucked up. It's wrong. 6 is good too. 9 is shit. 8 is auspicious.	n/a
613	Dec 04 2020 10:26 PM	Mid-rise would take away all the sun light and make the area less appalling.	n/a
		6-7 storeys is a comfortable scale increase	
614	Dec 04 2020 09:56 PM	residents and jobs yet maintain a mainstreet feel	n/a
		Stepbacks closer to the height of current existing	
615	Dec 04 2020 09:53 PM	bldgs	n/a
C4.C	Doc 04 2020 00:42 DM	Planned buildings should consider the usage of the old store front. example Essa station at	2/2
010	Dec 04 2020 09:42 PM	greenwood on new construction maintain commercial space	n/a
617	Dec 04 2020 09:41 PM	on street level	n/a
017	DGC 07 2020 03.41 F IVI	There needs to be sufficient affordable housing in	11/4
618	Dec 04 2020 09:41 PM	any new development on Danforth	n/a
0 10		Co-ops are preferable to City Home that often	, =1
619	Dec 04 2020 09:29 PM	look like slums.	n/a
	Dec 04 2020 09:28 PM	wind effects of taller buildings	n/a
	Dec 04 2020 09:28 PM	Mid-rise buildings along the Danforth would look awful and completely change the character for the worse.	n/a
	Dec 04 2020 09:24 PM	Ensuring the infrastructure is there to support this kind of growth, especially with regards to transit and green space	n/a
		Parking availability. Rent increase for independent	
623	Dec 04 2020 08:54 PM	businessss.	n/a

Respondents	Response Date	Yes. Please specify	Tags
		We should not be only focused on growth. We	
		need to take other factors in consideration - as a	
		society our values need to shift away from always	
		and simply focusing on economic value, to	
		consider the importance of social and	
		environmental impacts as well. This is critical and	
624	Dec 04 2020 08:53 PM	should not be overlooked.	n/a
		Mixed housing, including affordable	
625	Dec 04 2020 08:52 PM	accommodations	n/a
		What infrastructure is being added to support the	
		additional population? We already have heavy	
626	Dec 04 2020 08:48 PM	traffic and packed subways.	n/a
		Mid rise does not fit into this area of the Danforth.	
		It would destroy the look and feel of this area of	
		Greektown. Post pandemic, it will also result in	
627	Dec 04 2020 08:48 PM	crowding on sidewalks and subway station.	n/a
		Will the increased density lead to even further	
628	Dec 04 2020 08:32 PM	gentrification of the neighbourhood?	n/a
		Impact to commuters (TTC and vehicle),	
	Dec 04 2020 08:30 PM	resources (hydro, water, sewer)	n/a
630	Dec 04 2020 08:27 PM	Lower building height	n/a
		Diagram doesn't include increased setback from	
		street or wider sidewalks. Limit height to six	
		stories, underground, if any, parking spots per	
		new build. Also on street public, electric charge	
	Dec 04 2020 08:22 PM	stations	n/a
632	Dec 04 2020 08:19 PM	I'm in favour of greater residential density	n/a
		Access to sun, preserve views, enhance tree	
		canopy, increase local business opportunities to	
633	Dec 04 2020 08:19 PM	keep local residents	n/a
		Alarm for buildings adjacent to the Danforth on	,
634	Dec 04 2020 08:16 PM	residential zoning to be constructed higher	n/a
		One mid-size building creating 7-11,000 jobs?	
607	D 04 0000 00 05 D14	Where do these numbers come from. Sounds	/
635	Dec 04 2020 08:05 PM	like completely baseless to me!	n/a
		It is stupid to plan this way without better TTC. In	
000	Dag 04 0000 07:55 DM	addition, medium retail like Shoppers stores	-/-
636	Dec 04 2020 07:55 PM	without parking just cause terrible traffic issues.	n/a
		6-7 storey max. It would be helpful to see	
607	Dag 04 0000 07:50 DM	examples from other cities of what these density	-1-
	Dec 04 2020 07:50 PM	variations look & feel like in real built form.	n/a
638	Dec 04 2020 07:38 PM	Don't block out the light too much.	n/a
		Yes, why are we building more high rises and	
		condos in a City that is so populated now that	
620	Dog 04 2020 07:42 DM	people cannot even be guaranteed a school in	nlo
639	Dec 04 2020 07:13 PM	their area. Especially during a pandemic	n/a

Respondents	Response Date	Yes. Please specify	Tags
		The subways before covid were packed to	
		capacity and s problem getting on shuttle buses	
		when subway down . HOW will subway handle the	
640	Dec 04 2020 07:03 PM	exits people	n/a
		This is crazy there is already not enough	
		infrastructure (roads - especially with new	
641	Dec 04 2020 06:59 PM	disrupting everything bike lanes	n/a
642	Dec 04 2020 06:58 PM	PARKING!!!!	n/a
643	Dec 04 2020 06:58 PM	Loss of character in neighbourhood	n/a
		if most of the street becomes 8-9 stories it's going	
		to feel like walking in a tunnel & much less open/	
		outdoors than it does now & that's part of what	
644	Dec 04 2020 06:57 PM	makes it attriactive	n/a
		Mid rise buildings only at major	
645	Dec 04 2020 06:53 PM	intersections/subway stops	n/a
		MORE GROWTH, MORE STORIES = MORE	
		PEOPLE, MORE CONGESTION, MORE CARS,	
646	Dec 04 2020 06:49 PM	MORE POLLUTION	n/a
		No buildings in these areas should be taller than	
647	Dec 04 2020 06:41 PM	five stories.	n/a
		I would like to see the limit of too many higher	
648	Dec 04 2020 06:36 PM	buildings, small builds community better.	n/a
		infrastructure to support all these people e.g	
		sewer and water investment, parking, inadequate	
649	Dec 04 2020 06:35 PM	underfunded public transit	n/a
		Transition to neighbouring residential	
		neighbourhood - expansion of residential zoning	
		permitted uses beyond the R or RD zoning that is	
650	Dec 04 2020 06:32 PM	predominant in the are.	n/a
		I think it will destroy the street to add 8-9 storey	
		(typically fairly generic) buildings, even with a step	
	Dec 04 2020 06:30 PM	back.	n/a
	Dec 04 2020 06:24 PM	Improved infrastructure (sewer, transit).	n/a
653	Dec 04 2020 06:22 PM	Limit to 5 stories	n/a
	D 04.0000.0040.D14	Limit and space out the number of midrise	,
654	Dec 04 2020 06:19 PM	buildings	n/a
		T 70 111 11 11 11 1	
		To permit midrise as of right would lead to land	
055	D 04 0000 00:40 DM	assembly & bigger boxes inevitably leading to the	1 -
	Dec 04 2020 06:12 PM	destruction of smal businesses in single stores.	n/a
656	Dec 04 2020 06:12 PM	8-9 stories seems too high	n/a
		I profes the law rise development. Transit -b - direct	
		I prefer the low rise development. Transit, shading	
		out the street and parking could be a problem with	
657	Dog 04 2020 05:00 DM	rapid development. Larger condo style buildings	nla
	Dec 04 2020 05:08 PM	would also change the danforths character.	n/a
058	Dec 04 2020 02:32 PM	Keep buildings limited to 4-5 stories	n/a

Respondents	Response Date	Yes. Please specify	Tags
	·	Mid rise buildings may destroy the character of	
659	Dec 04 2020 02:26 PM	the street	n/a
		Mid-rise buildings that are adjacent to iconic	
		heritage landmarks (like churches) should acknowledge their presence through architecture	
		that reinforces the identity of the heritage building.	
		Also, I think the base (public realm frontage) of	
		the building should be 3 storeys tall to fit in with	
		the existing shops. Above the 3 storey base, there	
		could be a slight stepback with another 3 storeys.	
		Finally, there can be a second stepback to allow	
		for yet another 3 storeys, making the building 9	
660	Dec 04 2020 11:01 AM	storeys tall as well as creating a human-scaled built form.	n/a
860	Dec 04 2020 11.01 AW	Planning should consider growth needs but also	II/a
		retaining and enhancing the existing character to	
		encourage customers. Significant increases in	
		mid-rise development on the road frontage will	
		have a significant negative impact on the	
661	Dec 04 2020 09:34 AM	neighbourhood character.	n/a
000	Dec 04 2020 07:52 AM	More jobs where people live will reduce reliance	n/a
	Dec 04 2020 07:53 AM Dec 04 2020 03:07 AM	on cars for commuting. This is good! Higher buildings, more people, more jobs.	n/a n/a
	Dec 04 2020 03:07 AM  Dec 04 2020 12:05 AM	Concerned area will become too crowded.	n/a
	Dec 03 2020 10:38 PM	Transit congestion	n/a
666	Dec 03 2020 10:22 PM	No higher or denser than mid-rise.	n/a
		The schools are already overcrowded. I am in	
		favour of in-filling on vacant land to increase	
		housing but very against the higher number of floor's buildings you are suggesting. Then it loses	
		the feel of a quiet residential neighbourhood with	
		a "high" street on which to buy vegetables,	
667	Dec 03 2020 10:11 PM	groceries, post office, toy story etc.	n/a
		Danforth is already crowded enough. We don't	
668	Dec 03 2020 10:04 PM	need to put up large buildings	n/a
		I'm fully in favour of growth. The problem with	
		redeveloping existing two or three story buildings is not intensification but rather the loss of small	
		retail frontages in favour of spaces that only	
		chains can afford, which will make it an	
		"anyplace". A way needs to be found to avoid that	
669	Dec 03 2020 08:58 PM	result.	n/a
		5-4 storeys is impractical for affordable housing.	
		There needs to be larger scale development in	
670	Doc 03 2020 07:26 DM	certain areas, at least 8 storeys but in some	n/o
6/0	Dec 03 2020 07:36 PM	places 15 or 20 may be appropriate.	n/a

Respondents	Response Date	Yes. Please specify	Tags
671	Dec 03 2020 07:27 PM	Do not include low income housing	n/a
		Mid-rise buildings create shadows in a low rise	
672	Dec 03 2020 07:06 PM	buildings and it obstructs the horizon view	n/a
		You can't park anywhere now with that many	
		more people and even if half only have cars	
		where will they go. Try getting on the subway now	
		(maybe not during covid) at Broadview, more	
673	Dec 03 2020 06:26 PM	people on the TTC!	n/a
		Impact on the lane way and streets that run	
674	Dec 03 2020 06:24 PM	parallel to the danforth	n/a
		Have you ever driven along King St on a sunny	
		day in the summer What don't you see	
675	Dec 03 2020 05:53 PM	The sun. It's dark & Cold.	n/a
		The low rise buildings are part of the charm of the	
		Danforth. There soon will be no sunshine with all	
676	Dec 03 2020 05:36 PM	of the high-rise planning.	n/a
		Stop trying to destroy single family dwellings. Stop	
		creating the problems you're talking about fixing in	
		the future. You are planning the city to induce	
		density so it creates the issues you plan for so	
		you can implement your psycho central planning	
677	Dec 03 2020 05:05 PM	agenda.	n/a
		Sidewalk width. Some redevelopment on Coxwell	
678	Dec 03 2020 04:56 PM	resulted in narrowing the sidewalk	n/a
		Yes I would like to know how this mid-rise	
		development will generate the amount of jobs	
		mentioned. Where do these stats come from?	
		How does having more people shoehorned into	
		an area give it more character? Danforth Avenue	
		is not a large "avenue". In fact it's quite small	
		which is why our area has character. It's not a	
	D 00 0000 00 07 DM	University Ave. You are forcing it to be something	,
679	Dec 03 2020 02:27 PM	it isn't.	n/a
000	D 00 0000 04:00 DM	ensure that new buildings have green roofs to	/ -
990	Dec 03 2020 01:38 PM	offset increased carbon footprint I'd rather see mid-rises set-back from Danforth	n/a
		Avenue, on the surrounding streets. Building	
		directly onto the Danforth above 3-4 stories will dramatically change the feel of the Avenue, with	
		looming residential buildings instead of the small	
		retail buildings that gives the street it's character,	
		look and feel. I live at Pape and Mortimer, and	
		would rather see this type of building in my	
		immediate neighbourhood than on the Danforth	
621	Dec 03 2020 01:14 PM	itself.	n/a
00 I	DCC 00 2020 01.14 1 W	ILUUII.	11/4

Respondents	Response Date	Yes. Please specify	Tags
		How overcrowded congested the neighborhood	
		will become. How disruptive the construction will	
		be. How blocking of sunlight from reaching street	
682	Dec 03 2020 01:13 PM	will kill restaurant patio business.	n/a
		Please ensure new housing is environmentally-	
683	Dec 03 2020 01:00 PM	friendly (eg., geothermal heating) and affordable.	n/a
		Please consider for larger lots, or at corner lots at	
		nodes such as Broadview/Danforth much higher	
		densities, floor levels, heights, mixed uses and lowered parking requirements that would	
		demarcate and emphasize this critical entry point	
684	Dec 03 2020 12:45 PM	to Greek Town at the west end.	n/a
004	DC0 00 2020 12.40 1 W	Consider the amount of shade higher buildings	TI/G
		create. We all need vitamine D. 6 storeys would	
685	Dec 03 2020 12:42 PM	be high enough.	n/a
		Requirements/ planning pertaining to daylight	
		studies for new mid-rise buildings to limit shade/	
686	Dec 03 2020 11:31 AM	shadows along the Danforth	n/a
		Increasing the number of storeys or units	
687	Dec 03 2020 10:58 AM	permitted to allow more efficient growth	n/a
200	D 00 0000 40 44 AM	I think stepbacks are important to preserve the	,
688	Dec 03 2020 10:14 AM	feel of the Danforth	n/a
690	Dec 03 2020 10:10 AM	Street level retail or services that open onto the sidewalk.	n/a
009	Dec 03 2020 10.10 AIVI	Hard to say. Need variety. Careful not to create a	II/a
690	Dec 03 2020 09:52 AM	canyon.	n/a
		If the population density is going to increase, then	
		one should try to keep the traffic moving by not	
		putting obstacles in their way, otherwise safety will	
691	Dec 03 2020 12:05 AM	be compromised.	n/a
		You state a building could generate 4-8000	
692	Dec 02 2020 11:28 PM	people??.	n/a
000	D 00 0000 00 04 DM	Consider Lower level before setback. 8 stories	/ -
693	Dec 02 2020 09:31 PM	would overwhelm the streets scape	n/a
694	Dec 02 2020 08:37 PM	density is too low on a subway line, need to permit taller buildings	n/a
034	DGG 02 2020 00.37 F W	8 story's should probably fly be max. Maybe more	11/a
695	Dec 02 2020 06:23 PM	only by subway stations.	n/a
	200 02 2020 00:20 :	Intersections required improvement: length of turn	
		lanes, no parking within 300 metres of an	
		intersection, separation of signals for	
696	Dec 02 2020 05:09 PM	car/bike/pedestrian	n/a
		You have doubled the people in this area without	
		providing more parking or access for automobiles	
• -	D 00 0000 00 00 D1:	but probably adding considerably more public	,
697	Dec 02 2020 03:26 PM	transit with its noise and crowding.	n/a

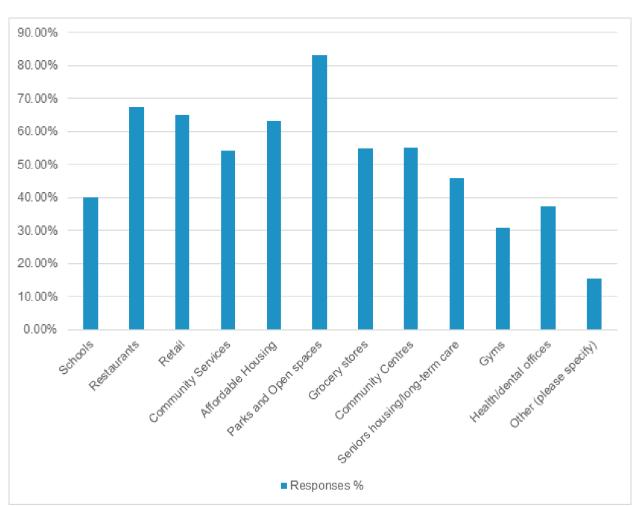
Respondents	Response Date	Yes. Please specify	Tags
		The heritage of built form on the Danforth came	
		from more than a century ago, and in no way	
		reflects Toronto and its needs today. We need to	
		build for not just today, but the future, and density	
		must be a priority, as many owners will not alter	
		buildings, and so the few opportunities we have	
		for change must be rooted with an eye to a better	
		future, not cast backwards to a legacy now known	
		to deliver inequality and exclusion	
	Dec 02 2020 12:39 PM	disproportionate to all else.	n/a
	Dec 02 2020 11:31 AM	more car issues?	n/a
700	Dec 02 2020 11:15 AM	Keeping the right mix and balance between all	n/a
		Infrastructure e.g. water (including sanitation),	
701	Dec 02 2020 10:54 AM	power	n/a
		Consider above-ground parking structures for the	
		mid-rise buildings. They are easier to retrofit and	
		repurpose once autonomous vehicles are	
700	D 02 2020 40:40 AM	mainstream (they won't require as much parking	/ -
702	Dec 02 2020 10:18 AM	space due to tandem parking options).	n/a
		Setbacks. If you are going to permit 8-9 story	
		buildings on Danforth, set them back so they don't	
		loom over pedestrians. There are areas of the city	
		where the buildings loom so large over the street	
		that a person feels lost. Keep old storefronts, as	
		well. The retail fronts on new buildings are too homogenous, with no warmth. Danforth exudes	
703	Dec 02 2020 10:12 AM	warmth.	n/a
703	Dec 02 2020 10.12 AW	Concerned about mid-rise sidewalk setbacks and	II/a
704	Dec 02 2020 09:44 AM	tall facade out of neighbourhood character	n/a
	Dec 02 2020 05:54 AM	Infrastructure and impact on residents	n/a
100	D00 02 2020 00.0 17 (W)	initiastrastare and impact of residente	11/4
		keep public infra and transportation in line with	
		pop increases. Yonge st development has been	
706	Dec 02 2020 12:48 AM	hard on TTC as it has not increased capacity much	n/a
	Dec 01 2020 10:28 PM	Don't allow low mid rise or higher buildings	n/a
	Dec 01 2020 10:25 PM	Affordability	n/a
		Shadow studies for the impacted residential	
709	Dec 01 2020 09:41 PM	properties	n/a
		make sure developments provide amenities, such	
		as green space, contribute to schools, emergency	
710	Dec 01 2020 08:36 PM	service, etc	n/a
		congestion - added traffic in area. Unless	
711	Dec 01 2020 08:32 PM	planning on improving subway service	n/a
		impact on residential living behind these higher	
712	Dec 01 2020 08:16 PM	sun-blocking buildings	n/a
		Building design aesthetics at street level (not just	
713	Dec 01 2020 06:38 PM	some "junk" public art)	n/a

Respondents	Response Date	Yes. Please specify	Tags
		Do not allow the 8-9 story buildings. Keep it to 4-5	
714	Dec 01 2020 06:30 PM	stories.	n/a
		Condos large enough to support a family and	
715	Dec 01 2020 06:07 PM	schools	n/a
716	Dec 01 2020 04:52 PM	More than 5 stories seems a lot. Most buildings on Yonge or Bloor are not more than that, except for high-rise condos. You won't have retail above floor 1-2 usually, and not enough businesses need office space that we need 8-9 stories on the Danforth. I think it would be detrimental to the neighbourhood vibe if we ended up with too many condos on the main street, the Danforth should be more for commerces.	n/a
710	Dec 01 2020 04.32 F W	The process from land acquisition to move in	II/a
717	Dec 01 2020 04:14 PM	takes MANY years, and drives up the cost a lot. Provide clear timelines	n/a
		Consider that the Neighbourhoods immediately beyond the Danforth are decreasing in population. Consider if the height limit on the Danforth needs to be increased to accommodate new residents, or if the Neighbourhoods adjacent to the Danforth	
718	Dec 01 2020 03:54 PM	need to accommodate them as well.	n/a
		I appreciate the need for more mid-rise development and am generally in favour of it, but I feel like there are parts of the Danforth where it would work better than other parts. Danforth between Broadview and Donlands has a different built environment than, say Area B or closer to Victoria Park. I would encourage mid-rises in those areas but not in Broadview - Donlands area. I also think mid-rises should be encouraged on	
719	Dec 01 2020 02:40 PM	Broadview north of Danforth.	n/a



## Q 40. What services or amenities would you like to see in the community as the Danforth area evolves in the future?

Answered 1887 Skipped 640







## **Community Meeting 3 Survey Results**

Answer Choices	Responses %	Responses #
Schools	40.01%	755
Restaurants	67.57%	1275
Retail	65.02%	1227
Community Services	54.32%	1025
Affordable Housing	63.12%	1191
Parks and Open spaces	83.04%	1567
Grocery stores	54.74%	1033
Community Centres	55.11%	1040
Seniors housing/long-term care	45.95%	867
Gyms	30.90%	583
Health/dental offices	37.36%	705
Other (please specify)	15.42%	291

Respondents   Response Dat	te	Other (please specify)	Tags
		less crowding, less traffic, less expensive and more	
<b>1</b> Jan 22 2021 06	6:09 PM	quiet	n/a
<b>2</b> Jan 22 2021 04	4:58 PM	Upgrade facilities in community centres.	n/a
<b>3</b> Jan 22 2021 03	3:23 PM	J	n/a
<b>4</b> Jan 22 2021 10	0:52 AM	Google city like advanced pockets.	n/a
		Yoga studios, spaces to support visual and	
		performing arts (theatres, dance studios etc.),	
		spaces for paramedical services (chiropractic,	
<b>5</b> Jan 22 2021 06	6:37 AM	osteopathy, massage therapy etc.)	n/a
6 Jan 22 2021 12	2:54 AM	Bike Shops	n/a
		fruit -veggie stores, specialty food shops, local	
<b>7</b> Jan 21 2021 04	4:46 PM	pubs - not huge grocery stores	n/a
<b>8</b> Jan 21 2021 0		Focus on small business	n/a
		All of these uses should be permitted but controls	
		should determine location, access and size within	
<b>9</b> Jan 20 2021 02	2:46 PM	the block.	n/a
		allow mixed-use development with height & density	
<b>10</b> Jan 20 2021 0 <sup>-</sup>	1:54 PM	that will be sustainable in the future, ie. 12 stories.	n/a
<b>11</b> Jan 20 2021 0 <sup>-1</sup>	1:35 PM	offices, repair shops, mix of industry	n/a
		non-chain restaurants ; art galleries; non-chain high	
		end retail; non-chain gyms ; more public squares	
<b>12</b> Jan 19 2021 10	0:44 PM	and parks/parkettes	n/a
		Cinema, but not street deadening, bulk should be	
		underground, above ground or back from Danforth.	
		Large enough to be viable, but no more than 8	
<b>13</b> Jan 19 2021 0	5.51 DM	screens. On Community Centres, there are a good number now, but many are small with poor hours.	n/a
13 Jan 19 2021 03	J.51 F W	Not on Danforth but close to the street should be	11/a
<b>14</b> Jan 19 2021 0	5·02 PM	fine for Seniors' housing but not long term care	n/a
15 Jan 19 2021 10		Libraries	n/a
<b>16</b> Jan 19 2021 08		Outdoor gym in the park	n/a
10 Gail 13 202 1 60	,	Arts and culture places (galleries, theatres,	4
<b>17</b> Jan 18 2021 09	9:07 PM	museums, etc.); public recreation facilities	n/a
<b>18</b> Jan 18 2021 07		We have enough of the rest.	n/a
		The mix is good now, I worry about deviating from	
<b>19</b> Jan 18 2021 06	6:04 PM	the mix.	n/a
<b>20</b> Jan 18 2021 0	1:44 PM	Child care, diversity of restaurants	n/a
<b>21</b> Jan 18 2021 0	1:41 PM	Adequate public transit	n/a
<b>22</b> Jan 16 2021 09	9:14 PM	Drive Thrus	n/a
<b>23</b> Jan 16 2021 06	6:30 PM	public washrooms and fountains	n/a
		Retail - like the independent businesses we have	
		now. If all the new retail is large chain stores we	
<b>24</b> Jan 16 2021 12	2:11 PM	will have lost the unique character of the Danforth	n/a
		If this question is "what new services", I think we	
		have them all now, in a good mix. I would not want	
<b>25</b> Jan 16 2021 10	0:45 AM	to eliminate any of these.	n/a

Respondents	Response Date	Other (please specify)	Tags
26	Jan 15 2021 08:15 PM	Do not remove trees from ravine	n/a
27	Jan 15 2021 03:30 PM	Arts & Entertainment (theatre and/or music)	n/a
28	Jan 13 2021 10:06 AM	commercial and taller buildings	n/a
29	Jan 12 2021 09:16 PM	Local/smaller retailers and businesses	n/a
30	Jan 12 2021 04:56 PM	Any senior housing must be not for profit!	n/a
		All of the above exist and are desirable. I would like to see higher buildings with more floor levels than shown in the study, not in all areas, but at major intersections and subway nodes as well as at Broadview and danforth as flagship developments that contain more living units, spaces for office/work spaces and of course all the above noted. I think at these locations much larger developments will bring and accomadate greater	
31	Jan 12 2021 04:27 PM	live, work and entertainment functions.	n/a
		Public washrooms especially for small children and	
32	Jan 12 2021 12:33 PM	seniors.	n/a
33	Jan 12 2021 12:26 PM	Less franchises, Pizza Pizza, Subway etc.	n/a
		All of the above really. Shoppers drug mart type retail should not be encouraged over	
34	Jan 12 2021 11:55 AM	neighbourhood diversity.	n/a
	Jan 12 2021 09:55 AM	I have listed all because the Danforth is and should continue to be a full service community providing access to all the needs of an individual or family.	n/a
36	Jan 11 2021 11:23 PM	transit improvements	n/a
37	Jan 11 2021 10:11 PM	Areas to grow food and community programs of such like	n/a
38	Jan 11 2021 08:46 PM	Shared community maker/use spaces, as many residents will be living in denser housing. People in multifamily housing should have access to workshop/repair space, etc. Also community farms (run by community-based nonprofits), and childcare spaces. Maintain and grow live music venues and performance spaces.	n/a
39	Jan 11 2021 08:35 PM	Accessible public washrooms	n/a
		other types of office on the second floors -	
40	Jan 11 2021 08:27 PM	complete street/community	n/a
41	Jan 11 2021 08:25 PM	Event spaces; arts, live music	n/a
40	lan 44 0004 07:05 DM	Support the failing business we already have. The	
	Jan 11 2021 07:35 PM	danforth has so many empty retail spaces already.	n/a
	Jan 11 2021 06:50 PM	A real large grocery store	n/a
	Jan 11 2021 03:54 PM	small, local grocers, not corporate ones	n/a
	Jan 11 2021 03:21 PM	Childcare centres	n/a
	Jan 10 2021 03:23 PM	Artistic spaces, art studios, theatres, galleries, Theatres, museums, art galleries, other types of	n/a
4/	Jan 10 2021 01:20 PM	entertainment and notable iconic attractions	n/a

Respondents	Response Date	Other (please specify)	Tags
		Affordable & senior housing is important but	
	1 10 0001 01 07 011	doesn't need to be located on the 'main strip'. Keep	,
48	Jan 10 2021 01:07 PM	these tucked sparingly into residential areas.	n/a
		Pretty much keeping what already exists but	
40	Jan 10 2021 12:19 PM	doubling the capacity for the increase in residents.  Definitely not loosing parkland.	n/a
43	Jan 10 2021 12.19 FW	Why would we want to limit any of these? The	11/a
		question is how all of these evolve, not if they are	
50	Jan 10 2021 11:49 AM	there or not.	n/a
		Small businesses, owned by hard working people.	
51	Jan 10 2021 08:59 AM	Not Dollarstores and McDonalds.	n/a
		Establishment of cultural centres, places of worship	
	Jan 09 2021 11:19 PM	green spaces & promoting small businesses	n/a
	Jan 09 2021 10:41 PM	A rich urban canopy of trees/ flowers etc	n/a
54	Jan 09 2021 09:46 PM	professional, start-up facilities	n/a
	lan 00 0004 00.50 DM	instead of big chain, profit-driven grocery store,	2/2
	Jan 09 2021 08:58 PM Jan 09 2021 08:11 PM	more markets, and small fruit, veggie, cheese etc  Bars, live music venues	n/a n/a
	Jan 09 2021 07:41 PM	Food Hubs / Community Food Centre	n/a
	Jan 09 2021 12:51 PM	All of the above a currently located in our area.	n/a
	0411 00 2021 12.011 141	LCBO (b/w Greenwood & VP) for those of us who	11/4
59	Jan 09 2021 04:24 AM	do not drive or cycle	n/a
		A mechanism to encourage diversity. I don't know	
		exactly how that is achieved but we really don't	
60	Jan 09 2021 12:00 AM	need 10 nail bars in three blocks.	n/a
61	Jan 08 2021 11:25 PM	Performance theatre	n/a
		More affordable gyms! Even the city gym would	
	Jan 08 2021 07:18 PM	cost \$30/month	n/a
	Jan 08 2021 12:03 PM	More public art and outdoor exercise equipment	n/a
	Jan 08 2021 10:51 AM Jan 08 2021 09:17 AM	All of these already exist! seniors housing. Not Long Term Care	n/a n/a
	Jan 07 2021 11:49 PM	Less chain stores and restaurants	n/a
00	0411 07 2021 11. <del>1</del> 3 1 W	More open spaces such as "squares" or	II/a
67	Jan 07 2021 05:18 PM	courtyards. Libraries?	n/a
		More diverse retail. Less manicure/pedicure shops,	
		less cannabis. Danforth seems to get a heavy	
		concentration of the flavour of the month retail.	
68	Jan 07 2021 11:59 AM	Ethnic retail also makes the Danforth interesting.	n/a
	I 00 0004 44 40 DM	A boutique hotel - to draw tourists to this end of	1-
69	Jan 06 2021 11:18 PM	town	n/a
70	lan 06 2021 12:20 AM	Community Centres with better and more extensive amenities than the one we have now.	n/a
	Jan 06 2021 12:28 AM Jan 05 2021 06:05 PM	maintain or even expand our libraries	n/a n/a
71	Jan 05 202 1 00.05 FW	maintain or even expand our ilbranes	II/a

Respondents	Response Date	Other (please specify)	Tags
		Affordable housing - yes, I want my home to be	
		affordable instead of being squeezed out through	
72	Jan 05 2021 06:03 PM	excessive and fradulant taxation	n/a
		Just let consumers decide what businesses should	
		exist on the Danforth. The socialist projects can	
73	Jan 05 2021 03:55 PM	put put on side streets.	n/a
		Preservation of character amenities like the	
		basement bowling alley at Coxwell. Prioritize	
		support for the addition of things to give the area	
74	Jan 05 2021 03:26 PM	character.	n/a
		My suggestion for long-term care comes with the	
75	Jan 05 2021 03:01 PM	caveat that it be public and not-for-profit	n/a
		Electronics Repair Shops, Hardware Stores,	
76	Jan 05 2021 02:12 PM	Bicycle stores.	n/a
77	Jan 05 2021 12:43 PM	churches	n/a
		larger (as in Pappa's Grill size) clothing stores with	
		reasonable prices for those of us who can't afford	
78	Jan 05 2021 11:14 AM	boutique prices.	n/a
		Community gardens for growing produce year	
79	Jan 05 2021 11:02 AM	round.	n/a
	Jan 05 2021 10:52 AM	No Box Stores or Box Store Chain Restaurants.	n/a
			,
		Surface transit. Consider an approach like Paris	
		where there are both subways and surface routes.	
81	Jan 05 2021 09:33 AM	Seniors are reluctant to descend into subways.	n/a
	Jan 05 2021 09:30 AM	harm reduction for drug users	n/a
- QZ	0011 00 2021 00:00 7 tivi	Public washrooms and more benches to sit and	TI/ G
83	Jan 05 2021 07:50 AM	wait for someone orvsomething	n/a
- 00	0011 00 2021 07:00 7 tivi	arts spaces and orgs (theatre, music, dance, visual	TI/G
84	Jan 04 2021 11:47 PM	arts, etc), public art	n/a
	Jan 04 2021 11:47 PM	Cricket sports prectice net	n/a
	Jan 04 2021 11:12 PM	Art/cultural centres (theatres, galleries)	n/a
	Jan 04 2021 11:01 PM	Arts venus	n/a
- 07	0411 04 2021 11:011 W	A little bit of everything, but not much more	II/ G
88	Jan 04 2021 09:39 PM	otherwise it becomes an unpleasant place to.	n/a
- 00	041 04 2021 00.001 W	otherwise it becomes an unpreasunt place to.	Π/α
		As property values rise, it becomes harder for small	
		businesses to afford rent. I would like to see	
		cheaper rents for small businesses and more	
		corner shops in residential neighborhoods. Many in	
		our neighborhood have been shut and turned into	
80	Jan 04 2021 08:49 PM	residences. Everyone suffers when this happens.	n/a
	Jan 04 2021 07:51 PM	transit options	n/a
	Jan 04 2021 07:31 PM	High end condos	n/a
	Jan 04 2021 06:47 PM	Dog Parks, community garden, playgrounds	n/a n/a
92	Jan 04 2021 00.47 PM	Grocery stores means small stores as currently	11/d
		· · · · · · · · · · · · · · · · · · ·	
0.2	lan 04 2021 06:45 DM	exist not More big box grocery stores eg Loblaws or Metro	n/o
93	Jan 04 2021 06:45 PM	UI IVICIIU	n/a

Respondents	Response Date	Other (please specify)	Tags
		I htink that there are enough businesses and	
94	Jan 04 2021 06:33 PM	restaurants	n/a
95	Jan 04 2021 06:14 PM	Busking zones, outdoor market zone	n/a
		cultural centres - offering music, theatre, cinema,	
96	Jan 04 2021 06:00 PM	art, etc	n/a
97	Jan 04 2021 05:55 PM	Arts/cultural spaces	n/a
		social enterprises; green businesses; non-	
98	Jan 04 2021 05:50 PM	traditional retail (kiosks/pop-ups)	n/a
		We need more green space and activity spaces in	
		our community to encourage walking and visiting	
99	Jan 04 2021 05:42 PM	the neighbourhood.	n/a
100	Jan 04 2021 05:36 PM	Shady places to sit and watch the world go by.	n/a
		Re affordable housing — can the city make it	
		beautiful? Give people who live there pride. Their	
		buildings are typicall 'butt-ugly' and a visual blight.	
		Upload it back to the province and spend more on	,
101	Jan 04 2021 05:35 PM	it! As a tax payer I will support the spend.	n/a
		We must have more affordable. Neither of my adult	
		children can afford to live in Riverdale. Why are co-	
400	I 04 2024 05:22 DM	ops not on the list, unless they are by definition	
	Jan 04 2021 05:33 PM	'affordable'?	n/a
103	Jan 04 2021 05:32 PM	Washrooms	n/a
104	Jan 04 2021 05:24 PM	Key is mix and accessibility to broad ranges of options	n/a
	Jan 04 2021 05:24 PM	Swimming Pool	n/a
	Jan 04 2021 05:08 PM	Library, childcare	n/a
100	041 04 2021 00.001 W	Leave it the way it is. We have enough and more of	TI/ CI
		all of the above. That is if the rents were	
		reasonable. Otherwise they will keep changing and	
107	Jan 04 2021 05:03 PM	that ruins the village feel.	n/a
	Jan 04 2021 05:03 PM	Community based businesses	n/a
		Everything! The Danforth should be a complete	
109	Jan 04 2021 05:01 PM	community!	n/a
110	Jan 04 2021 04:46 PM	Not fast food chains	n/a
111	Jan 04 2021 04:44 PM	More libraries	n/a
112	Jan 04 2021 04:41 PM	art galleries	n/a
113	Jan 04 2021 04:41 PM	Parkettes and dog friendly spaces	n/a
		I want the area to maintain its small business focus	
	Jan 04 2021 04:30 PM	as it has successfully maintained over the years	n/a
	Jan 04 2021 04:21 PM	Large 20 story building	n/a
	Jan 04 2021 03:23 PM	parking	n/a
117	Jan 04 2021 02:08 PM	Childcare options	n/a
		Music venues, theatres, entertainment hubs.	
		Grocery stores that specialize in a certain food	
440	lon 04 0004 04:40 DM	such as cheese chops, butchers, bakers, etc.	n/s
	Jan 04 2021 01:12 PM	Unique start ups anything from retail to co-ops.	n/a
119	Jan 04 2021 12:17 AM	Swimming pools	n/a

Respondents	Response Date	Other (please specify)	Tags
		Really, all of the above, but with some idea of	
		placement. Danforth should be lined with	
		restaurants, retail, grocery, boutiques etc, while	
		health, dental, community support services,	
		lawyer's offices, schools et cetera would be better	
		on quieter north-south side streets or the second	
120	Jan 03 2021 11:45 PM	floor.	n/a
121	Jan 03 2021 09:55 PM	Licensed daycares	n/a
		Scale of retail is critical; other areas have priced	
		out small retail. Would destroy the character if only	
122	Jan 03 2021 09:50 PM	franchise operations remained	n/a
	Jan 03 2021 09:44 PM	affordable day care	n/a
124	Jan 03 2021 09:42 PM	office buildings	n/a
		I would like to see more safe roads and streets for	
125	Jan 03 2021 09:39 PM	cars.	n/a
		When I clicked Seniors housing I didn't mean the	
126	Jan 03 2021 09:25 PM	'for profit' model	n/a
		Co-working spaces, affordable commercial spaces	
		for startups and incubators, small business office	
127	Jan 03 2021 08:13 PM	space	n/a
128	Jan 03 2021 08:03 PM	Bicycle lanes	n/a
129	Jan 03 2021 07:59 PM	Smaller retail	n/a
130	Jan 03 2021 07:30 PM	Independent retailers	n/a
131	Jan 03 2021 11:23 AM	Daycares	n/a
		Small business ownership is critical; corporate	
		chains/franchises suck the character and vitality out	
132	Jan 03 2021 10:37 AM	of the neighbourhood.	n/a
133	Jan 03 2021 07:06 AM	A refreshed library; a performing arts space	n/a
		This is the perspective of a "tourist" that commutes	
		in. There are obviously important services I have	
134	Jan 03 2021 12:06 AM	left out because I do not live here.	n/a
	Jan 02 2021 10:01 PM	Shelters	n/a
136	Jan 02 2021 09:53 PM	Pubs and bars, music venues	n/a
	Jan 02 2021 04:21 PM	Libraries, live classical music performance spaces	n/a
	Jan 02 2021 03:11 PM	Arts & Culture	n/a
139	Jan 02 2021 03:09 PM	Arts & Culture	n/a
		None of these. Don't need poor, homeless and	
	Jan 02 2021 12:49 PM	drug addicts coming here	n/a
141	Jan 02 2021 10:28 AM	No bike lanes	n/a
		Social enterprises that engage residents,	
142	Jan 01 2021 06:51 PM	particularly from lower income areas	n/a
		I think the mix of services and amenities we	,
	Jan 01 2021 03:23 PM	currently have is great.	n/a
144	Jan 01 2021 11:55 AM	Better areas for walking.	n/a
	1 04 0004 44 ==	Independent (small business) retail, not just	,
145	Jan 01 2021 11:50 AM	'general' retail.	n/a

Respondents	Response Date	Other (please specify)	Tags
146	Dec 31 2020 02:36 PM	arts centres, theatres, for nightlife and brain health.	n/a
147	Dec 31 2020 01:00 PM	Don't focus on business, focus on peole	n/a
148	Dec 30 2020 08:39 PM	Public squares build community, not empty Parker yes	n/a
149	Dec 30 2020 06:35 PM	Schools ok if small, specialized. Seniors Housing perhaps, but unsure about long-term care. Gyms ok, community centres perhaps if not too large.	n/a
	Dec 30 2020 05:51 PM	We need a Beer Store!	n/a
150	Dec 30 2020 03.51 PW	We fleed a Beef Store:	II/a
151	Dec 30 2020 05:39 PM	Affordable Traffic flow of Goods and Services  Dog areas it allows socialization and gives	n/a
		community sense / neighbourhood feel-	
152	Dec 30 2020 04:02 PM	GREEEEN SPACE PLS NO MORE BLDGS	n/a
153	Dec 30 2020 02:39 PM	All the checked services are already in the neighbourhood.	n/a
154	Dec 30 2020 02:33 PM	Small shops like butchers, farmer's markets.	n/a
155	Dec 30 2020 02:09 PM	my answer assumes we will keep existing quantities of restaurants, grocery stores and retail.  Parks on the Danforth? No. There are enough	n/a
156	Dec 30 2020 01:33 PM	parks nearby	n/a
157	Dec 30 2020 11:47 AM	Daycares	n/a
158	Dec 29 2020 01:46 PM	Daycare centres, childcare drop-in centres for families, and for caregivers during the day. Also expansion of Toronto Public Library branches	n/a
159	Dec 29 2020 12:06 PM	Cafes	n/a
160	Dec 29 2020 09:28 AM	better access to Don River/ NO Walmarts or big box stores	n/a
161	Dec 26 2020 11:19 AM	Not for Profit seniors housing/ Long Term care.	n/a
162	Dec 24 2020 12:46 PM	Under open space, I would specifically like to see plazas/squares, like you see in Europe.	n/a
163	Dec 21 2020 10:45 AM	bakery	n/a
164	Dec 19 2020 02:43 PM	Animal-friendly spaces (this community has the highest concentration of dog ownership in the City, and dogs are as much a part of the community as their humans)	n/a

Respondents	Response Date	Other (please specify)	Tags
165	Dec 19 2020 09:43 AM	Spaces for grass roots activity like a weekly flee market like the European ones (non commercial vendors), public community gardens, spaces that create the feeling and pride of one's neighbourhood	n/a
166	Dec 18 2020 02:27 PM	pool	n/a
467	D = 47 2020 40:00 DM		/
107	Dec 17 2020 10:09 PM	theatre/music venues afordable retail space, drop-in programs, non-profit space (use section 37 \$ or whatever the new	n/a
168	Dec 16 2020 08:48 PM	version of that is)	n/a
169	Dec 15 2020 09:59 PM	Medical buildings (like the Albany Clinic) and theatres like the Coal Mine	n/a
170	Dec 15 2020 11:40 AM	The mix is fine as it is.	n/a
171	Dec 14 2020 08:16 AM	HOSPITALS	n/a
172	Dec 13 2020 09:39 PM	So far we have a cookie factory and backyard gardens in EY.	n/a
173	Dec 13 2020 04:18 PM	Small local retails, grocery stores and restaurants (no big chains). If you build a large building or high rise, have the developers build a school for the city	n/a
	Dec 13 2020 03:58 PM  Dec 13 2020 01:58 PM	another library/flexible space Ensure that future development is required to provide main floor commercial extending to the rear lane (not just stubby commercial spaces suitable mainly for coffee & fast food shops (as we see throughout Toornto - we are losing opportunities for other types of retail.	n/a n/a
176	Dec 13 2020 10:08 AM	Cultural space (arts, performance)	n/a
177	Dec 13 2020 03:48 AM	servicing of laneways (alley ways)	n/a
	Dec 12 2020 06:59 PM	Places of Worship	n/a
	Dec 12 2020 04:07 PM	clinics	n/a
	Dec 12 2020 01:50 PM Dec 12 2020 09:40 AM	On street parking EV charging stations.  Small food vendors, small businesses paying affordable rents	n/a n/a
182	Dec 12 2020 07:23 AM	Library	n/a
183	Dec 12 2020 03:01 AM	Ground level commercial store front	n/a

Respondents	Response Date	Other (please specify)	Tags
		All of the above are important in a community. There is already sufficient density in some services and amenities along some of these streets, and poor or low services and amenities on streets	
	Dec 11 2020 11:40 PM	further to the east.  The Community is very well rounded, served and at capacity as far as amenities and businesses are concerned. That is why it is so popular in the first section being studied. The last two sections are a mess from the post war build. Flat and boring with no trees, flowers or good retail because there is no	n/a
185	Dec 11 2020 10:05 PM	demand.	n/a
186	Dec 11 2020 09:36 PM	Fully accessible parks, outside gym equipment	n/a
187	Dec 11 2020 08:38 PM	Places of worship	n/a
188	Dec 11 2020 08:22 PM	We have several small green groceries and small grocery shops and fish, butcher, cheese shops and bakeries. Please no big grocery stores.	n/a
189	Dec 11 2020 08:20 PM	libraries	n/a
190	Dec 11 2020 08:16 PM	Child care	n/a
191	Dec 11 2020 07:46 PM	Less gyms, otherwise I like it as it is This is a ridiculous question. All of these things are	n/a
192	Dec 11 2020 03:48 PM	currently present. Who would not want any of these things?	n/a
193	Dec 11 2020 12:45 PM	Bars & Dance clubs	n/a
194	Dec 11 2020 12:37 PM	Car and bike share. Bike shop. Library. Book stores	n/a
195	Dec 11 2020 11:24 AM	Offices	n/a
196	Dec 10 2020 04:39 PM	Theatres/music and entertainment venues.  Arts and culture spaces (studios, galleries,	n/a
	Dec 10 2020 04:20 PM  Dec 10 2020 01:30 PM	theatre)  This is more general, but, I'd really like to see TDSB and CTDSB make school indoor (eg, gyms) and outdoor spaces much more available, with a change in attitude that doesn't treat permit requesters/holders as inconveniences, but, treats them as positive community users.	n/a n/a
199	Dec 10 2020 09:19 AM	Better transit (downtown relief line)	n/a

Respondents	Response Date	Other (please specify)	Tags
200	Dec 09 2020 07:43 PM	Fresh markets, outdoors, year round (nyc examples)	n/a
201	Dec 09 2020 06:42 PM	Food halls	n/a
202	Dec 08 2020 10:34 PM	Bike stores and bike repair	n/a
203	Dec 08 2020 04:16 PM	I want schools in the neighbourhood but not right on the Danforth	n/a
204	Dec 08 2020 03:45 PM	all of the above	n/a
205	Dec 08 2020 11:08 AM	Danforth needs to be a destination, institutional uses shouldn't be on the danforth especially if they don't bring a lot of pedestrian traffic ( aka religious buildings) they don't animate the public realm seniors housing is quite different from long term	n/a
206	Dec 07 2020 08:35 PM	care. Need assisted living. do not need age defined housing. Also shelters or drop ins.	n/a
		Opportunities for schools and kids to get involved in the community - I would very much like to see the roof of the TTC building along Greenwood be a living garden that schools and community centres could grow food on and have outdoor classes, for	
207	Dec 07 2020 07:58 PM	example	n/a
208	Dec 07 2020 05:35 PM	All of these exist here now.	n/a
209	Dec 07 2020 04:34 PM	Libraries!	n/a
210	Dec 07 2020 04:07 PM	When building condos, a much larger % of units with 3 or 4 bedrooms	n/a
211	Dec 07 2020 02:21 PM	Live Music @ the Danforth Music Hall If everything is on fire, save it first.	n/a
212	Dec 07 2020 01:11 PM	Community policing and cleanliness (bins etc )	n/a
213	Dec 07 2020 11:28 AM	All of the above.  Volunteer-run bike repair hubs, similar to	n/a
214	Dec 07 2020 10:38 AM	bikeSauce (not exactly retail - more like a community centre)	n/a
215	Dec 07 2020 10:36 AM	Despite having a massive population surge under the age of 10, no plans are being made for community centres and teen programs in the next 5-10 years.	n/a
216	Dec 07 2020 10:00 AM	bicycle stores	n/a
	Dec 07 2020 09:13 AM	outdoor open-air (maybe temporary) markets, food stalls and community gardens	n/a

Respondents	Response Date	Other (please specify)	Tags
	·	Just consider beauty, green space and art -	
218	Dec 07 2020 08:46 AM	character	n/a
219	Dec 06 2020 10:07 PM	Post office. Library. Gym. Hairdresser.	n/a
220	Dec 06 2020 09:53 PM	NO BIG BOX RETAIL	n/a
221	Dec 06 2020 07:13 PM	arts, offices, places of worship, generally most of the amenities that residents would need	n/a
222	Dec 06 2020 04:39 PM	Public workspaces like libraries. Requirements for buildings to build public green spaces.	n/a
223	Dec 06 2020 04:03 PM	Churches	n/a
224	Dec 06 2020 03:54 PM	Ensure Ontario Line is built to accommodate new transportation demand.	n/a
225	Dec 06 2020 02:57 PM	Swimming Pool. East York appears to be nearing the end of its lifespan.	n/a
226	Dec 06 2020 02:48 PM	Arts organisations: Theatre, Music Dance Venues	n/a
227	Dec 06 2020 01:47 PM	INDOOR ICE RINK	n/a
228	Dec 06 2020 11:16 AM	Boutique hotel	n/a
229	Dec 06 2020 10:46 AM	Please no more gyms	n/a
230	Dec 06 2020 08:59 AM	I mean, everything, except things related to cars. I don't think we need MORE parks and open spaces, we need to do better with what we have	n/a
231	Dec 06 2020 08:54 AM	I want it all but more parks and green spaces would be nice. High rents have pushed some businesses east of Chester area where I live which is also unfortunate.	n/a
232	Dec 06 2020 08:11 AM	Have you seen the current vacancy rate?	n/a
233	Dec 05 2020 05:53 PM	Banks	n/a
234	Dec 05 2020 02:23 PM	cinema, sports stores	n/a
235	Dec 05 2020 01:47 PM	This needs analysis. I do see any business owner considering the Danforth as an opportunity as present or for the next few years.	n/a
236	Dec 05 2020 01:19 PM	Art related activities, theatres, art galleries, etc.	n/a

Respondents	Response Date	Other (please specify)	Tags
		It sounds like you wish to make the Danforth look	
		like other main streets. It will loose it is character. If	
		you decide to do this, then you must allow a street	
		like Pape to make it the Danforth that was. Why do	
		you think everyone flocks to Niagara on the Lake or Main Street Unionville? It is because the city lacks	
237	Dec 05 2020 12:32 PM	these sort of beautiful spots. e	n/a
251	Dec 03 2020 12.32 1 W	Emphasize more green spaces. We have enough	II/a
238	Dec 05 2020 12:27 PM	retail and grocery stores in this area now.	n/a
		,	
239	Dec 05 2020 12:25 PM	Theatre, galleries, a complete community.	n/a
040	D 05 0000 44.40 AM	Anta an ana ana ana air an	
240	Dec 05 2020 11:48 AM	Arts spaces- music, visual arts, etc  When I say schools, I mean French language	n/a
		schools, in particular a 7-12 school that is	
241	Dec 05 2020 11:32 AM	equivalent to local English schools.	n/a
2-71	_ 55 55 E5E5   11.02   1111	- quit sie it is a la cari English contocio.	.,, এ
242	Dec 05 2020 11:18 AM	hockey rink	n/a
		entertainment venues ie piano and jazz bar, local	
		theatre for community and school events more	
		higher end retail like we used to have similar to	
0.40	D 05 0000 40.40 AM	Moss or antique dealers We don't have enough	-1-
243	Dec 05 2020 10:43 AM	retail we need more reason than food to go there.  The elimination of wasteful stores like the LCBO	n/a
244	Dec 05 2020 10:07 AM	and Shoppers	n/a
244	D 0 0 0 2 0 2 0 1 0 . 0 1 7 (W)	ана опоррого	11/4
245	Dec 05 2020 09:43 AM	Public transit	n/a
0.40	D 05 0000 00:44 AM		
246	Dec 05 2020 09:41 AM	art	n/a
247	Dec 05 2020 08:30 AM	art galleries, theaters	n/a
		Resources to support our community members,	
248	Dec 05 2020 08:24 AM	like safe spaces to use drugs or to go for help	n/a
240	Dec 05 2020 06:50 AM	We have everything we need.	n/a
249	Dec 03 2020 00.30 AW	we have everything we need.	II/a
250	Dec 05 2020 06:23 AM	Public Transportation improvements	n/a
251	Dec 05 2020 02:52 AM	Green space provided by housing devlopers	n/a
		No offense, but the public housing at Greenwood	
		and danfoethbus done all wrong. It's a tower of	
252	Doc 04 2020 11:22 DM	misery that kills the corner. Regent park is done	n/o
232	Dec 04 2020 11:33 PM	right.	n/a
253	Dec 04 2020 10:30 PM	Community garden plots	n/a
		Employment and institutional are missing from the	
		mix, making life harder than necessary for	
254	Dec 04 2020 09:31 PM	businesses not enough of a lunch crowd.	n/a

Respondents	Response Date	Other (please specify)	Tags
		Fewer chains and more independent owned	
255	Dec 04 2020 09:28 PM	businesses.	n/a
0=0	D 04 0000 00 47 DM	T	
256	Dec 04 2020 09:17 PM	Theatre, small performances spaces  More diversity in restaurants/retail with a focus on	n/a
257	Dec 04 2020 08:30 PM	independents/small chains.	n/a
201	D00 01 2020 00:00 1 W	All of these exist here now that's what makes the	11/4
		area so fantastic. Keep the proportions similar and	
258	Dec 04 2020 08:23 PM	the development will go well.	n/a
		But these are already there on the Danforth and	
250	Dec 04 2020 08:05 PM	usefully serve the community. Hardly a profound	n/a
259	Dec 04 2020 06.05 PM	question! live theatre venues encouraged like Coal Mine and	II/a
260	Dec 04 2020 07:38 PM	Crow's	n/a
261	Dec 04 2020 06:58 PM	PARKING!!!	n/a
	D 04 0000 00 40 D14	# W FOOD OO OF	
262	Dec 04 2020 06:49 PM	affordable, healthy FOOD CO-OPS	n/a
263	Dec 04 2020 06:46 PM	Dance studios, yoga centres	n/a
200	DC0 04 2020 00.40 1 W	More artists space and opportunities for them,	TI/CI
264	Dec 04 2020 06:36 PM	without art what are we?	n/a
265	Dec 04 2020 06:15 PM	Hotels	n/a
266	Dec 04 2020 09:34 AM	All of the above, with open spaces to increase	n/a
200	Dec 04 2020 09.34 AIVI	walkability.  A mall with a mix of small retail, but some well-	II/a
267	Dec 03 2020 10:22 PM	known big retailers too ex. Walmart, Winners, etc	n/a
268	Dec 03 2020 07:58 PM	Childcare, cooperative spaces	n/a
000	D 00 0000 00:07 DM	Flag woodests	1-
269	Dec 03 2020 02:27 PM	Flea markets	n/a
270	Dec 03 2020 01:38 PM	daycare	n/a
	= = = = = = = = = = = = = = = = = = = =	,,	,
271	Dec 03 2020 01:27 PM	Daycares	n/a
	<b>D</b> 00 0000 00 000	Extension of protected bike lanes to at least	,
272	Dec 03 2020 01:00 PM	Victoria Park	n/a
		more office spaces, mixed use buildings, much more rental apartments and condos with mised in	
273	Dec 03 2020 12:45 PM	low rental oppertunities.	n/a
274	Dec 03 2020 10:10 AM	Playgrounds for young and old	n/a
	D 00 0000 00 50 41		,
275	Dec 03 2020 09:52 AM	All types of housing (except single family)	n/a
276	Dec 02 2020 06:23 PM	Everything here is fine for the community just not necessarily ON danforth	n/a
210	2 3 3 2 2 2 2 0 0 0 . Z 0 1 1VI	110000001111 OTT GAITHOUT	1 1/ G

Respondents	Response Date	Other (please specify)	Tags
277	Dec 02 2020 01:20 PM	Focus on the goal of the "15 minute city"	n/a
	Dec 02 2020 12:39 PM	Dense housing, so that opportunities both of the Danforth itself, as well as its existence atop the immensely underused transit infrastructure below, are available to all.	n/a
279	Dec 02 2020 10:18 AM	urban gardens like the Big Carrot's roof top garden !!!	n/a
280	Dec 02 2020 10:12 AM	Seniors housing clearly has to change. The deaths in LTC due to COVID are appalling. Perhaps more city owned, neighbourhood based seniors housing would be better. Schools if needed, but there are a lot of schools.	n/a
004	D 00 0000 00:50 AM	abild a sure and an	/ -
281	Dec 02 2020 08:52 AM	child care centres	n/a
282	Dec 02 2020 12:52 AM	Easy and free parking	n/a
283	Dec 01 2020 11:01 PM	daycare	n/a
284	Dec 01 2020 09:41 PM	Low-rise condos suitable for seniors who live in the area to age in the community. Desperately needed.	n/a
285	Dec 01 2020 09:26 PM	Small office space	n/a
286	Dec 01 2020 09:06 PM	These things are consistent with current characterCo	n/a
287	Dec 01 2020 08:32 PM	it has all those above already - historic retail feel is great	n/a
288	Dec 01 2020 06:22 PM	4 lanes of traffic, remove the bike lanes	n/a
289	Dec 01 2020 05:54 PM	Accessible transit	n/a
290	Dec 01 2020 04:14 PM	Family housing	n/a
	Dec 01 2020 02:40 PM	I would say all of the above should be considered, although I don't know about the need for schools since I don't have school-aged children.	n/a



**Community Meeting 3 Survey Results** 

## Q 41. What approaches should be considered in planning for more affordable housing?

(e.g. encourage affordable housing in all new development programs and incentives to encourage affordable housing, other?)

Answered 923 Skipped 1604

Respondents	Response Date	Responses	Tags
		at a level that still allows projects to pencil out -	
		and then approving as many of these	
		developments as is practical. This seems like the	
		most feasible way to get as many affordable units	
		built as possible, lacking renewed federal	
1	Jan 25 2021 12:13 AM	government funding for affordable housing.	n/a
•	In 04 0004 07:40 DM	encourage affordable housing in all new	
	Jan 24 2021 07:43 PM	development programs!	n/a
		Expand as-of right for multi-unit housing to several blocks north and south of danforth (and east/west	
		of pape) making it easier for existing homeowners	
		to add rental units when renovating and to allow for	
		existing single-family properties to be developed	
		as multi-unit. With planned subway extension,	
		pape/danforth is going to have exceptional transit	
		access. Danforth and pape/danforth should be a	
3	Jan 24 2021 05:40 PM	priority area for cracking the affordability question.	n/a
		make it mandatory for all new developments to	
4	Jan 24 2021 04:45 PM	have affordable housing	n/a
		Affordable housing should be very close to reliable	
		transit or bike lines as people are less likely to	
5	Jan 24 2021 01:55 PM	have a car than in market value condos	n/a
		supply. Prices are out of control due to limited	
		supply. Consider both market and non-market	
		approaches. For the market, reduce barriers to	
		intensification - more density, as of right; fewer	
		parking requirements, as of right; easier to sever	
		lots, as of right; more height, as of right. For a non-	
		market intervention, consider doing more to	
		support housing co-ops, and setting more funding	
		towards building city supported housing. If we can	
6	Jan 24 2021 12:53 PM	spend billions on the gardener for people who don't even live in the city, we can spend billions on	n/a
0	Jan 24 2021 12.00 FW	even live in the city, we can spend billions on	11/a
		Encourage developers to limit "luxury" builds by	
		restricting amenities, encouraging community	
		centres and local businesses to act as the	
		amenities for residents. Think not just about the	
		low-income population but also the middle-income	
		who are being squeezed out of the city. I make	
		65K/year and my future is looking increasingly like	
		I will be spending a decade of life savings on a 300	
		sqft studio shoebox I say this not just in a self-	
		serving way, it was identified by Vancouver's	
		former chief planner as a major oversight in their	
		planning policy (highly recommend his book	
7	Jan 23 2021 07:25 PM	"Vancouverism" for CoT staff).	n/a

Respondents	Response Date	Responses	Tags
		Mandate affordable housing in any medium to	
		large developments, such as more than 3 storeys.	
		Encourage and incentivize development and	
8	Jan 23 2021 02:01 PM	sustainability of private boutique retail.	n/a
		Mixture of increased supply in market and below-	
9	Jan 23 2021 11:44 AM	market level housing and rentals.	n/a
		Encourage affordable (and TCHC) buildings (with	
40	1 00 0004 00 40 DM	mixed income people), mixed use buildings in	,
10	Jan 22 2021 09:49 PM	neighbourhoods rather than just main streets.	n/a
		Provincial funding for affordable housing.	
44	I 00 0004 00:00 DM	Expanding mid-rise zoning into the bloody	-1-
11	Jan 22 2021 09:09 PM	'neighbourhoods'	n/a
		Give people rent vouchers instead and let them	
		decide where they want to live, anywhere in the	
12	Jan 22 2021 06:09 PM	city or province. The market will build them where it makes sense.	n/a
12	Jan 22 2021 00.09 FW	I'm all for affordable housing -encourage it!□	II/a
13	Jan 22 2021 04:58 PM	Till all for allordable flousing -effcourage it:	n/a
10	0411 22 202 1 04.30 1 W	No luxury condos. Well-built condos and affordable	11/4
14	Jan 22 2021 01:06 PM	rentals are best.	n/a
	0411 22 202 1 0 1.00 1 W	Ensure people are not abusing the affordable	11/4
15	Jan 22 2021 10:52 AM	housing.	n/a
	0411 <u>22 202 1 10102 7 1111</u>	Allow more development in the yellow belt	117 CA
		(Designated Neighbourhoods) and allow	
16	Jan 22 2021 10:38 AM	homeowners to sell to developers	n/a
		Use all available policy tools to push harder for	
		both affordable rental and affordable home	
		ownership. Provide incentives for property owners	
		of low-rise buildings to develop them into mid-rise	
		buildings with a percentage dedicated as	
17	Jan 22 2021 12:54 AM	affordable housing.	n/a

Respondents	Response Date	Responses	Tags
		I am not exactly sure whether affordable housing really needs to be a measure. I do not like the concept of purely affordable housing as they often result in degradation in the long run with the lack of maintenance. Instead, maybe build regular and luxury buildings, but offer landlords some sort of incentive to reserve a certain number of apartments for affordable housing. But I worry about areas becoming a slum, especially since we live so close. Maybe the city could offer to back the bonds issued by builders to allow for some properties to be rented for affordable housing, while others are at full market rate. In this way, it would reduce the overall costs for landlords and pass along the savings in rent. Alternatively, offer tax incentives to keep some of the units as affordable housing. This model is seen in New	
18	Jan 21 2021 09:52 PM	York City, which is used to great success.	n/a
20	Jan 21 2021 09:25 PM Jan 21 2021 06:33 PM	Mandate affordable housing units in new developments and not keep them as a standalone building. incentives to encourage affordable housing	n/a n/a
21	Jan 21 2021 04:46 PM	Laneway houses should be approved easier!	n/a
22	Jan 21 2021 04:37 PM	Well-integrated into mixed new development, preserving existing housing stock by discouraging reno-victions and rezoning away from residential uses	n/a
22	Jan 21 2021 02:53 PM	Absolutely include affordable housing in all new development areas, and if any subway stations (e.g. Pape) are identified as a PMTSA, then absolutely instituting inclusionary zoning in that area. Any and all incentives to include affordable housing, including whatever can be developed	n/a
23	Jan 21 2021 02.55 FW	under the incoming Community Benefits regime.  Establish a minimum percentage of new housing	n/a
	Jan 21 2021 12:13 PM	as affordable; provide incentives  Mandatory inclusion of affordable units and especially deeply affordable units or rent-geared-to-	n/a
	Jan 21 2021 09:43 AM	income units	n/a
	Jan 20 2021 09:31 PM Jan 20 2021 09:29 PM	Housing above street level.  Require new affordable housing, and where not possible, use incentives	n/a n/a
		I think affordable housing needs to be a priority and feel strongly that it should be included in all new development programs. I support incentives to encourage it wherever possible. It is an urgent	
28	Jan 20 2021 08:39 PM	need.	n/a

Respondents	Response Date	Responses	Tags
	·	Mandate it as a percentage in all developments,	J
29	Jan 20 2021 03:23 PM	interspersing it across all areas.	n/a
		Maintain policy intent of the Official Plan and set	
30	Jan 20 2021 02:46 PM	quotas relative to permitted density.	n/a
31	Jan 20 2021 01:58 PM	Encourage affordable housing that is incorporated into the design of new development, rather than separated (like the buildings in Regent Park, where it is very clear by design what is affordable and what is not)	n/a
32	Jan 20 2021 01:54 PM	Allowing for great height & density with the condition of including a component of affordable housing is a win-win for the residents, neighborhood, and the entire city now and in the future.	n/a
33	Jan 20 2021 01:35 PM	reduce parking requirements, reduce development charges to provide affordable housing	n/a
		Mix the housing with private housing dont create a	
34	Jan 20 2021 11:33 AM	ghetto. provide aspiration to people.	n/a
35	Jan 20 2021 11:23 AM	Should be a % of units in all new builds. Should be completely integrated with development.	n/a
36	Jan 20 2021 11:12 AM	subsidizations, or work-to-own/rent scenarios.  People often have time and skills. Involve the community, especially those more in need of affordable housing, in the development of these projects through direct employment.	n/a
0.7	L 00 0004 00-00 AM	Make it a condition if anyone wants to build	1-
37	Jan 20 2021 09:00 AM	something that isn't allowed as of right	n/a
38	Jan 19 2021 09:19 PM	Zone for affordable housing to always be included in new builds - ensure all units are wheel chair accessible, not just ground floor. Do not allow build permits for companies to build only unaffordable housing. Ensure new builds are eco-friendly to reduce hydro costs to future residents.	n/a
		Allow more density and height in return for	
39	Jan 19 2021 08:59 PM	providing more affordable housing.	n/a
40	Jan 19 2021 08:45 PM	Mandate a percentage of affordable housing in every building so it's spread out and we don't end up with neighboirhoods crammed with shelters. People should be given dignity to live where everyone else does	n/a
		REQUIRE a set appropriate percentage of affordable housing in all new developments, not just encourage. It should be onsite, not relegated	
41	Jan 19 2021 08:13 PM	to some affordable housing-only area elsewhere.	n/a

Respondents	Response Date	Responses	Tags
		Purpose-built rental (market) first, gets a waiver on parking minimums; subject to certain affordability requirements, additional incentives such as waiving charges/fees, or a bonus floor in height. On RGI housing, some increase is required as well. A strong focus on Co-ops, non-profits and small to mid-sized developments. Consider the Danforth as part of helping to revitalized/intensify etc. some existing nearby TCHC housing. (ie new buildings on Danforth allow existing ones to be replaced/renewed etc.) Make sure to consider air rights over existing subway stations, and Green P lots. As part of the former, make sure to secure increased capacity for the stations wherever needed (Broadview, Pape, Coxwell and Woodbine in particular). Also examine needs for additional station entrance/exits are part of said redevelopments. Particularly an entrance/exit for Broadview at the western side of its platform if	
42	Jan 19 2021 05:51 PM	possible. It all depends on the type of people, businesses	n/a
43	Jan 19 2021 02:44 PM	and location, in the area of the proposed building.  A mix of interesting designs and varying size units -	n/a
44	Jan 19 2021 02:43 PM	from tiny homes, laneway homes, to mid-rise rentals, rentals for families; community gardens where folks can meet and share.	n/a
45	Jan 19 2021 10:07 AM	Affordable Housing should be non-profit or co-ops. City should provide opportunity to build above TTC stations, schools, community centres.	n/a
	Jan 18 2021 09:07 PM	require affordable housing; engage in new programs for affordable housing (rent to own, etc.)	n/a
	Jan 18 2021 07:32 PM	Co-op housing  Smaller apartments built throughout the city. Even townhouses, duplexes. THROUGH OUT the city. The City should be purchases lots and building. They could in turn sell the property with conditions on rent and future sales/builds. This should be a	n/a
	Jan 18 2021 07:31 PM	different model than "low income housing".  Housing that is affordable for a person on ODSP.  Not institutional begins. Preserve the assist mix	n/a
	Jan 18 2021 06:04 PM	Not institutional housing. Preserve the social mix.  Promote affordable, large, three-bedroom	n/a
	Jan 18 2021 05:26 PM	Rather than incentives, consider implementing city	n/a
51	Jan 18 2021 05:16 PM	policies that require affordable housing.	n/a

Respondents		Response Date	Responses	Tags
_		Jan 18 2021 05:13 PM	Get a job. Save money and buy a house.	n/a
			encourage affordable housing in all new	
			development programs and incentives to	
5	53	Jan 18 2021 02:47 PM	encourage affordable housing	n/a
			all new developments should provide 30%	
5	54	Jan 18 2021 01:41 PM	affordable units	n/a
			How do you make housing affordable on a main	
5	55	Jan 18 2021 11:03 AM	street as Danforth?	n/a
			Increase property taxes on places under 1000	
			square feet, Increase incentives to build rental	
5	56	Jan 18 2021 10:13 AM	units with 2 and 3 bedrooms	n/a
			Towers and other forms of siloed residential living	
			should be avoided even if they offer affordable	
5	57	Jan 18 2021 10:07 AM	housing opportunities.	n/a
			Incentives: reduced property taxes; reduced city	
			fees; promote/praise/publicize helpful builders and	
			developers; use these same outfits when	
			partnering on city-own land	
			developments/changes; expedited services for	
			them (water hook-up, inspections, etc); advanced	
			procurement network so they have access to good	
			quality resources at good prices for their	
			build/conversion project; □ FEES for units that are not affordable (ie. the rents	
			I am seeing already on the brand new laneway	
			houses 2 blocks from my house is terrible, very	
			high, very unaffordable. \$2500/mo. How does this	
			help the city? Seems to only help 1 x builder and 1	
			x homeowner It was a nice idea but safeguards	
5	58	Jan 17 2021 11:22 PM	are needed moving forward.	n/a
			subsidize units in existing apartments; enable	
			basement apartments; ensure new housing has	
5	59	Jan 17 2021 03:56 PM	some affordable units	n/a
6	60	Jan 17 2021 10:49 AM	UBI	n/a
			Yes, encourage through taxing development that	
			doesn't contribute to affordable housing stock. It	
			will have to be mandatory to meet the growing	
6	61	Jan 17 2021 12:04 AM	need.	n/a
			incentives provided to private developers to build	
6	62	Jan 16 2021 05:47 PM	more affordable housing.	n/a
			"Encourage" isn't strong enough. Permits should	
		1 40 0004 00 44 50	not be granted to projects that don't have a mixed-	,
6	53	Jan 16 2021 03:44 PM	income component.	n/a
			community land trusts and land expropriation,	
		lan 46 0004 04:04 DM	purpose built rental housing, don't give contracts to	nla
		Jan 16 2021 01:31 PM	billionaire private condo developers	n/a
		Jan 16 2021 11:35 AM	Incentives, mixed-use	n/a
6	96	Jan 15 2021 08:15 PM	We need more green space	n/a

Respondents	Response Date	Responses	Tags
	7 Jan 15 2021 07:06 PM	Co-ops	n/a
G	<b>3</b> Jan 15 2021 07:06 PM	Affordable housing in all development. Integrated  community hubs and services, active and public transit.	n/a
	Jan 13 2021 07.001 W	I much prefer mixed use including varieties of	II/a
69	Jan 15 2021 02:32 PM	housing options for all incomes	n/a
7(	Jan 15 2021 02:30 PM	Rezone the neighbourhoods for mid rise development	n/a
	Jan 15 2021 02:30 PM	encourage geared to income rental units	n/a
	<b>2</b> Jan 15 2021 01:29 PM	Allow for 0 car parking or increased height in exchange for affordable units. Possible development fee discount in exchange for affordable units	n/a
7;	3 Jan 15 2021 01:16 PM	Enforce a percentage of affordable units in all real estate developments. If the project is too small, under 5 new units then the developer must pay the city a percentage in revenue specially allocated towards affordable housing.	n/a
		Convert all TPL lots to affordable housing with TPL	
74	4 Jan 15 2021 12:57 PM	parking underground	n/a
		New condo development should have a portion mandated to be reserved for low income people. In some Scandinavian countries 30% goes to homeless or rent geared to income. Such public policy is needed if we actually want to solve the affordable housing issue.   Additionally housing should be for people to live in, exclusively, NOT as investment properties.	
7	Jan 15 2021 12:41 PM		n/a
		I would support a mandatory mixed housing plan. All new developments should reserve units for low-income/community housing mixed in with privately owned units. These units should not be "ghetto-ized" (ie separate entrance or barred from	
70	Jan 15 2021 12:07 PM	amenities either).	n/a
	7 Jan 15 2021 10:49 AM	Good-sized affordable housing units in new developments should be required.	n/a
78	Jan 15 2021 08:31 AM	Always have a mix of housing types	n/a
	Jan 14 2021 07:39 PM	Ensure affordable is based on peoples incomes and not on market prices so that units are actually affordable.	n/a
	Jan 14 2021 07:05 PM	not an area for affordable housing	n/a
8	Jan 14 2021 05:54 PM	More government capital investment.  i honestly have no idea as this is a kind of a	n/a
82	2 Jan 14 2021 05:19 PM	toronto-wide issue not just along the danforth	n/a

Respondents	Response Date	Responses	Tags
		Don't "encourage" it (or weakly incentivize) as if it	3.9
83	Jan 14 2021 05:06 PM	was an option, but mandate it.	n/a
		Public sector development since it is nearly	
		impossible to convince a private sector developer	
84	Jan 14 2021 03:58 PM	to build affordable housing	n/a
		It should be a live/work area that serves the needs	
		of all residents so they can thrive in their own	
		community, as well as welcoming others to	
85	Jan 14 2021 03:58 PM	participate in shops and restaurants.	n/a
		encourage affordable housing in all new	
86	Jan 14 2021 12:56 PM	development programs	n/a
		Mandate a percentage of space as affordable	
		housing or require community space to be made	
^=	I lam 40 0004 00 54 D14	available, for all midrise and large scale	- / -
87	Jan 13 2021 09:51 PM	developments	n/a
00	lon 12 0001 00:00 DM	A combination of private, public/private and public	n/-
86	Jan 13 2021 09:33 PM	choices should be considered.	n/a
		Stop growing the population and house prices will	
		stop growing the population and house prices will stop rising. Also, the larger the population the	
		more people will have to live in condos even if they	
		would prefer to live in a house with a backyard.	
		Population growth affects the size of our living	
		space, the way we live and the quality of our life.	
		A bigger population is not always better. As a rule,	
		the larger the city the smaller the living space and	
		the more expensive the cost of accommodation.	
89	Jan 13 2021 08:00 PM	Soon only the elites will be able for afford houses.	n/a
		We should maintain the character of the	
		community and commercial strip and avoid taller	
		buildings that will hurt the heritage character of the	
90	Jan 13 2021 03:40 PM	area	n/a
		I don't know. all these have been tried in the past	
		with relatively little success. Targeted rent support	
		stands a better chance as other options (e.g.	
		abolish rent controls, promote rental development)	
	Jan 13 2021 01:05 PM	are too hot politically to touch.	n/a
92	2 Jan 13 2021 10:16 AM	Well integrated into neighbourhood.	n/a
		Mandate it. Don't make it optional, and don't offer	
		percentages. Mandate 100% affordable housing.	
		Why would we want unaffordable housing? Moving	
		more rich people and foreign investors buying	
	l 40 0004 40 45 411	condos to leave empty won't make our area any	/
93	Jan 13 2021 10:15 AM	better.	n/a
		work on residential houses: allow increased	
		building density, taller houses on lots where there	
0.4	I lon 12 2024 40:06 AM	is more than two units, backyard houses, alley	n/c
94	Jan 13 2021 10:06 AM	houses.	n/a

Respondents	Response Date	Responses	Tags
		Definitely encourage affordable housing so that	
		families with ties to the neighbourhood can remain	
		there as they grow. this builds community which has intangible but great value. □	
		□	
95	Jan 13 2021 08:40 AM		n/a
		Affordable housing should take precedent over	
96	Jan 12 2021 09:16 PM	expensive multi story condominiums	n/a
		Extra density, typically by height shall be granted if	
0.7	Jan 12 2021 08:57 PM	developers will set aside a decent amount of	n/a
31	Jan 12 2021 00.57 PW	affordable housing. mandate affordable housing in all new	II/a
98	Jan 12 2021 07:42 PM	developments in exchange for increased height.	n/a
		ι oronto is in the midst of a nousing αποτααριίιτy	1 1 1 1
		crisis and we need to develop creative solutions to	
		address this crisis. It's affecting the diversity of our	
		community: the staff who work at the restaurants and stores on the Danforth are diverse and come	
		from different ethnicities, but the multimillion dollar	
		homes that surround the area are comprised	
		primarily of wealthy white residents. There are	
		more than thirty houses on my street and we have	
		two black residents and two Asian couples. This	
		does not reflect the diversity of Toronto's overall	
		community. Having people who provide services or run businesses in the neighbourhood would help	
		increase diversity. Consider partnerships with	
		developers/organizations that that are committed	
		to providing affordable homes (e.g. Options for	
		Homes) or providing new financial solutions to	
		support home ownership for low-income earners or	
		more diverse residents (e.g., through tenures that provide shared-ownership and rent-to-buy	
		options).	
		I think Jennifer Keesmaat's idea of developing	
		affordable housing on TTC sites is innovative and	
		would help to increase the amount of land	
		available for development. I would posit that some of the parking lots near the Danforth could also be	
		developed to create hybrid structures that integrate	
99	Jan 12 2021 07:41 PM	transit hubs, parking and housing. □	n/a
		Affordable housing in all new development	
		programs, housing co-ops, incentives for not for	
		profits to look at converting existing spaces into	,
100	Jan 12 2021 05:29 PM	housing	n/a

Respondents	Response Date	Responses	Tags
	·	Affordable housing should be a mandatory	
		requirement for larger developments, perhaps a	
101	Jan 12 2021 04:56 PM	percentage of the total square footage.	n/a
		If we had much larger densities, floor levels and	
		feature flagship developments, these larger	
		developments could accomadate more affordable	
102	Jan 12 2021 04:27 PM	housing as well.	n/a
		Integrate affordable housing in developments	
		across the city so people can live close to family	
103	Jan 12 2021 12:33 PM	supports.	n/a
		All new buildings should a have a percentage of	
104	Jan 12 2021 12:26 PM	units that meet this citeria	n/a
105	Jan 12 2021 12:09 PM	Taller buildings	n/a
		Perhaps a couple of years of tax grace when	
		developers ensure they have affordable units in	
		their buildings. Build healthy homes not unpleasant	
106	Jan 12 2021 11:55 AM	boxes.	n/a
		Repurpose office space to accommodate housing.	
		Work from home will be very popular going	
		forward. Why build more and disrupt everything	
107	Jan 12 2021 11:17 AM	when standing structures can be used.	n/a
108	Jan 12 2021 10:22 AM	Public land trusts to create affordable housing on public land, community land trusts, inclusionary zoning, build affordable housing on the surface lots that are along Danforth, incentivize developers to build medium-density housing (walk-ups, midrises) by making the development process easier and more affordable for them, ease the zoning bylaw and character restrictions that protect low-density neighborhoods and make it difficult for developers trying to build medium-density housing. Do not have affordable housing. The market should be allowed to have pricing that can be	n/a
109	Jan 12 2021 10:22 AM	sustained naturally - laissez-faire.	n/a
		Add transit capacity in Toronto. It will do the most	
		to help with housing costs. Please do not allow 8	
110	Jan 12 2021 10:15 AM	story buildings on the Danforth.	n/a
	Jan 12 2021 10:02 AM	Affordable housing needs to be included in all new development in the city. This would probably require density concessions to make it profitable for developers, which is fine.	n/a

Respondents	Response Date	Responses	Tags
440	lan 12 2021 00:55 AM	Inclusionary zoning, definitely. And affordable housing should be looked at in different ways: deeply affordable, normal affordable, slightly affordable, average rent housing, etc. Programs should be available to encourage all types of affordable housing. There are other ways to provide affordable housing as well, such as shared accommodations, which is becoming more popular around the world, and multi-generational housing types, which is also growing internationally. The City needs to open up to new ideas around affordable housing and keep that dialogue open and make fast changes to adapt to the changing trends to combat the affordable housing situation. It is not a one size fits all solution and if we keep look at it that way, the problem will never be solved	
112	Jan 12 2021 09:55 AM	and crisis will be ongoing.  Yes, but it should be a city by-law to enforce	n/a
113	Jan 12 2021 12:17 AM	developers to build affordable housing In 2021 affordable housing needs to be built to Passive House standards or close to that standard (see Hamilton ON, North End Landing building). This is the only way to end fuel poverty and ensure long-term sustainability. Simply building more of the same affordable housing in a rapidly	n/a
114	Jan 11 2021 11:56 PM	gentrifying city is not enough anymore.	n/a
115	Jan 11 2021 11:23 PM	consider building more high rise	n/a
116	Jan 11 2021 10:23 PM	Saturate the housing market by building more storeys. The 9-level maximum is dismal. 30 storeys should be the minimum.	n/a
117	Jan 11 2021 10:11 PM	Areas portioned off from Developers and designated Not for profit within their projects	n/a
440	Jan 44 0004 40 00 514	No!I'm sorry to say that but affordable housing brings a lot of problems in our neighborhood. We already have a few around and there were shootings and some murders that happened, you can take a look on police survey or on the news; I experienced that in a short period of time living in the neighborhood. Even doing what are you planning to do like making neighborhood looking pretty, etcif is not safe for the community or the neighborhood is uselessbecause who will want to	
118	Jan 11 2021 10:03 PM	spend time in an area that you may be killed?	n/a
119	Jan 11 2021 09:44 PM	necessarily need to be government housing. Perhaps co-op or scaled to household income.	n/a

Respondents	Response Date	Responses	Tags
		Less expensive amenities and less square footage	
120	Jan 11 2021 09:26 PM	might be more affordable.	n/a
121	Jan 11 2021 09:12 PM	Taller buildings = more units = more affordable housing. Also eliminate the stepback requirements, so that buildings don't need different floorplates for every storey, decreasing planning and construction cost, increasing the amount of development.	n/a
122	Jan 11 2021 08:49 PM	Much of the Danforth is underdeveloped, especially given its proximity to transit. We should allow for greater development of mid and high rise buildings close to transit. I currently rent and would love to own a residence in the area but cannot afford low rise single family homes and cannot	n/a
122	Jan 11 2021 00.49 PM	find any suitable condo.  Inclusionary zoning, incentives to developers, encouraging/providing incentives for homeowners to modify their homes to include more units, making it easier for groups to develop cooperatives and cohousing, and also considering the rest of the neighbourhood for intensification of housing development to reduce pressure and lower development costs (i.e. look to places like Vancouver that develop in a radial out from transit stations – subway stations should not be	II/a
123	Jan 11 2021 08:46 PM	surrounded on 3 sides by SFHs).	n/a
124	Jan 11 2021 08:32 PM	Loosening zoning should help reduce housing costs by increasing supply. Makes sense that developers should be required to include affordable housing units in return for permission to build higher.	n/a
125	Jan 11 2021 08:29 PM	Keeping building heights so low along a major avenue and subway line will keep property prices very high and unaffordable. The city should be considering affordability for not just lower income family but for middle income families too.	n/a
	Jan 11 2021 08:27 PM	Perhaps as of right should be 6 or 7 storeys and the 8th or 9th only permitted if at least= one floor of affordable rental housing. Land "cost" component becomes \$0 for the incremental units.	n/a
127	Jan 11 2021 08:25 PM	Mixed use; co-ops. Do not turn Danforth into a 'gritty' destination fueled by drugs and crime and range of social issues.	n/a
128	Jan 11 2021 08:20 PM	consider a "Co-housing" community in a few of the buildings. More rentals and fewer condos.	n/a
129	Jan 11 2021 08:19 PM	Mandate new developments to include affordable housing	n/a

Respondents	Response Date	Responses	Tage
Respondents	Response Date	Provide incentives to include 10% of space for low	Tags
130	Jan 11 2021 08:15 PM	income housing.	n/a
130	Juli 11 2021 00.101 W	The best way to make housing more affordable is	11/4
		to maximize as-of-right market housing both on the	
131	Jan 11 2021 08:07 PM	Danforth and nearby.	n/a
101	23 1. 2021 00.07 1 101	I think affordable housing should be interspersed	,
132	Jan 11 2021 07:45 PM	throughout the neighbourhood and buildings.	n/a
		Higher residential tax rates to fund less well off	,
133	Jan 11 2021 07:41 PM	residents based on income needs.	n/a
-		None. Affordable housing should not be added to	. =
134	Jan 11 2021 07:35 PM	the already established community.	n/a
		A mix of CMHC co-op housing, non-profit housing,	
		together with City of Toronto Housing integrated	
135	Jan 11 2021 07:34 PM	with private sector residential.	n/a
		Anyone who builds MUST include a % of units at	
136	Jan 11 2021 06:55 PM	lower rent, permanently, like in the past.	n/a
		Encourage, and increase laneway housing to	
		increase density, utilizing existing roads/lane ways,	
		while increasing property value, with close access	
		to existing amenities such as parks, schools,	
137	Jan 11 2021 06:40 PM	transit, etc.	n/a
		dramatically increase taxes on vacant and empty	
	Jan 11 2021 06:32 PM	properties, coop housing, laneway housing,	n/a
139	Jan 11 2021 06:30 PM	Mixed mode, mixed-income zoning & buildings.	n/a
		more family friendlyhigh rise-mid rise keep	
		people contained and does not allow for	
	. ,,	community interaction given how the Danforth is	
140	Jan 11 2021 04:40 PM	structured.	n/a
		Encourage and incentivize affordable housing in all	
	1 44 0004 04 40 514	new development proposals; these developers to	,
141	Jan 11 2021 04:12 PM	work with community groups	n/a
		forget encourage, create hard regulations	
		mandating developers build a decicated amount of	
		affordable units, and additionally, ensure they are	
		heavily taxed to partially pay for local services and amenities. Developers have profited at the	
		expense of millions - we need to take their rat	
		claws out of this city, and their interests should be	
		the very last considered (if it all) when we discuss	
		and debate what the future of our community looks	
142	Jan 11 2021 03:54 PM	like	n/a
172	54.7 1 7 202 1 00.0 1 1 W	Every development should have a unit or two	11, 4
		designated as affordable so that it is integrated -	
		as opposed to stand alone □	
143	Jan 11 2021 03:53 PM		n/a
. 10		Not sure what you mean by affordable housing?	. =-
144	Jan 11 2021 03:48 PM	Subsidized housing?	n/a
		<u> </u>	

Respondents	Response Date	Responses	Tags
		Number of units to require inclusionary zoning should be reduced for this area. Large scale projects are generally not appropriate here, but there are few other ways to ensure affordable housing. Non-profits and co-ops should specifically	
145	Jan 11 2021 03:43 PM	be included in planning study and implementation.	n/a
		Would change language and objective to "require affordable housing in all new development and incentivize affordable housing"; would add child	
	Jan 11 2021 03:21 PM	care to that requirement list as well	n/a
147	Jan 11 2021 03:10 PM	Not a fan of affordable housing on main avenues.	n/a
148	Jan 11 2021 02:24 PM	Cooperative Housing opportunities, mixed-income housing	n/a
149	Jan 11 2021 01:54 PM	These are just ideas: □ - A mixed percentage of units between 40-50% for affordable housing. □ - Modular housing is a good start but look into 3D built housing for the future, whether it's a cheaper and viable option to the area to make housing cheaper. □ - This one may not be as genuinely effective but have a housing lottery like what was done with the new condo developments in regent park for affordable units. □ □ I'm not entirely sure about this other idea but I think 97sqft is the bare minimum for 1 person for living, sleeping, eating according to the city bylaws. Maybe create units that are smaller but much more organized to accommodate more affordable units. Rooms like tiny wet bathrooms, tiny kitchenettes, and enough space to fit a bed with a small closet. □ If family-sized units are needed, add 4 square meters or more per person to meet the minimum square footage needed to match the bylaw. Plus, the height per storey should be at least 12ft. This way, space is not wasted and storage can be built upwards.	n/a
	Jan 11 2021 01:34 PM	Affordable housing	n/a
	Jan 11 2021 12:09 PM	Accessibility and green spaces, human traffic considerations	n/a
	Jan 11 2021 09:04 AM Jan 11 2021 08:48 AM	Incentives to encourage affordable housing and monetary support for first time homebuyers Increase density!	n/a n/a
	Jan 10 2021 05:22 PM	Percentage on new development should go to affordable housing	n/a

Respondents	Response Date	Responses	Tags
- sopomaonto	nooponoo-bato		
		The city should take leadership in mandating the	
155	Jan 10 2021 03:54 PM	creation of affordable housing - not "encouraging".	n/a
		Use an integrated approach like the regent park	
156	Jan 10 2021 03:23 PM	buildings	n/a
		Mix in affordable housing so it does not look	
		different from other housing. We all deserve a nice	
		place to live, we do not want to stigmatize anyone, and no one wants eyesores or ugly dilapidated	
157	Jan 10 2021 01:20 PM	buildings in their neighborhoods.	n/a
107	0411 10 2021 0 1120 1 111	If affordable housing incentives are given to	11,4
		developers ensure new builds are mixed-use (build	
		residential above retail, schools, community	
		centers etc.) Don't build quick-fix, poor quality	
		rooming houses that fall quickly into disrepair. It's	
		just as important to give incentives to affordable	
150	Jan 10 2021 01:07 PM	home buyers to encourage pride in ownership to share in the upkeep.	n/a
150	Jan 10 2021 01.07 FW	знате III ите иркеер.	II/a
		Yes, implementing affordable housing with seniors	
		homes and new developments. Where else would	
		you find the space for affordable housing if you	
		don't implement them in new builds? Seniors in our	
	1 40 0004 40 40 DN	community should have great access to shops,	,
159	Jan 10 2021 12:19 PM	doctors, grocery with some green space.	n/a
		Avoid creation of ghettoization. Affordable housing	
160	Jan 10 2021 11:49 AM	should be integrated as it is in Lawrence Park. I hope we've learned this lesson.	n/a
100	0411 10 2021 11. <del>13</del> AW	All development should be minimum 10 storeys.	11/4
		we should allow development to be 20% higher if	
		10% of the additional 20% is provided as	
161	Jan 10 2021 11:40 AM	affordable housing	n/a
		There should always be affordable housing options	
162	Jan 10 2021 09:52 AM	with every condo development.	n/a
400	lon 40 0004 00.55 AM	Require a percentage of geared to income units in	n la
163	Jan 10 2021 08:55 AM	any new development.	n/a
		Incentives for affordable space for housing & small	
		businesses in all developments.Reduce property	
164	Jan 09 2021 11:19 PM	taxes n other incentives for small businesses	n/a

Respondents	Response Date	Responses	Tags
		I am unfamiliar with the powers of the city vs the province. However, I would like to see the City say to developers that they MUST include X% affordable housing or not get approved. We must also address the lack of controls over the retail rental controls, such that we can keep them affordable for "ma and pa" diversity to survive and	
165	Jan 09 2021 08:58 PM	retain the character and real nature of this area.	n/a
166	Jan 09 2021 08:32 PM	ensure mixed income levels in all housing	n/a
167	Jan 09 2021 08:11 PM	Upzone n'ghds too, not just the Danforth. Mid-rise on Danforth, multi-family low-rise up to 5 storeys everywhere in MTSAs. All development over 30 units should be 10% affordable.	n/a
168	Jan 09 2021 08:03 PM	why does the TTC demolish homes and put up a one-tiered accessible exit? this is a shocking waste of space why didn't the city put affordable housing in the sky above the ttc exit? (chester and donlands)	n/a
		How about mandate affordable housing in all new	
169	Jan 09 2021 07:41 PM	developments, and any buildings above 5 units	n/a
	Jan 09 2021 06:43 PM	allow laneway housing on private lanes/ allow legal work/studio space above residential garages for remote working	n/a
171	Jan 09 2021 05:21 PM	co-op funding	n/a
172	Jan 09 2021 05:21 PM	Lots of open free space outside of the Cory for affordable housing why not look elsewhere other than this already established area? Affordable housing brings with it a whole slew of other problems there is enough of that already here we don't need more.	n/a
173	Jan 09 2021 04:52 PM	Require significant inclusion of subsidized housing relative to market units. Encourage affordable rental housing for working class people rather than condo development.	n/a
	Jan 09 2021 03:27 PM	mixed-income developments.	n/a
	Jan 09 2021 02:24 PM	I am a supporter of blended housing i.e. rental and condo in same building as well as a mandated proportion of affordable/subsidized and or co op housing	n/a
176	Jan 09 2021 01:17 PM	Advance transit plans. The transit in this area is already overwhelmed. Schools are overwhelmed. Green spaces are overwhelmed. This area cannot support higher density.	n/a
177	Jan 09 2021 12:51 PM	Affordable housing within mixed building structures / new development.	n/a
178	Jan 09 2021 12:32 PM	Add subway capacity to enable more housing north of here. Reduce commute times.	n/a

Respondents	Response Date	Responses	Tags
	Jan 09 2021 09:02 AM	Inclusionary zoning.	n/a
		Street appeal and accessibility. Encourage	
		unique/boutique restaurants and retail. Try to	
180	Jan 09 2021 08:03 AM	manage the spread of franchises.	n/a
181	Jan 08 2021 11:25 PM	Childcare, homecare for seniors	n/a
		I like the idea of affordable housing within each	
		new development. Keeps the community diverse	
182	Jan 08 2021 08:26 PM	and accessible.	n/a
		Mandate replacement of affordable housing for	
		any new housing development that would	
		removes it. Eg if a low rise affordable housing is	
400		being replaced with a condo that condo should	
183	Jan 08 2021 07:32 PM	include the same number of affordable units	n/a
		encourage affordable housing in ALL new	
404	Jan 08 2021 07:16 PM	developments	n/c
104	Jan 08 2021 07:16 PW		n/a
		Encure developers set seide a certain percentage	
195	Jan 08 2021 06:59 PM	Ensure developers set aside a certain percentage of units in new development for affordable housing.	n/a
103	Jan 00 2021 00.391 W	All new buildings should have an allotment of	II/a
		affordable units. Limit foreign buyers that don't live	
186	Jan 08 2021 06:13 PM	here.	n/a
	Jan 08 2021 05:15 PM	TCHC owned housing units	n/a
107	0011 00 2021 00:10 1 W	Definitely encourage affordable housing but also	ı ı, a
		buildings should include green elements such as	
		green roofs water drainage storage, smart energy	
188	Jan 08 2021 02:34 PM	options	n/a
189	Jan 08 2021 12:03 PM	Minimum mandates	n/a
		I don't have expertise in this area so I guess I	
		would say, listen to affordable housing experts!	
		Incentives seem like an obvious measure, but if	
		there are more effective ways, then let's do it!	
		Affordable housing in this areas (and across	
190	Jan 08 2021 11:43 AM	Toronto) is essential and should be a top priority.	n/a
		Insist upon it! And make a commitment to 20% of	
40.4	lan 00 0004 40 54 414	units be small and inexpensive rentals - not to be	
191	Jan 08 2021 10:51 AM	rented by family members of the developers!	n/a
		Allow construction of smaller dwellings and	
402	Jan 08 2021 10:34 AM	intensification on neighbouring streets, not only Danforth	n/a
	Jan 08 2021 10.34 AM	make it mandatory for developers	n/a
	Jan 07 2021 08:59 PM	Mixed cost housing.	n/a
194	Jan 07 2021 00.33 PW	winted cost flousing.	11/4
		Can we put a lid on foreign landlords to discourage	
195	Jan 07 2021 05:18 PM	investors from buying and leaving suites empty?	n/a
193	5411 07 2021 00.10 1 W	invocations from buying and leaving suites empty:	11/4

Respondents	Response Date	Responses	Tags
		Keep neighbourhoods alive by promoting	
		multigenerational accommodation, as well as	
		ensure people are not pushed out of their	
196	Jan 07 2021 12:09 PM	neighboorhood, due to high cost.	n/a
		I don't know what affordable housing means;	
		however, could increase housing supply by letting	
		more homeowners build licensed residential suites	
		rather than have "affordable housing" buildings.	
197	Jan 07 2021 11:59 AM	These are generally eyesores.	n/a
		More mixed income buildings. I really think that	
		developers should have to have a percentage of	
		affordable rental units in buildings. We have seen	
400	Jan 07 2021 08:05 AM	time and time again that that creates the healthiest communities.	n/a
190	Jan 07 2021 00.05 AW		II/a
		I agree with the suggestions above. All new housing should include a segment of affordable or	
		rent-geared-to-income units. The 10-year waitlist	
		for existing, shabby TCHC buildings is	
		unacceptable. I will be dead before I get near the	
		top of the list, and am concerned if I lose my	
		current market-rent apartment (rent-controlled for	
		25 years), I won't be able to afford anything out	
		there now or in the near future. I subsist on a	
		meagre ODSP income and don't want to become	
199	Jan 07 2021 02:14 AM	homeless.	n/a
		With an affordable housing shortage, this should	
		always be considered where possible. I support	
		integration of affordable housing in all residential	
		developments versus designated community	
		housing buildings. Developers shouldn't need an	
200	Jan 06 2021 11:18 PM	incentive, this should be a city directive / by-law	n/a
		Mandate affordable housing in all new	
201	Jan 06 2021 08:46 PM	developments.	n/a
		Tax incentive to offer lower rental pricing (NYC has	
000	lon 06 2024 00:20 DM	an '80/20' program). Rent control for business to	nla
202	Jan 06 2021 08:29 PM	encourage variety and diversity.	n/a
		All rental and new build to own must have a decent	
203	Jan 06 2021 08:14 PM	percentage of deeply affordable accommodation.	n/a
	Jan 06 2021 05:59 PM	rising crime rates	n/a
	Jan 06 2021 04:31 PM	some mixed affordable housing	n/a
200	04.7 00 202 1 07.0 1 1 WI	Encourage affordable housing in new	11/4
206	Jan 06 2021 02:07 PM	developments	n/a
		Yes, I think affordable housing should be	
		considered in all new housing development and	
		beyond that, a way to house those living on the	
		street, who may need even more financial and	
207	Jan 06 2021 01:54 PM	social support to have a place to live.	n/a

Respondents	Response Date	Responses	Tags
	Jan 06 2021 12:10 PM	Community input	n/a
209	Jan 06 2021 11:01 AM	not sure but it's a very important issue	n/a
		Offer the housing to locals first. Too many times	
		rich fools snap up this 'affordable housing' and sit	
		on it before renting it at ridiculous prices. Please	
210	Jan 06 2021 10:08 AM	do not allow this to happen.	n/a
		Ensure there is social services in place for any	
211	Jan 06 2021 09:58 AM	affordable housing development.	n/a
		insist on affordable housing at all new	
212	Jan 06 2021 01:29 AM	developments.	n/a
		Affordable housing for families (adults plus	
213	Jan 06 2021 01:04 AM	children) rather than just for individuals	n/a
		Incentives to encourage affordable housing and	
214	Jan 06 2021 12:28 AM	affordable mid rise rental units.	n/a
		That is a very complex issue that I am not	
		competent to answer. Affordable Housing should	
		definitely exist but how you structure and enforce	
215	Jan 06 2021 12:04 AM	that is not something I can comment on.	n/a
		require (not encourage) affordable housing in all	
		new development programs. deeply affordable	
		(beyond 80% of market rates). encourage coop	
040	lan 05 0004 00:00 DM	housing through both incentives and by providing	2/2
216	Jan 05 2021 09:03 PM	expertise / guidance programs	n/a
		The city has failed at managing affordable housing. I'm not sure it is a recoverable	
217	Jan 05 2021 07:17 PM	consideration given how far behind we are.	n/a
	Jan 05 2021 07:17 PM	Allocate a percentage to affordable housing.	n/a
210	0411 03 2021 07.12 1 W	Encourage affordable housing in all new	TI/A
219	Jan 05 2021 06:46 PM	development programs	n/a
210	0011 00 2021 00. <del>4</del> 01 W	development programs	TI/ CI
		Operating agreements that encourage housing	
		providers to include a portion of units as affordable	
		housing (although not on the main strip of Danforth	
220	Jan 05 2021 06:27 PM	- perhaps side streets), e.g. tax incentives	n/a
221	Jan 05 2021 06:05 PM	mixed income housing	n/a
		_	
		Reduce residential property taxes. I am only	
		concerned about this aspect of 'affordable'	
		housing. My taxes pay for programs and groups I	
		have no say in and do not support. I am not	
		interested in being further gouged to put up	
		free/subsidized housing for someone else. Don't	
		like my opinion? Too bad. I pay the full cost of	
	I 05 0004 00 00 D::	home ownership and the City does nothing for me,	
222	Jan 05 2021 06:03 PM	no programs, no subsidies, no assistance. None.	n/a

Respondents	Response Date	Responses	Tags
224 225	Jan 05 2021 05:41 PM Jan 05 2021 05:20 PM Jan 05 2021 03:59 PM	Encourage creation of more housing units, especially family-sized units with 2+ bedrooms. It's really hard to find an apartment of that size in our neighbourhood that isn't in a high-rise or a house.  Co-ops  YES! More affordable housing	n/a n/a n/a
226	Jan 05 2021 03:55 PM	mixed housing with affordable and full pay	n/a
		You can increase the supply of housing by eliminating rent controls in the city. Increasing the supply of housing will cause rents to decrease. There will never be "affordable housing" as long as there are rent controls (see the relevant section on price controls in Basic Economics by Dr. Thomas Sowell). The term "affordable housing" is misleading. You should refer to this as government housing subsidized by increased	
227	Jan 05 2021 03:55 PM	property taxes for neighboring residents.	n/a
228	Jan 05 2021 03:26 PM	Market forces should determine affordable housing just as they should determine what businesses succeed and fail on the Danforth. NO SOCIAL ENGINEERING - you guys arent smart enough to do it.	n/a
229	Jan 05 2021 03:19 PM	Coop housing	n/a
230	Jan 05 2021 03:01 PM	Wow! Huge question. Government would have to be involved and you know how people react to that. I, personally, am not averse to having truly affordable housing (affordable defined in terms of worker earnings not in terms of real estate values in the neighbourhood) to be required by law in all future residential development and a legal requirement that a certain number of affordable rental accommodations be required, again by law, in every condo development.	n/a
		forcing affordable housing. no development unless	
232	Jan 05 2021 02:26 PM Jan 05 2021 02:16 PM	includes affordable housing.  Rent to buy incentivization, affordable rents, city maintenance of affordable housing to facilitate pride of property - just because you need subsidized housing does not mean it should not be beautiful. Treat people with dignity and respect and everyone benefits.	n/a
233	Jan 05 2021 02:12 PM	Yes, agreed	n/a
	Jan 05 2021 01:43 PM Jan 05 2021 01:18 PM	All new developments should include mixed income housing like Regant Park.  Don't know	n/a n/a
	3 750 252 1 5 11 15 7 101		, 🛥

Respondents	Response Date	Responses	Tags
		make more use of laneway housing to provide	
236	Jan 05 2021 01:13 PM	affordable housing	n/a
		Classes in how to gently evict tenants/ propose	
		alternate housing at same price point. Tie it to the	
		application   of a building parent and granting of a building	
227	Jan 05 2021 12:43 PM	of a building permit and granting of a building permit	n/a
231	Jan 05 2021 12.45 FW	Perhaps some lower rents, but, the landlord will be	II/a
238	Jan 05 2021 12:09 PM	compensated to bring the unit to market rent.	n/a
	0011 00 2021 12:00 1 W	continue considering a variety of density issues	TI, G
		that can fit within the existing residential	
		allotments. For example, the new development at	
239	Jan 05 2021 11:17 AM	Logan and Ainsworth, SW.	n/a
		just make it a requirement of receiving a building	
240	Jan 05 2021 11:14 AM	permit.	n/a
		Require and regulate new developments to keep	
		the area livable for all people, not just the wealthy	
244	Jan 05 2021 11:12 AM	as has occurred in other parts of the city where the	n/a
241	Jan 05 2021 11.12 AW	condo has been allowed to reign. re-define "affordable housing" - I don't think the	II/a
		current term is really affordable for low income	
242	Jan 05 2021 11:01 AM	families	n/a
		I don't want anymore 'affordable housing' and	, с.
243	Jan 05 2021 10:50 AM	shootings or robberies in my area	n/a
244	Jan 05 2021 10:32 AM	Crucial!	n/a
		A wide range of programs, including co-operative	
		housing developments, requirements for RGI as a	
0.45		portion of all new developments; shelter space and	,
245	Jan 05 2021 10:16 AM	SROs.	n/a
		Fund rent geared to income mixed income rental	
		housing. Set up supported housing for people with	
		mental health issues. and for disabled people.	
246	Jan 05 2021 10:11 AM	Consider making granny flats in lanes legal.	n/a
		Affordable housing requires adequate incomes to	
		afford the housing. Ask the Province for	
		permission to favour light assembly employers with	
247	Jan 05 2021 10:01 AM	zero property taxes for 5 years.	n/a
0.40	lon 05 2024 00:45 AA4	Mix of affordable with market price housing co-	n/-
	Jan 05 2021 09:45 AM Jan 05 2021 09:38 AM	existing together in the same location.  Make evidence-based decisions	n/a n/a
249	Jan 05 2021 09.30 AN	instead of encourage, MANDATE affordable	II/a
250	Jan 05 2021 09:30 AM	housing in new developments	n/a
200	55 55 252 1 55.55 7 NVI	require affordable housing in all new development	11, G
		over a certain size, programs and incentives to	
251	Jan 05 2021 08:56 AM	encourage affordable housing	n/a

Respondents	Response Date	Responses	Tags
		On our street and the one behind it there were city houses that sat vacant for 4 -5 years. The city needs to clean up the houses in their inventory or sell them and put that money toward affordable housing in new developments. At least 3 of the houses I mention are single family homes with 3 -4 bedrooms sitting vacant! Do not expect developers and landlords to pay for this when there is so much waste.	
252	Jan 05 2021 08:37 AM		n/a
253	Jan 05 2021 08:27 AM	Incorporate affordable units into existing builds as a requirement	n/a
254	Jan 05 2021 08:16 AM	I like it when affordable housing is integrated in a building and incentives are made to the developers. Support and incentives for not-for-profit providers	n/a
255	Jan 05 2021 08:14 AM	to build and run affordable housing.	n/a
	Jan 05 2021 07:50 AM Jan 05 2021 07:44 AM	Safety in seniors buildings with a mix of younger generations - management or close supervision of daily operations and policies to protect vulnerable people eg non smoking including cannabis?	n/a n/a
258	Jan 05 2021 06:53 AM	Not too much density pleasethe housing for low income people near Greenwood is ugly, massive and ghetto like. Mixed housing styles best.	n/a
259	Jan 05 2021 01:14 AM	Government built or co-op supported not market built and controlled	n/a
260	Jan 04 2021 11:47 PM	yes, this example is good. also encourage rentals as well as owned units	n/a
		Affordable housing should be mixed-use housing across income brackets, to continue to promote diversity. We don't need or want more condo development unless it's rent-to-own units where the occupants can look forward to ownership vs.	
	Jan 04 2021 11:46 PM Jan 04 2021 11:36 PM	perpetually renting. Co op housing buildings	n/a n/a
	Jan 04 2021 11:36 PM	Requirements that developers include some affordable housing (min. number of new units must be affordable)	n/a
264	Jan 04 2021 11:11 PM	Ending corruption	n/a
265	Jan 04 2021 11:01 PM	Encourage affordable housing in all new development programs.	n/a
266	Jan 04 2021 10:57 PM	All low and high rise residential building should have a affordable housing options.	n/a

Respondents	Response Date	Responses	Tags
		accessory housing, including mobile, in existing	
		stock□	
		ensure all future commercial space is convertible	
		to housing (as is required in parts of EU?)□ eliminate/reduce parking requirements, □	
267	Jan 04 2021 10:35 PM	tax rebate for renting out spare bedrooms	n/a
	Jan 04 2021 10:33 FM	Ensure it is not confined to a single area	n/a
200	0411 04 2021 03.42 1 W	I think I would be cautious with how much of any	11/4
		type of housing I put into a neighborhood. It really	
		shifts the character in unexpected ways. le cheap	
		housing that allowed for younger artistic folks	
		shifts a neighborhood one way, while cheap	
		housing with folks on the dole shifts it another	
269	Jan 04 2021 09:39 PM	way. I would prefer the former	n/a
		Encourage/require a subset of affordable housing	
270	Jan 04 2021 09:30 PM	in all developments.	n/a
		If housing was more affordable it would be less	
074	I 04 0004 00-40 DM	tempting to turn shops into homes. Small business	1 -
2/1	Jan 04 2021 08:49 PM	is what makes the community.	n/a
272	Jan 04 2021 08:45 PM	Decentralization: affordable housing dispersed in all Toronto residential areas.	n/a
	Jan 04 2021 08:45 PM	Co-op housing	n/a
213	Jan 04 2021 00.43 1 W	There should be a percentage of affordable	II/a
274	Jan 04 2021 08:39 PM	housing units in every block of units available.	n/a
	Jan 04 2021 08:24 PM	Mandated mix	n/a
		Buildings currently developed on Danforth and	,
		Greenwood, Woodbine and Danforth should be	
		build throughout the Danforth from Woodbine to	
276	Jan 04 2021 08:09 PM	Broadview	n/a
		Mandate a proportion of all new developments to	
	Jan 04 2021 07:46 PM	be affordable housing.	n/a
278	Jan 04 2021 07:45 PM	Yes to the example given above.	n/a
	I 04 0004 07 00 D11	The examples are good; it is important that people	
279	Jan 04 2021 07:38 PM	from all walks of life can live here.	n/a
		Not encourage: require, over a certain space.	
		Expand rent control and fine people for keeping places off the market and raising prices	
280	Jan 04 2021 07:38 PM	astronomically between renters.	n/a
	Jan 04 2021 07:36 PM	accessibility, transit, food security	n/a
		Mixed income housing. Coop housing using the old	5.
		Federal CMHC (s.98.1, I think) model. The current	
		city/provincial model for co-op housing and City	
		housing is conducive to ghettos with no control and	
		no way out. The old Federal program allowed for	
		self-management, actively stimulated volunteerism	
000	lon 04 2024 07:20 DM	and opportunities for growth and a sense of	n/a
282	Jan 04 2021 07:30 PM	ownership.	n/a

Respondents	Response Date	Responses	Tags
		Affordable hosuing. Reducing carbon foot print.	10.90
		Ride shares w smart cars. Electric charging	
283	Jan 04 2021 07:27 PM	stations. Discouraging use of transit by car	n/a
		Yes. We need to get serious about supplying	
		affordable housing for seniors, for newcomers, for	
		those who are presently homeless, for disabled	
284	Jan 04 2021 07:24 PM	adults.	n/a
285	Jan 04 2021 07:13 PM	Don't limit height	n/a
		encourage affordable housing	
		encourage wider diversity of torontonians □	
	. 04 0004 00 50 DM	encourage more cultural diversity of businesses□	,
286	Jan 04 2021 06:59 PM	encourage more inclusion of disable people	n/a
007	In 04 0004 00.50 DM	I disagree with the city's the goal of affordable	
287	Jan 04 2021 06:50 PM	housing	n/a
200	Jan 04 2021 06:47 PM	Credits for a small percentage of affordable units mixed with higher end units	n/a
200	Jan 04 2021 00.47 FW	All new developments should incorporate	II/a
289	Jan 04 2021 06:47 PM	affordable housing	n/a
	Jan 04 2021 06:46 PM	Laneway housing	n/a
200	0411 0 1 202 1 00. 10 1 W	Not just "incentives", fixed percentage of	11,4
		affordable housing units required for all new	
291	Jan 04 2021 06:41 PM	developments.	n/a
		No ideaI presume there are models already in	
292	Jan 04 2021 06:33 PM	use	n/a
		Mixed housing - all builders have to include a	
		number of affordable units to rent or buy. Maintain	
293	Jan 04 2021 06:26 PM	diversity.	n/a
		Affordable housing is Human Rights. Anything that	
	1 04 0004 00 00 DM	makes it happen should be considered. Approach:	,
294	Jan 04 2021 06:22 PM	Empathy.	n/a
205	lon 04 2024 06:14 DM	Reduce taxes for new builds that provide affordable units.	n/o
	Jan 04 2021 06:14 PM Jan 04 2021 06:09 PM		n/a n/a
	Jan 04 2021 06:00 PM	I'll leave that to the experts.  Offer more cooperative housing!!!	n/a
291	0411 07 202 1 00.00 1 W	Make it an incentive to build affordable housing.	11/4
298	Jan 04 2021 05:57 PM	No affordable housing- no building	n/a
		I don't know what the existing incentives or policies	,
		are, but condo developers should invest	
		significantly in affordable housing as well as the	
299	Jan 04 2021 05:55 PM	creation of new cultural and/or public spaces.	n/a
		Not sure, but encouraging affordable housing	
		especially closer to the ground floor for seniors and	
300	Jan 04 2021 05:53 PM	those with disabilities.	n/a
		Think holisticallynot every project needs to have	
		affordable units but overall they do need to be	
204	lan 04 2021 05:50 DM	spread throughout the avenue.□	n/o
301	Jan 04 2021 05:50 PM		n/a

Respondents	Response Date	Responses	Tags
	·	Innovation in design for smaller footprint living. To	
		help with affordability by purpose-designing	
		apartments that maximize the use of smaller	
		spaces (400 SF and smaller). Energy efficient	
		buildings that are designed to last decades with	
		low maintenance costs (we don't need more condo	
		type situations where the materials and design	
302	Jan 04 2021 05:50 PM	result in high costs to maintain).	n/a
		Affordable housing doesn't need to be on the	
		busiest street. In fact, calmer streets are better for	
303	Jan 04 2021 05:50 PM	that purpose	n/a
		There is affordable housing in this area, Bain co-	
		ops etc. Also Toronto closed down a house on	
		Pape which helped young single mothers get on	
		their feet and had daycare attached. Why did you	
		close this down and why is it still sitting there	
		empty - you do a lot wasting of money and hide	
304	Jan 04 2021 05:46 PM	behind the bullshit projects	n/a
		Offer incentives with housing design requirements	
305	Jan 04 2021 05:42 PM	to achieve a consistent character.	n/a
306	Jan 04 2021 05:41 PM	include affordable as part of new developments	n/a
		Require a certain percentage of EVERY	
		development to have below-market rates.	
		Encourage the construction of co-ops similar to	
		those in the St. Lawrence Market area.	
		Discourage small bachelor units, and require a	
307	Jan 04 2021 05:41 PM	minimum number of family suites.	n/a
		incentives for new builds; rent levels geared to	
		income + market rates for units incorporated	
308	Jan 04 2021 05:36 PM	together	n/a
		Legislating around AirBnB was good! Make it	
		easier to build on existing homes to accommodate	
		additional suites to be used as rentals, multi-	
		generational, multi-family living options.	
		Committee of adjustments has to remove	
		obstacles to reasonable requests. **Beautify** city	
		housing and for Pete's sake get the mix right re %	
		of different income levels. So many studies on this	
		— if the low income % is too high in a building or	
		area the middle income becomes too mobile	
		(frequent turnover) which flies in the face of why	
		you want the mix. So many studies on this from	
000	In 04 0004 05 05 D14	the U.S. The new Regent Park development got	
309	Jan 04 2021 05:35 PM	the mix wrong.	n/a
		Affordable, where one could buy their home and	
240	lan 04 2024 05:25 DM	have some sort of personal responsibility for it. Not	n/c
310	Jan 04 2021 05:35 PM	public housing	n/a

Respondents	Response Date	Responses	Tags
311	Jan 04 2021 05:35 PM	A good start would be to not build on one of the highest property value thoroughfares in the city. additionally, as someone in the design/construction industry, constructing in a dense area as the Danforth drives up construction costs from perspectives of poor access.	n/a
312	Jan 04 2021 05:35 PM	<ol> <li>Eliminate the wasting of money on frivolous pilots appeasing a small minority □</li> <li>In conjunction with (1) provide residents and business with lower fees (i.e. garbage, water, policing, property taxes) □</li> <li>Curb foreign ownership through surtaxes □</li> </ol>	n/a
313	Jan 04 2021 05:33 PM	Many of the levers are beyond the policy reach of the City. Long term financing that makes it viable and making condos less of a attraction for private developers. We are going to look back at the condo frenzy in 10 years and wonder what we were thinking.	n/a
	Jan 04 2021 05:32 PM	Mixture of affordable housing blended with market value properties similar to what was done in Regent Park Redevelopment makes sense here too.	n/a
315	Jan 04 2021 05:32 PM	I think mixed use is important (and NOT with separate entrances). It keeps those who need affordable housing from being marginalized.	n/a
316	Jan 04 2021 05:29 PM	more PUBLIC housing and co-ops. the city mandating a % of commercial units be leased at affordable rents has been grossly inadequate.	n/a
317	Jan 04 2021 05:24 PM	Need to address the "condo-ization" of the city; more building with greater proportion for non-condo. Greater responsibility and integration into the city/streetscape.	n/a
	Jan 04 2021 05:24 PM	Multi-use, multi-income buildings HA! Raise the minimum wage to something livable, reintroduce co-ops, have caps on rents especially when the space changes hands. Developers	n/a
319	Jan 04 2021 05:24 PM	should not get incentives. They have too many privileges and political perks.  Making sure that we have the available resources	n/a
320	Jan 04 2021 05:23 PM	not just for affordable housing but for any housing that we build.	n/a
321	Jan 04 2021 05:18 PM	Affordable housing must be a component of all development.	n/a

Respondents Respons	se Date Respo	nses	Tags
		al incentives for developers, a streamlined	
	' '	als process, prohibition of down-zoning,	
		density bonusing, lot splitting/severances to	
		or more units, incremental/flex housing,	
		tive fire safety requirements and parking	
	· ·	ments, reduced restrictions on	
		actured homes (look at Queen St. in the	
	,	ultimately the planning study should assess	
		nning approvals process and staff reports	
200 1 04 0		include a section that asses the housing	
322 Jan 04 20		by unit type and housing construction cost.	n/a
		ng mix of market, affordable, and deeply	
222 lon 04 20		ble, along with appropriate subsidies for	2/2
323 Jan 04 2		bility to developers.	n/a
204 lan 04 04		te affordable housing with new	n/-
<b>324</b> Jan 04 20		oments, not as separate buildings	n/a
225 lon 04 04		age new developments to offer some ble units	n/c
325 Jan 04 20			n/a
		te certain lots to affordable housing and sell	
		developers in pairs (ie to build a profitable	
<b>226</b> Jan 04 20		this block you have to build an affordable	2/2
326 Jan 04 20		er there in that block)	n/a
227 Ion 04 20		are spaces are needed in this area larly if more families are to move in.	n/a
<b>327</b> Jan 04 20	02 i 03.06 Fivi particul	arry if more ramilies are to move in.	II/a
	Put a re	ent freeze on all rentals. We have many	
		in this neighbourhood who rent. Go build	
		able rental units where they have more land	
		arborough or North York and people will	
		risit us for an evening out. we are already	
		our part. Reduce the rents in downtown	
		o in all of those Condos that were allowed to	
<b>328</b> Jan 04 20		. Stay out of our quaint village community.	n/a
		age mixed housing	n/a
		age the creation of Co-op housing	n/a
		se the supply of all housing by allowing more	
		be built, not just on Danforth but also in	
<b>331</b> Jan 04 20		nding neighbourhoods.	n/a
		fordable housing in new developments with	
	lots of i	resources for the people in affordable	
	housing	g - basketball courts, community centres,	
<b>332</b> Jan 04 20		services, etc.	n/a
		t is amoral for the City to provide	
	"afforda	able" housing that is far nicer than vast	
		<u> </u>	
	numbe 021 04:56 PM can affe	rs of working people who don't qualify for it	

Respondents	Response Date	Responses	Tags
		Rent control and/or support for small business	
334	Jan 04 2021 04:54 PM	property owners.	n/a
		Provide employment opportunities for the mentally	
		challenged when they are fit to return to	
		community life. After work, they are happy	
		because they have a place that can be called	,
335	Jan 04 2021 04:51 PM	home.	n/a
		All condos to have more units. The city forced 995	
		Broadview to reduce its units and now it is	
		abandoned (no housing). So the city wants more	
226	Jan 04 2021 04:51 PM	housing in the city but forces a project to reduce units? Shame	n/a
330	Jan 04 2021 04.51 PW		II/a
337	Jan 04 2021 04:48 PM	There aren't any. No one can afford to live here now.	n/a
337	JULI 07 202   04.40 F W	allow for larger density with rent to own option for	11/a
		select percetage set aside affordable units in	
338	Jan 04 2021 04:45 PM	building.	n/a
	Can O i 202 i OT.TO i IVI	Why "incentives"? Permission to build higher	1., G
		buildings should come with the responsibility to	
		provide affordable housing. The needs of the	
		people in the City of Toronto's should be a factor	
339	Jan 04 2021 04:45 PM	for developers	n/a
		the need to build aesthetically acceptable	
340	Jan 04 2021 04:44 PM	accommodations for those living in them.	n/a
		Encourage all new builds to have some affordable	
341	Jan 04 2021 04:44 PM	housing.	n/a
		Definitely a combination of affordable units with	
		market value condos as well as rental units	
		encouraged. No pockets of high density of one	
		kind of housing. Mixed neighbourhoods very	
	Jan 04 2021 04:42 PM	important	n/a
	Jan 04 2021 04:41 PM	coop housing	n/a
344	Jan 04 2021 04:41 PM	Not on Danforth Avenue	n/a
		Incentives to encourage affordable housing	
0.45	lan 04 0004 04:00 DM	(continuing bonus incentives if buildings stay	m/s
345	Jan 04 2021 04:38 PM	affordable)	n/a
		Transportable rent vouchers rather than	
		institutionalizing affordable housing. Allows for	
246	Jan 04 2021 04:37 PM	better integration within communities. Why should affordable housing be ghetto-ized	n/a
340	Jan 04 202 1 04.31 PM	Have the guts to require affordable housing in	11/4
3/17	Jan 04 2021 04:37 PM	exchange for permits allowing construction	n/a
347	JULI UT ZUZ I UT.JI FIVI	Offices hould convert some spaces to residential	11/4
		housing as covid19 & climate change means as	
		many people as possible should work from home	
348	Jan 04 2021 04:34 PM	and not clog transit/roads.	n/a
	53.1. 5 1. 202 1. 5 1. 6 1 1 W	and not one a same a reason	, u

Respondents	Response Date	Responses	Tags
349	Jan 04 2021 04:32 PM	Require all new development to offer a range of housing options to avoid gentrification, e.g., 3-bedroom rentals (if a rental building) and partnerships with the city and/or universities re. subsidized housing.	n/a
350	Jan 04 2021 04:30 PM	Find new ways to develop affordable housing without building luxury condos or condos in the area, and develop the infrastructure needed (e.g. health care services, government offices such as Service Ontario, employment centres, education, etc.) to support people living in affordable housing units	n/a
000	0411 0 1 202 1 0 1.00 1 W	A percentage of all new developments, city wide,	II/G
351	Jan 04 2021 04:30 PM	should be required to be affordable housing, in order to get a development approved.	n/a
		Adequate density to ensure affordable housing is sustainable. Consideration of multi-generational housing or housing that is more than just one/two bedrooms! Addition of the necessary services to make sure new neighbourhoods are walkable and livable (so, there must also be grocery stores, schools, healthcare services, green space, and transit access). A neighbourhood needs more retail than just cannabis dispensaries, nail salons, and	
	Jan 04 2021 04:27 PM	restaurants for it to sustain a community.  City and NIMBY's must be ok with height - this will enable more affordable housing opportunities.  While the City and Fed programs help, we need to lean on private developers to do their part as well-but good design can also be done at higher	n/a
353	Jan 04 2021 04:27 PM	heights. Only passive house prefab sectioned buildings	n/a
354	Jan 04 2021 04:26 PM	(see vancouver) to be built to reduce construction sites on the danforth.	n/a
355	Jan 04 2021 04:26 PM	Mixed housing where affordable options are included in the development of new projects so that we aren't marginalizing low income households.	n/a
356	Jan 04 2021 04:25 PM	Incentives to encourage affordable housing	n/a
357	Jan 04 2021 04:25 PM	Incentives to developers to include affordable housing would be great	n/a
	Jan 04 2021 04:23 PM Jan 04 2021 04:22 PM	Affordable housing is a challenge. Main levels shops with up to 4 stories above for apartments mandate affordable housing in new developments	n/a n/a
309	Jan 04 2021 04.22 FIVI	mandate andidable nousing in new developments	II/a

Respondents  Response Date  Do not overly limit the height of development.  Spend more time ensuring that the development provides the amenities the community needs, that	Tags
provides the amenities the community needs, that	
the retail spaces and sidewalk areas are well	
designed and have a good relalthioship with the	
<b>360</b> Jan 04 2021 04:22 PM street.	n/a
<b>361</b> Jan 04 2021 04:21 PM tone down zoning and also give property tax break	o n/o
361 Jan 04 2021 04:21 PM tone down zoning and also give property tax break 362 Jan 04 2021 04:21 PM No affordable housing!	n/a
Encourage affordable housing in all new	11/a
363 Jan 04 2021 04:21 PM development programs.	n/a
City could purchase units at a reduced cost in	
buildings over 4 stories to rent to low income	
<b>364</b> Jan 04 2021 04:21 PM families.	n/a
Ensure that the developments are publicly funded,	
not privately funded. There is very little incentive	,
<b>365</b> Jan 04 2021 04:17 PM for private developers to build affordable housing.	n/a
insist on affordable housing. use modular. Sell City owned land and intensify it and locate the original	
366 Jan 04 2021 04:16 PM school on site	n/a
We need more density (higher rise buildings) with	11/G
storefront retail opps. Affordable housing should	
<b>367</b> Jan 04 2021 04:15 PM be baked into 10-15% of units.	n/a
We definitely need affordable housing in ALL new	
developments. And dedicated car-share parking se	)
residential permits have enough spaces. And	
enforce 3hr parking on all streets close to the	,
368 Jan 04 2021 04:15 PM Danforth - especially Subway stations.	n/a
369 Jan 04 2021 04:13 PM a mix of housing	n/a
More small to mid size apartment buildings as opposed to large condominiums would be nice.	n/a
371 Jan 04 2021 04:07 PM IDK	n/a
Alter rent control guidelines so people will offer	11,704
more supply while at the same time not allow	
severe price gouging. Current rent control	
increases indexed to CPI (inflation) or lower is a	
joke. I don't believe that many levels of	
government can achieve those low increases in	
their operating budgets. 0.5% - 1.8% annual	
increases do not incentivize people to purchase	
and rent out spaces. The entire landlord tenant relationship is skewed to the tenant and the	
landlord carry all the financial risk if they follow the	
372 Jan 04 2021 04:03 PM law.	n/a
The City used to be affodrableso why did you	•
change that? Stop new developments and save	
<b>373</b> Jan 04 2021 03:46 PM Main Streets.	n/a

Respondents	Response Date	Responses	Tags
374	Jan 04 2021 03:37 PM	Affordable housing should be encouraged in all new development programs but INCORPORATED with community structures - no more massive apartment complexes taking up a half city block with no street level retail. Let's have some cohesion across the entire Danforth instead of some nice parts and other less enticing parts.	n/a
375	Jan 04 2021 03:26 PM	Require larger scale developments to include a minimum number of affordable units, particularly within proximity to subway stations. Track clusters of approved market units and incentivize stand alone affordable housing in areas that have seen a higher rate of recent development of market units.	n/a
376	Jan 04 2021 03:24 PM	None	n/a
		don't just encourage, require by law a significant percentage of affordable housing and freestanding apartment rentals in any condo	
377	Jan 04 2021 03:23 PM	development	n/a
378	Jan 04 2021 03:21 PM	A mandatory share of permanent affordable units in every new development, as a condition of development.	n/a
	Jan 04 2021 03:21 PM	Not just encourage, enforce!	n/a
010	0411 0 1 202 1 02.00 1 W	Mandate 25% new high rises for affordable	II/G
380	Jan 04 2021 02:26 PM	housing.	n/a
		All new development should include affordable	
	Jan 04 2021 02:08 PM	family-sized units.	n/a
382	Jan 04 2021 01:12 PM	Not sure	n/a
383	Jan 04 2021 12:28 PM	Block further condo developments; focus on dedicated, actually affordable housing	n/a
384	Jan 04 2021 11:14 AM	We don't need mid-rises on the Danforth: the neighbourhood area has huge potential for laneway housing. How can you streamline the process for building affordable laneway housing?	n/a
	Jan 04 2021 11:04 AM	Affordable housing should be integrated into new developments rather than inserted as stand-alone structures.	n/a
	Jan 04 2021 10:56 AM	All new development should include some affordable housing.	n/a
387	Jan 04 2021 10:01 AM	Can we put townhomes above the retail space? A place for families to live.	n/a
388	Jan 04 2021 09:52 AM	Mandatory allotment of a percentage of affordable housing in all new developments.  Mandate that new development must include	n/a
389	Jan 04 2021 08:46 AM	affordable housing or at least offset affordable housing to already established buildings.	n/a

Respondents	Response Date	Responses	Tags
<u>-</u>	Jan 04 2021 08:20 AM	lane development	n/a
391	Jan 04 2021 12:35 AM	Income based housing	n/a
		ALL new apartments/condos to be constructed	
		should have to set aside a certain percentage of	
392	Jan 03 2021 11:45 PM	the units for affordable housing.	n/a
393	Jan 03 2021 10:26 PM	Mixed affordable with normal housing	n/a
	Jan 03 2021 09:50 PM	Absolutely!	n/a
395	Jan 03 2021 09:49 PM	Focus development in areas close to TTC station	n/a
396	Jan 03 2021 09:44 PM	Much greater height and density if affordable housing is provided - relief from policies like midrise guidelines or heritage conservation, IF affordable housing is provided.	n/a
	Jan 03 2021 09:43 PM Jan 03 2021 09:42 PM	Consider low rises, conversions, and non traditional housing (e.g split units, lane way houses) to increase density without massive construction and shocks to the neighbourhood. laneway and back yard rental units	n/a n/a
	Jan 03 2021 09:42 PM	We should not have any affordable housing	n/a
333	Jan 03 2021 09.39 FW	Mandating a percentage of all condos to offer	II/a
400	Jan 03 2021 09:25 PM	affordable housing.	n/a
401	Jan 03 2021 09:25 PM	Forcing developers to build a decent percentage of their btw units as affordable. The will not do it with encouragement of out of the kindness of their hearts.	n/a
402	Jan 03 2021 09:19 PM	Although I generally support more affordable housing in Toronto, I don't believe it is currently done well (at a macro level) and I believe the Danforth mostly has more affordable housing than the rest of the city. So I don't believe more is needed to encourage it. I believe what is right for this location is support for much more housing units, and more variety (i.e. mid rises and more low rise building off the main streets) and this will have a better net effect on median prices.	n/a
403	Jan 03 2021 08:53 PM	Not sure	n/a
404	Jan 03 2021 08:50 PM	low-rise buildings instead of single family houses	n/a
405	Jan 03 2021 08:48 PM	Inclusionary zoning is fairest and avoids clustering higher needs residents.	n/a
	Jan 03 2021 08:24 PM	Rent control	n/a
	Jan 03 2021 08:13 PM	More laneway development	n/a
408	Jan 03 2021 08:12 PM	leave it as it is	n/a
409	Jan 03 2021 08:12 PM	Having designated units in all multiple new dwellings set aside for low-income, seniors and people with disabilities.	n/a
410	Jan 03 2021 08:09 PM	The city should do everything possible to create more affordable housing, it should be required that new developments feature affordable units.	n/a

Respondents	Response Date	Responses	Tags
	·	Require affordable housing units as part of all new	
411	Jan 03 2021 08:03 PM	developments	n/a
		One approach would be to stop allowing the rich to	
412	Jan 03 2021 08:01 PM	build more condos that people cant afford.	n/a
		need family size accomodations so 3 bedroom	
413	Jan 03 2021 07:59 PM	units - also require rental units as well as owned	n/a
		Reduce the land taxes for a developer who build	
44.4	L 00 0004 07 40 DM	affordable housing, and reduce the property taxes	,
414	Jan 03 2021 07:49 PM	for the owner/tenants.	n/a
AAE	lan 02 2024 07:20 DM	Reach out to residents in the community   Don't over saturate one area	n/o
415	Jan 03 2021 07:30 PM		n/a
116	Jan 03 2021 07:13 PM	Minimum quotas for affordable units in all new buildings.	n/a
	Jan 03 2021 07:13 PM	Mixed developments including affordable housing	n/a
717	0011 00 2021 00.011 W	Encourage affordable housing in all new	II/a
		development programs and incentives to	
		encourage affordable housing. No more	
		unaffordable condos and living, it's stripping	
		Toronto of its character, personality, diversity and	
418	Jan 03 2021 04:40 PM	history.	n/a
		purpose built rental housing (not condos),	
		mandatory affordable housing in all new	
		development and incentives for older development	
		to open up units to be affordable as they become	
419	Jan 03 2021 04:10 PM	available.	n/a
		Require a certain % of affordable housing in all	
		new developments. Prioritize/incentivize some	
400	L 00 0004 00 40 DM	housing developments for renters (as opposed to	,
420	Jan 03 2021 03:49 PM	condos) with affordable rents.	n/a
		Encouraging and incentives do not work. There	
424	Jan 03 2021 02:00 PM	has to be a legislative process to mandate it as Boston did it.	n/a
421	Jan 03 2021 02.001 W	Don't allow grocery stores and retail stores whose	II/a
		prices are high (i.e. Loblaws, Sobeys). This will	
		drive low-income individuals to move out of the	
		area because they can't afford the basics of life	
422	Jan 03 2021 01:58 PM	(even if they can afford the rent)	n/a
		No Airbnb to increase affordability of rentals and	
		number of rentals without increasing density and	
423	Jan 03 2021 01:37 PM	parking issues	n/a
424	Jan 03 2021 11:20 AM	houses instead of always apts	n/a
425	Jan 03 2021 11:20 AM	don't know	n/a
426	Jan 03 2021 11:05 AM	proper mixed housing would be key	n/a
		Encourage affordable housing in all new	
427	Jan 03 2021 10:41 AM	developments with incentives.	n/a
		Financial support for non-profits to develop	
428	Jan 03 2021 10:37 AM	housing.	n/a

Respondents	Response Date	Responses	Tags
429	Jan 03 2021 09:43 AM	Mandatory low income and mid income affordable housing options in all developments. Absolutely no luxury / high income earner housing.	n/a
430	Jan 03 2021 09:34 AM	Affordable housing accessibility - close to subways, has residence parking	n/a
431	Jan 03 2021 09:16 AM	Don't encourage it - REQUIRE IT. Find ways to legitimately incentivize developers to build more of it, but the baseline minimum should be more significant. As a city we cannot continue to allow developers to determine how much affordable housing is built. Laneway suite guidelines have optional programs for affordability, large buildings are built with no affordable housing	n/a
432	Jan 03 2021 08:09 AM	Affordable housing needs to be included in all new development projects. Otherwise we will lose our artists, musicians, cooks etc aka the reason why this city is so great and diverse and interesting. I don't want Toronto to turn into exclusively big box stores and rich people. How boring.	n/a
433	Jan 03 2021 12:06 AM	I'm a fan of market based housing but I understand the need for something else. I tend to support the idea of "inclusionary zoning" and like to look at the St Lawrence neighborhood as a model. A few TCHC units scattered within a building is far better than segregated blocks of them.	n/a
434	Jan 02 2021 10:53 PM	Require affordable housing. Danforth is directly on a subway line - there should be no excuse for not expanding access to housing along its full length. We can't survive as a city if the only housing being built is boutique condos.	n/a
435	Jan 02 2021 10:50 PM	If there is development, there should be required mixed income elements.	n/a
436	Jan 02 2021 10:40 PM	Developers should be mandated to have a green space in all new developments and to build family size units, as well as to provide for affordable housing(possibly for a co OP to manage)	n/a
437	Jan 02 2021 10:38 PM	accessible mental health care and community services	n/a
438	Jan 02 2021 10:38 PM	Allow for greater density in the city, abandon zoning, build more units.	n/a
439	Jan 02 2021 10:01 PM	Mandate affordable housing in new developments. Chance the definition of affordable housing so that it's actually affordable rather than tying it to AMR.	n/a

Respondents Response Date	Responses	Tags
		10.90
	All new multi story buildings should have a blend of	
<b>440</b> Jan 02 2021 10:00 PM	•	n/a
	I agree with the above, I feel that there needs to be	
	affordable housing and any new developments	
	should be mandated to allocate affordable housing	
	to those who meet the requirements; as a newly	
	single mother who moved to this neighbourhood	
	12 years ago, it was affordable and a wonderful	
<b>441</b> Jan 02 2021 09:53 PM	area to raise my children, I'd like to continue to	n/o
441 Jan 02 2021 09.55 Ph	J J	n/a
<b>442</b> Jan 02 2021 09:07 PM	Incentives for developers to incorporate affordable units	n/a
44Z Jan 02 2021 09.07 F	Cut city employees pay especially the mayor and	II/a
<b>443</b> Jan 02 2021 08:44 PM		n/a
	Stop making those in affordable housing use a	1 11 04
	different entrance from those who use the same	
	building but own a condo. This two tier system is	
<b>444</b> Jan 02 2021 08:17 PM		n/a
	Mixed housing for a range of income levels and	
<b>445</b> Jan 02 2021 08:12 PM	,	n/a
	Get a higher percentage of income from	
	developers towards affordable housing and get	
440 1 00 0004 07 40 50	feedback from people who will live in those	,
446 Jan 02 2021 07:48 PM	M buildings as to what they want.	n/a
	I have a very decent salary (~70,000 per year) and	
	can barely afford to live in this city as a single	
	person. Affordable housing is high priority on my	
	(and most millennials) list. I accept that I may	
	never have home ownership as a single person,	
	but affordable apartment rentals are crucial.	
	Increased mid-rise apartments in this	
	neighbourhood of massive single family homes	
	needs to happen, regardless of how upsetting it	
	may be to home owners who have seen extremely	
	high returns on their homes in the last ten years.	
	This is the biggest issue that is facing the city and more needs to be done to regulate, whether it	
	comes from a foreign buyers tax, higher property	
<b>447</b> Jan 02 2021 06:50 PM		n/a
448 Jan 02 2021 04:21 PM		n/a
	all of them! a housed community is a happy	
<b>449</b> Jan 02 2021 03:11 PM		n/a

Respondents Response Date	R	Responses	Tags
		Create mandatory affordable housing	
	re	equirements and ensuring there is a limit to how	
	m	nuch rent can be increased, particularly in rental	
	a	ccommodations already present that will be	
<b>450</b> Jan 02 2021 03:0		ffected by the new developments	n/a
<b>451</b> Jan 02 2021 10:2		lo bike lane	n/a
	Т	his is a key issue. We need affordable mixed	
	in	ncomes housing that can be a community centre	
<b>452</b> Jan 01 2021 11:		nd as well incorporate seniors.	n/a
	Р	Please provide incentives for affordable housing.	
	Р	Please integrate affordable housing in all areas.	
		Please offer effective exit strategies for folks to get	
		nto the housing market. Please please build more	
		ooperative housinglook at the success of st	
<b>453</b> Jan 01 2021 06:		awrence market!!	n/a
		Il new development programs must include a	
<b>454</b> Jan 01 2021 06:0		roportion of affordable housing	n/a
	-	lix it in with regular housing so it's not a defined	
<b>455</b> Jan 01 2021 03:2		rea.	n/a
	Н	low about you stop foreign investors from build all	
	th	ne properties and at the same time no private	
	p	erson or commercial enterprise should be allowed	
	to	o own more than two properties that are	
		onsidered living spaces. This way you stop this	
		nadness of a the rich owning all the properties and	
		ne poor masses have to rent everything in	
<b>456</b> Jan 01 2021 01:2		Sanada.	n/a
<b>457</b> Jan 01 2021 12:0	08 PM in	ncentives to encourage affordable housing	n/a
<b>458</b> Jan 01 2021 11:	55 AM T	his should not be a priority on Danforth.	n/a
	N	lixed housing, co-ops, senior-friendly housing.	
	M	More affordable spaces for young families (ie. 2-3+	
<b>459</b> Jan 01 2021 11:		edroom units)	n/a
	1 :	strongly support both affordable housing	
<b>460</b> Jan 01 2021 11:	87 AM e	xamples listed above.	n/a
		esigns that allow for quick and hassle-free	
<b>461</b> Jan 01 2021 11:0		onstruction	n/a
		certain percentage of all housing built should be	
		ffordable housing; a percentage built should be	
<b>462</b> Jan 01 2021 08:4	18 AM p	urpose-built for rental stock	n/a
	T	here are already too high a number of affordable	
<b>463</b> Dec 31 2020 05:			
		ousing buildings in the area. Do not add more	n/a
	S	smaller units and units which are more integrated	
<b>464</b> Dec 31 2020 05:	S 24 PM in	smaller units and units which are more integrated in the community are nice	n/a n/a
	S 24 PM in A	smaller units and units which are more integrated in the community are nice fordable housing should be a requirement of all	n/a
464 Dec 31 2020 05: 465 Dec 31 2020 04: 466 Dec 31 2020 04:	24 PM in A 45 PM n	smaller units and units which are more integrated in the community are nice	

Respondents	Response Date	Responses	Tags
	·	I believe every development should be mandated	
		to have a certain percentage of units available as	
		affordable housing, and spread out across the	
		region. Not focused in just one area, but	
		throughout the city - allowing those occupants to	
		feel part of the community that they're living in, and	
467	Dec 31 2020 03:28 PM	not segregated.	n/a
		Limit predatory businesses like money mart and	
		other businesses that negatively impact lower	
468	Dec 31 2020 02:41 PM	income residents	n/a
469	Dec 31 2020 02:36 PM	co-productions (see above)	n/a
		Make sure you are defining "affordable" for truly	
		poor people, not moderately priced housing for the	
470	Dec 31 2020 01:07 PM	middle class.	n/a
470	D00 01 2020 01:07 1 W	More rental properties, mixed income buildings,	11/4
		more services/shelters for the homeless and	
471	Dec 31 2020 01:00 PM	disposed	n/a
471	Dec 31 2020 01.00 FW	"Encourage" is too broad and intangible. "Ensure"	II/a
		a certain percentage of all new development	
472	Dec 31 2020 12:00 PM		n/a
412	Dec 31 2020 12.00 FW	guarantees affordable housing.	II/a
470	Dag 04 0000 44.00 AM	what wage is needed to afford them compared with	-1-
4/3	Dec 31 2020 11:23 AM	local wages	n/a
		It might be challenging to require affordable	
		housing to all new developments as it might create	
		a barrier for small scale redevelopment. I think	
		incentives might be more appropriate for streets	
474	Dec 24 2020 40:40 AM	like Danforth. Again this requires development	2/2
4/4	Dec 31 2020 10:49 AM	economic study.	n/a
		Percentage of affordable housing tied to overall	
		number of units and/ or revenue to developer (eg.	
	D 04 0000 40 47 484	the more money they make, the higher the number	١,
475	Dec 31 2020 10:17 AM	of affordable units required)	n/a
	D 04 0000 00 04 444	dont build any! Build those in rosedale, forrest hill	,
476	Dec 31 2020 09:01 AM	and bridal path. And no high rise building	n/a
		Mandate affordable housing in every new	
		residential development over a certain size (e.g. 5	
	D 04 0000 00 11 15	stories) and build affordable housing on surplus	,
477	Dec 31 2020 08:41 AM	city and Provincial land	n/a
		Add in a few units in every new building above 3	
478	Dec 30 2020 10:13 PM	stories.	n/a
		Spread affordable housing units through multiple	
479	Dec 30 2020 09:32 PM	properties rather than in single properties	n/a
		Increase volume consistently. Allow a portion of	
		building permits for a rental only builds versus	
480	Dec 30 2020 07:12 PM	condos.	n/a
481	Dec 30 2020 06:35 PM	yes to above	n/a
482	Dec 30 2020 05:51 PM	Environmental impact	n/a

Respondents Respons	e Date	Responses	Tags
		Encourage more mixed housing as opposed to	
400 Day 00 00	000 05:40 DM	sections or blocks of only affordable housing (eg	
<b>483</b> Dec 30 20	020 05:48 PM	greenwood towers).	n/a
<b>484</b> Dec 30 20	020 05:40 PM	is there not enough affordable housing in close proximity already?	n/a
485 Dec 30 20		Job growth, wage inflation insurance.	n/a
100 255 55 25	320 00.00 1 111	Any increase in the housing supply will help with	11/4
		affordability overall. The more increase, the more	
<b>486</b> Dec 30 20	020 05:02 PM	it helps.	n/a
		Eliminate the requirement for parking garages for	
		developments. Include long term TTC passes as	
<b>487</b> Dec 30 20	020 05:01 PM	part purchase - although this doesn't reduce the cost of housing, it factors into the total cost of living.	n/a
401	320 00.011 101	Affordable housing requirements in new builds.	II/G
<b>488</b> Dec 30 20	020 04:19 PM	City built housing.	n/a
		There's enough already. The Danforth has more	
<b>489</b> Dec 30 20	020 04:18 PM	than it's share.	n/a
		Less buildings / more green space & public	
<b>490</b> Dec 30 20	020 04:02 PM	outdoor use space	n/a
404 Dec 20 20	220 02:20 DM	Ingress/egress spots and making fathering spots	2/2
<b>491</b> Dec 30 20	020 03:29 PM	more open and attractive Fewer small bachelor-style condos, more	n/a
<b>492</b> Dec 30 20	120 02·33 PM	townhouses with street-level access.	n/a
402 000 00 20	02.00 T W	Requirements to include Rent Geared to Income	II/G
<b>493</b> Dec 30 20	020 02:07 PM	and supportive housing in new developments.	n/a
		Have each councillor take on 3 boarders at	
<b>494</b> Dec 30 20	020 01:33 PM	affordable rates.	n/a
		Encourage affordable housing in all new	
<b>495</b> Dec 30 20		development programs.	n/a
<b>496</b> Dec 30 20	020 12:57 PM	Nothing to say	n/a
		Every single new unit should be deeply affordable.	
		No baby steps. This city is unaffordable for the	
		people who live here, especially the essential	
<b>497</b> Dec 30 20	020 11:03 AM	workers who have gotten us through this pandemic.	n/a

Respondents	Response Date	Responses	Tags
		Inclusionary zoning. □	
		Annual income test affordable housing occupants	
		based on CRA tax returns. Rents to increase to a	
		market demand level based on income. Revenue generated from additional 'affordable housing rent'	
		to be reinvested to provide deeper subsidy for	
		households who cannot afford affordable housing.	
		HOUSING TASK FORCE - ONTARIO	
		DEVELOPMENTAL DEPORT 2019	
		SERVICES - FINAL REPORT 2018, Recommendation 10: Affordable Housing	
		Initiatives https://cdn.agilitycms.com/partners-for-	
		planning/htf-final-reports-	
		pdfs/HTF%20Final%20Report%202018_Generatin	
498	Dec 30 2020 09:32 AM	g%20Ideas_Enabling%20Action_FINAL.pdf	n/a
		NA	
		We should incentivize infill density and affordable units. We should remove parking minimums and	
		the heavy development charges on small	
		apartments, and loosen the height and lot	
		coverage restrictions when property owners add	
		density (change from single home to fourplex) We	
		should ensure some of the midrise and highrise	
400	D 00 0000 04:00 D14	buildings include shops or publicly available	/-
499	Dec 29 2020 04:23 PM	" " ,	n/a
500	Dec 29 2020 03:56 PM	make 50% of all new condominiums be rentals that charge below market rent forever	n/a
300	DCG 25 2020 05.00 1 W	Affordable housing is welcome but the city should	11/4
		get rid of the existing rooming houses and licenses	
501	Dec 29 2020 03:12 PM		n/a

Respondents	Response Date	Responses	Tags
	<u> </u>	ı am writing as a iow-income senior living in a nign-	
		rise apartment, surrounded by multi-million dollar	
		homes off Broadview/Danforth. This affordability	
		issue is critical to me. Planning should include:□	
		1. A strict adherence to rent controls. Our landlord	
		keeps circumventing the rules by making perpetual	
		capital improvements, which allow higher rent	
		increases. □	
		2. A strict adherence to planning and zoning	
		controls. I am happy every time I hear about a new	
		affordable housing project ie the one planned for	
		Parliament at Queen's Quay. However by the time	
		these buildings appear, and open, somehow the	
		affordable housing element is a much smaller	
		percentage of the project than at the planning	
		stage.	
		3. A recognition of large families or "families" of	
		roommates in our evolving culture in urban	
		Canada, apartments and condos must be large	
		enough to humanely house a greater number of	
		people. A family of four or six with children can't	
		· · ·	
		live in a shoebox condo or "junior suite" rental with	
		any dignity.	
		4. Expansion of housing co-ops, co-housing etc.	
		We have tried for years, but waiting lists are too	
		long.	
		5. A citywide crackdown on reno-victions. Our	
<b>500</b>	D 00 0000 04 40 DM	previous landlord told us he was selling the rental	,
502	Dec 29 2020 01:46 PM	house we shared with another tenant. We were	n/a
		Since developers can't seem to rein in their greed	
		and the city wants the tax base, I suggest	
		regulations/incentives. (The city had a regulated	
		program for accessible housing in the 80s; it can	,
503	Dec 29 2020 01:00 PM	,	n/a
		Allow more density on Danforth itself and drop the	
504	Dec 29 2020 12:06 PM		n/a
	D 00 0000 10 00 = 11	Require some percentage of units in every new	,
	Dec 29 2020 12:00 PM	development to be affordable housing.	n/a
	Dec 29 2020 11:54 AM	all of the above	n/a
507	Dec 29 2020 11:46 AM	Accommodation or mid-density housing.	n/a
		More at-right zoning. Encourage small scale	
		development (townhouse style) on adjacent	
508	Dec 29 2020 10:55 AM	residential streets.	n/a
		Every ward should have affordable housing and	
509	Dec 29 2020 10:38 AM	community services	n/a
		Involve the community - i.e. Parkdale	
		Neighbourhood Land Trust as a model for	
510	Dec 29 2020 10:12 AM	preserving (truly) affordable housing	n/a

Respondents	Response Date	Responses	Tags
		Ensure (not just encourage) affordable housing -	
		make sure "missing middle" applies to people first,	
511	Dec 29 2020 10:09 AM	not just the size of buildings	n/a
		Integration of affordable units throughout	
512	Dec 29 2020 10:05 AM	development.	n/a
F40	D 00 0000 00 00 AM	no problem; more the better but crime is a problem	/ -
513	Dec 29 2020 09:28 AM	with bored teenagers	n/a
		Loosen zoning around subway stations in exchange for construction of some affordable	
514	Dec 29 2020 09:25 AM	rental or rent-to-buy units.	n/a
314	DC0 23 2020 03.20 7 ((V)	Incentives for developers; combining low +	TI/G
		medium + medium + high price units; more three-	
		bedroom rental and condo units than one- and two-	
		bedroom ones; primarily low to mid-rise, stacked	
515	Dec 28 2020 08:00 PM	townhouse and townhouse units	n/a
		Land set aside for co-op and publicly owned	
		housing, land returned to First Nations to develop	
- 4 -	D 00 0000 40 40 D14	as they see fit (e.g. the housing developed on	,
	Dec 28 2020 12:48 PM	Squamish land)	n/a
517	Dec 27 2020 12:28 PM	Vacant housing tax	n/a
		Yes, affordable housing in all new developments.	
		Avoid creation of large affordable housing pockets that create neighborhood 'ghettos'. E.g. current	
518	Dec 27 2020 12:05 PM	section near Greenwood.	n/a
0.10	200 27 2020 12.00 1 III	The ghettoization of affordable housing should be	
		avoided. It should be spread out and not	
519	Dec 26 2020 01:27 PM	concentrated into one small area.	n/a
		personal green space for residents ie: balconies	
520	Dec 26 2020 11:19 AM	and inner courtyard.	n/a
521	Dec 26 2020 10:36 AM	na	n/a
522	Dec 24 2020 03:06 PM	Not sure.	n/a
		Encourage construction of co-op and co-housing	
523	Dec 24 2020 12:46 PM	buildings.	n/a
		Association of the stable beaution to compare	
		Avoid isolating affordable housing to separate buildings/areas. Aim for buildings with mixed	
		incomes within the building, and provide incentives	
524	Dec 24 2020 12:45 PM	to developers and owners to support that aim.	n/a
<b>32</b> .	DGG Z 1 ZGZG 1Z. 10 1 W	encourage affordable housing in all new	ii, a
		development programs and incentives to	
525	Dec 22 2020 10:06 AM	encourage affordable housing	n/a
526	Dec 21 2020 04:14 PM	Incentives to encourage affordable housing	n/a
		easier access to home ownership through support	
		frameworks and funding models (such as	
	Dec 21 2020 11:48 AM	group/communal ownership)	n/a
528	Dec 21 2020 10:45 AM	smaller units	n/a

Respondents	Response Date	Responses	Tags
529	Dec 20 2020 08:22 PM	Coop housing should be built to provide affordable housing for everyone. Raise the interest rate to stop the housing prices to be totally unaffordable.	n/a
530	Dec 20 2020 12:20 AM	Allow higher density construction, to permit a lower per-unit cost.	n/a
531	Dec 19 2020 10:16 PM	Encourage in all new affordable housing, development programs & incentives to motivate the building of affordable housing & possibly generate jobs	n/a
		Provide tax incentives for new developments to designate at least 25% of their units to integrated affordable housing. This has been a successful initiative in Vancouver and other cities around the world. Given the housing crisis in Toronto, this would be an essential measure.	
		retail and restaurants (and allowing businesses and community services opportunity to consult with one another along the way as St. Stephen's had done in Kensington Market, and South Riverdale CHC had done in opening their supervised consumption service) would go a long ways to allowing harmonized integration and acceptance in the community. This model of integrated community service side-by-side with retail, food, and living space, is what makes cities such as Chicago so fundamentally predicated on the premise that taking care of people is the key to ensuring that the economy will thrive. Toronto, Chicago's "sister city," can do the same if we have	
532	Dec 19 2020 02:43 PM	the courage to take the bold steps!	n/a
533	Dec 19 2020 09:43 AM	Every new building should include some part affordable housing and it should be green/sustainable please	n/a
534	Dec 18 2020 01:54 PM	proximity to public transit access (subway entrances)	n/a
535	Dec 17 2020 06:56 PM	Mixed income housing.	n/a
536	Dec 16 2020 08:48 PM	If we upzone - require 30-40% affordable. Perhaps bring in the non-profit housing sector to advise on how to do this.	n/a
537	Dec 15 2020 09:59 PM	Use section 37 money to increase public infrastructure in the area and also build affordable family housing integrated in gentrifying areas so that there is room in the neighbourhood for everyone.	n/a
<b>501</b>		,	, 🛥

Respondents Response Date	Responses	Tags
	Follow the model of the redevelopment of Regent Park, ie have multi unit residential buildings require	
<b>538</b> Dec 15 2020 01:52 PM		n/a
	encourage affordable housing in all new	
	development programs and incentives to	
<b>539</b> Dec 15 2020 11:54 AM	3	n/a
<b>540</b> Dec 14 2020 11:08 PM	seek balance between affordable housing and	n/a
<b>340</b> Dec 14 2020 11.06 PN	safety/integration because now houses are so much money, they	II/a
	should make it more affordable by making nice	
	houses with affordable material but don't price it as	
	high more people will be willing to buy it. But also	
	by making it a nice house but the owners can	,
<b>541</b> Dec 14 2020 08:46 PM	· ·	n/a
	Education of what affordable housing means as	
<b>542</b> Dec 14 2020 07:29 PM	many people don't u derstand what it is and then fight it when its proposed	n/a
<b>512</b> 555 11 2525 51 .25 1 N	ingricit which he proposed	TI/ G
	There should be affordable units within every new	
	development. Schools need to be expanded/built	
	so that every child can attend a local school i.e.	
<b>543</b> Dec 14 2020 11:58 AM	one they can easily and safely walk to.	n/a
	Allowing for low to mid rice development on main	
	Allowing for low- to mid-rise development on main streets, building apartments on top of stores. Two-	
<b>544</b> Dec 14 2020 09:50 AN		n/a
545 Dec 14 2020 08:16 AM		n/a
	Spreading community housing out broadly vs	
	creating concentrations will help to integrate it into	
<b>546</b> Dec 13 2020 09:39 PM	•	n/a
E47 Dec 42 2020 00:20 DA	I saw a house with solar panels. □	n/c
547 Dec 13 2020 09:39 PM 548 Dec 13 2020 07:56 PM		n/a n/a
549 Dec 13 2020 07:36 PM	J	n/a
<b>550</b> Dec 13 2020 04:18 PM		n/a
	Must be a City-wide policy and programs. Perhaps	
	AH is enabled on the rear lanes or in adjacent	
<b>551</b> Dec 13 2020 01:58 PM		n/a
	Increase supply of housing, and reduce demand	
	by providing units that are not commodified or	
<b>552</b> Dec 13 2020 12:24 PM	speculated on. Housing should be shelter, not an investment.	n/a
<b>302</b> DGG 10 2020 12.24 1 W	Any nee builds should have affordable housing.	1 1/ G
	And real affordable housing, not the joke that was	
	1 approved in the honest Ed build.	n/a

Respondents	Response Date	Responses	Tags
			10.90
		All of the above. We have a serious issue with	
		homelessness in the city and we need to solidify	
		and improve social and community supports and	
554	Dec 13 2020 10:08 AM	housing for those who are most vulnerable. I love my neighbourhood and I want it to remain diverse.	n/a
334	DCC 10 2020 10.00 AW	mandatory affordable housing in all new	11/4
555	Dec 13 2020 04:09 AM	development programs	n/a
		I am against affordable housing in areas where	
		small retail owners are paying property taxes that	
		have gone through the roof. We need a	
		community that can afford to live and spend in this area. Affordable housing should be developed in	
		areas with resources to deal with issues related to	
556	Dec 13 2020 03:48 AM	such housing.	n/a
		Should be in the neighborhoods behind the Main	
557	Dec 13 2020 12:34 AM	Street. Keep residential off the main st.	n/a
		Yes include affordable housing and also better ammenites like community centres. With this kind	
		of densification our limited community resources	
558	Dec 12 2020 09:51 PM	will not be able to handle the increased capacity.	n/a
		Laneway housing and Garden Suites to allow for	
		increased intensification and more affordable	
559	Dec 12 2020 07:07 PM	housing	n/a
500	Doo 10 0000 05:00 DM	Ensure that all new buildings have some affordable	2/2
560	Dec 12 2020 05:03 PM	housing units Several years ago, the old city of Toronto had a	n/a
		scheme where they mixed housing in such a way	
		that you couldn't tell who had deep subseddy and	
		shallow or none at all. This mixed mosaic seem to	
		work fairly well rather than the large heavily	
ECA	Dec 12 2020 04:07 PM	concentrated low income housing.   I favour this model.	2/2
561	Dec 12 2020 04:07 PW	i lavour this model.	n/a
		Zoning should enable the development of a variety	
		of housing types, including the renovation of	
		existing buildings to accommodate additional units -	
562	Dec 12 2020 02:48 PM	eg. basement, laneway & garden suites, walk-ups	n/a
500	Dec 12 2020 02:30 PM	Encourage affordable housing in all new	n/a
	Dec 12 2020 02:30 PM Dec 12 2020 01:33 PM	development programs. incentives to landlords	n/a n/a
304	200 12 2020 01.00 1 W	Implement protective measures against landlords	. ı, u
		and rental companies when looking at existing	
		rental buildings in the area, since there is a	
		massive issue with renovations under the guise of	
F0F	Dog 10 0000 04:04 DM	"fixing building issues", when in fact it's to hike up	n/a
565	Dec 12 2020 01:04 PM	rental prices exponentially.	n/a

Respondents	Response Date	Responses	Tags
		Developers contribute to separate, permanent,	
566	Dec 12 2020 12:18 PM	public affordable housing initiatives.	n/a
		encourage affordable housing in all new initiatives,	
		offer incentives to encourage affordable housing,	
		consider the need for access to green areas for all	
567	Dec 12 2020 12:02 PM	housing developments	n/a
		Definitely make a portion of all new developments	
568	Dec 12 2020 11:56 AM	affordable housing.	n/a
569	Dec 12 2020 11:14 AM	Don't know	n/a
		Affordable housing most of all, so I feel that new	
		high rise properties have to incorporate affordable	
		housing for people who need them. NIMBY's	
		have to know that these folks aren't going to	
		change their personal way of living. We need	
	Dec 12 2020 11:03 AM	these places all through the city.	n/a
	Dec 12 2020 10:50 AM	Use Laneways	n/a
572	Dec 12 2020 09:40 AM	Make it mandatory	n/a
		A percentage of all new developments should be	
		set aside for affordable housing, especially for	
573	Dec 12 2020 09:18 AM	seniors.	n/a
		Artscape (merchants wharf) is doing a great job	
		integrating affordable living opportunities in new	.
574	Dec 12 2020 09:14 AM	builds.	n/a
	D 40 0000 00 40 414	any new builds should include at least 30%	,
575	Dec 12 2020 09:13 AM	affordable housing	n/a
		Lobbying governments for a minimum income for	
		everyone whether they work, or not. )"Welfare"	
		as is stands is not a solution.) That way they can	
E7.0	Dec 10 0000 00:05 AM	afford housing. We are a rich country. We can	2/2
5/6	Dec 12 2020 08:35 AM	afford this.	n/a
		Ban foreigners from buying property. Why should people who do mot live and work here be allowed	
<b>677</b>	Dec 12 2020 08:16 AM	to launder their money through our real estate?	n/a
311	DCC 12 2020 00. 10 AW	Not encourage manadate some arrordable/low	TI/A
578	Dec 12 2020 07:23 AM	income housing in new buildings	n/a
370	200 12 2020 01.20 AW	Try harder to include all ranges of affordability in	11/4
579	Dec 12 2020 06:42 AM	housing	n/a
373	203 12 2020 00.12 / (W	All new developments should have 30 percent	11,4
		affordable housing and incorporate green space	
580	Dec 12 2020 12:25 AM	and public areas.	n/a
300		Percentage of rental units in new developments as	
581	Dec 12 2020 12:12 AM		n/a
301	= - 7 . = = 0 = 0 . = = 7 (10)		

Respondents	Response Date	Responses	Tags
<b>50</b> 2	Dec 11 2020 11:40 PM	Affordable housing needs to be in all new development. One problem is that there is no clear definition of "affordable" and who can afford "affordable" in this area. Does affordable include a family of 2 adults and 3 children with separate space for each child. Can minimum wage workers live in areas where they work? Can a single mother live in the area, support two children, and work as a server in one of the restaurants?	n/a
302	Dec 11 2020 11.40 FW	Stop building condos that only rich white people	II/a
		can afford, which leads to displacement and	
583	Dec 11 2020 10:49 PM	homogeneity.	n/a
584	Dec 11 2020 10:05 PM	I would like to see the city create neighbourhoods where the city is derelict. This would clean up those areas and create areas for everyone to go to shop and support. Affordable housing, interesting retail architecture, water parks and gardens, Boulevards with trees, bike paths and walkways. Spend some money and build some character into these neighbourhoods that people can be proud of. Why is the city always going in and messing with things that work well like the west end of the Danforth or Queen street in the Beach. The neighbourhoods are being ruined!! Why not start on Rosedale or Forest Hill and integrate some affordable housing or put up shelters. We all know why this is shameful!	n/a
	Dec 11 2020 10:02 PM	Legislate no buildings higher than 3 floors. Any developments higher than 2 floors should be expected to pay a 10% flat rate for use as affordable housing development. All purchase are should not be allowed to go higher than 3 floors for 20 years.	n/a
		Accessibility I have been on a waiting list for 10yrs	
FOC	Dec 11 2020 09:36 PM	but majority of smaller buildings are walk ups and I can't do flights of stairs	n/a
500	Dec 11 2020 09.30 PM	Integrate affordable housing into existing housing	II/a
587	Dec 11 2020 09:19 PM	stock.	n/a
588	Dec 11 2020 09:17 PM	Mix affordable with market rate. Don't segregate and isolate lower income.	n/a
589	Dec 11 2020 09:17 PM	Mandate minimums in affordable housing.	n/a
590	Dec 11 2020 09:17 PM	A variety of housing options/styles such as co-ops and townhouses, not just buildings.	n/a

Respondents	Response Date	Responses	Tags
		developers should have to set aside affordable	
		units, encourage mixed density and mixed income	
		buildings, create pathways to home ownership for	
		lower income people, transitional housing for those	
591	Dec 11 2020 09:04 PM	struggling with addiction/homelessness	n/a
500	Dog 44 2020 00:EE DM	encourage affordable housing and make it a	n/a
	Dec 11 2020 08:55 PM Dec 11 2020 08:35 PM	requirement for any new housing projects  Mixed use only	n/a n/a
	Dec 11 2020 08:31 PM	None	n/a
	Dec 11 2020 08:28 PM	Yes, encourage in all new developments.	n/a
	Dec 11 2020 08:22 PM	Yes	n/a
	Dec 11 2020 08:20 PM	mixed housing such as in Crombie park	n/a
	200 11 2020 00:20 1 III	affordable housing should be mandated in all new	11,7 04
598	Dec 11 2020 08:01 PM	development programs	n/a
		Mandatory affordable housing in all new	
599	Dec 11 2020 07:58 PM	developments	n/a
600	Dec 11 2020 07:46 DM	lust not to have higher huildings then there is now	n/a
600	Dec 11 2020 07:46 PM	Just not to have higher buildings than there is now Buy existing lots and lease them to non-profits to	n/a
		run as affordable housing and retail, and to make	
		small-scale expansions. Require maintenance of	
		rental units even when less than 5 units in a	
		building, in redevelopments. Any required	
		affordable housing in redevelopments to be	
		permanent, not time-limited - perhaps owned and	
601	Dec 11 2020 03:48 PM	managed by non-profits.	n/a
		Affordable housing doesn't have to be provided at	
602	Dec 11 2020 12:45 PM	every site. At large projects it is ok if it is to be provided within a km or 2	n/a
	Dec 11 2020 12:43 PM Dec 11 2020 11:53 AM		n/a
003	Dec 11 2020 11.55 AW	important to provide proportional affordable	II/a
		housing in all new developments - maybe a portion	
		of new units are price capped especially if	
		existing housing will be demolished to make way	
604	Dec 11 2020 10:49 AM	for new residential buildings.	n/a
		all new builds should include a solid percentage	
		dedicated to affordable housing. No affordable	
		housing destroyed, no people displaced in quest	
COF	Dec 10 2020 10:05 PM	for new developments. Rent-to-own as a plan for low income residents.	n/o
605	Dec 10 2020 10.03 PM	Affordable housing should be integrated into all	n/a
606	Dec 10 2020 09:33 PM	new development proposals.	n/a
	_ 30 .0 _ 020 00.00 1 W	options for singles, families and seniors on low	, a
607	Dec 10 2020 06:56 PM	incomes	n/a
		This is a larger issue than plans for this specific	
608	Dec 10 2020 06:31 PM	area entail	n/a

Respondents	Response Date	Responses	Tags
	D 40 0000 04 00 DM	It should be integrated into market housing. There should be NO stand-alone public housing buildings. They kill neighbourhoods. They city has proven itself over the decades to be a terrible	
	Dec 10 2020 04:39 PM	landlord.	n/a
טוס	Dec 10 2020 04:23 PM	Greed has been the prime motivator  Designate homes on danforth to those in the lower	n/a
611	Dec 10 2020 03:37 PM	class	n/a
612	Dec 10 2020 03:21 PM	Yes. As part of new developments, % of affordable units and family units.	n/a
613	Dec 10 2020 01:30 PM	It has to be mixed. The city knows more about this than I do. Bottom line, to provide it, it has to be funded and built rapidly.	n/a
614	Dec 10 2020 12:07 PM	accessibility to public transit, health care and school.	n/a
615	Dec 10 2020 10:46 AM	The city needs to get back into housing, ie city housing. Change tax structure to discourage buying homes for profit. ie increase taxes to multiple home owners as a deterrent. Higher taxes for vacant properties and no foreign owners, only Canadians	n/a
616	Dec 10 2020 09:50 AM	Mixed use.	n/a
617	Dec 10 2020 09:28 AM	Some affordable housing in all projects.	n/a
618	Dec 10 2020 09:24 AM	offer development assistance on main streets for property owners to increase density and building height. waive development fees and permits, provide government financing in exchange to increase density and provide street level living. danforth is far too low density considering it is on a subway line, it should be built up similarly to paris. ground floor retail and apartments above. allow people to live and shop in their neighbourhood.	n/a
010	Dec 10 2020 09.24 AIVI	Anything that brings more affordable housing to	11/4
619	Dec 10 2020 09:19 AM	the city	n/a
620	Dec 10 2020 09:15 AM	A percentage of all larger multi-unit dwellings should be affordable.	n/a
	Dec 10 2020 05:18 AM	Mixed buildings	n/a
	Dec 09 2020 07:46 PM	Ensure all new builds include affordable units.  Don't segregate affordable housing from other residential buildings (I.e. no entire buildings of just affordable housing and other buildings containing no affordable housing at all)	n/a

Respondents	Response Date	Responses	Tags
	·	Dont just look at danforth in isolation, but also	J
		opportunity for investment in in surrounding	
		streets. Laneway houses, granny flats, co-op,	
		convertible housing. etc., could be encouraged by	
		tax and regulatory incentives. Benefits danforth	
623	Dec 09 2020 07:43 PM	main street as a whole.	n/a
		Mandatory Inclusionary Housing similar to Mayor	
		de Blasio's policies in NYC. No development on	
		the Danforth should proceed without such policies	
		being implemented otherwise our housing issues	
624	Dec 09 2020 06:07 PM	will never be solved.	n/a
		incentives to encourage affordable housing. maybe	
		cover the cost for bicycles, solar panels or other	
		forms or eco-friendly transportation/maintaining the	
625	Dec 09 2020 04:40 PM	house	n/a
		Mandate affordable housing in all new	
		development programs and incentives to	
626	Dec 09 2020 11:18 AM	encourage affordable housing,	n/a
		All new developments should include some units	
627	Dec 09 2020 10:19 AM	reserved for affordable housing programs	n/a
		Mandate affordable housing in all new	
		development programs. Purchase buildings and	
		turn them into city-run affordable rental units.	
	D 00 0000 00 00 114	Mandate all landlords with more than 5 units have	,
628	Dec 09 2020 03:32 AM	one low-rent, zero profit unit.	n/a
000	D 00 0000 40:04 DM	Incentives, and clarity on planning zoning that will	
629	Dec 08 2020 10:34 PM	be consistent for a long time.	n/a
620	Doo 00 2020 00:46 DM	Allow rental buildings mixed in with non-rentals.	n/o
630	Dec 08 2020 09:16 PM	Encourage diversity of incomes.	n/a
		A couple of things here, I think that 4-5 storeys is	
		much too short. Danforth Ave has a subway line directly underneath and should be slated for higher	
		density developments. I believe that all of these	
		projects should include a minimum	
		number/percentage of affordable (market rate or	
631	Dec 08 2020 09:09 PM	below market rate) units.	n/a
	Dec 08 2020 09:05 PM	There is enough affordable housing in the area	n/a
	_ 55 55 2525 55.00 i Wi	Requiring new developments to have at least 50%	, ~
		of their property allocated to rent-geared-to-income	
633	Dec 08 2020 07:20 PM	or affordable housing units.	n/a
	Dec 08 2020 07:19 PM	mixed housing.	n/a
		Legislate minimum percentage of affordable	. =-
635	Dec 08 2020 07:06 PM	housing in all new developments	n/a
	Dec 08 2020 06:42 PM	0	n/a
		Encourage the development of co-operative	
637	Dec 08 2020 05:52 PM	housing.	n/a
638	Dec 08 2020 04:16 PM	yes to both ideas. Nothing to add.	n/a
		· · · · · · · · · · · · · · · · · · ·	

Respondents	Response Date	Responses	Tags
639	Dec 08 2020 03:45 PM	I like your suggestion.	n/a
640	Dec 08 2020 01:54 PM	YES,YES, YES to affordable housing, each building should have a guaranteed affordable percentage. Preference given to existing residents displaced by development to return after rebuild. ☐ ☐ Would love to see Cooperative Building projects to create a greater sense of community pride and connectedness	n/a
	Dec 08 2020 12:26 PM	unfortunately, I'm not an expert on this topic and I don't have a clue as to what needs to be done to fix these issues. All I can do is hope that someone smarter than me has come up with a solution.	n/a
		DENSITY! You can't build affordable uses without	
642	Dec 08 2020 11:08 AM	density given land prices	n/a
0.40	D 00 0000 40 45 AM	Affordable housing should be mixed in with	
643	Dec 08 2020 10:15 AM	ownership houses/condos Affordable housing offered by community	n/a
644	Dec 07 2020 08:35 PM	agencies. Mixed age developments, especially near subway staions.  ALL developments should include a certain percentage of affordable housing, and a certain percentage of community housing or coops. We	n/a
645	Dec 07 2020 08:00 PM	need to get tough with developers who need Toronto more than it needs them.	n/a
	Dec 07 2020 07:59 PM		n/a
	Dec 07 2020 07:27 PM	All developments should be required to provide a minimum percentage of affordable or RGI units as	n/a
648	Dec 07 2020 05:39 PM	I am not sure. But the current over-shop housing is a good model. I support the idea of dedicating a proportion of housing in a multi-unit building to be affordable. However, it may be better to think of a rental subsidy programme as a way to bridge that gap. I also think a big issue is affordability of commercial space, especially for small independent businesses, social enterprises and non-profit organisations.	n/a
040		Preserve the low-rise standard of building. No Mid-	, 🐱
649	Dec 07 2020 05:35 PM	rises please!  Mixed use buildings; avoiding large apartment	n/a
650	Dec 07 2020 05:22 PM	buildings that become run-down easily if the city doesn't maintain them.	n/a

Respondents	Response Date	Responses	Tags
		build lots more mid rise buildings with caps on cost	
		for families; reserve proportion for low income	
		families so they are not priced out of	
651	Dec 07 2020 05:03 PM	neighbourhood	n/a
		Increase housing stock by building many many	
		many more 3 bed apartments all along the	
	Dec 07 2020 05:03 PM	Danforth in mid-rise buildings.	n/a
653	Dec 07 2020 04:34 PM	Yes and yes.	n/a
		Condos should be built so that seniors don't need	
		to leave the neighbourhood when they can no	
654	Dec 07 2020 02:23 PM	longer maintain their houses.	n/a
		Allow/encourage rooming houses. Build mixed	
		income housing. Use trustees to help people with	
655	Dec 07 2020 02:21 PM	benefits stay housed.	n/a
	D 07.0000.00.00.	co-ops, inclusive zoning, supportive housing, not	,
	Dec 07 2020 02:03 PM	just affordable	n/a
657	Dec 07 2020 01:08 PM		n/a
		cap on how expensive cost of housing should be	
	D 07.0000 44.45 ANA	(both rental and purchase) as well as minimum	,
658	Dec 07 2020 11:45 AM	sized units.	n/a
		ACAIN CAREELILIY THERE ARE MANN TYRES	
0.50	D 07 0000 44:00 AM	AGAIN, CAREFULLY. THERE ARE MANY TYPES	
659	Dec 07 2020 11:33 AM		n/a
660	Doo 07 2020 11:11 AM	Require affordable housing units to be included in	n/a
	Dec 07 2020 11:11 AM Dec 07 2020 10:13 AM	larger-scale developments. purpose built rental!	n/a
100	Dec 07 2020 10.13 AW		пла
662	Dec 07 2020 10:08 AM	affordable housing as a set percentage of all new development	n/a
002	Dec 07 2020 10.00 AW	Affordable housing should be mixed with middle	II/a
663	Dec 07 2020 10:00 AM	income, and not to be identified.	n/a
003	DCC 07 2020 10.00 AW	No just encourage REQUIRE significant	11/4
		investments in QUALITY affordable housing as	
		condition of any development, mixed into any	
		development (aiming for mixed-income	
664	Dec 07 2020 09:13 AM	neighbourhoods)	n/a
		We spend way too much time worried about	
		affordable housing in gentrifying or upscale	
		neighborhoods rather than trying to promote jobs	
665	Dec 07 2020 09:07 AM	and green space.	n/a
666	Dec 07 2020 06:32 AM	mixed use	n/a
		Mandate that developers include affordable	
		housing Perhaps give them permits more quickly	
667	Dec 07 2020 02:25 AM	or some other incentive	n/a
		Make it mandatory to provide a certain number of	
668	Dec 06 2020 10:07 PM	units as affordable. Provide rebates for doing so.	n/a

Respondents	Response Date	Responses	Tags
rtoopondonto	rtooponeo Bato	Affordable housing must be available as part of all	rago
		new developments, condo developers for mid-rise	
		buildings must offer apartments that are suitable	
		for families with children or elders to live in (2-3	
669	Dec 06 2020 09:58 PM	bedroom), develop co-op housing	n/a
670	Dec 06 2020 09:53 PM		n/a
671	Dec 06 2020 08:44 PM	Mixed unitsprivate and affordable rental units	n/a
		I think safe and affordable, perhaps sliding-scale	
		or mixed income housing for elderly people should	
		be a priority, as there's such demand and COVID	
		has shown how vulnerable people are when forced	
		to share rooms. Also: having cafes, restaurants	
		and retail on ground floor of higher rise business or	
		condo developments adds community feel to the	
		street. If it's a lot of housing or commercial	
		properties that shuts down at 5 pm, then the street	
	Dec 06 2020 08:24 PM	·	n/a
	Dec 06 2020 07:28 PM		n/a
674	Dec 06 2020 07:15 PM	co-ops which are geared to income;	n/a
		I their to their resimbations are resimbations that the similar to be attended	
		I think this might be a question that might be better	
		for a general discussion on the City of Toronto's	
		"affordable housing" programs. I think it is important to have mixed-income neighbourhoods,	
		and that affordable units don't have to be as nice	
		as the expensive units. As a city, if affordable	
		housing is an important priority, I don't see why	
		affordable housing can't be "required" in all new	
		development programs. With incentives, I think	
		there is a risk in whether the city gives up too	
		much in incentives (especially since the city cannot	
		control the unit in the long-run). With regards to	
		affordable housing being incorporated in	
		development programs, I also don't think that the	
		affordable unit has to necessarily be in the exact	
		same, prime, choicest location either - for example,	
		if a developer wants to build on a very desirable	
		location, and all the "non-affordable" units in that	
		location would sell for a lot - rather than asking the	
		building to devote some of the space in that	
		building to an "affordable" unit, could the city use	
		the leverage (that the developer could make a lot	
		more money by selling that unit) to obtain a larger	
		number of "affordable" units nearby (without	
		concentrating too many affordable units together,	
675	Dec 06 2020 07:13 PM	so that it remains a mixed income neighbourhood)?	n/a
		5 /	

Respondents	Response Date	Responses	Tags
		Devote 20% of all new condos to low income or affordable subsidized units or ask builders to build	
676	Dec 06 2020 04:48 PM	a whole building devoted to affordable housing	n/a
677	Dec 06 2020 04:39 PM	All approaches. This area needs to be inclusive of all people.	n/a
	Dec 06 2020 04:17 PM	Encourage affordable housing any way possible. It's a huge issue.	n/a
679	Dec 06 2020 03:19 PM	Great example! Funding for 20% affordable housing set aside in	n/a
	Dec 06 2020 03:16 PM	each development.	n/a
681	Dec 06 2020 03:04 PM	Net carbon zero design.	n/a
682	Dec 06 2020 03:00 PM	Affordable housing can incorporated as mixed use communities into these new developments. Developers can reserve certain units or floors that do not have access to condo amenities and are subsidized by the city. This allows developers to maximize their earning potential, be equitable to mixed community needs while keeping gentrification and development the key focus.	n/a
683	Dec 06 2020 03:00 PM	Affordable housing can be incorporated as mixed use communities into these new developments. Developers can reserve certain units or floors that do not have access to condo amenities and are subsidized by the city. This allows developers to maximize their earning potential, be equitable to mixed community needs while keeping gentrification and development the key focus.	n/a
	Dec 06 2020 03:57 PM	Yes, as per example given	n/a
	Dec 06 2020 02:48 PM	Mandatory affordable housing in all new development	n/a
686	Dec 06 2020 02:31 PM	Make it mandatory that a percentage of affordable housing be provide in all new housing developments.	n/a
687	Dec 06 2020 02:23 PM	Encourage affordable housing in all new development programs and incentives to encourage affordable housing, other	n/a
688	Dec 06 2020 02:21 PM	Mixed housing for different income brackets	n/a
689	Dec 06 2020 02:20 PM	Affordable housing should be incorporated in all new developments.	n/a
690	Dec 06 2020 02:14 PM	Yes! Affordable housing in the new developments but also in existing houses. Landlords take too much advantage!	n/a
	Dec 06 2020 02:02 PM		n/a
692	Dec 06 2020 02:02 PM	approaches that work	n/a

Respondents	Response Date	Responses	Tags
		Publicly funded so citizens can hold landlords accountable. But proper oversight and management since currently the city is has its systemic property ownership issues. Learn from those lessons and plan better. Proper well	
693	Dec 06 2020 01:50 PM	managed planning and funding. SIGNIFICANT REDEVELOPMENT OF TDSB	n/a
694	Dec 06 2020 01:47 PM	PROPERTY AS COMBO OF AFFORDABLE/PRIVATE RESIDENTIAL.	n/a
695	Dec 06 2020 01:25 PM	Change zoning to allow very small homes on small lots/ laneways. Need some form of subsidy for renters in need	n/a
203	Dec 06 2020 12:43 PM	"Encouraging" affordable housing is nice, but it should be mandatory or it won't happen.  Mandatory environmental concerns (green roof, solar power/water, wind power, etc) should also be mandatory.	n/a
	Dec 06 2020 12:39 PM	I think the Bain street co-op is a prime example of a well thought out affordable housing project - it's aesthetically pleasing, creates a sense of community and belonging. Mixed neighbourhoods are usually the most successful cases for affordable housing. I also can't talk enough about the project my father benefited from when he had his stroke. After he left rehab, there was a home at coxwell that took him in for six months while we applied for affordable housing in the city. This stop gap program was very well run - I am so grateful to Neighbourhood link and the social workers and care staff that helped me navigate my father's illness.	n/a
698	Dec 06 2020 12:37 PM	encourage affordable housing in all new development programs and incentives to encourage affordable housing, other	n/a
	Dec 06 2020 12:25 PM	STOP LANEWAY HOUSING. It is destroying our neighborhood.	n/a
700	Dec 06 2020 12:24 PM	Co-op housing. Co-op housing is non-profit, so the market rent with no subsidy in co-ops is usually less than half the cost of privately-owned rental units. Aside from having some geared-to-income units, it would provide affordable market units for lower-income working people. We need more member-run co-op housing.	n/a
701	Dec 06 2020 12:19 PM	Fédéral Co-op model such as 678 Broadview. We should be replicating this all over the city.	n/a

Respondents	Response Date	Responses	Tags
		All new developments should include units for	
		affordable housing and those with disabilities.	
		The number of units should be geared to the percentage of low income or disabled people	
702	Dec 06 2020 12:13 PM	currently residing in the district.	n/a
		Rental only boutique buildings similar to OBEN	
		flats at Queen and Pape. Low rise and	
703	Dec 06 2020 12:06 PM	professional friendly but affordable.	n/a
704	Dec 06 2020 12:03 PM	Remove parking minimums, require affordable housing in all new developments	n/a
704	D00 00 2020 12.00 1 W	Thousing in all new developments	II/G
		Don't concentrate affordable housing which	
		creates ghettos. Make sure there are supports for	
		people with mental health issues and addictions	
		nearby to help people get back on their feet and stay that way so that we don't have homeless	
705	Dec 06 2020 12:03 PM	people that are drugged out roaming the streets.	n/a
	200 00 2020 12.00 1 III	affordable housing should be embedded in all new	11,7 4
		developments. Green space, walking spaces	
706	Dec 06 2020 12:00 PM	should also be a part of all designs	n/a
		Require (not incent) affordable housing in every	
		medium to large condo/apartment complex.	
707	Dec 06 2020 11:55 AM	Developers are getting too much for contributing too little right now.	n/a
	200 00 2020 11100 71111	More and higher mid rise. There's a subway under	11,7 4
708	Dec 06 2020 11:48 AM	here.	n/a
		Incentives to develop affordable housing, instead	
		of building hi-rise condos, or mid-size condos,	
709	Dec 06 2020 11:42 AM	creating affordable housing, adding affordable housing spaces in well funded school districts	n/a
703	Dec 00 2020 11.42 AW	Demand affordable housing in ALL new	II/a
710	Dec 06 2020 11:37 AM	_	n/a
		All new developments should have a mix of	
711	Dec 06 2020 11:14 AM	affordable and market rate.	n/a
742	Dec 06 2020 10:46 AM	Affordable housing requirements should be applied to all new developments citywide	n/a
712	DCC 00 2020 10.40 AW	All new developments should include affordable	11/a
713	Dec 06 2020 10:36 AM	housing. Go taller, denser.	n/a
		I'm not sure I understand why you would try to	
		insert "affordable housing" on an expensive strip of	
		real estate? Is there affordable housing located	
		within the Yorkville Shopping district? I'm not comparing the Danforth to Yorkville, I'm saying	
		retail space should be confined to the major	
714	Dec 06 2020 09:59 AM	streets for various reasons.	n/a
715	Dec 06 2020 09:45 AM	None!	n/a

Respondents	Response Date	Responses	Tags
		Have the city guarantee rent and no damage	
		clause for landlords. TLB is too biased towards	
716	Dec 06 2020 09:30 AM	tenants.	n/a
		Laneway homes, mandating any developer of over	
		20 units also build and donate 1 unit out of every	
717	Dec 06 2020 08:59 AM	10 built to the city's public housing stock	n/a
		Ensure affordable or subsidized housing within	
-40		developments instead of between developments to	,
718	Dec 06 2020 08:59 AM	avoid stigmatized housing.	n/a
		I live in a housing coop. I think this is the best	
		housing model there is. This might require	
		incentives but I don't like the current model in	
		Condos where everyone is lumped on the lower	
		floors. We also need affordable family housing. A family of 4 cannot live comfortably in a small 2 bed	
		apartment. I'm at the Bain Coop. It's a great	
719	Dec 06 2020 08:54 AM	model.	n/a
		Tax and rent incentives for businesses.	n/a
720	DCC 00 2020 00.41 AW	Urgent need for affordable housing in all new	11/4
721	Dec 06 2020 07:33 AM	developments	n/a
721	DC0 00 2020 07.00 7 (IVI	developments	11/4
		•The push by developers 'to increase density'. Am	
		aware that behind this matter there exists a hidden	
		agenda by developers to buy out homeowners of	
		small cottages along Craven Rd. For the purpose	
		of building three-stories high houses (to replace	
		the cottages) on the block (east side) between	
		Dundas Street East and Lower Gerrard East going	
		north on Craven Road.□	
		• This wouldby force—involve cutting all the 100-	
		year-old+ Manitoba Maple trees that line Craven	
		Road bet. Dundas Street East & Lower Gerrard	
		Street East. □	,
722	Dec 06 2020 05:58 AM	Definitely to an account of the control of the cont	n/a
700	Dec 06 0000 40:00 AM	Definitely to encourage more affordable housing	n/a
723	Dec 06 2020 12:23 AM	with creative and inspiring incentives to do so.	n/a
724	Dec 06 2020 12:08 AM	Deals with building developers: reduced permit	n/a
124	DEC 00 2020 12.00 AW	prices for a capped rent  Have you seen the apartment building beside the	11/4
		LCBO at Greenwood . Density is the wrong	
725	Dec 05 2020 10:48 PM	direction. Please be more creative.	n/a
725	Dec 03 2020 10.40 PW	Have to mix socioeconomic classes. City can offer	11/4
		vouchers. Require certain # of units in new built.	
726	Dec 05 2020 10:39 PM	·	n/a
720	D00 00 2020 10.03 FW	VVIIGLOVOI.	11/4

Respondents	Response Date	Responses	Tags
			9
		To make housing more affordable across the board, we simply need much more of it. We also need to discourage speculation and short-term	
		rental. Also, other municipalities have	
		experimented with heavy property tax surcharges	
727	Dec 05 2020 10:05 PM	, , , , , , , , , , , , , , , , , , , ,	n/a
728	Dec 05 2020 08:32 PM	Build more rental buildings, fewer condos.	n/a
720	Doo 05 2020 09:22 DM	Don't let developers decide what would be an affordable housing and what not □ Don't destroy existing affordable housing out of	n/a
729	Dec 05 2020 08:23 PM	future promise of maybe some affordable housing A percentage of every new condo building should be affordable housing. This integrates the levels of	n/a
		housing and avoids having entire buildings that are	
	Dec 05 2020 08:00 PM	less well kept than others.	n/a
731	Dec 05 2020 05:54 PM	Proximity to public transit	n/a
		Provide financial and developmental support for not-for-profit housing development	
732	Dec 05 2020 05:38 PM	agencies/organizations	n/a
102	DC0 00 2020 00.00 1 W	Incentives to make a portion of all new	TI/ CI
		development affordable housing.	
		Disincentive for landlords to "buy up" units in new	
		condos. It seems that this causes price to	
733	Dec 05 2020 04:38 PM	immediately skyrocket.	n/a
		New developments should be for truly affordable	
		housing. Danforth does not need more condos for	
734	Dec 05 2020 03:31 PM	rich people.	n/a
		Tell developers they must create a certain	
795	Dec 05 2020 02:59 PM	percentage of new housing units (of all types) to be affordable.	n/o
735	Dec 03 2020 02.38 PM	Demand, not encourage, affordable housing and	n/a
736	Dec 05 2020 02:42 PM	small-scale care homes for seniors.	n/a
	Dec 05 2020 02:29 PM		n/a
		TCHC owned public housing to ensure it remains	
738	Dec 05 2020 02:23 PM	affordable in perpetuity	n/a
		a strong emphasis on affordable housing, versus	
739	Dec 05 2020 02:11 PM	building changes to achieve highest possible market value	n/a
	Dec 05 2020 01:47 PM	percentage of affordable housing in all new developments	n/a
741	Dec 05 2020 01:47 PM	The empty store issue is urgent. It is a blight.	n/a
742	Dec 05 2020 01:43 PM	Not for profit, government built housing always best choice	n/a

Respondents	Response Date	Responses	Tags
		The City owned parking lots just north of the	
		Danforth could be moved underground and	
	Dec 05 2020 01:36 PM	affordable housing built on top.	n/a
	Dec 05 2020 01:36 PM	Inclusionary zoning	n/a
745	Dec 05 2020 01:36 PM	A tax on vacant houses.	n/a
746	Dec 05 2020 12:36 PM	Mixed use zoning. Japan is an excellent example - see the graphic on page 4 of this document [https://www.mlit.go.jp/common/001050453.pdf], the "neighbourhood commercial zone" should be a model. □  We also need to advocate for the reinstatement of rent control for units first occupied after Nov. 15, 2018, but as this is a provincial legislative issue, I understand that there is little that can be done on the municipal level. Still, this should be a goal and any changes to zoning should keep this in mind.	n/a
		I believe that all new high rises should be instructed to offer affordable housing in all their new buildings going forward to house those that	II/a
747	Dec 05 2020 12:32 PM	need it.	n/a
	Dec 05 2020 12:31 PM	I'd like to see public housing incorporated into new buildings that the city would support to ensure that there would be some lower cost housing.  Accept that it is the role of the public sector to provide non-institutional affordable housing - and	n/a
749	Dec 05 2020 12:25 PM	get on about the job! mandate a minimum of 20% of units in new	n/a
750	Dec 05 2020 12:09 PM	developments be affordable. mandate, don't encourage	n/a
751	Dec 05 2020 11:57 AM	mandate, not encourage, long term affordable housing.	n/a
	Dec 05 2020 11:54 AM	encourage affordable housing in all new development programs	n/a
753	Dec 05 2020 11:32 AM	Mixed income developments or buildings.	n/a
754	Dec 05 2020 11:18 AM	reducing city development fees and charges will reduce end price of homes, increase foreign buyers tax will increase supply and in turn reduce price	n/a
755	Dec 05 2020 11:09 AM	Goodness only knows because no jurisdiction has been able to figure it out yet. Something truly innovative is needed. It's not just affordable housing it's everything else that supports individuals who need support.	n/a

Respondents	Response Date	Responses	Tags
		incorporate a certain percentage in each building	
		for some affordable housing. I disagree with	
750	Doo 05 2020 40:42 AM	alloting a particular building. It segregates and	2/2
750	Dec 05 2020 10:43 AM	disenfranchises it from the community  By allowing increased heights concessions of	n/a
		residential development affordable rental housing	
757	Dec 05 2020 10:30 AM	could be incorporated in every new development.	n/a
101	D00 00 2020 10.00 7 (W)	Mix affordable housing into existing housing,	11/4
		include in development projects seamlessly, avoid	
758	Dec 05 2020 10:22 AM	'them & us' architectural designs	n/a
		inclusionary zoning ie certain % of new housing	
		developments are affordable. □	
759	Dec 05 2020 10:21 AM	also increase subsidized housing	n/a
		Not encourage, rather require. It should be	
		mandatory in new buildings to have a % that is	
700	D 05 0000 40 47 ANA	more affordable housing and housing with 3	,
760	Dec 05 2020 10:17 AM	bedrooms or more.	n/a
		The reduction of government charges, taxes, etc that add 22% to the cost of new construction. It is	
761	Dec 05 2020 10:07 AM	money wasted on things like this survey.	n/a
701	DC0 00 2020 10.07 7 (W)	Zoning certain properties or units as affordable	11/4
		housing so the rent cannot be increased	
762	Dec 05 2020 09:42 AM	astronomically as the rent in the area increases.	n/a
		affordable for elderly when developing new builds	
763	Dec 05 2020 09:41 AM	with tax incentives.	n/a
		Danforth should be 4 to 8 stories on the north side,	
		perhaps a little lower on the south side to let in	
		light. Do this instead of towers. Two stories is far	
764	Doo 05 2020 00:50 AM	too low. more density along the entire street is	2/2
764	Dec 05 2020 08:58 AM	needed.	n/a
		Consider the people living in the area, what they can afford and what resources they need close by.	
		This area is beautiful because of its diversity. Let's	
765	Dec 05 2020 08:24 AM	embrace it.	n/a

Respondents	Response Date	Responses	Tags
		Pan calca of City of Toronto vacant property and	
		-Ban sales of City of Toronto vacant property and instead convert to affordable/community housing.	
		-City of Toronto should directly fund [tax the	
		wealthy/corporations] and create co-op housing	
		and ban selling land or contracts to private	
		developers. □	
		-Extremely strict, enforced and high punitive fines	
		and criminal charges against developers building	
		and profiting off of poor quality, substandard quality housing. □	
		-Changing City of Toronto laws that have allowed	
		crisis in lack of affordable housing and allowed	
		unfettered profiteering by developers. City	
		councillors who have allowed this to happen	
		should be held accountable.	
766	Dec 05 2020 07:54 AM	-Ban multi-home ownership and ban Air B&B	n/a
		Review all regulations related to building / renting	
		and remove those that are unnecessarily	
		burdensome. Recently a friend looked at putting in a laneway home to provide affordable housing but	
		the costs of doing so were through the roof. He'd	
767	Dec 05 2020 07:41 AM	have to charge a very high-rent.	n/a
		Stop relying on private sector to build affordable	,
		housing. Hasn't worked since the 90s, why try the	
768	Dec 05 2020 06:50 AM	same broken model?	n/a
		Mixed use housing options. Integrated Cooperative	
	Dec 05 2020 06:23 AM	buildings.	n/a
770	Dec 05 2020 05:54 AM	mixed income buildings are great	n/a
		We have enough affordable housing in this area	
771	Dec 05 2020 02:52 AM	already□	n/a
771	Dec 03 2020 02.32 AIVI	Densifying construction in the city core (west of	II/a
		Don Valley Parkway), continued development of	
772	Dec 05 2020 01:22 AM	TTC infrastructure, lowering land transfer taxes	n/a
773	Dec 05 2020 12:14 AM	Define "affordable" would be nice	n/a
774	Dec 05 2020 12:05 AM	More affordable housing and parks	n/a
		If you're going to do public housing do it right. Not	
		like that disgusting fucking tower at Greenwood	
	Dan 04 0000 44:00 DM	and Danforth. Do it right, like Regent park. Main	I =
775	Dec 04 2020 11:33 PM	and danforthbtowers are shit too.	n/a
		Some affordable housing as part of all larger	
		projects like apartments. I don't know how it works,	
		but would it make sense to have a portion of a	
		building set aside or targeted for low income? My	
		impression that all low income housing is together	
776	Dec 04 2020 11:27 PM	or segregated. I don't think that is helpful.	n/a

Respondents	Response Date	Responses	Tags
		Not sure but laneway units are turning out not to	
777	Dec 04 2020 10:26 PM	be affordable.	n/a
		Integrate affordable housing into existing buildings	
		AND build new buildings. Prioritize supportive	
778	Dec 04 2020 10:18 PM	housing with staff onsite.	n/a
	D 04 0000 40 44 DM	Mixed use, height allowances in exchange tor	,
779	Dec 04 2020 10:14 PM	permanent subsidized housing	n/a
700	Doo 04 2020 00:E6 DM	Force developers to participate financially in a	2/2
780	Dec 04 2020 09:56 PM	meaningful way. No token gestures.	n/a
		Require affordable housing - both deeply affordable / rent-geared-to-income and workforce	
		housing in new developments. Also the	
781	Dec 04 2020 09:55 PM	development of new rental housing in general.	n/a
	200 0 1 2020 00:00 1 111	- Affordable housing (and a variety of unit	11,704
		sizes/building types) included in every new	
		development. □	
		- Possibility of laneway homes or other secondary	
		suites, especially in new build SFH and similar	
	Dec 04 2020 09:53 PM	developments	n/a
783	Dec 04 2020 09:42 PM	Should be constructed only at subway stops	n/a
		Every new development should have a mandatory	
784	Dec 04 2020 09:41 PM	percentage of affordable and subsidized units.	n/a
705	D 04 0000 00 04 DN4	Broaden the developable areas to include subway	n/a
	Dec 04 2020 09:31 PM	· · · · · · · · · · · · · · · · · · ·	
/86	Dec 04 2020 09:30 PM	Yes- blended in to all new structures	n/a
		Again, self determined co-ops often appear nicer than City owned buildings that are poorly	
797	Dec 04 2020 09:29 PM	maintained and look like slums.	n/a
707	DCC 04 2020 03.23 FIVI	accommodation for full range of family sizes	II/a
788	Dec 04 2020 09:28 PM	(including singles); mixed-income developments	n/a
700	200 01 2020 00.201 W	Developers should be encouraged to provide	i i i d
789	Dec 04 2020 09:20 PM	mixed housing.	n/a
	Dec 04 2020 09:11 PM	More affordable housing.	n/a
		<u> </u>	

Respondents	Response Date	Responses	Tags
		I'm in favour of affordable housing, I know that	
		there are systemic reasons for poverty, but a	
		higher bar has to be set for building quality than for	
		example, the Don Mount mixed community	
		replacement, which is already looking pretty	
		shabby. Both in the architecture and space for	
		good citizen behaviour, and ample storage so	
		people don't pile their ugly crap on balconies and	
		doorways. Find nicer robust blinds than those	
		godawful vertical things. Higher quality finishing	
		that can take a beating: look to European design of	
		affordable housing. Not sure if that's what you're	
		asking about but it's the first thing I think of when	
		you mention affordable housing. As a passerby	
		who worked in the hipster co-working space across	
		the street from Don Mount. The park there is	
791	Dec 04 2020 09:08 PM	awesome. More of that.	n/a
		Incentivize (and insist) all developers to create	
		mixed-income housing - not just in one section of a	
		building (which segregates people) but combined	
792	Dec 04 2020 08:53 PM	throughout the building.	n/a
	2020120200001111	As above, but not only encourage, but mandate a	,
		percentage of affordable housing in new	
793	Dec 04 2020 08:52 PM	developments.	n/a
		Require developers to transfer ownership of a	,
		percentage of units to the city for use as public	
		housing not the "percentage of market rate"	
		sham we've seen in recent years. Require	
		construction of dedicated rental instead of	
794	Dec 04 2020 08:48 PM	condominium.	n/a
		I don't have enough expertise to know the relative	111 21
		advantages and disadvantages of these various	
		strategies. But I hope they will be carefully	
		considered, prioritizing the concerns of those who	
795	Dec 04 2020 08:32 PM	need the affordable housing	n/a
		Yes. Affordable housing as part of new	
		development or coop buildings. Gear towards	
796	Dec 04 2020 08:27 PM	working class.	n/a
		requirement to have affordable housing area equal	
797	Dec 04 2020 08:25 PM	to a certain % in all new development	n/a
.07	_ 50 0 . 2020 00.20 F W	Blending affordable housing within developments	, G
798	Dec 04 2020 08:23 PM	encourages growth and discourages 'ghettoism'	n/a
, 30	_ 50 0 . 2020 00.20 i W	A % of each build dedicated to low income	, G
		accommodation, without "trading" that for	
799	Dec 04 2020 08:22 PM	_	n/a
799	555 51 2020 00.22 T W	Require residential developments to have	TI, G
200	Dec 04 2020 08:10 DM	minimum affordable units	n/a
800	Dec 04 2020 00. 19 PW	וווווווווווווווווווווווווווווווווווווו	11/d

Respondents	Response Date	Responses	Tags
		Allow for higher construction on residential zones	
801	Dec 04 2020 08:16 PM	that are danforth adjacent	n/a
802	Dec 04 2020 08:05 PM	Shouldn't all housing be more affordable? Skyrocketing real estate values are crazy. But I guess you want to take my tax dollars to subsidies someone else's housing. Not quite fair!	n/a
002	D00 0 1 2020 00.00 1 W		II/G
803	Dec 04 2020 07:57 PM	Encourage affordable housing in new developments (% of units) in the context of the substantially, or totally eliminating parking spaces; as currently mandated the OP. The plan should also recognize/ plan for a commercial car rental place(es) in the context of the overall plan	n/a
		Rent subsidies so people can live wherever they	
	Dec 04 2020 07:50 PM	want.	n/a
	Dec 04 2020 07:38 PM	Mixed housing. Street level should have stores.	n/a
	Dec 04 2020 07:13 PM	Social service organizations, accessibility	n/a
807	Dec 04 2020 07:07 PM	New buildings have affordable units.	n/a
808	Dec 04 2020 06:57 PM	a portion of new developments should be affordable housing; affordable housing units should be integrated with others to encourage a higher level of upkeep & avoid the 'slum' low income apartment buildings & segregated zones	n/a
809	Dec 04 2020 06:53 PM	Make it mandatory to include affordable housing in all new developments	n/a
810	Dec 04 2020 06:53 PM	I believe that subsidized housing would improve both the city and the neighborhood.	n/a
811	Dec 04 2020 06:49 PM	should be interspersed I like the idea of city- owned TINY LANEWAY co-op housing being manageable.	n/a
812	Dec 04 2020 06:46 PM	Mandate some affordable housing in all new housing developments	n/a
814	Dec 04 2020 06:46 PM Dec 04 2020 06:46 PM Dec 04 2020 06:43 PM	All new developments should have an affordable housing element Affordable units in all new developments, Mix use housing	n/a n/a n/a
	Dec 04 2020 06:36 PM	I feel we need to be very careful when we say affordable housing, affordable for who? People who earn minimum wage, Seniors on a limited income? That's what I would like to see included. A good neighbourhood with mixed income	n/a
	Dec 04 2020 06:36 PM	Density/ Approval benefits, Public funded/ backed Co-op housing,	n/a

Respondents	Response Date	Responses	Tags
	·	Look at expanding dwelling types - duplexes,	
		triplexes, etc and other multi residential uses.	
		Laneway housing is not enough and not resulting	
818	Dec 04 2020 06:32 PM	in affordable solutions.	n/a
		subsidized rent, support for rent to own	
819	Dec 04 2020 06:30 PM	developments	n/a
000	Dag 04 0000 00:04 DM	Need to mix affordable housing into any new	/-
	Dec 04 2020 06:24 PM Dec 04 2020 06:21 PM	developments.	n/a n/a
		Higher buildings around subway stations.  Part of all new developments	n/a
022	Dec 04 2020 00.19 FW	Affordability is a constant considered in all	II/a
823	Dec 04 2020 06:19 PM	developments	n/a
	Dec 04 2020 06:14 PM	affordable housing everywhere	n/a
<u></u> .		Require it in all new buildings. Include it in all	,
		public buildings - above the subway stations for	
825	Dec 04 2020 06:12 PM	example	n/a
		Make mix-income buildings a part of planning	
826	Dec 04 2020 05:08 PM	approvals.	n/a
		% Allocation of affordable housing in all new	
827	Dec 04 2020 03:09 PM	developments.	n/a
000	Dec 04 2020 02:22 DM	Mixed use buildings, and a percentage of	2/2
020	Dec 04 2020 02:32 PM	affordable house in every new building incentives to build laneway housing, mixture of rent	n/a
		geared to income + market rate in new	
829	Dec 04 2020 02:26 PM	developments	n/a
		Cooperative housing has had great success as a	
830	Dec 04 2020 01:02 PM	model and should be considered	n/a
		Not an expert here - minimums on every new build -	
		realistic numbers about what is "affordable",	
	D 04 0000 40 55 D14	ensuring these affordable units are made available	,
831	Dec 04 2020 12:57 PM	to the people who need them	n/a
		Incentives (where practical) and hard requirements	
		(where necessary) to ensure that the stock of	
832	Dec 04 2020 12:50 PM	affordable housing keeps up with growth.	n/a
		Incentives and or bylaws to encourage/require	
		developers to provide certain percentage (5-10%)	
833	Dec 04 2020 12:33 PM	of condos as affordable	n/a
		I think incentives would be more appropriate than	
024	Dog 04 2020 44:04 AM	requirements or charges because this isn't an area	n/c
834	Dec 04 2020 11:01 AM	for very intense (thus very profitable) development. encourage affordable housing in all new	n/a
		development programs and incentives to	
835	Dec 04 2020 09:34 AM	, · · · · · · · · · · · · · · · · · · ·	n/a
		Vacant house and storefront tax	n/a
		l .	

Respondents	Response Date	Responses	Tags
- Toopondento	Tresponde Dute	Support alternative housing - like ally housing,	rags
837	Dec 04 2020 07:51 AM	multi unit houses in residential spaces	n/a
007	D00 0 1 2020 01:01 7 (W)	More owned properties to increase resident	11/4
		investment in the neighbourhood. Renters have	
838	Dec 04 2020 03:07 AM	less skin in the game.	n/a
	DCC 04 2020 00.07 7 (W	Something - anything. So many people on the	11/4
830	Dec 04 2020 12:05 AM	street, it's shameful, as such a rich city, to see.	n/a
009	Dec 04 2020 12.03 AW	Vacancy tax, regulations for short term rentals,	II/a
840	Dec 03 2020 10:38 PM	increased accountability to prevent renovictions	n/a
0+0	Dec 03 2020 10.30 1 W	Allow licensed rooming houses. They exist	II/a
		anyway, but are not inspected and some are not all	
0.44	Dec 03 2020 10:22 PM	are safe fire, cleanliness, etc.	n/a
041	Dec 03 2020 10.22 FW		11/a
		Don't create architecture and landscaping ghettos as was done with the original, shut-off regent park.	
		Make sure there is money and manpower to	
		maintain the buildings so that they don't become	
842	Dec 03 2020 10:11 PM	increasingly decrepit.	n/a
072	DCC 00 2020 10.111 W	Incentives to encourage affordable housing,	11/4
		partner with Community Agencies to help develop	
		and support, designate a % of street that must be	
		affordable based on recommendations of OCASI	
843	Dec 03 2020 09:28 PM	and other such sources	n/a
	Dec 03 2020 08:58 PM	Those both sound good.	n/a
044	DCC 00 2020 00.00 1 W	require affordable housing in new developments,	11/4
845	Dec 03 2020 08:53 PM	stop letting developers run the show	n/a
040	DCC 00 2020 00.00 1 W	don't just encourage - require affordable housing in	11/4
846	Dec 03 2020 07:59 PM	all developments	n/a
040	DCC 00 2020 07.00 1 W	Mandate, not encourage. I would like to see	11/4
847	Dec 03 2020 07:58 PM	'deeply- affordable' spaces incentivized.	n/a
041	DCC 00 2020 07.00 1 W	ассріу апогааме зрассо посталігост.	11/4
		Incentives such as extra density in exchange for	
		deeply affordable housing should be strongly	
		considered. Also firmer requirements to replace	
		rental housing above retail in new developments to	
848	Dec 03 2020 07:36 PM	account for the affordability of the units being lost.	n/a
340	2 1 3 0 0 2 0 2 0 0 7 . 0 0 T W	Affordable housing is important but there is	.,, 4
		enough lower rent housing there already. Make	
849	Dec 03 2020 07:27 PM	the Danforth renewed like Bloor St	n/a
340		Explore population diversity to bring new business	. ,, u
		and job opportunities. Hence, being more money	
850	Dec 03 2020 07:06 PM	so people can afford current prices	n/a
	Dec 03 2020 07:03 PM	No to condos. Area cannot sustain density	n/a
	Dec 03 2020 06:36 PM	Co ops like Bain	n/a
032	200 00 2020 00.00 T W	OO OPO IIIKO DAIIT	1 1/ U

Respondents	Response Date	Responses	Tags
		Encouraging the building of more triplexes and	
		walk-up apartments, and encouraging the creation	
		of more cooperative housing of a variety of	
		housing types through the use of a Community	
		Land Trust (CLT) model. The East End is one of	
		the last remaining (relatively) affordable areas of	
		the city. There are great examples of cooperative	
		housing all over the east end (Coxwell Stables,	
		Bain Cooperative), however there are massive	
		waiting lists because there has been limited new	
		development. Cooperatives support security of	
		tenure and will help ensure that the East End	
		remains a mixed income neighbourhood and not	
		just an enclave for upper middle class residents.	
		The city should be lobbying the Federal Government to provide more incentives and	
		subsidies for municipalities to build cooperative	
		housing in partnership with non-profit housing	
853	Dec 03 2020 06:29 PM	providers.	n/a
	Dec 03 2020 06:29 PM	•	n/a
	Dec 03 2020 06:26 PM		n/a
000	D00 00 2020 00.20 1 W	viriatever meder has prevent to be educated	11/4
		mandatory affordable housing in all new buildings.	
		also, make the definition of affordable actually	
856	Dec 03 2020 06:24 PM	affordable i.e. someone on ODSP can afford it.	n/a
	Dec 03 2020 06:24 PM		n/a
		If everyone had a education then you wouldn't	
		need affordable housing as much. Educated	
		people tend to not need affordable housing. If you	
		invite the world to live here you should make sure	
		that they don't end up on the system. Working 3	
		jobs is not much of a life is it. Taking care of their	
		children they never see, and leaving them to the	
858	Dec 03 2020 05:53 PM	streets to fend for themselves.	n/a
		This area really does not need anymore condos	
		etc. But also it doesn't need any more low income	
0.50	D 00 0000 05 00 DM	housing as the area has been feeling very unsafe	,
	Dec 03 2020 05:36 PM	lately.	n/a
860	Dec 03 2020 05:29 PM		n/a
		Not sure, but those sketchy highrise buildings Main	
004	Dog 02 2020 05:24 DM	and danforth is a real problem. Victoria park and	n/o
861	Dec 03 2020 05:24 PM		n/a
		Take other measures besides mandating mixed	
		use. Its unfair for people to be paying such drastically different rates for the same high end	
862	Dec 03 2020 05:05 PM	,	n/a
002	200 00 2020 00.00 T W	10014011IIIII 1004IIOII.	11,4

Respondents	Response Date	Responses	Tags
	·	encourage affordable housing in all new	
		development programs and incentives to	
863	Dec 03 2020 04:51 PM	encourage affordable housing	n/a
		Laneway housing. □	
		Mixing high end and affordable housing so not to concentrate affordable housing into one area.	
		A vacant storefront tax to discourage owners from leaving storefronts vacant until a large corporate	
864	Dec 03 2020 03:51 PM	tenant comes along.	n/a
865	Dec 03 2020 01:54 PM	mandated minimum mixed housing □	n/a
		Mixed income development would be ideal.	
		Incentivize developers especially smaller	
866	Dec 03 2020 01:27 PM	developers willing to develop smaller lots.	n/a
		Taking existing buildings and retro-fitting them to create small pockets of affordable housing, rather than custom-built mid-rises. Also, a variety of types, styles and sizes of affordable housing (old and new, rental and sale, families and individuals,	
867	Dec 03 2020 01:14 PM	etc.).	n/a
868	Dec 03 2020 01:13 PM	Build affordable housing away from main thoroughfare and do it in way that won't interrupt critical mass of Main Street.	n/a
		Require that developers build some affordable housing in new developments, or they don't receive building permits. Also, raise Land Transfer Tax so the city has more money for affordable	
869	Dec 03 2020 01:00 PM	housing.	n/a
870	Dec 03 2020 12:45 PM	yes yes yes □ Allow higher densities, floor levels, heights at nodes and lower parking requirements, allow more offices, condos, rental appartments and this will allow low rental units to be negotiated better with potential developer. Allow more, get more affordable housing.	n/a
	Dec 03 2020 12:42 PM	The ones mentioned in the question	n/a
	Dec 03 2020 11:31 AM	Ensure any mixed-income developments do not price out low-income residents. Engage residents in the decision making process. Create sustainable and resilient housing, mindful of our climate goals. Create a tax for developers that is funnelled into low-income resident support.	n/a
		All new developments should include both affordable housing and rent-geeared-to-income	
873	Dec 03 2020 11:28 AM	housing.	n/a

Respondents	Response Date	Responses	Tags
	·	Rent to own options, increasing the number of	
		units, increasing the bedrooms in affordable	
		housing options to allow for families, less historical	
874	Dec 03 2020 10:58 AM	sites to allow for new developments	n/a
		Encourage densification of areas surrounding the	
		Danforth, as well. It's mostly single-family homes	
		and there are opportunities for low-rise, 3-4 storey	
075	Doo 02 2020 40:44 AM	buildings to house people affordably while	nlo
	Dec 03 2020 10:14 AM Dec 03 2020 10:10 AM	maintaining a residential feel.  Encourage affordable housing	n/a n/a
	Dec 03 2020 10:10 AM	Coops work. Invest in their mortgages.	n/a
	Dec 03 2020 10:10 AM  Dec 03 2020 09:52 AM	A mix, even in the same building.	n/a
070	Dec 03 2020 09.32 AW	economics says that affordable housing	II/a
		fundamentally comes to outpacing demand with	
		supply. There is no sustainable strategy to keep	
		housing affordable if there is simply not enough	
879	Dec 03 2020 08:58 AM	supply.	n/a
		Affordable/secure housing in all new	
		developments. Housing co-operatives and space	
880	Dec 03 2020 08:54 AM	for social enterprises.	n/a
		It would be a matter if fiscal responsibility to the	
881	Dec 03 2020 12:05 AM	taxpayers.	n/a
000	D 00 0000 00:44 DM	Mada: b: di i da da da ada la	
882	Dec 02 2020 08:44 PM	Multi use buildings, i.e. stores underneath housing.	n/a
		increase supply by reducing bureaucratic barriers like height limits and heritage requirements for	
883	Dec 02 2020 08:37 PM	marginal buildings	n/a
000	D00 02 2020 00.01 1 W	affordable housing in all new developments and	TI/G
884	Dec 02 2020 06:54 PM	general rent control	n/a
		affordable housing & market rental buildings in one	
885	Dec 02 2020 06:43 PM	/ integrate the neighbourhood	n/a
		Mix affordable housing with market rate. More 3	
886	Dec 02 2020 06:23 PM	bedrooms!	n/a
		Putting in small, affordable infill housing is great	
		but small (no more than 20 units) is the key. If it's	
		,	
		for families, fewer, larger units with some outdoor	
007	Dog 02 2020 02:26 DM	for families, fewer, larger units with some outdoor space required. For seniors, smaller units with	2/2
887	Dec 02 2020 03:26 PM	for families, fewer, larger units with some outdoor space required. For seniors, smaller units with more accessability.	n/a
887	Dec 02 2020 03:26 PM	for families, fewer, larger units with some outdoor space required. For seniors, smaller units with more accessability.  Ensuring affordable and usable retail spaces in	n/a
887	Dec 02 2020 03:26 PM	for families, fewer, larger units with some outdoor space required. For seniors, smaller units with more accessability.  Ensuring affordable and usable retail spaces in new buildings, avoiding large commercial tenant	n/a
		for families, fewer, larger units with some outdoor space required. For seniors, smaller units with more accessability.  Ensuring affordable and usable retail spaces in new buildings, avoiding large commercial tenant spaces in favour of encouraging individual and	
	Dec 02 2020 03:26 PM  Dec 02 2020 02:20 PM	for families, fewer, larger units with some outdoor space required. For seniors, smaller units with more accessability.  Ensuring affordable and usable retail spaces in new buildings, avoiding large commercial tenant spaces in favour of encouraging individual and small business occupancy	n/a n/a
		for families, fewer, larger units with some outdoor space required. For seniors, smaller units with more accessability.  Ensuring affordable and usable retail spaces in new buildings, avoiding large commercial tenant spaces in favour of encouraging individual and	
888		for families, fewer, larger units with some outdoor space required. For seniors, smaller units with more accessability.  Ensuring affordable and usable retail spaces in new buildings, avoiding large commercial tenant spaces in favour of encouraging individual and small business occupancy  End bartering with developers for affordable units	

Respondents	Response Date	Responses	Tags
		I think all areas that can support higher density (in	
		this case, 4-5 storeys by right, and up to 8-9 by the	
		'avenue' designation) should be developed to increase availability of housing stock in order to	
		increase supply, with an encouragement for	
891	Dec 02 2020 01:10 PM	affordable housing	n/a
892	Dec 02 2020 01:05 PM	More co-ops could be an option	n/a
		Affordable housing levels should shorten	
		development timelines, should soften the heritage	
		and shadow lenses (some shade on a backyard is	
803	Dec 02 2020 12:39 PM	not worth avoiding at the cost of generations of lost housing).	n/a
033	DCC 02 2020 12.33 1 W	encourage affordable housing in all new	II/a
		development programs and incentives to	
		encourage affordable housing - this is VERY	
894	Dec 02 2020 12:20 PM	IMPORTANT	n/a
	Dec 02 2020 11:31 AM	No clusters, make it like a co op	n/a
	Dec 02 2020 11:16 AM	as you state	n/a
	Dec 02 2020 11:15 AM	should be a must in all new designs	n/a
898	Dec 02 2020 10:54 AM	Mixed use and mixed income housing	n/a
		Yes to both of those. Truly affordable, however.	
		The city's definition of affordable needs to change -	
		- instead of defining affordable relative to average	
		rent, define it in terms of average income for	
		people living on ODSP etc. Average rent has gone	
		out of control in this city. We are driving out	
900	Doc 02 2020 10:12 AM	everyone who doesn't either already own their	n/o
099	Dec 02 2020 10:12 AM	home, or doesnt have an above average income.  Encourage additional story on existing 2-story	n/a
900	Dec 02 2020 09:44 AM	buildings	n/a
	200 02 2020 0011171111	Incentives to provide affordable housing in all new	, 🛥
		development or reduced rent for non-profit entities	
		(i.e. child care, social services, city services like	
901	Dec 02 2020 08:52 AM	libraries or community centres)	n/a
		developments with diff condos for diff budgets, so	
		low income don't get ghettoized. mixed income	
902	Dec 02 2020 12:48 AM	housing □	n/a
302	200 02 2020 12.40 AW	Include affordable housing in all new development.	11/ U
903	Dec 01 2020 11:11 PM	There is a huge need for it.	n/a
		mix inclusionary zoning + opportunities for non-	
904	Dec 01 2020 11:01 PM	profit and co-operative housing types	n/a
		Mandata offendable bassing and assume a built	
905	Dec 01 2020 10:25 DM	Mandate affordable housing and purpose built	n/a
905	Dec 01 2020 10:25 PM	rental. TCHC co-development like in Regent Park.	n/a

Respondents	Response Date	Responses	Tags
		You don't put inexpensive housing on expensive	1 4.90
		land/ most desirable/ on top of subway. That's just	
		silly. Maybe further east where land values are	
		lower, toward Main. Or into East York. □	
906	Dec 01 2020 09:41 PM	lower, toward Main. Or into Edot Tork.	n/a
000	D00 01 2020 00.111 W	Apply current incentives in new developments	11/4
907	Dec 01 2020 09:41 PM	where applicable	n/a
001	D00 01 2020 00.411 W	Mixed residential and non-traditional type housing	11/4
		(multi generational / flex space ) needs to be a	
908	Dec 01 2020 09:26 PM	, ,	n/a
300	D00 01 2020 00:20 1 W	I'd like to hear about all the options available	11/4
		maybe including co-ops, revitalization of some of	
		the large mid-century modern rental apartment	
ana	Dec 01 2020 09:06 PM	buildings	n/a
	Dec 01 2020 09:00 PM	inclusionary zoning bylaws	n/a
310	DCC 01 2020 03.01 FW	Yes-encourage affordable housing in all new	11/4
		development programs and incentives to	
		encourage affordable housing □	
		Other: implement retail rent & tax controls, and tax	
911	Dec 01 2020 08:48 PM	incentives + grants for retail businesses	n/a
311	Dec 01 2020 00.401 W	make sure every development meets minimum	II/a
012	Dec 01 2020 08:36 PM	affordable housing requirement	n/a
312	Dec 01 2020 00.30 FW	Need to stop the over-development and expansion	11/a
042	Dec 01 2020 08:32 PM	of city. Stop ownership by non residents. Put Canadian residents first	n/a
			n/a
	Dec 01 2020 07:57 PM		n/a
910	Dec 01 2020 07.57 PW	Minimum amount in all projects up to 30percent	II/a
		Property tax discounts for affordable housing.	
046	Doo 04 2020 06:29 DM	Reduce car parking requirements. Eliminate gas	2/2
916	Dec 01 2020 06:38 PM	line connection requirements.	n/a
047	Dec 04 2020 06:20 DM	Any development is required to be 500/ efferdeble	2/2
917	Dec 01 2020 06:30 PM	Any development is required to be 50% affordable.	n/a
040	Dog 04 2020 06:22 DM	build more condos, stop restricting the supply of	n/c
	Dec 01 2020 06:22 PM	new housing with excessive restrictions	n/a
919	Dec 01 2020 06:07 PM	Housing that families can live and grow in	n/a
		Incentives must be offered and if the city can	
		contribute land to any new development affordable	
000	Dog 01 2020 05:26 DM	housing would have to be increased beyond minimum levels.	n/a
920	Dec 01 2020 05:36 PM		n/a
004	Dec 04 0000 04.50 DM	Force affordable housing units to occupy at least	2/2
921	Dec 01 2020 04:53 PM	10% of all new builds, no exceptions.	n/a
		Require that 50% of all new units after 2020 be	
		rental with top quartile operator/mangers. City	
		should demonstate by putting family rental housing	
		in the southeast corner of Coxwell & Danforth-on	
022	Dec 01 2020 04:14 PM	the subway (owner by Ontario pension plans and	n/o
922	Dec 01 2020 04.14 PM	the City.)	n/a

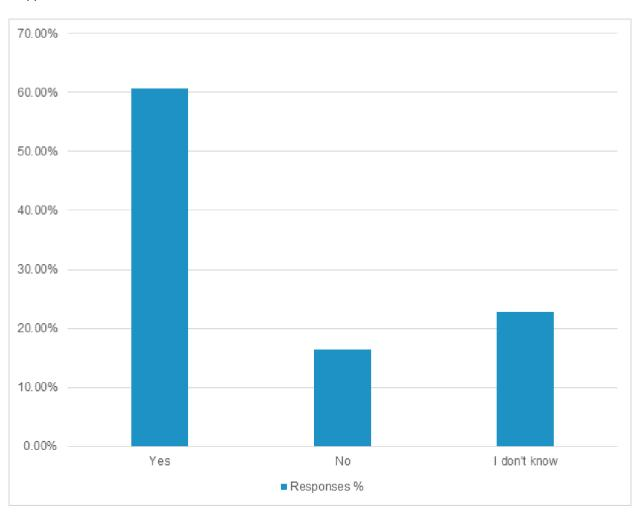
## Danforth Study - Community Meeting 3 Survey

Respondents	Response Date	Responses	Tags
923	Dec 01 2020 02:40 PM	Both.	n/a



## Q 42.Do you feel that the Transition Zone would provide a good opportunity to expand housing in the area?

Answered 1892 Skipped 635

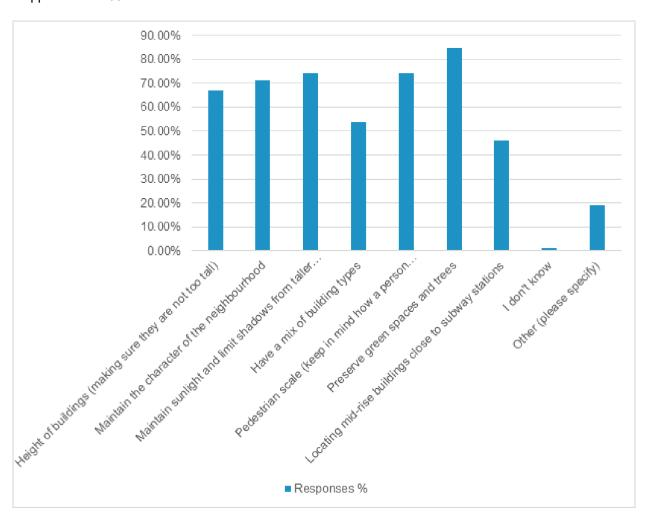


Answer Choices	Responses %	Responses #
Yes	60.68%	1148
No	16.49%	312
I don't know	22.83%	432



## Q 43. What additional matters should we consider when testing different building massing, heights and zoning?

Answered 1923 Skipped 604







## **Community Meeting 3 Survey Results**

Answer Choices	Responses %	Responses #
Height of buildings (making sure they are not too tall)	67.08%	1290
Maintain the character of the neighbourhood	71.09%	1367
Maintain sunlight and limit shadows from taller buildings	74.10%	1425
Have a mix of building types	53.72%	1033
Pedestrian scale (keep in mind how a person interacts with the street and their relationship with the buildings)	74.05%	1424
Preserve green spaces and trees	84.87%	1632
Locating mid-rise buildings close to subway stations	46.18%	888
I don't know	1.25%	24
Other (please specify)	18.98%	365

Respondents	Response Date	Other (please specify)	Tags
	·	The whole neighbourhood is walking distance to the	
		subway. The transition zone is too small. The whole	
1	Jan 24 2021 12:54 PM	neighbourhood needs to be upzoned.	n/a
		This transition zone needs to be significantly larger. If	
		it was my call, I would say "the greater of a) 300m from	
		Danforth Ave, or b) until the first street which runs	
2	Jan 23 2021 07:27 PM	parallel to Danforth Ave." Use Montreal as a model!	n/a
		Homeowners don't have the right to prevent changes	
		around them in perpetuity. We need significantly more	
3	Jan 22 2021 09:12 PM	density around transit stations	n/a
4	Jan 22 2021 04:59 PM	No parking added.	n/a
		Connected Transits- subway, GO, bus, street car all	
		easily connected in any weather conditions. Tunnel	
5	Jan 22 2021 10:56 AM	type overhead or underground stream	n/a
		Don't make all ground floor spaces generic retail.	
		Consider art studios, fabrication spaces, and light	
		industry (like coffee roasting), especially in the	
		Transition Zones with laneway access to create	
6	Jan 22 2021 12:57 AM	laneway studios.	n/a
		Regarding Question 31: I am fine with added density	
		behind the Danforth, but I am not confident that this	
		can be achieved along this entire strip. For example,	
		parts of the identified strip include half of an apartment	
		building, most of Holy Name Parish and the entire	
		Greek Orthodox church. These are important housing and cultural resources that already exist, and we	
		shouldn't be encouraging redevelopment here. The	
		transition zone in general is a good idea; the	
7	Jan 21 2021 03:04 PM	geography just needs to be tweaked a little.	n/a
		Providing for the missing middle!	n/a
J	53.1 20 202 1 00.00 1 W	Densification would enrich the community, allowing for	. ,, \
		more money to flow through the local economy. The	
		subway stops are close enough together along the	
		Danforth that there's no reason to limit growth to being	
9	Jan 20 2021 03:26 PM	'close' to one.	n/a
		Very few possibilities for other than mixed use	
		buildings. Perhaps try to maintain the existing places	
10	Jan 20 2021 02:52 PM	of worship.	n/a
		The impact that height & density have on the	
		neighborhood should not only consider the present.	
		The future population should not be overlooked.	
		Subway stations are crucial points in our city that as	
		many residents should have close access to as	
		possible in order to avoid traffic & pollution. Maximum	
11	Jan 20 2021 02:04 PM	potential height & density should not be overlooked.	n/a

Respondents	Response Date	Other (please specify)	Tags
		Allow taller heights, allow for missing middle homes	
		beyond the transition zone (i.e. duplexes, triplexes)	
12	Jan 20 2021 01:37 PM	, , ,	n/a
		everywhere is close to the subway on the danforth so	
13	Jan 20 2021 11:36 AM	,	n/a
		Consider allowing the lower density housing to be	
14	Jan 20 2021 09:01 AM		n/a
	Odii 20 202 i 00:01 / iiii	look at failures elsewhere in the city where building	, 🔾
15	Jan 20 2021 07:48 AM	height destroys the character of the street.	n/a
	Jan 19 2021 09:34 PM		n/a
10	Jan 19 2021 09.54 FW		II/a
		More residents means more dogs - ensure adequate	
47	I 40 0004 00:00 DM	green space for additional dogs, as many dog parks	
17	Jan 19 2021 09:22 PM	, ,	n/a
		Planning needs to get over itself when it comes to	
		height; it's absurd. You couldn't even help yourself in	
		this survey, including "making sure they are not too	
		tall." JFC. Get with the times and stop letting single	
		family home owners rule this city. In fact nearly all	
		options in this question start from the premise that	
		height and density are bad. The Planning Department	
		is an active and willing contributor to worsening	
		inequality in our city and you should be ashamed of	
18	Jan 19 2021 09:01 PM	yourselves.	n/a
		YES we need a transition zone; however, this is hardly the best that the City could do. It needs to be at least 250 to 300 metres deep from Danforth to make a real impact and provide the density and affordable housing that this city requires. There is zero reason to limit the	
19	Jan 19 2021 08:16 PM	boundary of this to the Green P parking lots.	n/a
	Jan 19 2021 05:53 PM	Greater heights at major intersections/subway stations (up to 12 storeys at the corners, subject to sidewalk widening). Extend transtion zones further north-south where these do not compromise historical buildings.	n/a
		Why doesn't the city invest on building on top of new	
		transit stations? It would both economical and create	
21	Jan 19 2021 02:49 PM		n/a
<u> </u>		Work with developers to incentivize them to build more	,
22	Jan 18 2021 09:05 PM	·	n/a
	Jan 18 2021 07:37 PM	Negative effects of wind tunnels on pedestrians & cyclists. I have no issues with building up, but the design of buildings have a big impact on whether it remains pleasant at street level. Please ensure that taller buildings incorporate features that redirect wind	n/a
		Logan Green Field was hard fought. Other green	
24	Jan 18 2021 06:05 PM	space must be preserved.	n/a

Respondents	Response Date	Other (please specify)	Tags
		Don't let NIMBY owners of existing single family	
		homes impose overly onerous restrictions that	
		preserve their properties' exposure to sunlight. This is	
		unreasonable considering that they live a block away	
	Jan 18 2021 05:28 PM	,	n/a
26	Jan 18 2021 01:47 PM	, 1	n/a
		Remove the bike lanes, we have no room for	
		increased pedestrian traffic if the bike lanes are not	,
27	Jan 18 2021 10:15 AM	moved.	n/a
		Locate 4 or 5 storey buildings at subway stations.	
		Please start small. We can move the city higher	
00	1 47 0004 44 00 DM	gradually. Give those near the main roads a bit of time	,
28	Jan 17 2021 11:26 PM	,	n/a
60	lon 47 0004 40 00 AM	Consider everything that would be important to you if	2/2
29	Jan 17 2021 12:06 AM		n/a
00	lon 16 0004 00:45 DM	Access for cars to get to and from garages in their	n/a
30	Jan 16 2021 09:15 PM	alleyways	n/a
		PLEASE DO NOT RUIN OUR NEIGHBOURHOOD WITH HUGE CONDOS THAT ONLY RICH PEOPLE	
24	Jan 16 2021 01:32 PM	LIVE IN	n/a
		Allow for retail in these transition zones as well.	n/a
32	Jan 15 2021 01.30 PW		II/a
		Increase greenspace, parkland and public areas to accommodate increase in density. Maintain "main	
		street" facade along Danforth. The two or three story	
		business/apartment is a defining characteristic of this	
		area. Is it possible to keep these buildings and build	
33	Jan 15 2021 12:15 PM	·	n/a
		Seriously considering if this neighborhood can even	,
		handle that much more considering our stressed public	
34	Jan 15 2021 08:33 AM	transit system.	n/a
		Increase density and height limits throughout the area	
		and allowed mixed uses (residential and commercial)	
35	Jan 14 2021 08:12 PM	throughout	n/a
		Find opportunities to maximize the population on this	
36	Jan 14 2021 05:56 PM	subway corridor to better support retail and services.	n/a
		Adding, not just preserving, green space. If we	
		welcome more people into the hood, where are these	
		people going to go for getting fresh air and a break	
		from WFH or walking their dogs? We can't all be in	
	Jan 14 2021 05:15 PM		n/a
38	Jan 14 2021 12:48 PM		n/a
	1 10 000 1 00 00 7	The density of the neighbourhood is already high	,
39	Jan 13 2021 08:03 PM	enough.	n/a
10	In 40 0004 00:40 DM	Maintain annall huain agas an durat lanna land	-1-
	Jan 13 2021 03:40 PM	9	
41	Jan 12 2021 09:00 PM	The focus on lower building height is too finicky.	n/a

Respondents	Response Date	Other (please specify)	Tags
rtoopondonto	rtooponoo Bato	We should allow much taller buildings near subway	. a.go
42	Jan 12 2021 07:44 PM	stations. 10-20 stories.	n/a
	0411 12 2021 011111 111	We haven't gotten rid of cars yet. Would the transition	11/4
43	Jan 12 2021 04:59 PM	buildings have parking underneath?	n/a
	0411 12 202 1 0 1100 1 111	Agree on Mid rize and transition buildings for most	1174
		zones, but would love to see much higher buildings	
		than midrise at key major intersections and subway	
		nodes especially at broadview and danforth all corners	
		to allow for future flagship and entry feature	
44	Jan 12 2021 04:30 PM	developments.	n/a
		Light to the street between the mid-rise buildings and	
		transitional buildings is important to the success of this	
		transition. Multiple pedestrian routes through mid-rise	
		development on the danforth and the transitional	
45	Jan 12 2021 12:37 PM	buildings to the Neighbourhoods behind.	n/a
46	Jan 12 2021 12:10 PM	"making sure they are not too tall" is regressive	n/a
		Not a fan of mid rise buildings. Where will you put the	
	Jan 12 2021 11:58 AM	parking?	n/a
	Jan 12 2021 11:19 AM	,	n/a
49	Jan 12 2021 10:51 AM	No more.condos.	n/a
		The transition zone should be extended north and	
		south of the area shown to help spread out the	
		development across the neighborhood while	
50	lam 40 0004 40:05 AM	maintaining the character and scale (medium-density)	2/2
50	Jan 12 2021 10:25 AM	<u> </u>	n/a
		Please do not go forward with this. It would ruin the Danforth, crush the businesses and turn the Danforth	
51	Jan 12 2021 10:16 AM		n/a
<b>V</b> 1	0411 12 2021 10:10 7 (W)	Into a roung non note	11/4
		Why not high-rise buildings close to subway stations?	
		Broadview, Pape, Coxwell stations could certainly	
		accomodate, especially with the Ontario line. If not	
		here, where? Toronto needs housing and it will be a	
		wasted effort if we choose to to build along new transit	
		investments. There shouldn't be unequal treatment	
52	Jan 12 2021 10:05 AM	between here and less propsperous neighbourhoods.	n/a
		The affordable housing crisis will not be solved without	
		intensification. If shadow impacts are limited there	
		should be no reason why building should have to	
		adhere to any stringent built form guidelines. Allow the	
		shadowing to drive the built form. This will result in	
		some taller buildings where it's appropriate. This is a	
		must if we want to get housing prices in check in	
		Toronto and prevent young people from moving out of	
52	Jan 12 2021 09:59 AM	the City where they can afford the rent or to purchase a home or condo.	n/a
- 33	Jan 12 2021 09.39 AW	a nome of condo.	11/4

Respondents	Response Date	Other (please specify)	Tags
		The building should be much taller. The minimum	
		height should be 30 stories. A gradual transition is	
54	Jan 11 2021 10:24 PM	absurd and unnecessary.	n/a
55	Jan 11 2021 10:16 PM	Increased density means more cars on the road, so having them closer to subways is a good idea, Assuming people gain back faith in the transit system	n/a
56	Jan 11 2021 10:06 PM	Population (public transportation, you are making overcrowded areas!))and pollution (more peoplemore garbage!)	n/a
57	Jan 11 2021 09:14 PM		n/a
58	Jan 11 2021 08:50 PM	·	n/a
59	Jan 11 2021 08:47 PM		n/a
60	Jan 11 2021 08:34 PM	The city needs to plan for high-rise to allow for a larger diversity of families to live in this neighborhood not just wealthy families who can afford detached homes and families who qualify for affordable housing programs. Restricting heights so severely only serves to turn the Danforth into another Annex - an area of high amenities but only accessible to white upper class residents.	n/a
61	Jan 11 2021 08:28 PM	where there is a transition zone - can relax step-down requirements at rear of mid-rise building on Danforth.	n/a
62	Jan 11 2021 08:27 PM	_	n/a
63	Jan 11 2021 08:08 PM	3 ,	n/a
64	Jan 11 2021 07:39 PM	Pedestrian safety to access alleyways,. Building on the Parkettes, just closes us in further, many alleys have limited access.	n/a
65	Jan 11 2021 06:45 PM	types of units that are being included in the developments, including an increased number of 2/3 bedroom family size units to support the demographics of the character of the area, something that is not seen in other development areas of the city.	n/a
	Jan 11 2021 06:35 PM		n/a
	Jan 11 2021 06:31 PM	Manhattan style, retail on the ground floor, parking if	n/a

Respondents	Response Date	Other (please specify)	Tags
		I don't have a problem with the transition zone size, but	
		why locate in the one spot in which the Greek church	
		tower, perhaps the defining visual landmark of the	
		Danforth, get's sandwiched from view? Literally put it	
68	Jan 11 2021 03:57 PM	on any other part of the strip.	n/a
		I'm not sure I understand the rationale and/or ultimate	
69	Jan 11 2021 03:28 PM	objectives for establishing "transition zones".	n/a
		Not sure where this fits but increase the height allowed	
		to renovate houses & extend. Particularly, edwardian	
		homes. It should only be allowed to those who plan on	,
	Jan 11 2021 01:58 PM	increasing density. https://www.phaedrus.studio/hi-lo	n/a
71	Jan 11 2021 08:49 AM	High rise form area, mid rise at transition zone	n/a
		Ensure new buildings have to be beautiful and	
	. ,	incorporate lots of parkland, trees, picnic areas, safe	_
72	Jan 10 2021 01:22 PM	cycling around them	n/a
		All great considerations. This addresses many of my	
	Jan 10 2021 01:11 PM	concerns.	n/a
74	Jan 10 2021 11:50 AM	integration with the subway stations.	n/a
		all of the above is nimbyism. we should allow	
		development to occur in the few areas in the city in	
		which they are allowed to be built. buildings should not	
		be rewquired to terrace, shadows are inevitable and	
		neighbourhood character occurs in the adjacent	
		neightbourhoods. our city planning policys are failing	
		for new residents of toronto. they seemed to be	
	1 40 0004 44 40 414	catered to people with 3 million dollar homes who dont	,
/5	Jan 10 2021 11:42 AM	want change and are fearful of new comers.	n/a
		I own a house two blocks south of the Danforth, just	
		east of Coxwell. I bought it in 1999, when the	
		neighbourhood was lovely, quiet and lined with trees.	
		That has changed dramatically over the past few	
76	Jan 10 2021 09:04 AM	years. We all know that once the city starts	n/a
76	Jan 10 2021 03.04 AM	developing, they will make a mess of everything.	11/4
		you ask if I "feel" that the trans' zone would increase housing. You have not indicated that is what it would	
77	Jan 09 2021 09:01 PM	be used for. If housing, yes, good idea, if retail, no.	n/a
	Jan 09 2021 07:43 PM		n/a
70	Jan 03 2021 07.43 FW	Absolutely NO to this idea of transition zones on the	ıı/a
70	Jan 09 2021 05:25 PM	north side!!	n/a
	Jan 09 2021 04:58 PM	Parking	n/a
80	Jan 08 2021 04.30 PM	rainiiy	11/4
		increase walkability and continuity between the parking	
94	Jan 09 2021 03:31 PM	increase walkability and continuity between the parking lots / green spaces mentioned north of danforth	n/a
			n/a
82	Jan 09 2021 02:26 PM	Se my notes earlier of mix type of residential options	11/d
		Do not exceed 5 stories; regulate number of 5 story	
02	Jan 09 2021 12:54 PM	buildings on Danforth Ave to preserve above recommendations.	n/a
03	Jan 03 2021 12.34 PW	recommendations.	11/a

Respondents	Response Date	Other (please specify)	Tags
_	_	I vehemently oppose this and will protest.	n/a
85	Jan 09 2021 11:21 AM	Built more on residential streets	n/a
86	Jan 09 2021 09:04 AM	limit high rises and vehicles	n/a
		Transition zones should allow 6 storeys. The risk is	
		minimal, there are few appropriate properties. We	
		should allow small assemblies of land immediately	
87	Jan 09 2021 09:04 AM	adjacent to transition zones and Danforth ave.	n/a
		On the map it looks as though the transition areas	
		might be existing green spaces. How can that be part	
88	Jan 09 2021 12:05 AM	of ensuring we have green spaces?	n/a
		I don't want Danforth turning into a condo alley. Too	
		many people with not enough green space, dog parks,	
		amenities etc make for a less quaint place to live and	
	Jan 08 2021 06:18 PM		n/a
90	Jan 08 2021 05:16 PM	preserving vehicle access to laneways for residents	n/a
		Implementing strict design controls for new builds to	
		ensure materials and design are consistent with	
91	Jan 08 2021 12:08 PM	3, 3	n/a
		Since the transition zone is right on the subway line,	,
92	Jan 08 2021 10:41 AM	•	n/a
		What about Donlands, Greenwood, Coxwell, and	
	Jan 08 2021 10:37 AM		n/a
94	Jan 08 2021 09:18 AM	· · · · · · · · · · · · · · · · · · ·	n/a
		Should strongly consider building taller especially near	
0.5	I 00 0004 00-F0 AM	subway stations. If we can't get density there, then	1-
	Jan 08 2021 08:53 AM	0 0 0	n/a
	Jan 07 2021 11:52 PM	, ,	n/a
97	Jan 07 2021 05:19 PM		n/a
		How to bring nature into the city with native flora and	
00	lon 07 2024 42:02 DM	fauna. Rather than preserve green space and trees	n/o
90	Jan 07 2021 12.03 PW	have more. Have living walls, for example.	n/a
		Releasing a survey to all residents of the area to see if there is support/opposition for increasing building	
gg	Jan 07 2021 10:35 AM		n/a
33	Jan 07 2021 10.55 AW	Keep as many historic, century-old buildings intact on	II/a
		Danforth. That's part of the charm of the area, and	
100	Jan 07 2021 02:16 AM	other neighbourhoods in Toronto.	n/a
100	0411 07 2021 02.10 7 W	care regressarries de la referite.	11,74
		Traffic patterns - especially if the pilot is approved for	
		danforth lane reductions. High density buildings should	
		therefore be focused at major intersections so as to	
		not overwhelm small residential streets. May also need	
		speed bumps on secondary roads to slow traffic	
101	Jan 06 2021 11:20 PM	· · · · · · · · · · · · · · · · · · ·	n/a
102	Jan 06 2021 07:15 PM		n/a
		ı ı J	

Respondents	Response Date	Other (please specify)	Tags
	·	Height of buildings should be higher than 9 floors to	
		bring more residents to the area which would help local	
103	Jan 06 2021 12:43 PM	business.	n/a
		The noise that can be heard from the street. If	
		residential appartments will be built, they must be	
104	Jan 06 2021 10:09 AM	l	n/a
		Are 9-storey buildings the right height for Danforth and	
		has the city considered lower maximum heights to	
		maintain the right street scale, even with the setback.	
105	Jan 06 2021 12:33 AM	How was 9 storey height arrived at.	n/a
		looks great! don't let NIMBYS stop the increased	
106	Jan 05 2021 09:04 PM	density:)	n/a
		Wow! This survey is so biased to completion of this	
107	Jan 05 2021 07:18 PM	plan its ridiculous to even answer.	n/a
		pilot project; learn from each iteration to adjust plan;	
		"micro-adjust" to each block. Transition zones can	
108	Jan 05 2021 06:08 PM	buffer.	n/a
		Get rid of the parking lots along the subway line just to	
		the north of Danforth. It wasn't all that long ago that	
		the local business squatters tried to take over the	
		green space mini-parks there to make them into	
		parking lots. Much to my surprise, City Council didn't	
109	Jan 05 2021 06:05 PM	just rubber-stamp as they usually do.	n/a
		If you crank up the density of people and vehicles, you	
		will destroy the features that attracted people to the	
		Danforth in the first place. The tax base will move	
		away. Maybe new people will take their place, but this	
		is not a neighborhood like the beaches with a fixed	
110	Jan 05 2021 04:02 PM	natural feature. The residential feel is the feature.	n/a
		Pedestrain scale also means not overbuilding alleys,	
		parking ramps etc. Often, these features are too large	
111	Jan 05 2021 03:29 PM	for urban areas and create bleak zones.	n/a
		I know many people are, but I'm not so concerned with	
		height as long as green space is included. I hate	
		podiums that fill a property corner to corner. I would	
		sooner see a nice garden, no podium and for that I	,
112	Jan 05 2021 03:25 PM	would happily see 5 extra stories added to the height.	n/a
		maximize use of air space and permit higher rise	
		buildings close to subway. Land is currently under	,
113	Jan 05 2021 02:55 PM	utilized	n/a
		all your options are either =<5 or =>8 stories. The	
		sweet spot would be 6-8 stories. As tall as you can be	,
114	Jan 05 2021 02:29 PM	without needing a step back.	n/a

Respondents	Response Date	Other (please specify)	Tags
	·	Your transition zone appears to be on linear parkland	
		over the subway. Preserve this green space. Push	
		transitional housing into the streets beyond the survey	
115	Jan 05 2021 12:45 PM	area.	n/a
116	Jan 05 2021 11:59 AM	Increase density	n/a
		No mid-rise builds, only by exception. Stay with 4-5	
		story builds. Make smaller living spaces to cram more	
117	Jan 05 2021 11:06 AM	into the 4 -5 story builds.	n/a
		Ample Set-Back requirements to preserve the	
118	Jan 05 2021 11:05 AM	neighborhood's walkability and character.	n/a
119	Jan 05 2021 10:52 AM	More green space!	n/a
120	Jan 05 2021 10:12 AM	Back lane housing development	n/a
		Ensure the condo developments provide realistic floor	
121	Jan 05 2021 10:02 AM	space: nothing under 1200 square feet.	n/a
		Do not remove current parking from the Danforth area	
		(green P lots) or start to allow homeowners who want	
		green parking pads no their front lawns to have them.	
122	Jan 05 2021 08:40 AM	la	n/a
		Diversity of business owners and tax breaks for	
123	Jan 05 2021 07:51 AM	smaller size ines	n/a
		rows of 4-storey buildings immediately north of 8	
		storey buildings sounds like a lot of shade for the	
124	Jan 04 2021 10:44 PM	, ,	n/a
		you need to be really careful you don't improve and	
125	Jan 04 2021 09:41 PM	destroy a nice neighborhood for money	n/a
		Density of schools and childcare to support growing	
126	Jan 04 2021 09:31 PM		n/a
		You would need to maintain street level connectivity to	
		the neighborhood. Street level must be accessible to	
127	Jan 04 2021 08:51 PM	everyone	n/a
		Just because all lots could potentially be developped	
		as mid-rise doesn't mean they should. A good	
128	Jan 04 2021 07:50 PM	proportion of smaller buildings should be maintained.	n/a
129	Jan 04 2021 07:40 PM		n/a
		Where would people in this mid-rise buildings park?	
130	Jan 04 2021 07:39 PM	drive? send their kids to school?	n/a
		Making green buildings.	n/a
		There has to be sufficinet schools and child care	
		programs so children do not have to travel outside of	
132	Jan 04 2021 06:49 PM	their community for school	n/a
.32		I have lived witin wqalking distance of the Danforth	2
		since 1987. I do not want to see any mid rise buildings	
133	Jan 04 2021 06:35 PM	,	n/a
.30	5 5 . 202 . 50.00 F W	Demonstrate the highest standards of sustainable	, =
134	Jan 04 2021 06:03 PM		n/a
107	54.7 5 7 202 1 00.00 1 W	Will flot 2010 officoloffs.	. I, G

Respondents	Response Date	Other (please specify)	Tags
		Need to plan for the future which includes mix modes	
		of transportation that will be electrified and	
		autonomous - potentially wider bike lanes (currently	
135	Jan 04 2021 05:52 PM	hard to pass in bike lanes)	n/a
	Jan 04 2021 05:51 PM		n/a
137	Jan 04 2021 05:42 PM	Limit height of buildings to no more than 5-6 stories.	n/a
429	lon 04 2021 05:41 PM	WIND — please don't create a wind tunnel along the Danforth!!! This would pretty much ruin everything you are trying to achieve re character. All good in theory. PRIORITIZE PEOPLE OVER PROFIT. Would love to see the criteria and governance that developers have to adhere to. Also, most importantly, can you calm the bleeding building boom! It has been so oppressive — out of central development all over Toronto.	n/a
138	Jan 04 2021 05:41 PM	·	n/a
139	Jan 04 2021 05:40 PM	7-9 storey buildings along Danforth will block all sun from east and south. They are totally out of scale. Danforth is a "grand avenue" that should develop to a 4 storey all along.	n/a
		In conjunction with preserving green spaces, do not	,
		allow Metrolinx to remove 500 trees from the ravine	
140	Jan 04 2021 05:38 PM		n/a
	Jan 04 2021 05:37 PM	Large trees.	n/a
		I'm a little surprized that the Ontario Line expansion is	
		not mentioned here. It will disrupt and threaten the	
142	Jan 04 2021 05:35 PM	neighbourhood and the businesses in it.	n/a
		Ensure infrastructure sufficient prior to height/density	
143	Jan 04 2021 05:26 PM	increases	n/a
		The transition spaces proposed are almost all either parking lots or park space. This would be terrible losses to the character of the neighbourhood. NEED	
144	Jan 04 2021 05:25 PM	far fewer than illustrated.	n/a
145	Jan 04 2021 05:24 PM	· · · ·	n/a
446	Jan 04 2021 05:19 PM	I think some new architectural styles should be allowed when maintaining character of the neighbourhood.  Main thing is to be very people / pedestrian oriented.  Locating mid-rise near subways shouldn't exclude	n/a
			n/a
	Jan 04 2021 05:16 PM Jan 04 2021 05:11 PM	I like 4-5 stories, less enthusiastic about higher.	n/a
			n/a
149	Jan 04 2021 05: 10 PM	avoid creating wind tunnels	n/a
150	Jan 04 2021 05:08 PM	If all the buildings are built as to your plan the danforth will become an alley due to the height of the high rises. It is too high density.	n/a

Respondents	Response Date	Other (please specify)	Tags
	·	Do not do it! It is just a ploy to get more buildings. We	
		do not need more congestion. We like our little parks	
151	Jan 04 2021 05:07 PM	in the back there. Go away!	n/a
152	Jan 04 2021 05:05 PM	Traffic in the neighborhood	n/a
		require secure roll in bike parking and reduce car	
153	Jan 04 2021 05:04 PM	parking requirements	n/a
154	Jan 04 2021 05:04 PM	If concerns of people adjacent to any new development is the primary consideration, then nothing affordable will ever be built. Just specify overall requirements and then allow it all to be built without requiring each project to jump through hoops for years on end.	n/a
155	Jan 04 2021 04:58 PM	Size of individual domiciles. Should have solutions for families including co-living solutions for elderly family members that want to maintain their independence.	n/a
156	Jan 04 2021 04:58 PM	Proximity to subway stations is irrelevant when the subway is already operating at capacity during rush hour	n/a
100	0411 04 2021 04.001 W	Don't do any of it. No one wants the area to change or	TI/CI
		have building sites forever. We have just had to put	
4.55	L 04 0004 04-50 DM	up with noise and aggro with the new Chester exit. If	/ -
	Jan 04 2021 04:53 PM	, , ,	n/a
158	Jan 04 2021 04:52 PM	, , ,	n/a
150	Jan 04 2021 04:48 PM	Your diagram in #31 above looks like the "wall of buildings" that will ruin the Danforth. Truely unimaginative and no apparent effort to re-make the environment on a human scale	n/a
100	0411 04 2021 04.40 1 W	severely restriction parking and permits available for	11/4
160	Jan 04 2021 04:46 PM	new development	n/a
		Making sure buildings aren't too short! Why are we	,
161	Jan 04 2021 04:41 PM	trying to limit development on a subway line?	n/a
162	Jan 04 2021 04:38 PM	Do not allow buildings higher than 3-4 stories.	n/a
163	Jan 04 2021 04:29 PM	Only passive house buildings - preferably mass timber - built in panels off-site in prefab factories (quantum passive house, elementfive - in ontario) should be allowed. Become a leader in this space - see passive house vancouver and here.	n/a
.30		Pedestrian scaled base buildings and design of ground	, =
404	lon 04 2024 04:24 DM	floor; permitting additional height in key areas where	2/2
	Jan 04 2021 04:24 PM	<u>'</u>	n/a
105	Jan 04 2021 04:23 PM	Energy efficiency solar powered  Much taller buildings and lots more underground	n/a
166	Jan 04 2021 04:22 PM	parking	n/a
40=	I 04 0004 00 47 D14	Buildings are already there! Stop removing good	/-
	Jan 04 2021 03:47 PM	buildings for brand new crap!	n/a
168	Jan 04 2021 02:29 PM	Include high rise buildings near subway.	n/a

Respondents Response Date	Other (please specify)	Tags
	vvitn regard to neignbournood character and building	
	height, I want to flag the bias of these questions which	
	presume or ventriloquize respondents' commitment to	
	lower-rise buildings and maintenance of the status	
	quo. It would have been just as tendentious to read	
	"Height of buildings (making sure that they are tall	
	enough)" or "Revitalize the character of the	
	neighbourhood." Planners should not presume that	
	respondents are so averse to taller buildings. My	
	neighbours and I, living for more than 20 years just	
	south of the Danforth, have been waiting for the run-	
	down little village to finally be made part of the	
	dynamic big city that its subway line should allow it to	
	be. The Danforth is a major, mass-transit corridor that	
	has nonetheless lingered as a low-rise, under-realized	
	restaurant strip. Most of the low-rise	
	commercial/residential buildings on the avenue are	
	architecturally unremarkable spaces with tremendous	
	practical and aesthetic limitations to which we have all	
	had to accommodate ourselves. Building such	
	limitations into a reimagining of the area's next phase	
	would be a terrible mistake. Recognize the dynamism	
	of the Danforth's energy — including the more recent	
	diversification of its businesses beyond its Greek ones.	
	Take note of its potentially grand entrance at the end	
	of the Viaduct (now just another ugly convergence of	
	Pizza Pizza and Tim Horton franchises). The whole	
	length of the avenue could/should be overbuilt with mid-	
<b>169</b> Jan 04 2021 11:37	AM rise residential above street-level retail with even taller	n/a
	The study should do more to encourage and finance	
	laneway housing in the neighbourhood. There are	
	many laneways, but the committee processes and	
	expenses and timelines are onerous for people	
<b>170</b> Jan 04 2021 11:17		n/a
	AM Make sure the buildings aren't ugly.	n/a
<b>172</b> Jan 04 2021 08:46	• • • • • • • • • • • • • • • • • • • •	n/a
3 . 232 . 30.10	Make sure that any residential units are affordable and	., .,
<b>173</b> Jan 03 2021 10:41	•	n/a
110 0411 00 2021 10.41	How buildings will interact with each other - what is	.,,
	envisioned to be built in the transition zone? Where will	
<b>174</b> Jan 03 2021 09:46		n/a
174 Jan 03 2021 09.40	·	11/4
	You are just destroying all the beauties. Please just	
47E lon 02 2024 00:44	don't do anything. You guys are not qualified for this	n/c
<b>175</b> Jan 03 2021 09:41	, , , , , , , , , , , , , , , , , , , ,	n/a
	Consider that there is a strong NIMBYism in the area,	
	and push forward with necessary changes in spite of	
	this (i.e. greatly increase the amount of transition	,
<b>176</b> Jan 03 2021 09:22	PM zones)	n/a

All buildings should have parking for people who visit the Danforth to shop and dine on the north side?  178 Jan 03 2021 08:12 PM the Danforth to shop and dine out the parking for people who visit the Danforth to shop and dine out the parking for people who visit the Danforth of the south side of Danforth, if buildings of up to 9 stories go on the north side?  180 Jan 03 2021 11:22 AM more scattered housing Owning a single family residential building (house) within a few steps of the Danforth is an extreme privilege and our bylaws should not protect this housing typology  181 Jan 03 2021 05:18 AM housing typology  182 Jan 03 2021 12:07 AM housing typology  183 Jan 03 2021 12:07 AM cover it. I like the idea of a transition zone very much. n/a taller! Should be denser on a subway line. n/a cover it. I like the idea of a transition zone very much. n/a taller! Should be denser on a subway line. n/a cover this idea. Make the buildings livable. n/a Love this idea. Make the buildings livable. n/a more small businesses will not be able to pay rent.  185 Jan 02 2021 10:39 PM incorporate solar passive design in heights of buildings Commercial Property tax values must remain affordable or small businesses will not be able to pay rent.  189 Jan 02 2021 08:25 PM rent. Aciding green spaces n/a n/a Stop building more, already too many people in n/a n/a stop building more, already too many people in n/a n/a n/a n/a n/a n/a n/a n/a n/a n/	Respondents	Response Date	Other (please specify)	Tags
178 Jan 03 2021 08:12 PM leave it as it is This is more of a question: what is planned for the south side of Danforth, if buildings of up to 9 stories go on the north side?  180 Jan 03 2021 11:22 AM more scattered housing Owning a single family residential building (house) within a few steps of the Danforth is an extreme privilege and our bylaws should not protect this housing typology November 181 Jan 03 2021 05:18 AM leaves within a few steps of the Danforth is an extreme privilege and our bylaws should not protect this housing typology November 181 Jan 03 2021 12:07 AM leaves were too tall leaves were very much. November 182 Jan 03 2021 12:07 AM leaves were very mean and the step of the danforth so the step of the Danforth is an extreme privilege and our bylaws should not protect this housing typology November 193 Jan 02 2021 10:20 AM leaves were too tall leaves were very much. November 194 Jan 02 2021 10:39 PM leaves the step of buildings livable. Nove this idea. Make the buildings livable. Nove this idea. Make the buildings livable. November 2021 08:25 PM rent. Novid creating a wind tunnel November 2021 08:12 PM Adding green spaces Allowing some more development not directly on the danforth so the street can keep its character while still having more people live in the area November 2021 11:08 PM Stop building more, already too many people in Noval Modern building swith character and public art (not just the usual Toronto. Noval 195 Jan 01 2021 11:57 AM District energy (Markham example) Noval 2021 11:52 AM District energy (Markham example) Noval 2021 11:52 AM Make sure they are well constructed Where areas permit (i.e. close to sub-way stations), allow for higher heights wherever possible. I think the variability in heights along the Danforth will add to its				
This is more of a question: what is planned for the south side of Danforth, if buildings of up to 9 stories go on the north side?  180 Jan 03 2021 11:22 AM  180 Jan 03 2021 11:22 AM  181 Jan 03 2021 09:18 AM  182 Jan 03 2021 21:07 AM  183 Jan 03 2021 12:07 AM  184 Jan 02 2021 11:22 PM  185 Jan 02 2021 10:39 PM  186 Jan 02 2021 10:39 PM  187 Jan 02 2021 10:39 PM  188 Jan 02 2021 10:39 PM  189 Jan 02 2021 08:14 PM  189 Jan 02 2021 08:25 PM  190 Jan 02 2021 03:12 PM  190 Jan 02 2021 10:29 AM  191 Jan 02 2021 10:29 AM  191 Jan 01 2021 11:58 PM  192 Jan 01 2021 11:58 PM  193 Jan 01 2021 11:58 PM  194 Jan 01 2021 11:58 PM  195 Jan 01 2021 11:58 PM  196 Jan 01 2021 11:58 PM  197 Dec 31 2020 04:41 PM  Make sure they are well constructed  Where areas permit (i.e. close to sub-way stations), allow for higher heights wherever possible. I think the variability in heights along the banforth will add to its	177	Jan 03 2021 08:25 PM	·	n/a
south side of Danforth, if buildings of up to 9 stories go on the north side?  180 Jan 03 2021 03:51 PM more scattered housing	178	Jan 03 2021 08:12 PM		n/a
179 Jan 03 2021 03:51 PM 180 Jan 03 2021 11:22 AM more scattered housing Owning a single family residential building (house) within a few steps of the Danforth is an extreme privilege and our bylaws should not protect this n/a 181 Jan 03 2021 05:18 AM housing typology 182 Jan 03 2021 12:07 AM 283 Jan 03 2021 12:07 AM 284 Jan 02 2021 11:22 PM 285 Jan 02 2021 10:40 PM 286 Jan 02 2021 10:39 PM 287 Jan 02 2021 10:39 PM 288 Jan 02 2021 10:39 PM 289 Jan 02 2021 08:25 PM 289 Jan 02 2021 08:25 PM 289 Jan 02 2021 08:25 PM 289 Jan 02 2021 08:14 PM 289 Jan 02 2021 08:14 PM 289 Jan 02 2021 03:12 PM 289 Jan 02 2021 10:29 AM 280 Jan 02 2021 10:29 AM 280 Jan 02 2021 10:29 PM 280 Jan 02 2021 10:29 PM 280 Jan 01 2021 11:57 AM 280 Jan 01 2021 11:57 AM 280 Jan 01 2021 11:52 AM 280 Jan 02 2020 04:41 PM 280 Jan 01 2021 11:52 AM 280 Jan 02 2020 04:41 PM 280 Jan 01 2021 11:52 AM 280 Jan 02 2020 04:41 PM 280 Jan 01 2021 11:52 AM 280 Jan 02 2020 04:41 PM 280 Jan 01 2021 11:52 AM 280 Jan 02 2020 04:41 PM 280 Jan 01 2021 11:52 AM 280 Jan 01 2021 11:52 AM 280 Jan 01 2021 11:52 AM 280 Jan 01 2020 04:41 PM 28			· ·	
Owning a single family residential building (house) within a few steps of the Danforth is an extreme privilege and our bylaws should not protect this  181 Jan 03 2021 09:18 AM housing typology  182 Jan 03 2021 12:07 AM Avoid buildings they are too tall It seems everytime a concern begins to arise, you cover it. I like the idea of a transition zone very much.  183 Jan 03 2021 12:07 AM cover it. I like the idea of a transition zone very much.  184 Jan 02 2021 11:22 PM Taller! Should be denser on a subway line.  185 Jan 02 2021 10:39 PM Love this idea. Make the buildings livable.  186 Jan 02 2021 10:39 PM incorporate solar passive design in heights of buildings.  Commercial Property tax values must remain affordable or small businesses will not be able to pay rent.  187 Jan 02 2021 08:25 PM rent.  188 Jan 02 2021 08:25 PM Avoid creating a wind tunnel  189 Jan 02 2021 07:50 PM Ensure adequate transit, pedestrian and cyclists needs. n/a  190 Jan 02 2021 03:12 PM Adding green spaces  Allowing some more development not directly on the danforth so the street can keep its character while still having more people live in the area  Need to have more higher rise density, especially around subway stations. Need to stop NIMBY-ism  191 Jan 01 2021 11:08 PM Sed to have more higher rise density, especially around subway stations. Need to stop NIMBY-ism  192 Jan 01 2021 11:57 AM District energy (Markham example)  Appearance and style of buildings is important. Modern buildings with character and public art (not just the usual Toronto boring glass cube buildings) would be appreciated.  195 Dec 31 2020 04:41 PM Make sure they are well constructed  Where areas permit (i.e. close to sub-way stations), allow for higher heights wherever possible. I think the variability in heights along the Danforth will add to its	470	I 00 0004 00-54 DM		/ -
Owning a single family residential building (house) within a few steps of the Danforth is an extreme privilege and our bylaws should not protect this housing typology not provided and our bylaws should not protect this housing typology not not protect this housing typology not not protect this housing typology not not not protect this housing typology not				
within a few steps of the Danforth is an extreme privilege and our bylaws should not protect this n/a 182 Jan 03 2021 05:18 AM housing typology n/a 182 Jan 03 2021 12:07 AM void buildings they are too tall the seems everytime a concern begins to arise, you cover it. I like the idea of a transition zone very much. n/a 184 Jan 02 2021 10:40 PM Love this idea. Make the buildings livable. n/a 185 Jan 02 2021 10:40 PM Love this idea. Make the buildings livable. n/a 187 Jan 02 2021 08:25 PM rent. n/a 188 Jan 02 2021 08:25 PM Avoid creating a wind tunnel n/a 189 Jan 02 2021 07:50 PM Ensure adequate transit, pedestrian and cyclists needs. n/a 190 Jan 02 2021 03:12 PM Adding green spaces n/a Allowing some more development not directly on the danforth so the street can keep its character while still having more people live in the area n/a Need to have more higher rise density, especially around subway stations. Need to stop NIMBY-ism n/a Stop building more, already too many people in N/a Appearance and style of buildings important. Modern buildings with character and public art (not just the usual Toronto boring glass cube buildings) would be appreciated. n/a Where areas permit (i.e. close to sub-way stations), allow for higher heights wherever possible. I think the variability in heights along the Danforth will add to its	180	Jan 03 2021 11:22 AW	U U U U U U U U U U U U U U U U U U U	n/a
privilege and our bylaws should not protect this housing typology n/a  181 Jan 03 2021 09:18 AM Avoid buildings they are too tall It seems everytime a concern begins to arise, you cover it. I like the idea of a transition zone very much. n/a  183 Jan 03 2021 11:22 PM Taller! Should be denser on a subway line. n/a  185 Jan 02 2021 10:40 PM Love this idea. Make the buildings livable. n/a  186 Jan 02 2021 10:39 PM incorporate solar passive design in heights of buildings of commercial Property tax values must remain affordable or small businesses will not be able to pay rent. n/a  187 Jan 02 2021 08:25 PM rent. n/a  188 Jan 02 2021 08:25 PM Avoid creating a wind tunnel n/a  189 Jan 02 2021 07:50 PM Ensure adequate transit, pedestrian and cyclists needs. n/a  190 Jan 02 2021 03:12 PM Adding green spaces n/a  Allowing some more development not directly on the danforth so the street can keep its character while still having more people live in the area n/a  191 Jan 02 2021 10:29 AM No bone lanes n/a  Need to have more higher rise density, especially around subway stations. Need to stop NIMBY-ism Stop building more, already too many people in Toronto. energy efficiency and renewable energy standards. District energy (Markham example)  Appearance and style of buildings is important. Modern buildings with character and public art (not just the usual Toronto boring glass cube buildings) would be appreciated.  197 Dec 31 2020 04:41 PM Make sure they are well constructed where areas permit (i.e. close to sub-way stations), allow for higher heights wherever possible. I think the variability in heights along the Danforth will add to its				
181 Jan 03 2021 09:18 AM housing typology 182 Jan 03 2021 05:18 AM Avoid buildings they are too tall It seems everytime a concern begins to arise, you cover it. I like the idea of a transition zone very much. 183 Jan 03 2021 12:07 AM Cover it. I like the idea of a transition zone very much. 184 Jan 02 2021 11:22 PM Taller! Should be denser on a subway line. 185 Jan 02 2021 10:39 PM Love this idea. Make the buildings livable. 186 Jan 02 2021 10:39 PM Incorporate solar passive design in heights of buildings Commercial Property tax values must remain affordable or small businesses will not be able to pay rent. 187 Jan 02 2021 08:25 PM rent. 188 Jan 02 2021 07:50 PM Avoid creating a wind tunnel 189 Jan 02 2021 07:50 PM Ensure adequate transit, pedestrian and cyclists needs. n/a 190 Jan 02 2021 03:12 PM Adding green spaces Allowing some more development not directly on the danforth so the street can keep its character while still 191 Jan 02 2021 03:10 PM having more people live in the area 192 Jan 02 2021 10:29 AM No bone lanes Need to have more higher rise density, especially around subway stations. Need to stop NIMBY-ism 193 Jan 01 2021 11:08 PM Stop building more, already too many people in 194 Jan 01 2021 11:57 AM District energy (Markham example) Appearance and style of buildings is important. Modern buildings with character and public art (not just the usual Toronto boring glass cube buildings) would be appreciated.  196 Jan 01 2021 11:52 AM Make sure they are well constructed Where areas permit (i.e. close to sub-way stations), allow for higher heights wherever possible. I think the variability in heights along the Danforth will add to its			•	
182 Jan 03 2021 05:18 AM Avoid buildings they are too tall It seems everytime a concern begins to arise, you cover it. I like the idea of a transition zone very much. 184 Jan 02 2021 11:29 PM Taller! Should be denser on a subway line. 1/a 185 Jan 02 2021 10:39 PM Love this idea. Make the buildings livable. 1/a 186 Jan 02 2021 10:39 PM Love this idea. Make the buildings livable. 1/a 187 Jan 02 2021 08:25 PM Love this idea. Make the buildings livable. 1/a 188 Jan 02 2021 08:25 PM Love this idea or small businesses will not be able to pay rent. 1/a 189 Jan 02 2021 08:14 PM Love deating a wind tunnel 1/a 190 Jan 02 2021 07:50 PM Love deating a wind tunnel 1/a 191 Jan 02 2021 03:12 PM Love deating a wind tunnel 1/a 192 Jan 02 2021 03:12 PM Love deating a wind tunnel 1/a 192 Jan 02 2021 03:10 PM Love deating a wind tunnel 1/a 193 Jan 01 2021 10:29 AM Love deating a wind tunnel 1/a 193 Jan 01 2021 11:08 PM Love deating a wind tunnel 1/a 194 Jan 01 2021 11:08 PM Love deating a wind tunnel 1/a 195 Jan 01 2021 11:57 AM Love deating a wind tunnel 1/a 195 Jan 01 2021 11:57 AM Love deating a wind tunnel 1/a 196 Jan 01 2021 11:52 AM Love deating a wind tunnel 1/a 196 Jan 01 2021 11:52 AM Love deating a wind tunnel 1/a 196 Jan 01 2021 11:52 AM Love deating a wind tunnel 1/a 197 Dec 31 2020 04:41 PM Love deating a constructed 1/a 196 Love d	181	Jan 03 2021 09:18 AM		n/a
183 Jan 03 2021 12:07 AM cover it. I like the idea of a transition zone very much. 184 Jan 02 2021 11:22 PM Taller! Should be denser on a subway line. 185 Jan 02 2021 10:40 PM Love this idea. Make the buildings livable.  186 Jan 02 2021 10:39 PM incorporate solar passive design in heights of buildings Commercial Property tax values must remain affordable or small businesses will not be able to pay rent. 187 Jan 02 2021 08:25 PM rent. 188 Jan 02 2021 08:14 PM Avoid creating a wind tunnel n/a 189 Jan 02 2021 03:12 PM Adding green spaces 190 Jan 02 2021 03:12 PM Adding green spaces 191 Jan 02 2021 03:10 PM having some more development not directly on the danforth so the street can keep its character while still having more people live in the area n/a 192 Jan 02 2021 10:29 AM No bone lanes 193 Jan 01 2021 11:08 PM Stop building more, already too many people in Toronto. 194 Jan 01 2021 01:29 PM Toronto. 195 Jan 01 2021 11:57 AM District energy (Markham example) n/a 196 Jan 01 2021 11:52 AM Make sure they are well constructed where areas permit (i.e. close to sub-way stations), allow for higher heights wherever possible. I think the variability in heights along the Danforth will add to its	182	Jan 03 2021 05:18 AM		n/a
184 Jan 02 2021 11:22 PM Taller! Should be denser on a subway line.  185 Jan 02 2021 10:40 PM Love this idea. Make the buildings livable.  186 Jan 02 2021 10:39 PM incorporate solar passive design in heights of buildings Commercial Property tax values must remain affordable or small businesses will not be able to pay rent.  187 Jan 02 2021 08:25 PM rent.  188 Jan 02 2021 08:14 PM Avoid creating a wind tunnel n/a  189 Jan 02 2021 07:50 PM Ensure adequate transit, pedestrian and cyclists needs. n/a  190 Jan 02 2021 03:12 PM Adding green spaces  Allowing some more development not directly on the danforth so the street can keep its character while still having more people live in the area n/a  192 Jan 02 2021 10:29 AM No bone lanes n/a  Need to have more higher rise density, especially around subway stations. Need to stop NIMBY-ism n/a  Stop building more, already too many people in Toronto. energy efficiency and renewable energy standards.  District energy (Markham example) n/a  Appearance and style of buildings is important. Modern buildings with character and public art (not just the usual Toronto boring glass cube buildings) would be appreciated.  197 Dec 31 2020 04:41 PM Make sure they are well constructed where variability in heights along the Danforth will add to its			It seems everytime a concern begins to arise, you	
186 Jan 02 2021 10:40 PM Love this idea. Make the buildings livable.  187 Jan 02 2021 08:25 PM incorporate solar passive design in heights of buildings affordable or small businesses will not be able to pay rent.  188 Jan 02 2021 08:14 PM Avoid creating a wind tunnel n/a  189 Jan 02 2021 07:50 PM Ensure adequate transit, pedestrian and cyclists needs. n/a  190 Jan 02 2021 03:12 PM Adding green spaces n/a  Allowing some more development not directly on the danforth so the street can keep its character while still having more people live in the area n/a  192 Jan 02 2021 10:29 AM No bone lanes Need to have more higher rise density, especially around subway stations. Need to stop NIMBY-ism n/a  Stop building more, already too many people in Toronto. energy efficiency and renewable energy standards. District energy (Markham example)  194 Jan 01 2021 11:57 AM District energy (Markham example) n/a  195 Jan 01 2021 11:52 AM be appreciated.  197 Dec 31 2020 04:41 PM Make sure they are well constructed Where areas permit (i.e. close to sub-way stations), allow for higher heights wherever possible. I think the variability in heights along the Danforth will add to its			·	
186 Jan 02 2021 10:39 PM incorporate solar passive design in heights of buildings n/a Commercial Property tax values must remain affordable or small businesses will not be able to pay rent.  187 Jan 02 2021 08:25 PM rent.  188 Jan 02 2021 08:14 PM Avoid creating a wind tunnel n/a  189 Jan 02 2021 07:50 PM Ensure adequate transit, pedestrian and cyclists needs. n/a  190 Jan 02 2021 03:12 PM Adding green spaces  Allowing some more development not directly on the danforth so the street can keep its character while still having more people live in the area n/a  192 Jan 02 2021 10:29 AM Need to have more higher rise density, especially around subway stations. Need to stop NIMBY-ism Stop building more, already too many people in Toronto.  194 Jan 01 2021 11:57 AM District energy (Markham example)  Appearance and style of buildings is important. Modern buildings with character and public art (not just the usual Toronto boring glass cube buildings) would be appreciated.  197 Dec 31 2020 04:41 PM Make sure they are well constructed Where areas permit (i.e. close to sub-way stations), allow for higher heights wherever possible. I think the variability in heights along the Danforth will add to its			,	
Commercial Property tax values must remain affordable or small businesses will not be able to pay rent.  188 Jan 02 2021 08:14 PM Avoid creating a wind tunnel n/a  189 Jan 02 2021 07:50 PM Ensure adequate transit, pedestrian and cyclists needs. n/a  190 Jan 02 2021 03:12 PM Adding green spaces n/a  Allowing some more development not directly on the danforth so the street can keep its character while still having more people live in the area n/a  191 Jan 02 2021 10:29 AM No bone lanes Need to have more higher rise density, especially around subway stations. Need to stop NIMBY-ism n/a  Stop building more, already too many people in Toronto. energy efficiency and renewable energy standards. District energy (Markham example) n/a  Appearance and style of buildings is important. Modern buildings with character and public art (not just the usual Toronto boring glass cube buildings) would be appreciated.  197 Dec 31 2020 04:41 PM Make sure they are well constructed Where areas permit (i.e. close to sub-way stations), allow for higher heights wherever possible. I think the variability in heights along the Danforth will add to its	185	Jan 02 2021 10:40 PM	Love this idea. Make the buildings livable.	n/a
Commercial Property tax values must remain affordable or small businesses will not be able to pay rent.  188 Jan 02 2021 08:14 PM Avoid creating a wind tunnel n/a  189 Jan 02 2021 07:50 PM Ensure adequate transit, pedestrian and cyclists needs. n/a  190 Jan 02 2021 03:12 PM Adding green spaces n/a  Allowing some more development not directly on the danforth so the street can keep its character while still having more people live in the area n/a  191 Jan 02 2021 10:29 AM No bone lanes Need to have more higher rise density, especially around subway stations. Need to stop NIMBY-ism n/a  Stop building more, already too many people in Toronto. energy efficiency and renewable energy standards. District energy (Markham example) n/a  Appearance and style of buildings is important. Modern buildings with character and public art (not just the usual Toronto boring glass cube buildings) would be appreciated.  197 Dec 31 2020 04:41 PM Make sure they are well constructed Where areas permit (i.e. close to sub-way stations), allow for higher heights wherever possible. I think the variability in heights along the Danforth will add to its	400			,
affordable or small businesses will not be able to pay rent.  188 Jan 02 2021 08:25 PM rent.  189 Jan 02 2021 07:50 PM Avoid creating a wind tunnel  189 Jan 02 2021 07:50 PM Ensure adequate transit, pedestrian and cyclists needs. n/a  190 Jan 02 2021 03:12 PM Adding green spaces  Allowing some more development not directly on the danforth so the street can keep its character while still having more people live in the area  190 Jan 02 2021 10:29 AM No bone lanes  Need to have more higher rise density, especially around subway stations. Need to stop NIMBY-ism n/a  191 Jan 01 2021 11:08 PM Stop building more, already too many people in Toronto.  192 Jan 01 2021 11:57 AM District energy (Markham example)  Appearance and style of buildings is important. Modern buildings with character and public art (not just the usual Toronto boring glass cube buildings) would be appreciated.  197 Dec 31 2020 04:41 PM Make sure they are well constructed  Where areas permit (i.e. close to sub-way stations), allow for higher heights wherever possible. I think the variability in heights along the Danforth will add to its	186	Jan 02 2021 10:39 PM		n/a
187 Jan 02 2021 08:25 PM rent.			, ,	
189 Jan 02 2021 08:14 PM  189 Jan 02 2021 07:50 PM  Ensure adequate transit, pedestrian and cyclists needs. n/a  190 Jan 02 2021 03:12 PM  Adding green spaces  Allowing some more development not directly on the danforth so the street can keep its character while still having more people live in the area  191 Jan 02 2021 10:29 AM  No bone lanes  Need to have more higher rise density, especially around subway stations. Need to stop NIMBY-ism  193 Jan 01 2021 11:08 PM  Stop building more, already too many people in Toronto.  energy efficiency and renewable energy standards.  District energy (Markham example)  Appearance and style of buildings is important.  Modern buildings with character and public art (not just the usual Toronto boring glass cube buildings) would be appreciated.  196 Jan 01 2021 11:52 AM  Make sure they are well constructed  Where areas permit (i.e. close to sub-way stations), allow for higher heights wherever possible. I think the variability in heights along the Danforth will add to its	187	Jan 02 2021 08:25 PM	ļ .	n/a
189 Jan 02 2021 07:50 PM 190 Jan 02 2021 03:12 PM Adding green spaces Allowing some more development not directly on the danforth so the street can keep its character while still having more people live in the area 191 Jan 02 2021 10:29 AM No bone lanes Need to have more higher rise density, especially around subway stations. Need to stop NIMBY-ism 191 Jan 01 2021 11:08 PM Stop building more, already too many people in Toronto. 192 Jan 01 2021 11:57 AM 193 Jan 01 2021 11:57 AM 195 Jan 01 2021 11:57 AM 196 Jan 01 2021 11:52 AM 197 Dec 31 2020 04:41 PM Make sure they are well constructed Where areas permit (i.e. close to sub-way stations), allow for higher heights wherever possible. I think the variability in heights along the Danforth will add to its				
Adding green spaces Allowing some more development not directly on the danforth so the street can keep its character while still having more people live in the area  192 Jan 02 2021 10:29 AM No bone lanes Need to have more higher rise density, especially around subway stations. Need to stop NIMBY-ism 193 Jan 01 2021 11:08 PM Stop building more, already too many people in Toronto. energy efficiency and renewable energy standards. District energy (Markham example) Appearance and style of buildings is important. Modern buildings with character and public art (not just the usual Toronto boring glass cube buildings) would be appreciated.  196 Jan 01 2021 11:52 AM Make sure they are well constructed Where areas permit (i.e. close to sub-way stations), allow for higher heights wherever possible. I think the variability in heights along the Danforth will add to its			The state of the s	,
Allowing some more development not directly on the danforth so the street can keep its character while still having more people live in the area n/a  192 Jan 02 2021 10:29 AM No bone lanes n/a  Need to have more higher rise density, especially around subway stations. Need to stop NIMBY-ism n/a  Stop building more, already too many people in Toronto. energy efficiency and renewable energy standards.  District energy (Markham example) n/a  Appearance and style of buildings is important. Modern buildings with character and public art (not just the usual Toronto boring glass cube buildings) would be appreciated.  197 Dec 31 2020 04:41 PM Make sure they are well constructed Where areas permit (i.e. close to sub-way stations), allow for higher heights wherever possible. I think the variability in heights along the Danforth will add to its	189	Jan 02 2021 07:50 PM	Ensure adequate transit, pedestrian and cyclists needs.	n/a
danforth so the street can keep its character while still having more people live in the area n/a n/a n/a n/a n/a n/a n/a n/a n/a n/	190	Jan 02 2021 03:12 PM	Adding green spaces	n/a
191 Jan 02 2021 03:10 PM 192 Jan 02 2021 10:29 AM 193 Jan 01 2021 11:08 PM 194 Jan 01 2021 01:29 PM 195 Jan 01 2021 11:57 AM 196 Jan 01 2021 11:52 AM 197 Dec 31 2020 04:41 PM 198 Jan 02 2021 03:10 PM 199 having more people live in the area 190 n/a 191 No bone lanes 192 Need to have more higher rise density, especially around subway stations. Need to stop NIMBY-ism 195 Stop building more, already too many people in 196 Toronto. 197 Dec 31 2021 11:57 AM 198 Dec 31 2020 04:41 PM 198 Make sure they are well constructed 199 Make sure they are well constructed 190 No bone lanes 190 No bone lanes 190 No bone lanes 190 Need to have more higher rise density, especially 197 Indiana Need to stop NIMBY-ism 198 Need to have more higher rise density, especially 199 Appearancy already too many people in 190 No bone lanes 190 Need to have more higher rise density, especially 190 Need to have more higher rise density, especially 190 Need to have more higher rise density, especially 190 Need to have more higher rise density, especially 190 Need to have more higher rise density, especially 190 Need to have more higher rise density, especially 190 Need to have more higher rise density, especially 190 Need to have more higher rise density, especially 190 Need to have more higher rise density, especially 190 Need to have more higher rise density, especially 190 Need to have more higher rise density, especially 190 Need to have more higher rise density, especially 190 Need to have more higher rise density, especially 190 Need to have more higher rise density, especially 190 Need to have more higher rise density, especially 191 Need to have more higher rise density, especially 191 Need to have more higher rise density, especially 192 Need to have more higher rise density, especially 193 Need to have more higher rise density, especially 194 Need to have more higher rise density, especially 195 Need to have more higher rise density, especially 196 Need to have more higher rise density, especially 197 Need to have more higher rise densit			Allowing some more development not directly on the	
192 Jan 02 2021 10:29 AM No bone lanes n/a Need to have more higher rise density, especially around subway stations. Need to stop NIMBY-ism n/a Stop building more, already too many people in Toronto. n/a  194 Jan 01 2021 01:29 PM Toronto. n/a  195 Jan 01 2021 11:57 AM District energy (Markham example) n/a  Appearance and style of buildings is important. Modern buildings with character and public art (not just the usual Toronto boring glass cube buildings) would be appreciated.  196 Dec 31 2020 04:41 PM Make sure they are well constructed Nhere areas permit (i.e. close to sub-way stations), allow for higher heights wherever possible. I think the variability in heights along the Danforth will add to its			·	
Need to have more higher rise density, especially around subway stations. Need to stop NIMBY-ism  194 Jan 01 2021 01:29 PM  Toronto.  energy efficiency and renewable energy standards. District energy (Markham example)  Appearance and style of buildings is important. Modern buildings with character and public art (not just the usual Toronto boring glass cube buildings) would be appreciated.  197 Dec 31 2020 04:41 PM  Make sure they are well constructed  Where areas permit (i.e. close to sub-way stations), allow for higher heights wherever possible. I think the variability in heights along the Danforth will add to its			-	
193 Jan 01 2021 11:08 PM around subway stations. Need to stop NIMBY-ism n/a Stop building more, already too many people in Toronto.  194 Jan 01 2021 01:29 PM Toronto.  195 Jan 01 2021 11:57 AM District energy (Markham example)  Appearance and style of buildings is important. Modern buildings with character and public art (not just the usual Toronto boring glass cube buildings) would be appreciated.  197 Dec 31 2020 04:41 PM Make sure they are well constructed  Where areas permit (i.e. close to sub-way stations), allow for higher heights wherever possible. I think the variability in heights along the Danforth will add to its	192	Jan 02 2021 10:29 AM		n/a
Stop building more, already too many people in Toronto.  194 Jan 01 2021 01:29 PM Toronto.  195 Jan 01 2021 11:57 AM District energy (Markham example) Appearance and style of buildings is important. Modern buildings with character and public art (not just the usual Toronto boring glass cube buildings) would be appreciated.  197 Dec 31 2020 04:41 PM Make sure they are well constructed Where areas permit (i.e. close to sub-way stations), allow for higher heights wherever possible. I think the variability in heights along the Danforth will add to its	402	Ion 01 2021 11:09 DM		nlo
194 Jan 01 2021 01:29 PM Toronto. n/a energy efficiency and renewable energy standards.  195 Jan 01 2021 11:57 AM District energy (Markham example) n/a Appearance and style of buildings is important. Modern buildings with character and public art (not just the usual Toronto boring glass cube buildings) would be appreciated.  196 Jan 01 2021 11:52 AM Make sure they are well constructed n/a Where areas permit (i.e. close to sub-way stations), allow for higher heights wherever possible. I think the variability in heights along the Danforth will add to its	193	Jan 01 2021 11.00 FW		11/a
energy efficiency and renewable energy standards.  District energy (Markham example)  Appearance and style of buildings is important.  Modern buildings with character and public art (not just the usual Toronto boring glass cube buildings) would be appreciated.  197 Dec 31 2020 04:41 PM Make sure they are well constructed  Where areas permit (i.e. close to sub-way stations), allow for higher heights wherever possible. I think the variability in heights along the Danforth will add to its	194	Jan 01 2021 01:29 PM		n/a
195 Jan 01 2021 11:57 AM  District energy (Markham example)  Appearance and style of buildings is important. Modern buildings with character and public art (not just the usual Toronto boring glass cube buildings) would be appreciated.  197 Dec 31 2020 04:41 PM  Make sure they are well constructed  Where areas permit (i.e. close to sub-way stations), allow for higher heights wherever possible. I think the variability in heights along the Danforth will add to its	.31			
Modern buildings with character and public art (not just the usual Toronto boring glass cube buildings) would be appreciated.  197 Dec 31 2020 04:41 PM Make sure they are well constructed n/a  Where areas permit (i.e. close to sub-way stations), allow for higher heights wherever possible. I think the variability in heights along the Danforth will add to its	195	Jan 01 2021 11:57 AM	, ,,	n/a
the usual Toronto boring glass cube buildings) would be appreciated.  197 Dec 31 2020 04:41 PM Make sure they are well constructed Nhere areas permit (i.e. close to sub-way stations), allow for higher heights wherever possible. I think the variability in heights along the Danforth will add to its			Appearance and style of buildings is important.	
196 Jan 01 2021 11:52 AM be appreciated.  197 Dec 31 2020 04:41 PM Make sure they are well constructed n/a  Where areas permit (i.e. close to sub-way stations), allow for higher heights wherever possible. I think the variability in heights along the Danforth will add to its			· · · · · · · · · · · · · · · · · · ·	
197 Dec 31 2020 04:41 PM Make sure they are well constructed n/a Where areas permit (i.e. close to sub-way stations), allow for higher heights wherever possible. I think the variability in heights along the Danforth will add to its			,	,
Where areas permit (i.e. close to sub-way stations), allow for higher heights wherever possible. I think the variability in heights along the Danforth will add to its	196	Jan 01 2021 11:52 AM	be appreciated.	n/a
Where areas permit (i.e. close to sub-way stations), allow for higher heights wherever possible. I think the variability in heights along the Danforth will add to its	107	Dec 31 2020 04:41 DM	Make sure they are well constructed	n/a
allow for higher heights wherever possible. I think the variability in heights along the Danforth will add to its	197	Dec 31 2020 04.41 PM	-	11/a
variability in heights along the Danforth will add to its			,	
visual appeal, but we must maximize density wherever			visual appeal, but we must maximize density wherever	
<b>198</b> Dec 31 2020 03:31 PM possible. n/a	198	Dec 31 2020 03:31 PM	possible.	n/a

Respondents	Response Date	Other (please specify)	Tags
		don't develop those green spaces please. there aren't	
199	Dec 31 2020 02:38 PM	enoigh as it is!	n/a
200	Dec 31 2020 12:02 PM	Public transit capacities.	n/a
201	Dec 31 2020 09:03 AM	-	n/a
		The mix of uses should be encouraged within each property i.e. new developments of mixed use having	
		Danforth Ave related "street side uses" different than	
202	Dec 30 2020 06:43 PM		n/a
202	Dec 30 2020 00.43 1 W	limit size of any new buildings; prevent building of	II/a
		laneway apartments ( already too congestedeg.	
		laneway access to my driveway is inhibited because an	
		extension was allowed to a building on Danforth that	
203	Dec 30 2020 05:43 PM	results in parking that blocks by garage )	n/a
		The Green P lots of a lost opportunity for something	
204	Dec 30 2020 05:04 PM	better.	n/a
		make it all transition vs the 8-9 story. this is a MUCH	
205	Dec 30 2020 04:20 PM	·	n/a
		Keep open green space & outdoor public use of space	
		- areas to sit in garfens / treess - FORGET	
206	Dec 30 2020 04:03 PM		n/a
007	D 00 0000 00 44 DM	I do not like to proposed changes. I oppose them.	,
207	Dec 30 2020 02:41 PM	They will eventually encroach on side streets.	n/a
		to properly address climate change and wild home prices, we need to worry less about shadows and	
		incentivize ppl to build more density on side streets	
208	Dec 29 2020 04:28 PM	· · · · · · · · · · · · · · · · · · ·	n/a
200	D00 20 2020 0 1.20 1 W	Give your head a shake and take a moment to reflect	i i, a
		on why you felt it appropriate to lead with the two most	
		consistently abused NIMBY bullshit phrases. Stop	
		letting wealthy single family home owners dictate how	
		this city evolves and reject your embrace of that	
209	Dec 29 2020 12:08 PM	unequal frame.	n/a
240	Dag 20 2020 44:40 AM	Dayling	2/2
210	Dec 29 2020 11:48 AM	•	n/a
		Transition zones should be substantially larger than shown, potentially all area within 5-10 min walk from	
		subway (Yonge eg style, not a thin sliver along the	
211	Dec 29 2020 10:57 AM		n/a
		,	,
212	Dec 29 2020 10:14 AM	Secure bike parking spaces	n/a
		The options seem to have a slight anti development	
		bias. Transition zone type buildings are appropriate	
213	Dec 29 2020 10:10 AM	throughout established residential areas.	n/a

Respondents	Response Date	Other (please specify)	Tags
214	Dec 24 2020 03:11 PM	in a singe block how many buildings, 4-5 or 8-9 storey, are allowed in any one block or stretch of road seems important to consider. If an entire block transitions to these multi-storey buildings the character of the neighbourhood and street changes dramatically.	n/a
215	Dec 24 2020 12:49 PM	Make it easier for homeowners to create basement apartments, have boarders, etc. Eg. develop city resources to guide homeowners through the creation of add'l units, and advocate to ease some of the newer code req'mts, such as requiring in-suite laundry, entirely separate heating systems, etc.	n/a
216	Dec 24 2020 12:47 PM	Please, please, please stick to the 4-5 storey buildings.	n/a
	Dec 22 2020 10:07 AM	making sure that it's not only detached/semidetached- home homeowners from the area that are giving	n/a
			11/4
218	Dec 21 2020 04:16 PM	Just don't do it.	n/a
219	Dec 20 2020 08:24 PM	Under 5 storey buildings are acceptable.	n/a
220	Dec 19 2020 10:19 PM	Support diverse socio-economic demographics/neighborhoods	n/a
	Dec 19 2020 02:43 PM	Is this not already a densely-enough populated community? If anything it could be more affordable, accessible, and integrated for BIPOC communities and other marginalized populations who have been slowly	n/a
222	Dec 19 2020 09:44 AM	Sustainability	n/a
223	Dec 18 2020 05:09 PM	The increase in vehicle traffic this will cause	n/a
224	Dec 18 2020 02:53 PM	Transit and bike lanes	n/a
225	Dec 18 2020 02:27 PM	safe cycling	n/a
226	Dec 18 2020 01:55 PM	school access, parking issues, traffic circulation	n/a
227	Dec 17 2020 09:11 PM	Consider energy efficiency. No more glass towers!	n/a
228	Dec 15 2020 10:01 PM	Walkability if buildings are too tall like at Shepperd and Yonge, the streetscape is unpleasant to walk down because of wind tunnels and shadows.	n/a
229	Dec 15 2020 01:53 PM	All buildings have retail space on ground floor.	n/a

Respondents	Response Date	Other (please specify)	Tags
		Ensure that there are enough schools in the area to	
		support new density. Ensure that the transit system	
230	Dec 14 2020 12:00 PM	can accommodate this much more traffic.	n/a
231	Dec 13 2020 09:42 PM	Some of my neighbors have pets.	n/a
		I love the little parks along the north side of the	
222	Doc 13 2020 04:20 DM	Danforth, I would love to see the parkings become	n/a
232	Dec 13 2020 04.20 PW	more parks if they become less in use make design historically sympathetic, not just ugly flat-	II/a
233	Dec 13 2020 04:00 PM	roofed maximized boxes covered in stucco	n/a
		Transition area is good opportinity for Affordable	
		Housing. Closer to subway should allow higher rise -	
		over 9 storeys, perhaps 15 or more. We need to	
		finally allow / encourage development along the	
234	Dec 13 2020 02:03 PM		n/a
		Do not give an inch to the NIMBY's who talk about	
		height restrictions, or sunlight. People need places to	
		live, and I have no sympathy for the millionaires in	
		detached homes trying to block development that will	
235	Dec 13 2020 12:25 PM	, ,	n/a
		Restaurants on the North side of Danforth rely on	
		sunlight for their patios. If tall buildings were to be	
		erected on the south side of Danforth we would lose	
		that sunglight and the befefits of a patio. Also we need	
		to see the impact of development on property Taxation	
236	Dec 13 2020 03:54 AM	rates.	n/a
237	Dec 12 2020 09:27 PM	Increase density uniformly along Danforth	n/a
		If you tip the balance too much to medium rise	
		buildings along the Danforht, you will lose the	
		character you are trying so hard to build. You need	
		small shops with apartments over them to maintain	
		what you are trying to achieve. Your medium sized	
		buildings need mixed us as well and serve those who	
		both live here and visit. New medium rise buildings	
		need to be a few feet further back but not too far back	
		so as not to alienate pedestrians but to allow a little	
		more room. Additionally, street scapes now need	
		unfortunately have to be built to protect pedestrians	
		from people like the fellow who killed more than a	
238	Dec 12 2020 04:14 PM		n/a
		include simultaneous improvements to the laneways	
		that run between the midrise and transition zone, to	
		provide additional high-quality local public space while	
		also providing midblock access to properties (&	
239	Dec 12 2020 02:53 PM	enabling the development of additional units)	n/a
0.40	Dec 40 0000 00:00 DM	No universe	2/2
240	Dec 12 2020 02:29 PM	ino ugiy giass towers	n/a

Respondents	Response Date	Other (please specify)	Tags
241	Dec 12 2020 01:13 PM	Density of population	n/a
		We don't want these buildings in our neighborhood.	
		They will destroy the area. Leave things as they are and focus on improving costs to current residents in	
242	Dec 12 2020 01:08 PM	. •	n/a
		Creative building forms providing terraces and outdoor	
		access in the style of European urban development.  Not just the most the developer can fit in the available	
243	Dec 12 2020 12:21 PM	envelope.	n/a
		mid-rise buildings absolutely not higher than maximum five stories! Don't destroy the Danforth's airy feel and	
		"human scale". We do not need another high-rise	
244	Dec 12 2020 09:06 AM	•	n/a
245	Dec 12 2020 08:19 AM	Need better floor space options in any new housing proposals.	n/a
240	2020 00.10 7 NV	Does the city management have both the will and the	11/4
246	Dec 11 2020 11:43 PM	power to develop, build and maintain these goals?	n/a
		All these things matter but you need to fix the street	
		scape to create a neighbourhood to bring the people.	
0.47	Dec 11 2020 10:00 DM	The transit is at capacity and you have taken away two	20
247	Dec 11 2020 10:09 PM	lanes of traffic. So you have the cart before the horse. 8-9 stories on Danforth too high unless a few near	n/a
248	Dec 11 2020 08:41 PM		n/a
249	Dec 11 2020 08:24 PM	Too many mid range buildings doesn't appeal to me.	n/a
		The most important is maintaining sunlight along	
250	Doo 11 2020 09:02 DM	danforth, limiting shadows and preserving shared	2/0
250	Dec 11 2020 08:03 PM	What is 'too tall': for most home owners, anything over	n/a
		three storeys is too tall. Learn to override the	
251	Dec 11 2020 05:46 PM	objections of NIMBY residents' association.  There's already examples of density in the "transition	n/a
		zone". 4-5 storeys is hardly more than currently	
		allowed. However, Danforth itself should only have	
		buildings over 5 storeys at corners near subways. The rest of Danforth should be like the transition zone - 4	
252	Dec 11 2020 03:51 PM	storeys plus a set-back storey.	n/a
		Decarbonization. New buildings need deep levels of	
		energy efficiency and should not require gas connections for heat. New buildings should be built to	
253	Dec 10 2020 09:35 PM	meet our long-term climate goals.	n/a
254	Dec 10 2020 06:32 DM	As mentioned before, I think we need to add some high-rise buildings to the mix	n/a
254	Dec 10 2020 00.32 PW	mgn-nse buildings to the mix	ıı/a
255	Dec 10 2020 05:31 PM	Don't build new medium to tall buildings	n/a

Respondents	Response Date	Other (please specify)	Tags
		Ensuring no residential area or zone is directly beside	
		a mid-rise structure and that transition zones always	
256	Dec 10 2020 04:41 PM	be implemented between these to zones.	n/a
257	Dec 10 2020 04:24 PM	Don't locate mid rise. Low rise only.	n/a
258	Dec 10 2020 11:55 AM	each year 125k new Torontonians	n/a
		Break up building frontages - no solid glass	
259	Dec 10 2020 09:30 AM	commercial looking store fronts	n/a
		I highly support increased density being built near	
		subway stations - otherwise the stations are not being	
		used efficiently. Also, increased density will support	
260	Dec 10 2020 09:17 AM		n/a
		Mixed use housing, lofts, home office, coworking,	
		etccreative workers and gig freelancers are among	,
261	Dec 09 2020 07:46 PM	the neighbourhood's working poor	n/a
		I do not know what is actually meant by "maintaining	
		the character of the neighbourhood", I have not seen	
		any evidence to that effect in any of the recent	
262	Dec 09 2020 06:10 PM	developments either on Queen East or on the Danforth	n/a
		Noise pollution can the new buildings reduce current	
263	Dec 09 2020 03:35 AM		n/a
		Consider increasing the height of the buildings and	,
264	Dec 08 2020 11:48 PM	increasing the size of the transition zone	n/a
	D 00 0000 40 00 D14	Ensure that higher buildings are South of lower	,
265	Dec 08 2020 10:36 PM	buildings to maximize sunlight to ground level	n/a
200	D 00 0000 00 40 DM	If this is a communications strategy to push back on	,
266	Dec 08 2020 09:10 PM	NIMBY folks, I'm all for it.	n/a
		Parking. Most parking north of danforth is permit	
		parking for residents in the neighbourhood. Any sort of	
		density means more visitors taking up the parking of	
		people who pay money for permits. If you are	
		considering more density you have to make the	
		neighbourhood parking by permit only even during the	
	D 00 0000 00 00 D14	day (ie cannot park without one at all) and actually	,
267	Dec 08 2020 09:09 PM		n/a
		As i said earlier, these houses wont be an option of a	
	D 00 0000 40 00 D14	lot of people and I feel this mostly benefits upper	,
268	Dec 08 2020 12:28 PM	middle class individuals,	n/a
000	D 00 0000 44.00 AM	La a ation or tall the citation or or at the Occlesions	1 -
269	Dec 08 2020 11:29 AM	locating tall building next to Subways	n/a
		Maintain unique buildings, nice neighbourhoods, but	
050	Dec 07 0000 00:00 DM	"tall" should mean 6 stories, not 9, except at the	n/s
270	Dec 07 2020 08:02 PM	corners near subway stations	n/a

Respondents	Response Date	Other (please specify)	Tags
		Require that existing green-P lots be incorporated into	
		underground parking structures of new development	
		sites and reclaiming surface parking lots as parklands	
271	Dec 07 2020 07:31 PM	to create a continuous linear park parallel to Danforth,	n/a
211	D00 07 2020 07:011 W	Tall buildings are ok as they reduce housing prices, as	11/4
272	Dec 07 2020 05:05 PM	long as they are family friendly (3 bed)	n/a
		If the buildings are more tht 5 storeys the street	
273	Dec 07 2020 04:37 PM	routinely becomes too windy to enjoy.	n/a
		PLEASE TAKE IN TO CONSIDERATION SUNSHINE	
274	Dec 07 2020 11:34 AM	BLOCKING AND EXCESSIVE NOISE	n/a
		Given the collapse of the condo market we should not	
275	Dec 07 2020 10:37 AM	be building condos in the area. Affordable housing is more important than high end condos.	n/a
213	DCC 07 Z0Z0 10.37 AW	The neighbourhood can't support tall buildings.	11/4
		Anything over 4-5 stories is too tall for this area. Why	
276	Dec 06 2020 08:19 PM	are taller buildings part of this plan?	n/a
		in our area (Between Langford and Donlands, this is all	
277	Dec 06 2020 07:18 PM	private property. How would it be acquired?	n/a
	D 00 0000 04 50 DM		,
278	Dec 06 2020 04:50 PM	Quality of life for current residents	n/a
		We need to increase green spaces and trees, not just	
		preserve them. There should be requirements too that	
		added buildings also add public space where	
279	Dec 06 2020 04:41 PM	community members can go (recreational, green, etc)	n/a
		The transition zone is good as-is to keep the existing	
280	Dec 06 2020 03:57 PM	parks, parking lots and rear building access intact.	n/a
204	Dec 06 2020 03:05 PM	Darking	n/a
201	Dec 00 2020 03.03 FW	raikiiig	II/a
282	Dec 06 2020 02:03 PM	Big NO to the 8-9 story buildings!	n/a
		, , ,	
283	Dec 06 2020 01:26 PM	Go bigger in scale to get more affordable housing	n/a
		please don't do this. please limit the height of	
		buildings. please don't do this. Please leave the ugly	
		tall buildings to the downtown area. protect our community. it's your job to protect our community not	
284	Dec 06 2020 12:41 PM	sell it out to the highest bidder.	n/a
204	255 66 2626 12.711 101	on it out to the inglicet studen.	.,, \
285	Dec 06 2020 12:27 PM	Consideration for impact to neighbouring properties.	n/a
286	Dec 06 2020 12:01 PM	green spaces are really important	n/a
207	Dag 00 0000 44 40 414	Educate residents on importance of greater good over	- /-
287	Dec 06 2020 11:16 AM	individual impact. (i.e. stamp out nimbyism)	n/a

Respondents	Response Date	Other (please specify)	Tags
900	D 00 0000 40 40 40	Increase density — more residents will help the Danforth thrive. We already have the infrastructure in the form of Line 2, and soon Ontario Line, let's	
288	Dec 06 2020 10:49 AM	capitalize on it!	n/a
289	Dec 06 2020 09:01 AM	Maintain pedestrian and bike utility year round	n/a
290	Dec 06 2020 08:57 AM	I went to queen west recently where I used to live. Alll of the sunlight was gone!!! It was so awful. Please please do not let buildings that erase the sun onto the danforth. It was cold yesterday but we walked along drinking hot chocolate in the sunshine and it was glorious. I would prefer more mid rise buildings (4-5 stories) in both the main and transition zones and no tall buildings.	n/a
		Sunlight is a big factor as well as sustainability and	
291	Dec 06 2020 06:58 AM	green space.	n/a
292	Dec 06 2020 06:00 AM		n/a
		Think bigger. Max 4 story gentle density. Tear down the existing buildings on both sides and rebuild the entire street with 4 story buildings - homes, offices; high speed internet, excellent ventilation, open spaces	
293	Dec 05 2020 10:52 PM		n/a
294	Dec 05 2020 05:40 PM	Promote affordable housing options.	n/a
295	Dec 05 2020 03:32 PM	Please do not add more mid-rise buildings. This will ruin the character of the Danforth.	n/a
296	Dec 05 2020 02:31 PM	density just makes sense. NIMBY concerns like shadows should be given minimal consideration. However, need to make sure infrastructure can scale to meet increased demands	n/a
297	Dec 05 2020 02:25 PM	maintaining existing laneway access for vehicles	n/a

Respondents	Response Date	Other (please specify)	Tags
298	Dec 05 2020 12:47 PM	Creativity in building design - this is addressed in "have a mix of building types", but I think it needs to be made very explicit, because of the strong opposition among homeowners to any new builds in residential/single family zoning that do no conform to existing styles of architecture. This attitude is couched in "maintain the character of the neighbourhood", but what it really does is perpetuate inequities and stymies necessary growth and change.	n/a
		No buildings higher than 4 storeys. Pedestrians also EXPERIENCE the street (e.g., wind tunnels, cluttered landscaping featuress, unsafe bike lane arrangements). They do not simply interact with a street. Ask pedestrians and other users about their EXPERIENCES with the street and what they want to EXPERIENCE when using the street.	n/a
300	Dec 05 2020 10:47 AM	Forget it!!! There will be enough on the Danforth You need to keep these spaces parking or Parks. Have our communities not been destroyed by developers enough? We lost parking spots on the Danforth, these lots are crucial to picking up the slack and if you remove them, Businesses on the Danforth will suffer greatly. I for one won't come down if I have to search for parking anymore than I do now. There are also not enough areas for relaxing and dog walking as it is. What are you thinking??!! bad flippin idea!	n/a
		Recede buildings off of sidewalks at street level, so	II/a
301	Dec 05 2020 10:26 AM	leaving space and streets don't feel boxed in	n/a
302	Dec 05 2020 10:08 AM	staying out of peoples business	n/a
	Dec 05 2020 09:44 AM  Dec 05 2020 09:43 AM	noise, you guys never contemplate noise and it actually can ruin your life and light and the ability to have privacy in your yard, so building large buildings and everyone who already owns now has none of that	n/a n/a
305	Dec 05 2020 09:01 AM	Concerning Height: 9-4 stories good. 60 stories bad.	n/a
	Dec 05 2020 08:58 AM		n/a
		I don't agree with having taller buildings	n/a
001	230 00 2020 00.20 / 11/1	1 451.1 4groo mar naving tallor ballalligo	, .

Respondents	Response Date	Other (please specify)	Tags
	·	Proximity and features of the building face that front	
		onto danforth. More open, glass, retail space that's	
		feels inviting rather than solid features like mass brick	
308	Dec 05 2020 08:18 AM	or blockmwalls	n/a
		All heights of buildings in the proposed mid-rise build	
		area or transition area should be max 4 storeys. There	
		shouldn't be any building other than those already	
309	Dec 05 2020 07:57 AM	existing greater than 4 storeys.	n/a
		Follow insights from Christopher Alexander's "A	
310	Dec 05 2020 07:42 AM		n/a
	D 05 0000 00 50 414	Don't exceed 6 stories for street heights, that will help	,
311	Dec 05 2020 06:52 AM	manage the transition greatly	n/a
0.40	D 05 0000 00 50 AAA		,
312	Dec 05 2020 02:53 AM	no buildings over 4 - 6 stories	n/a
242	Doo 05 2020 42:47 AM	Too many huildings will everground the suburey stations	n/o
313	Dec 05 2020 12.17 AIVI	Too many buildings will overcrowd the subway stations.	n/a
		Please do wind studies if possible so the new buildings don't cause crazy wind tunnel effects like going down	
31/	Dec 04 2020 11:48 PM	King street in the financial district.	n/a
314	DCC 04 2020 11.401 W	Fuck Scarborough. Tear Scarborough down first.	11/4
315	Dec 04 2020 11:34 PM		n/a
0.10	200012020111011111	Would the transition zone be dedicated for affordable	.,,
316	Dec 04 2020 10:01 PM		n/a
		I'm very concerned about the loss of the existing	
		parkettes and green spaces. There are no parks north	
		of Danforth and they are invaluable. I would strongly	
		object to their development. Support the	
		transformation of the parking lots to public spaces and	
317	Dec 04 2020 09:59 PM	housing	n/a
		Access to the housing in the transition zone that isn't	
		through the garbage laneway for the businesses facing	
318	Dec 04 2020 09:55 PM		n/a
	D 04 0000 00 04 D14	Mid-rise along the street with, possibly even a bit taller	,
319	Dec 04 2020 09:31 PM	at stations. Not just residential, too.	n/a
200	Dec 04 2020 00:00 DM	Koon manufation domaity within accountable limit-	2/2
320	Dec 04 2020 09:23 PM	Keep population density within acceptable limits.	n/a
224	Dec 04 2020 00:40 DM	There will be increase in pedestrian and car traffic with larger buildings, and that has to be considered.	n/a
321	Dec 04 2020 03.13 PM	Wow, good luck managing the major pushback from	11/4
		Danforth homeowners on that increase in density - you	
		would have to mix with green spaces that offer a a	
		really cool destination experience for all city folk and	
		not just for whoever lives in the transition zones,	
		something along the lines of the music park at Queens	
322	Dec 04 2020 09:15 PM		n/a
		• •	
323	Dec 04 2020 08:55 PM	Impact to vehicle and city transit needs	n/a

Respondents	Response Date	Other (please specify)	Tags
		We can't have buildings more than 4 stories on	
		Danforth between Broadview and Donlands, this will	
224	Dec 04 2020 08:50 PM	destroy the appeal of the neighbourhood, in addition to leading to overcrowding.	n/a
324	Dec 04 2020 00.30 FW	Again, what transit infrastructure is being added to	11/a
		support this added population? What public services	
		are being added? What percentage will be publicly	
325	Dec 04 2020 08:50 PM		n/a
		Your midheight band adds a lot of population while	
326	Dec 04 2020 08:23 PM	eliminating many Green P lots	n/a
		Q40 is strange. There already is a transit zone (the	
227	Doo 04 2020 00:00 DM	subway) in the area you designate. What do you mean about changes to the transit zone. Fine as it is!	n/a
321	Dec 04 2020 00.00 FW	Increase height of buildings to increase urban	11/a
328	Dec 04 2020 08:08 PM		n/a
		p op and a series y	,
329	Dec 04 2020 07:56 PM	parking and traffic considerations	n/a
330	Dec 04 2020 07:50 PM	Not put 12 story buildings in the backyard of homes.	n/a
204	D 04 0000 07 00 D14		,
331	Dec 04 2020 07:09 PM	Again the subway can't handle the people we have	n/a
332	Dec 04 2020 06:46 PM	No buildings should be taller than five stories.	n/a
302	DCC 04 2020 00.40 1 W	Two buildings should be taller than live stories.	II/a
333	Dec 04 2020 06:16 PM	Green over more housing	n/a
		Frankly - why not make the transition zone into the	
		bike path and green spaces, not more density of	
334	Dec 04 2020 02:34 PM		n/a
		creative forward thinking architecture not only glass	
		boxes which is what I see with new developments ruins the street front and pedestrian experience also	
335	Dec 04 2020 02:29 PM	is not welcoming in terms of the retail level	n/a
	D00 04 2020 02:20 1 W	High rise condo buildings near subway stations and	TI/G
336	Dec 04 2020 03:09 AM	the GO to increase investment in the neighbourhood.	n/a
337	Dec 03 2020 10:40 PM		n/a
		Parking minimums should be eliminated in all	
		instances. Parking minimums saddle builders and	
		therefore buyers and renters with the cost of parking.  People who want to move into a building on the	
		Danforth above subways don't need to own a car.	
		Parking requirements, particularly over a subway,	
338	Dec 03 2020 09:01 PM		n/a
		Whether there is sufficient housing in the	
		neighbourhood, getting higher density building close to	
339	Dec 03 2020 07:46 PM	subways rather than limiting to mid-rise	n/a

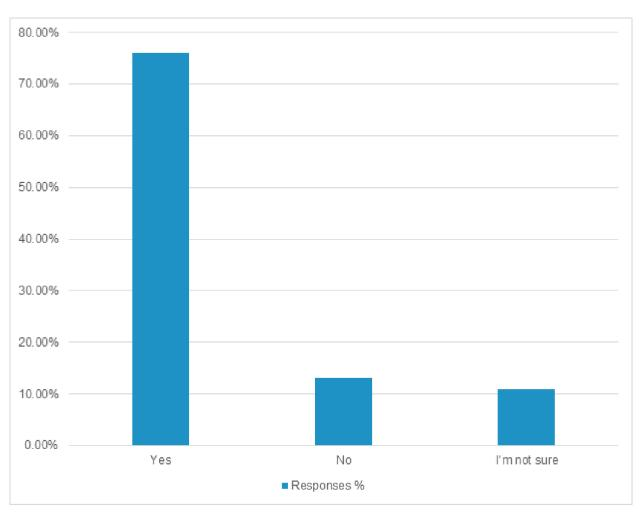
Respondents	Response Date	Other (please specify)	Tags
		Keep the population density low and stop trying to transform neighborhoods into overcrowded designated	
340	Dec 03 2020 05:06 PM	trendy zones.	n/a
		Building should be tall enough at subway stations. We need to keep in mind and understand our housing crisis and ensure that a "proper" mix of incomes are accounted for while not overwhelming just one section the city. Must be spread out but have sufficient	
341	Dec 03 2020 04:55 PM	housing.	n/a
342	Dec 03 2020 01:39 PM	added cycling infrastructure	n/a
	Dec 03 2020 01:15 PM	Any development fronting on Danforth must have retail in ground floor. People like to walk along street where every store front has something going on for	n/a
344	Dec 03 2020 12:47 PM	Increase heights, densities, floor levels, mixeed uses, lowered parking due to subway at nodes such as Broadview and Danforth	n/a
345	Dec 03 2020 11:01 AM	allow for the possibility of some tall buildings	n/a
346	Dec 03 2020 09:54 AM	The lane between transitional buildings and Danforth buildings could be a golden opportunity for a very small scale retail. This could be a magical lane. See Melbourne	n/a
347	Dec 02 2020 08:45 PM	Rooftop solar panels	n/a
242	D 00 0000 00 00 DM	entire corridor denser than mid-rise; tall buildings at	,
348	Dec 02 2020 08:39 PM	subways; more density in transition zone  No construction of midrise buildings should EVER encroach on the enjoyment of their own property by	n/a
349	Dec 02 2020 03:28 PM		n/a
350	Dec 02 2020 01:22 PM	Family friendly and accessible. Resources for families with children.	n/a
0.54	D 00 0000 40 44 DM	Increase the area where tall buildings are allowed, allow more mixed height buildings deeper into neighbourhoods, do not continue to see this area as	,
351	Dec 02 2020 12:41 PM	the most change resistant.	n/a
352	Dec 02 2020 11:52 AM	All these issues sound very NIMBY	n/a
353	Dec 02 2020 11:08 AM	I am more concerned with building materials (ie use of brick over stucco or pre-cast concrete) than heights. I also feel it is important to continue to not just preserve green spaces/trees but to continue adding more.	n/a

Respondents	Response Date	Other (please specify)	Tags
		I am less concerned about the 'character' of the	J - J -
		neighourhood if by that you mean the way the existing	
		low rise buildings look on Danforth Ave. They are	
		mostly in need of a total update and I would not like to	
		see heritage rules used to justify saving what for the	
354	Dec 02 2020 10:56 AM	, , , , ,	n/a
		Build second exits onto the Danforth do mass of	
355	Dec 02 2020 05:56 AM	people don't need to access by residential streets	n/a
		Small scale developers to maintain fine grain nature	
356	Dec 01 2020 10:27 PM	and improve equity	n/a
	D 04 0000 00 07 DM		,
357	Dec 01 2020 09:27 PM	Mixed use space - not solely residential	n/a
		With more local residents, there will be at least a few	
		more cars (local and visiting). Even with the improved walking and biking options, I believe we need to	
		preserve parking spaces. These spots will ensure	
		access to the Danforth for those who choose or must	
358	Dec 01 2020 08:55 PM	travel to the Danforth by vehicle.	n/a
000	D00 01 2020 00.00 1 W	Eliminate parking minimums, we can't bring a million	11/4
359	Dec 01 2020 08:38 PM	more cars to the neighborhood	n/a
	200 01 2020 00.00 1 III	mandatory set backs for all new developments. City	117 C4
		wants wider sidewalks and bike paths, but still allows	
360	Dec 01 2020 08:34 PM	to build to the edge of property line	n/a
361	Dec 01 2020 06:39 PM	Expand transition zone	n/a
		As a person who lives in a transition zone. I do not	
		agree with the increased development there. 4-5	
362	Dec 01 2020 06:31 PM	stories on the Danforth is fine.	n/a
			,
363	Dec 01 2020 06:22 PM		n/a
		How does the City encourage more middle income	
		housing on the larger blocks of land? The proposed	
		development on the north east corner of Woodbine	
		and Danforth misses a much bigger opportunity by not	
		including the TTC lands and allowing shorter building	
		on part of the land. TTC stations should be	
264	Dec 01 2020 04:17 PM	surrounded by higher density than the rest of the Danforth.	n/a
304	Dec 01 2020 04.17 PM	Daniorui.	11/a
365	Dec 01 2020 03:55 PM	Toronto's housing crisis.	n/a
300	2 5 5 1 2 5 2 5 6 5 6 6 1 W	1 5. 5. 11. 5 1 10 doing of loid.	, u



## Q 44. Do you feel there is a need for more green space and pathways in and around the Study Area?

Answered 1893 Skipped 634

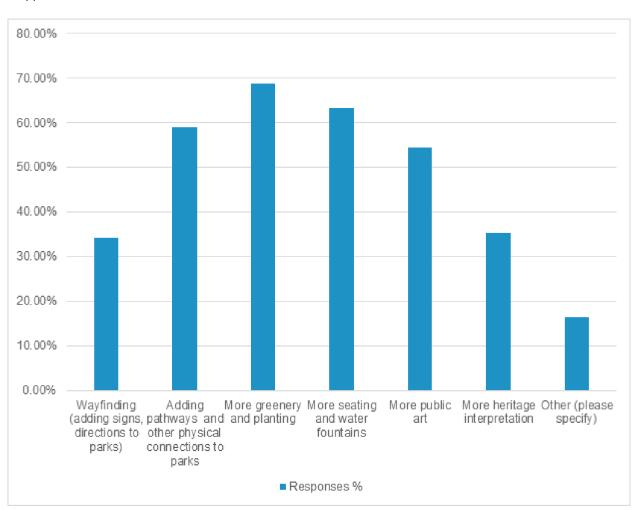


Answer Choices	Responses %	Responses #
Yes	75.96%	1438
No	13.05%	247
I'm not sure	10.99%	208



## Q 45.Is there anything else we should consider about enhancing open spaces and parks?

Answered 1827 Skipped 700







## **Community Meeting 3 Survey Results**

Answer Choices	Responses %	Responses #
Wayfinding (adding signs, directions to parks)	0.3421	625
Adding pathways and other physical connections to parks	0.59	1078
More greenery and planting	0.6886	1258
More seating and water fountains	0.6327	1156
More public art	0.5435	993
More heritage interpretation	0.3525	644
Other (please specify)	0.1642	300

Respondents	Response Date	Other (please specify)	Tags
	Jan 24 2021	Consider whether renaming of any of the parks may be	
1	05:44 PM	warranted to acknowledge Indigenous or BIPOC residents	n/a
	Jan 24 2021		
2	11:44 AM	public washrooms!	n/a
	Jan 22 2021		,
3	05:02 PM	Pleasant place to sit and chat if I run into someone.	n/a
	Jan 22 2021		n/o
4	12:07 PM Jan 22 2021	Composting  Water fountains (give ppl the entire to avoid single use	n/a
E	06:44 AM	Water fountains (give ppl the option to avoid single use	n/a
3	00.44 AW	plastic), public washrooms  1) More small playgrounds, such as the one in the east end	II/a
		of the pedestrian corridor. 2) Accessible and colourful	
		street crossings along the corridor (e.g. Logan Avenue	
		Parkette). As a pilot this summer, the City could cut down	
		the curbs and paint bright crosswalks to encourage	
	Jan 22 2021	pedestrian use of the parkette corridor, even activating the	
6	01:03 AM	parkette with small events.	n/a
		There are a lot of children in this area, but yet there is very	
		few playground facilities. Most of the time, people living	
		north of the danforth (between Pape and Broadview) have	
		to walk over the Withrow. There is a park at Jackman	
	Jan 21 2021	School, but it's out of bounds during the week. Withrow	
7	09:54 PM	park gets crowded.	n/a
	Jan 21 2021		
8	04:39 PM	prevent homeless encampment	n/a
		For greenery, definitely more trees. In terms of seating,	
		please do NOT install benches with separation arms. Arms	
		at either end of a bench are fine to aid people in getting up	
		and down, but benches with separation arms in the middle	
		perpetuate inequity by limiting how they can be used and	
	Jan 21 2021	by whom, turning our parks into classist spaces that cannot	
9	03:13 PM	truly be described as "public".	n/a
4.0	Jan 21 2021	there is a real shortage of larger parks north of the study	,
10	09:46 AM	area	n/a
4.4	Jan 20 2021	The north side of the Danforth, closer to Greenwood is a	,
11	03:28 PM	park desert. Please prioritize that area.	n/a
40	Jan 20 2021	Pedestrian linkages through buildings to rear lanes and	
12	02:59 PM	parks.	n/a
40	Jan 20 2021	more accesses to existing parks/parkettes, enhance alleys	nla
13	01:39 PM	and laneways	n/a
4.4	Jan 20 2021	mixed usage. Things that shildren can use	n/o
14	11:14 AM	mixed usage. Things that children can use.	n/a
AE	Jan 19 2021	More space for dogs to be off-leash, current spaces are	n/a
15	09:23 PM	inadequate and crowded	n/a

Respondents	Response Date	Other (please specify)	Tags
16	Jan 19 2021 05:58 PM	Specifically, use the Green P lot between Coxwell Stn to Danforth as a signature public space with a direct access to the mezzine of Coxwell Station where the retaining wall is now. Complete the walkable corridor from Pape to Chester. Not every link needs to be a full park, but at least a wide, landscaped, lit path with some seating.	n/a
10	Jan 19 2021	a wide, landscaped, iit path with some seating.	II/a
17	02:44 PM	Ensure paths are cleared of snow and ice in winter	n/a
18	Jan 18 2021 09:08 PM	connection to bikeways	n/a
19	Jan 18 2021 09:06 PM	More collaboration with indigenous groups	n/a
20	Jan 18 2021 07:40 PM	More sidewalk	n/a
21	Jan 18 2021 05:30 PM	Better winter maintenance	n/a
22	Jan 18 2021 05:19 PM	Transform parking lots into small parkettes	n/a
23	Jan 18 2021 01:50 PM	social media/instagram appeal	n/a
24	Jan 18 2021 10:11 AM	More parks on north side of The Danforth and between Donlands and Coxwell. More off-leash dog parks.	n/a
25	Jan 17 2021 12:09 AM	public washrooms	n/a
26	Jan 16 2021 01:57 PM	at each subway stop having points of interest as they have in other major cities around the world	n/a
27	Jan 16 2021 01:34 PM	more benches that are NOT hostile architecture/discriminatory designs so people can actually use them	n/a
28	Jan 16 2021 07:25 AM	Toilets	n/a
29	Jan 15 2021 07:08 PM	native plants, food gardens, food forests, fruit trees	n/a
30	Jan 15 2021 08:35 AM	More lights to make it safe at night. More crosswalks and road bumps to make it safer for pedestrians crossing roads	n/a
31	Jan 14 2021 05:13 PM	Bathrooms. Bathrooms. Open year round.	n/a
32	Jan 13 2021 10:16 AM	Firepits that people can rent, covered picnic areas that can be locked at night	n/a
33	Jan 12 2021 09:00 PM	better lighting	n/a

Respondents	Response Date	Other (please specify)	Tags
		Higher density, height and feature developments at nodes	
		and major intersections can trade off more density and	
		floors to allow more major green amenity initiatives,	
		parkettes, walkways, fountains, feature spaces constructed	
		and paid for by private developments instead of city	
		initiatives. Developers of larger developments would be	
	Jan 12 2021	more than willing to chip in and add a greater effort if allowed a greater development. This only at key mojor	
3/	04:36 PM	intersections and subway zones.	n/a
34	Jan 12 2021	Well designed Public washrooms like in other places in the	II/a
35	12:40 PM	world where public amenities are valuable.	n/a
	Jan 12 2021	world where public afficilities are valuable.	II/a
36	12:11 PM	ensuring that anti-homeless measures are NOT PRESENT	n/a
	Jan 12 2021	Enough new buildings. People who live here need places	11, 4
37	11:20 AM	to go outside that are not overcrowded already.	n/a
	Jan 12 2021		
38	10:51 AM	No more condos	n/a
	Jan 11 2021		
39	11:24 PM	consider displaying more Greek art	n/a
	Jan 11 2021		
40	10:55 PM	Playground equipment	n/a
	Jan 11 2021		
41	10:20 PM	Make patio areas more integral to neighbourhood	n/a
	Jan 11 2021		
42	10:08 PM	More flowers!!!! And more garbage cans!!!	n/a
		Thinking long-term about natural elements - can we plan	
		for a future with large, robust trees (and what would that	
		create in terms of canopy)? Also consider the need for	
	lan 11 2021	public washrooms which has been laid bare in the	
AO	Jan 11 2021	pandemic. Also having picnic tables etc. for people to	n/o
43	08:52 PM Jan 11 2021	gather/spend time outside, eat meals together, etc. lansdcape the parking lots with pavers, trees in transition	n/a
11	08:44 PM	corners, edge planting	n/a
44	Jan 11 2021	corners, eage planting	11/a
45	08:39 PM	Accessible public washrooms	n/a
70	Jan 11 2021	7.00000ibio publio waofiliooffio	11/4
46	08:22 PM	have safe pedestrian paths through parking lots.	n/a
	Jan 11 2021	nate care podecation patric unough parting lote.	. I, G
47	07:48 PM	Access to washrooms	n/a

Respondents	Response Date	Other (please specify)	Tags
		Reintroduce the active TO Quiet Streets permanently. Specifically running from the Don Valley/Broadview west across Salmon, down Monarch Park. This would safely connect the neighborhoods to several existing parks, community centers, and more importantly transform existing roads into mixed use public space that with appropriate signage/road markings, planters, benches and right of way barriers/landscaping would focus use to	
48	Jan 11 2021 07:00 PM	facilitate more cycling, walking, community engagement, and increase greenspace within existing neighborhoods.	n/a
49	Jan 11 2021 05:24 PM	Safe lighting and open sight lines from the street	n/a
50	Jan 10 2021 04:51 PM	curb free	n/a
51	Jan 10 2021 01:26 PM	We need a walking and cycling bridge across railroad tracks from Danforth side to Gerrard side east of Woodbine and West of Main St. We need to connect neighborhoods from Danforth to Beaches area	n/a
52	Jan 10 2021 11:44 AM	WAY LESS HERITIAGE INTERPRETATION ARE YOU KIDDING! You designated 200 storefronts as heritage which is ludacris. we need to allow development to occur easily, and the public realm will improve with each application.	n/a
53	Jan 10 2021 09:21 AM	We HAVE ravines and green spaces that are neglected. Street planters are lovely but if no one looks after them, they are pointless. Our canopy is being destroyed by construction. Concrete parkettes are not green spaces.	n/a
54	Jan 09 2021 10:44 PM	Location of parks	n/a
55	Jan 09 2021 09:03 PM	perhaps multifunction use, love the rinks, etc, what about boarding area etc	n/a
56	Jan 09 2021 08:06 PM Jan 09 2021	signage to keep dogs leashed and clean up after them	n/a
57	07:43 PM Jan 09 2021	More food landscaping / teaching gardens allowing retail frontage onto parks, like alexander the great	n/a
58	03:34 PM	parkette	n/a
59	Jan 09 2021 02:28 PM	Ensure lighting is sufficient for safety at night use.	n/a
60	Jan 09 2021 11:23 AM	Alexander the Great was a genocidal maniac who murdered millions of humans, it is a disgrace that he is honored.	n/a
61	Jan 09 2021 09:07 AM	Higher quality development. Push for better glazing, better materials, smaller garage openings, fewer vents at street level, and fully accessible doors at grade.	n/a
62	Jan 09 2021 12:07 AM	The greenery on the Danforth is pretty woeful.	n/a

Respondents	Response Date	Other (please specify)	Tags
	Jan 08 2021		
63	07:19 PM	Bike parking	n/a
C.A	Jan 08 2021	Add community gordons	2/2
64	12:10 PM Jan 08 2021	Add community gardens	n/a
65	09:19 AM	emergency free phones	n/a
	Jan 07 2021		11,7 C
66	05:22 PM	Signs are visual pollution and probably not needed	n/a
07	Jan 07 2021	Harris and the Boundary	/-
67	12:09 PM	How to bring native flora and fauna into the Danforth.	n/a
	Jan 07 2021	Increased bicycle post & ring lock-ups to accommodtae the	
68	02:19 AM	increase in cyclists using the cycle tracks and bike lanes.	n/a
	Jan 06 2021	and control and specific and specific and an anti-	.,, -,
69	11:22 PM	Shade / weather protection structures	n/a
	Jan 06 2021	Your example photos focus on a very limited section of the	
70	08:48 PM	Danforth. This is not the condition for the majority of the study area, the parkettes happen in a limited boundary.	n/a
70	00. <del>4</del> 0 1 W	We need to concentrate on helping businesses. More	II/a
	Jan 06 2021	parking would really help so people can come from all	
71	12:48 PM	corners of the City.	n/a
	Jan 06 2021		
72	10:10 AM	More playground areas, more public toilets.	n/a
73	Jan 06 2021 08:27 AM	More public washrooms	n/a
70	00.27 7 (17)	The area would greatly benefit from a good size park	11/4
	Jan 06 2021	conducive to strolling as well as other activities. We do not	
74	12:38 AM	have one in the area.	n/a
	Jan 05 2021		
75	09:06 PM	winter maintenance of parks makes for a winter city:)	n/a
70	Jan 05 2021	Off leach degrees	n/a
76	06:29 PM Jan 05 2021	Off-leash dog parks	n/a
77	06:10 PM	a sense of sanctuary	n/a
	Jan 05 2021		
78	06:06 PM	Remove the parking lots as I stated already.	n/a
	Jan 05 2021	I'm reluctant to say I want more parks, because I don't	,
79	04:03 PM	understand where you are going to find the property.	n/a
	Jan 05 2021	Use strips of green space to knit areas together. Prioritize evergreens when possible because they cool air in summer	
80	03:32 PM	and provide colour in winter.	n/a
00	Jan 05 2021	Not including podiums that are cover every square inch of	. ,, 🔾
81	03:29 PM	land.	n/a
	Jan 05 2021	Would be nice to connect existing parkways through the	
82	03:05 PM	Green P parking lots.	n/a

Respondents	Response Date	Other (please specify)	Tags
	Jan 05 2021	Reference to Indigenous history/present, cultural	
83	02:31 PM	references to the area	n/a
	Jan 05 2021		
84	02:17 PM	especially more water fountains	n/a
	Jan 05 2021	as above: "No Idling" signs to prevent having pedestrians	
85	11:19 AM	breathe exhaust fumes everywhere!	n/a
	Jan 05 2021	The Alexander the Great Parkette is such a fine name	
86	11:15 AM	always makes me smile.	n/a
	Jan 05 2021	Washrooms (important for encouraging active	
87	10:18 AM	transportation in older groups)	n/a
		Wider residential sidewalks. The side streets can be	
	Jan 05 2021	narrowed to permit group walking. That will have the added	
88	10:05 AM	benefit of slowing traffic.	n/a
	Jan 05 2021		
89	09:36 AM	Lighting	n/a
	Jan 05 2021	curb cuts at park edges to allow stroller/accessibility	
90	09:18 AM	access through linear parks	n/a
	Jan 04 2021		
91	11:09 PM	not sure	n/a
	Jan 04 2021	create a linear park over the subway ensuring a continuous	
92	10:52 PM	walking path, as a parallel route to the busy Danforth	n/a
	Jan 04 2021		
93	10:10 PM	Why aren't there any public bathrooms???	n/a
	Jan 04 2021	Try to link green areas together to create a system where	
94	09:45 PM	possible	n/a
	Jan 04 2021		
95	09:44 PM	&	n/a
	Jan 04 2021	more gathering places outside, like benches and picnic	
96	07:54 PM	tables	n/a
		more places that are friendly to homeless people, design	
	Jan 04 2021	where marginalized people are actually welcome to linger	
97	07:02 PM	and design that shows compassion	n/a
	Jan 04 2021		
98	06:50 PM	Dog Parks	n/a
	Jan 04 2021	If population density is increasing, we will need more green	
99	06:14 PM	space. Withrow is a very busy park, for one.	n/a
	Jan 04 2021	Don't add water fountains without washrooms and public	
100	06:07 PM	meeting spaces (summer and winter)	n/a
		Comprehensive planning on green spaces to not only	
		provide public space but to allow for the health of native	
	Jan 04 2021	species suitable for the area to support birds and insects;	
101	05:55 PM	areas for pets	n/a
			,

Respondents	Response Date	Other (please specify)	Tags
	·	Stop with the public art - waste of money. Maybe think	J
		about putting in more subways, upgrading schools in the	
		neighbourhood as they are all the same since 1970 - The	
		so called art work at Carlaw and Logan is a joke - it is ugly	
	Jan 04 2021	and who ever thought this was art obviously has no taste.	
102	05:50 PM	The idea is to have traffic moving not sitting	n/a
	Jan 04 2021	Ensure pedestrian pathways are separate from cycling	
103	05:44 PM	paths	n/a
	Jan 04 2021	Preventing the destruction of the protected ravine and	
104	05:42 PM	green spaces by Metrolinx would be a really good start.	n/a
	Jan 04 2021		
105	05:37 PM	Safety concerns	n/a
	Jan 04 2021		
106	05:37 PM	Farmer's markets on weekdays in parkettes	n/a
	Jan 04 2021		,
107	05:17 PM	More public restrooms	n/a
		A park should look like a park, not a concreate jungle. You	
	In 04 0004	call Alexander the Great parkette a park. This scares me!	
400	Jan 04 2021	Definitely not more art. Trees are art and produce oxygen	2/2
108	05:14 PM	as well!	n/a
400	Jan 04 2021	just coating no fountains, why hind coating to fountains?	nlo
109	05:12 PM	just seating; no fountains; why bind seating to fountains?	n/a
		The paths on the north side of Danforth are great. They	
	Jan 04 2021	should connect further, even if that means reducing parking. There should be more public space directly on	
110	05:08 PM	Danforth too: squares here and there and more benches.	n/a
110	Jan 04 2021	Danior in too. squares here and there and more benones.	II/a
111	04:59 PM	More more more!	n/a
	Jan 04 2021	incre mere.	1174
112	04:44 PM	Dog friendly like the beaches	n/a
	Jan 04 2021	Sidewalks on Bayview Ave. Not Danforth but should be a	111 =
113	04:37 PM	northern pedestrian way to cross the Don Valley	n/a
	Jan 04 2021	More playground equipment for young children. Free public	
114	04:34 PM	WiFi	n/a
	Jan 04 2021	If taller/denser housing is developed, park space/green	
115	04:31 PM	space that will accommodate an influx of pets	n/a
		I frequently visit all of the parks alongside that stretch and	
		most are need of updating. We need more outdoor areas	
		for exercise, playgrounds could be way better and many of	
		the parks lack great seating or adequate lighting at night.	
	Jan 04 2021	Without the lighting, I've seen drug users flock to certain	
116	04:30 PM	parks.	n/a
		ensure green spaces are visible and accessible from the	
	Jan 04 2021	Danforth itself long stretches of buildings with skimpy	,
117	04:28 PM	little planters are just not enough.	n/a
440	Jan 04 2021	Limbina for outst	-1-
118	04:25 PM	Lighting for safety	n/a

Respondents	Response Date	Other (please specify)	Tags
110	Jan 04 2021		,
119	04:24 PM Jan 04 2021	more play structures.	n/a
120	04:17 PM	toilets	n/a
	Jan 04 2021	Planners in the 1930s were much smarter than today. They	
121	03:48 PM	built a great City back then.	n/a
122	Jan 04 2021 03:23 PM	Protecting Small's Creek	n/a
123	Jan 04 2021 03:00 PM	Dog areas	n/a
124	Jan 04 2021 02:31 PM	More and enhanced public bathrooms.	n/a
125	Jan 04 2021 01:20 PM	Sculpture/ installations here and there	n/a
126	Jan 04 2021 11:21 AM	The parkettes are joined together. If I walk from Jackman to Pape through the parkettes, I end up walking through a bunch of parking lots too.	n/a
127	Jan 04 2021 08:26 AM	Incorporate the 'back street parks' into the main street. For instance, if I'm in one of the parks north of the Danforth, have a way finding signs that lists some of the business accessible from that point. Many locals "walk the back way" until they get to the part of the Danforth that they are headed to.	n/a
128	Jan 04 2021 07:19 AM	Playground equipment, even if just one element in a parkette. Native plantings to support pollinators and other native species and reduce need for watering and other maintenance. Trees!	n/a
	Jan 04 2021 12:19 AM	Heritage info specific to Indigenous history	n/a
130	Jan 03 2021 09:54 PM	·	
131	Jan 03 2021 09:48 PM	More seating is very important	n/a
132	Jan 03 2021 09:44 PM	We just really need a new mayor. You guys are destroying the city. We will vote you all out	n/a
133	Jan 03 2021 09:24 PM	Remove green P parking, and incentivize underground parking in new buildings along the danforth	n/a
134	Jan 03 2021 08:13 PM	leave it as it is	n/a
135	Jan 03 2021 08:04 PM	Year round washrooms	n/a
136	Jan 03 2021 08:03 PM	How about more washrooms in those parks	n/a
137	Jan 03 2021 11:07 AM	Less focus on grass. Stronger focus on native species and pollinating plants	n/a
138	Jan 03 2021 12:08 AM	Connected routes between larger parks	n/a

Respondents	Response Date	Other (please specify)	Tags
	Jan 02 2021		
139	11:54 PM	Bicycle parking/bike sharing stations	n/a
		Other than Alexander the Great Parkette, I don't people	
		visiting the Danforth are looking to visit area parks.	
	Jan 02 2021	Perhaps if there heritage appropriate activities, but they are	
140	10:56 PM	moreso for local residents.	n/a
	Jan 02 2021	Creating more spaces for the people coming so current	
141	03:13 PM	spaces aren't overloaded	n/a
	Jan 02 2021		
142	10:30 AM	No bike lanes	n/a
	Jan 02 2021		
143	08:41 AM	No	n/a
		Don't allow homeless people to take over them, that would	
	Jan 01 2021	be a start but we all know that means less votes for you so	
144	01:33 PM	it won't happen.	n/a
• • • •	Dec 31 2020	More seating and/spaces for human scale interaction	11, G
1/15	04:34 PM	(tables, chess boards)	n/a
143	OT.OT I IVI	I don't think we need more parks and open spaces right in	II/a
		the study area. Many open spaces and parks are	
	Dec 31 2020		
146	03:37 PM	conveniently accessible from this area, so wayfinding is	n/a
146	U3.37 PIVI	important.	II/a
	D 04 0000	more seating but not fountains. add information on the	
4.4=	Dec 31 2020	communities of the Danforth and how it changes,	,
147	01:04 PM	immigration patterns, newcomers, Indigenous peoples	n/a
	Dec 31 2020	a parkette doesn't replace a park and need more spaces	
148	11:25 AM	for dogs to run	n/a
		Pockets are empty spaces. They are too small for people	
		to really use. Please consider public squares instead,	
		places that will draw the entire community, that could be	
	Dec 30 2020	lined with restaurants and outdoor dining and shops that	
149	08:43 PM	will naturally bring people in	n/a
		Pape subway station's parking lot was a missed	
		opportunity. It must be terrible for the existing housing on	
		the south that faces it. Instead of TTC's extravagant	
		structure accommodating emergency exit stairs, they	
		should have built an open stairwell within a city park	
		square. There's lots of good examples in Copenhagen.	
		There needs to be more imaginative design and	
	Dec 30 2020	considerations to existing neighbours when the TTC	
150	06:50 PM	intervenes.	n/a
	Dec 30 2020		
151	06:01 PM	Public washrooms	n/a
	Dec 30 2020		
152	05:16 PM	Bike shar	n/a
132	55. 15 1 IVI	Direction of the second of the	11/ U

Respondents	Response Date	Other (please specify)	Tags
		Connect the Danforth to the largest green space in downtown Toronto - the Don Valley! Metrolinx is going to mess up with their layover station north of the Viaduct - we	
153	Dec 30 2020 05:07 PM	need to a way to go from Playter Gardens straight down to the recreational path of the Don Valley Park	n/a
154	Dec 30 2020 02:44 PM	There are many parks already, unfortunately, they are not kept.	n/a
155	Dec 30 2020 02:13 PM	For the big parks such as Withrow and Monarch, make sure washrooms are available year round. Possibly add washrooms in other places as well.	n/a
156	Dec 30 2020 12:39 PM	Parking. If you live south of Danforth, you need parking.	n/a
157	Dec 29 2020 01:51 PM	MORE BATHROOMS. Safe, unlocked bathrooms are in short supply. Even at Withrow they are locked too often. During the pandemic, as I care for small children, this became an emergency more than once. Also the people who live on the street in our neighbourhood had no choice but to use the ground, sidewalks, etc. Every element you've described in this list is crucial, but bathrooms should be at the top of the list.	n/a
158	Dec 29 2020 12:09 PM	Stop allowing the creation of "parks" that are mostly hardscaped and completely lacking any actually significant amount of greenery.	n/a
159	Dec 29 2020 09:31 AM	better access tot he D on Valley. It is cut off from pedestrians	n/a
160	Dec 28 2020 12:52 PM	Exclusively native plants to support biodiversity except some public perennial food plantings (berries, nuts, fruit).	n/a
161	Dec 27 2020 12:13 PM	Current parks/parkettes are good for existing community but need to keep it up to match the density. Also, consider more walkways/pathways that avoid busy major streets that are not enjoyable for pedestrians (e.g. walkways under train tracks to better connect communities).	n/a
162	Dec 21 2020 10:51 AM	having benches facing each other to promote conversation	n/a
163	Dec 19 2020 10:22 PM	Accessible markers, structures, retail space	n/a
164	Dec 19 2020 02:43 PM	Line as many cement posts and and over/underpasses with greenery a Mexico City pilot (now permanent) did this and had an incredibly positive influence on environmental harm, pulmonary health for citizens, and general levels of fatigue the Danforth's proximity to the DVP does influence the overall health of the environment and individuals. Greenery is an easily-integratable, affordable, and effective way (not to mention aesthetically-pleasing) to combat this.	n/a

Respondents	Response Date	Other (please specify)	Tags
		Activities (ping pong), spaces for flea markets, and for	
		musicians, please look at what cities like Copenhagen and	
	Dec 19 2020	Berlin are doing in terms of progressive and human- centred city planning. Highly recommend Jan Gehl's "Cities	
165	09:51 AM	for people" and ""Soft City" books	n/a
100	Dec 18 2020	lor people and contony books	11/4
166	166 02:28 PM more bike racks		n/a
	Dec 17 2020		
167	06:54 PM	native plants, community gardens	n/a
	Dec 16 2020		
168	08:52 PM	public washrooms public washrooms	n/a
		Space for trees to grow into mature trees to help mitigate	
	Dec 15 2020	urban heat island effect and also minimize hard surface to	,
169	10:03 PM	help with storm water runoff.	n/a
470	Dec 15 2020	Fenced in leash free areas.	n/a
170	01:55 PM Dec 15 2020	renced in leash free areas.	n/a
171	09:31 AM	more outdoor gyms like pull up bars in all of the parks.	n/a
171	Dec 14 2020	more outdoor gyms like pull up bars in all of the parks.	II/a
172	08:47 PM	Public washrooms	n/a
	00.17 1 101	GET RID OF WAUNDERING SPIRIT	ı ı, u
		SCHOOL.COMMUNITY HAS NO ACCESS TO THE	
		FIELD. LOW ATTENDANCE AT SCHOOL. HAVE TO	
	Dec 14 2020	WALK ON UNLIT PATHWAY TO GET TO HIME. UNSAFE	
173	08:19 AM	FOR A SHIFT WORKER FEMALE.	n/a
	Dec 13 2020		
174	09:57 PM	Which have the most people? Do they have buildings?	n/a
	Dec 13 2020	more on the north side of Danforth, there's precious little	,
175	04:03 PM	there	n/a
470	Dec 13 2020	Maintain laneways behind buildings. Currently they are a	-1-
1/6	03:57 AM	disaster and dangerous to navigate	n/a
	Dec 12 2020	Yes make sure the wonderful lane system we have is protected and enhanced. It adds charm and lovely quiet	
177	04:24 PM	routes to and through a neighbourhoods.	n/a
	Dec 12 2020	Linking green spaces to Danforth streetfront- in the style of	1170
178	12:24 PM	Alexander parkette.	n/a
	Dec 12 2020	•	
179	10:08 AM	PROTECT THE SYSTEM OF LANES	n/a
	Dec 12 2020	More trees and much better maintenance of existing green	
180	08:21 AM	spaces	n/a
	Dec 12 2020		
181	07:25 AM	Keep laneways	n/a
	_ ,	Integrate this plan and any others nearby with the	
400	Dec 11 2020	Broadview plan as many come to bike, walk and visit from	,
182	11:51 PM	the Danforth or going to the Danforth.	n/a

Respondents	Response Date	Other (please specify)	Tags
183	Dec 11 2020 10:15 PM	This part of the city has more parks than most but you can never have too many or too many flower gardens, trees and water. These are the cities most cherished assets.	n/a
184	Dec 11 2020 10:11 PM	Dog off lease parks. Critical to everyone's well being.	n/a
185	Dec 11 2020 09:58 PM	Dog owners. Parkettes are an almost entirely useless use of space.	n/a
186	Dec 11 2020 09:46 PM	Well-lit areas. Covered concert space.	n/a
187	Dec 11 2020 09:38 PM	Dog parks, fully accessible parks and outdoor gym equipment	n/a
188	Dec 11 2020 09:22 PM	more permeable surfaces. Langford Parkette was "improved" by reducing the amount of permeable surfaces. Then we wonder why we have flooding. Work *with* natural processes, not against them!	n/a
189	Dec 11 2020 09:10 PM	Safetylighting, railings, good visibility, emergency phones	n/a
190	Dec 11 2020 08:22 PM	washrooms for day use and to accommodate homeless	n/a
191	Dec 11 2020 07:58 PM	More garbage bins	n/a
192	Dec 11 2020 03:52 PM	It's insane that subway stations along the Danforth are barely indicated on the street itself. Desperate need for wayfinding.	n/a
193	Dec 10 2020 06:58 PM	not sure	n/a
194	Dec 10 2020 01:35 PM	More activity opportunities, especially for children, also, probably more water pads for children	n/a
195	Dec 10 2020 11:57 AM	60% of Torontonians have dogs; not a fan of thousands of dogs	n/a
196	Dec 10 2020 09:54 AM	Splash pads	n/a
197	Dec 09 2020 07:52 PM	More sustainable landscaping - pollinator gardens and bug hotels rather than lawns. Maybe make space for community gardens and the like	n/a
198	Dec 09 2020 07:50 PM	Public washroomsthere has to be better way to address this need and not impose on retailers restaurants etc. No idea how	n/a
199	Dec 09 2020 03:37 AM	Lots more shaded seating, more toilets, more water fountains, more shade.	n/a
200	Dec 08 2020 04:20 PM	my thoughts above relate to the area east of Pape which seems to have fewer green spaces and community spaces	n/a
201	Dec 07 2020 08:37 PM	playgrounds. washrooms,	n/a

Respondents	Response Date	Other (please specify)	Tags
	·	More permaculture and less grass - better for the	
	Dec 07 2020	environment, fun for kids (imagine just an area with dirt and	
202	08:00 PM	rocks they could play 'construction' in)	n/a
	Dec 07 2020	Convert green-P lots to parklands. Replace lost green-P	
203	07:33 PM	surface parking under new developments in transition area.	n/a
00.4	Dec 07 2020	We need way more north of Danforth, it's a greenspace	-1-
204	05:06 PM	desert	n/a
205	Dec 07 2020 05:04 PM	More parks NORTH of the danforth!! most of them are on the south side	n/a
205	Dec 07 2020	the south side	II/a
206	04:40 PM	Parks and patios go well together.	n/a
200	Dec 07 2020	and pands go wen together.	11/a
207	02:28 PM	More parks north of the Danforth, maintain existing parks	n/a
201	Dec 07 2020	mana panto north of the Bannorth, mantain oxioting panto	. ,, ज
208	02:23 PM	more habitat for birds.	n/a
	Dec 07 2020		
209	01:13 PM	Cleanliness eg. bins and street clean up	n/a
	Dec 07 2020	community garden projects (partner with schools, long term	
210	09:15 AM	care facilities, etc.)	n/a
	Dec 06 2020		
211	10:11 PM	Put seating in places with views	n/a
	Dec 06 2020	More trees. More space. More rec facilities like basketball	
212	04:42 PM	courts and skateboard parks.	n/a
040	Dec 06 2020	Laca lavimi mana imban fanat	1
213	02:41 PM	Less lawn;; more urban forest.	n/a
24.4	Dec 06 2020 02:34 PM	Maintaining these spaces	n/a
214	Dec 06 2020	Maintaining these spaces	11/a
215	01:54 PM	not so much water fountains as it's wasteful.	n/a
210	Dec 06 2020	Can some low volume streets be turned into park/	11/4
216	01:27 PM	bikeways?	n/a
		environmental - We need to plant more female trees to	
		keep the pollen count lower. Moss can be a great way of	
		absorbing both sound and carbon emissions. using	
		stormwater in conjunction with street planting to help filter	
		the water going into our sewer system. We already have	
	Dec 06 2020	those lovely greek town arches. why not make them	,
217	12:44 PM	greener and longer?	n/a
040	Dec 06 2020	Dog parks	n/c
∠18	12:28 PM	Dog parks  Rusinesses inside the parks that serve food and alcohol	n/a
	Dec 06 2020	Businesses inside the parks that serve food and alcohol.  Patios. This is a massively missed opportunity and again	
219	12:24 PM	very typical of what other cities do.	n/a
210	Dec 06 2020	The Danforth is a hodge podge of buildings which is what	.,, 4
220	10:08 AM	makes it unique.	n/a

Respondents	Response Date	Other (please specify)	Tags
221	Dec 06 2020 09:02 AM	Above all, ensure long term budget for upkeep. No point building more parquettes if we don't have the money to maintain them.	n/a
222	Dec 06 2020 09:00 AM	There are really no green spaces on the danforth. And because of that the sidewalks are very cluttered. It would be better if there were green nooks here and there for older people to sit or people tog get a sandwich and sit on a bench. There is no green access to withrow from the danforth (although the park is already too busy).	n/a
223	Dec 06 2020 08:14 AM	Make some parks only for children, no dogs.	n/a
224	Dec 06 2020 07:01 AM	More trees and just generally more greenspace. We need more outdoor common space in the city and with sustainability a concern, these space should not just be hardscaped.	n/a
225	Dec 06 2020 06:02 AM	•The push by developers 'to increase density'. Am aware that behind this matter there exists a hidden agenda by developers to buy out homeowners of small cottages along Craven Rd. For the purpose of building three-stories high houses (to replace the cottages) on the block (east side) between Dundas Street East and Lower Gerrard East going north on Craven Road. • This wouldby force—involve cutting all the 100-year-old+ Manitoba Maple trees that line Craven Road bet. Dundas Street East & Lower Gerrard Street East.	n/a
226	Dec 06 2020 12:10 AM	Use of space for community purposes, i.e. community garden	n/a
227	Dec 05 2020 10:41 PM	Bike access, bike parking. Need for parks will grow as community population grows.	n/a
228	Dec 05 2020 10:08 PM	Connections to bike infrastructure. Usable field space for sports / activities. More park space north of Danforth if possible.	n/a
229	Dec 05 2020 08:34 PM	year-round washrooms	n/a
230	Dec 05 2020 08:25 PM	More trees on sidewalks, not only on parks	n/a
231	Dec 05 2020 07:41 PM	public washrooms	n/a
232	Dec 05 2020 05:41 PM	Make parks welcoming and offer amenities that make spending time in them appealing	n/a
233	Dec 05 2020 03:33 PM	Feature art by Indigenous people	n/a
234	Dec 05 2020 02:28 PM	improved access to Wonscotonach park, perhaps Playter Gardens	n/a
235	Dec 05 2020 01:50 PM	Convert the huge parking lots north of Danforth (Pape to Chester) into green space	n/a

Respondents	Response Date	Other (please specify)	Tags
236	Dec 05 2020 12:51 PM	There is a dearth of green space north of Mortimer that is not devoted to specific activities. Dieppe Park and Cosburn Park are effectively the only parks north of Mortimer and south of the Don River greenbelt, and they are really specific to lawn bowling and other sports. There's little green space where people can just exist, i.e., picnic, sit in the shade. This is all fine for people who own homes and have their own private yards, but renters deserve more dedicated green space within walking distance of our homes, too.	n/a
237	Dec 05 2020 12:36 PM	Adding more children's swings, play area	n/a
	Dec 05 2020 12:33 PM	ACCESSIBILITY FOR ALL WHO WISH TO USE THE GREEN SPACE. Involve people with various disabilities in the design, planning, and implementantion phases. Better still, pay them for consultation based on their lived experience expertise they will bring to these phase.	n/a
	Dec 05 2020		
239	12:23 PM Dec 05 2020	allow for live music and markets	n/a
240	11:11 AM	Dog parks	n/a
241	Dec 05 2020 10:50 AM	more of them	n/a
242	Dec 05 2020 10:10 AM	clearing the sidewalks of all the crap the city has spewed all over. The insane concrete planter boxes make it impossible to socially distance and the billboards block most of the sidewalks	n/a
243	Dec 05 2020 09:45 AM	rodent control should be in every park	n/a
244	Dec 05 2020 09:45 AM	Access from streets - Consider crosswalks to access especially in places where there are two parks on either side of the street.	n/a
245	Dec 05 2020 09:05 AM	It's not the size or number of parks but whether they are usable. The new parkette, formerly for dogs is a great improvement on almost all the others in the area.	n/a
246	Dec 05 2020 06:53 AM	More seating, no water fountains	n/a
247	Dec 05 2020 06:30 AM	Accessibility and safety considerations	n/a
248	Dec 05 2020 02:55 AM	put an end to concrete to concrete devlopments	n/a
249	Dec 05 2020 12:28 AM	None	n/a
250	Dec 05 2020 12:20 AM	Useful amenities like basketball courts, sports fields.	n/a

Respondents	Response Date	Other (please specify)	Tags
251	Dec 04 2020 11:59 PM	Better lighting (not the new, blindingly bright lights that cast everything outside a small lit area in deep shadow, actually decreasing our ability to see the park spaces, corners, edges at night). More activity areas for children, where they can play without having to cross Danforth to Withrow Park (or other parks). Examples: Carlaw Parkette play area, Logan Parkette chalkboard. More frequent cleaning - they have become filthy areas - and more support for the homeless who congregate in the parkettes at night, leaving piles of garbage.	n/a
252	Dec 04 2020 10:32 PM	Community food plots	n/a
	Dec 04 2020 09:53 PM	New buildings should be set back to provide for seating water fountains,etc	n/a
	Dec 04 2020 09:20 PM	Public washrooms in the parks	n/a
255	Dec 04 2020 08:37 PM	public toilets	n/a
256	Dec 04 2020 08:30 PM	More green bins	n/a
257	Dec 04 2020 08:27 PM	Keep seating in these parkettes.	n/a
258	Dec 04 2020 08:19 PM	More off leash dog areas	n/a
259	Dec 04 2020 08:03 PM	More opportunity to allow rainfall soil infiltration thereby contributing to the overall City storm water management strategy/plan.	n/a
260	Dec 04 2020 07:51 PM	more seating (fountains less important)	n/a
261	Dec 04 2020 07:34 PM	Small intimate garden spaces would be ideal like we see in New York. They provide refuge.	n/a
262	Dec 04 2020 07:28 PM	night time lighting	n/a
263	Dec 04 2020 07:25 PM	Dog parks	n/a
264	Dec 04 2020 07:16 PM	More parking close to the parks so that people not from the area can come and enjoy them	n/a
265	Dec 04 2020 07:08 PM	All season use and public washrooms.	n/a
266	Dec 04 2020 06:53 PM	Use understated design, and natural materials.	n/a
267	Dec 04 2020 06:44 PM	More dog friendly spaces	n/a
268	Dec 04 2020 12:59 PM	Stay away from defensive architecture - encourage people to linger and be comfortable on seating	n/a

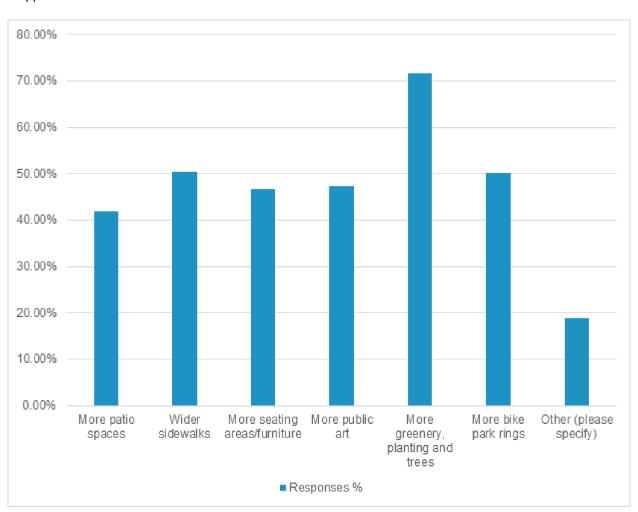
Respondents	Response Date	Other (please specify)	Tags
		The "Alexander the Great Parkette" (as shown in a picture	
	D 04.0000	in this survey) has a very intimate and charming character.	
000	Dec 04 2020	Replicating this across the neighbourhood would be	
269	11:07 AM Dec 04 2020	amazing!	n/a
270	07:54 AM	Play equipment for kids, clear signage for dogs	n/a
	Dec 03 2020	Parks and benches in the Broadview area are being used	
271	10:32 PM	by homeless.	n/a
070	Dec 03 2020	Interactive- play or exercise structures. Most green spaces	1
2/2	09:32 PM Dec 03 2020	are south of Danforth, so incorporate some on north side.	n/a
273	08:01 PM	support ecosystem by adding native plants	n/a
270	Dec 03 2020	support coosystem by adding native plants	TI/G
274	07:08 PM	More street light. Shadowy areas don't attract people	n/a
	Dec 03 2020	Love the ping pong tables and exercise stations - great	
275	06:32 PM	way for people to stay active in a cost free way.	n/a
	D 00 0000	NAVID at the largest and the second at the s	
276	Dec 03 2020 05:08 PM	What is heritage interpretation?? Why do you use so many made up buzzwords and concepts to hide your motivations?	n/o
210	Dec 03 2020	cycling infrastructure to get to green spaces and lock up	II/a
277	01:42 PM	bikes there	n/a
	Dec 03 2020		
278	01:33 PM	Micro parks at infill/lanes	n/a
	Dec 03 2020	Perfect example of how survey is tilted here. I support	
279	01:19 PM	more benches but not more fountains so how to answer.	n/a
280	Dec 03 2020 01:03 PM	Convert parking lots into parks and urban farms!	n/a
200	Dec 03 2020	Convert parking lots into parks and dibarrianns:	II/a
281	12:46 PM	Planting for bees and butterflies. More bathrooms.	n/a
	Dec 03 2020		
282	11:34 AM	More dog parks and designated off-leash areas	n/a
		Consider a network of parks and parkettes. The area	
	Dec 03 2020	around Geary/Dufferin/Davenport is a great example of this. Little pocket green spaces, but connected by	
283	10:16 AM	wayfinding and paths.	n/a
200	Dec 03 2020		, 🔾
284	10:12 AM	Indigenous heritage information	n/a
	Dec 03 2020		
285	09:55 AM	mid-block cut through - but then lane needs to be develoed.	n/a
200	Dec 03 2020	Please do not oversign or clutter green spaces as they	n/c
286	12:09 AM Dec 02 2020	would just lose their reason for being.	n/a
287	08:40 PM	high quality useable space is better than lots of space	n/a
201	Dec 02 2020	5   1 mm.y === ==============================	
288	06:56 PM	lighting and safety	n/a

Respondents	Response Date	Other (please specify)	Tags
		Concrete or stone "enhancements" do not a park or greenspace make. We need parks with space to throw a ball or put in benches or a swing set. No dogs should be	
289	Dec 02 2020 03:30 PM	allowed in these spaces or if there are dogs it is not a park, it is a dog run.	n/a
290	Dec 02 2020 02:24 PM	Get rid of car-centric public parking.	n/a
291	Dec 02 2020 01:24 PM	Creative structures for children; public washrooms?	n/a
292	Dec 02 2020 11:13 AM	more public toilets - year round	n/a
293	Dec 02 2020 10:22 AM	There should be more public rooftop gardens !!! Green at the rooftop level, not just street level.	n/a
294	Dec 02 2020 10:17 AM	Public washrooms. During COVID the lack of public washrooms in this city has really constrained mobility.	n/a
295	Dec 01 2020 11:03 PM	love the patio bump outs - they should be brought back every year - ditto for the planters	n/a
296	Dec 01 2020 09:43 PM	More trails along don valley east side and better maintenance and wayfinding on those that exist.	n/a
297	Dec 01 2020 08:42 PM	reduce landscaped grass, include local, low maintenance vegetation, rewilding as much as possible	n/a
298	Dec 01 2020 08:36 PM	reduced footprint of new developments so can have set backs and green space	n/a
299	Dec 01 2020 06:33 PM	You have to allow more specific areas for dog areas. The Logan Greenspace is a dog bathroom and is not appropriate for kids to play in anymore.	n/a
300	Dec 01 2020 06:22 PM	leave it alone	n/a



## Q 46.Is there anything else we should consider to improve the existing streetscape?

Answered 1798 Skipped 729



Answer Choices	Responses %	Responses #
More patio spaces	41.82%	752
Wider sidewalks	50.33%	905
More seating areas/furniture	46.66%	839
More public art	47.27%	850
More greenery, planting and trees	71.69%	1289
More bike park rings	50.11%	901
Other (please specify)	18.91%	340

Respondents	Response Date	Other (please specify)	Tags
		The patios should be made a permanent	
		feature of the street, requiring parklet	
1	Jan 25 2021 12:15 AM	structures or sidewalk extensions.	n/a
2	Jan 24 2021 11:44 AM	public washrooms	n/a
3	Jan 23 2021 11:46 AM	Less parking, and raised cycle tracks.	n/a
4	Jan 22 2021 09:51 PM	Less automobile parking	n/a
5	Jan 22 2021 09:14 PM	More mid and high rise around transit	n/a
		See some of my previous comments. No more curbside patios please, what an eyesore. I feel like I am walking though someones	
	Jan 22 2021 06:13 PM	dining room, does not feel like a public space.	n/a
	Jan 22 2021 05:02 PM	Somewhere to sit that isn't a restaurant	n/a
8	Jan 22 2021 10:59 AM	Aesthetically pleasing Overbridge	n/a
		The barriers at intersections are HORRIBLE and need to be removed. They completely obstruct the flow of traffic - I find that to be the case as a cyclist (I commute to work) and drivers in large vehicles like a truck have to drive into the path of oncoming traffic in order	
9	Jan 22 2021 06:44 AM	to make a right turn - very dangerous.	n/a
10	Jan 22 2021 01:03 AM	Caution for where the sidewalk gets too narrow between patios and tree planters, or green grocers and bike racks (e.g. NW corner of Danforth & Logan).	n/a
44	Jan 21 2021 04:52 PM	Don't exaggerate the 'artistic curb extensions, especially don't put those posts near the edges around the corner because they block cars from turning right to merge into traffic! WORST one is at Barrington Ave/Danforthalways a backlog of traffic and it's very hard to pull out to turn right on Danforth because of that post at the back of	n/a
	Jan 21 2021 04.32 PW	uic ait aica:	11/a

Respondents	Response Date	Other (please specify)	Tags
	Law 04 0004 00 40 DM	If the curbside patios are to continue, and even with the regular patios, the sidewalks definitely need to be widened. This is because patios, as wonderful as they are, take away A LOT of space from the sidewalks. This was kind of manageable during regular times, but now with Covid and health protocols around physical distancing, the patios (again, I do support them in general), make it VERY difficult to distance in some areas. Please have a look at this. If an opportunity to widen sidewalks exists, without giving that extra space to patios, then that would be really great! We need places to walk safely! Also, I loved the addition of curbside benches this summer. Was lovely to have a place to sit	
	Jan 21 2021 03:13 PM	3 , , 3	n/a
	Jan 20 2021 04:28 PM Jan 20 2021 02:59 PM	Beautiful, old fashioned streetlamps. Bulb outs at intersections and other pedetrian crossings. More pedestrian crossings at "T" and offset intersections.	n/a n/a
15	Jan 20 2021 01:39 PM	more garbage cans, public washrooms	n/a
16	Jan 20 2021 07:49 AM	make this a place people want to linger. That means slowing things down so we can enjoy the public space.	n/a
17	Jan 19 2021 09:23 PM		n/a
18	Jan 19 2021 05:58 PM	Make bump-out permanent at side streets and convert boulevard parking where applicable to parklets.	n/a
10	Jan 18 2021 07:35 PM	Not punishing people who drive that rely on this avenue.	n/a
	Jan 18 2021 06:06 PM	It is hard to be seen on foot and by bike by turning traffic. Caution must be exercised as	n/a
21	Jan 18 2021 05:14 PM	Remove the bike lanes on the side street some one is going to get hurt bad.	n/a
	Jan 18 2021 10:16 AM		n/a
	Jan 17 2021 11:26 PM	More attractive lighting, consisted and complete street signage; more public art that isn't just painting a mailbox; more historical information; accessibility considerations like ramps to stores and sidewalks without obstacles such as trees right in the middle; less weeds coming up through the pavement (could hot water be used for example instead of chemicals);	n/a

Respondents		Response D	ate	Other (please specify)	Tags
_	24	<u> </u>		Remove them	n/a
				less graffiti, because that's what it is. Ugly and makes the area look like a ghetto. Nicely	
		Jan 17 2021		done, Toronto.	n/a
		Jan 16 2021		U 1	n/a
	27	Jan 16 2021	07:55 PM	less clutter, more space	n/a
		Jan 16 2021		more traffic lights and stop signs to make it safer for pedestrians	n/a
	29	Jan 16 2021	07:25 AM	Toilets	n/a
	30	Jan 15 2021	01:32 PM	Physical infrastructure. In the second last image, the curb is extended by painting the roadway. It would be more effective, and safer if the curb was physically extended instead of using paint	n/a
	31	Jan 15 2021	08:35 AM	The art work looks "last minute", I encourage you to engage the local community and have them participate and contribute to the installations	n/a
	32	Jan 14 2021	05:22 PM	i'm fine w plants if they are not in the way on sidewalk space, eg hanging from lamps but to also consider sustainable materials where possible, supporting local shops to provide, etc	n/a
	33	Jan 14 2021	05:13 PM	Public bathrooms.	n/a
	34	Jan 13 2021	01:08 PM	I appreciate the conundrum of providing wider sidewalks AND patios in this area!	n/a
	35	Jan 13 2021	10:16 AM	contests to encourage merchants to make their stores more attractive	n/a
		Jan 13 2021			n/a
	37	Jan 13 2021	05:05 AM	parking availability	n/a
	38	Jan 12 2021	04:36 PM	Higher density and floor height feature developments can bring in onto their sites all above amenities and more as a trade off.	n/a
	39	Jan 12 2021	12:29 PM	small or no patios, these spaces should be part of the existing store and not exapnd into the public spaces	n/a
	40	Jan 12 2021	12:00 PM	Allow art to grow. Leave space for it.	n/a
				No more.condos	n/a

Respondents	Response Date	Other (please specify)	Tags
		Public washrooms. All-year programming. I think eventually, years down the road, Danforth should resemble a woonerf (a quiet street where pedestrians have a right of way). The street is far from that now because there's a big traffic demand. But I think Danforth has a potential to be a woonerf because of its foot traffic, access to transit, bike lanes, art/patios and walkable amenities. I really like the bike lanes that have been added but I think it has made it harder for pedestrians to cross. There should be more pedestrian crosswalks on the	
	Jan 12 2021 10:34 AM	street.  Bike park rings shouldn't be placed in the way	n/a
	Jan 12 2021 10:06 AM Jan 12 2021 10:00 AM	of pedestrians, but we need more.  More temporary event areas. Easier permitting for events and outdoor activities.	n/a n/a
45	Jan 11 2021 10:20 PM	You may have to pedestrianize the whole area	n/a
46	Jan 11 2021 10:08 PM	Less traffic on the road it is so congested.	n/a
	Jan 11 2021 09:49 PM Jan 11 2021 09:26 PM	"Dog stops" (poles/hooks) where we can tether dogs near a store if we pop in for quick shopping/pick-up.  Water fountains	n/a n/a
	Jan 11 2021 08:52 PM	Ensure accessibility guidelines are followed. In the first example image (with Demetre in background), the sidewalk is inaccessible for a wheelchair user. These interventions should not make it so that disabled people literally cannot move around!	n/a
	Jan 11 2021 08:44 PM	, ,	n/a
	Jan 11 2021 08:32 PM	More accessible parking	n/a
	Jan 11 2021 08:29 PM Jan 11 2021 08:17 PM	Street performance space Garbage and Trash removal	n/a n/a
	Jan 11 2021 08:01 PM		n/a
	Jan 11 2021 07:42 PM	Conceal manhole covers with paint. God they	n/a
56	Jan 11 2021 07:41 PM	All good but must be able to see when trying to turn off the danforth and crossing the bike lane very hard to see bikes	n/a
57	Jan 11 2021 07:38 PM	Public art should include more sculpture - especially whimsical representations.	n/a

Respondents	Response Date	Other (please specify)	Tags
		signs, road markings or lights for bikes if	
		dedicated lanes stay. Additionally, if keeping	
		the bike lanes consider narrowing them to	
		allow more space for cars to open doors when	
		parallel parked along the Danforth and\or	
		increase sidewalk and patio space, which	
		would increase safety and increase	
		accessibility and opportunity for defining the	
		Danforth area characteristics as a destination,	
58	Jan 11 2021 07:00 PM	not a throughway	n/a
		lighting options For safe interactions with	
59	Jan 11 2021 05:24 PM	bikes, pedestrian, cars	n/a
60	Jan 11 2021 03:46 PM	less clutter, more consistency of design	n/a
61	Jan 11 2021 12:11 PM	Limit parking	n/a
		Bike racks that are not in the way - similar to	
		the new design, lose the rings in traffic areas.	
		Lose the ugly Danforth Greek logo planter	
62	Jan 10 2021 04:51 PM	boxes be consistent with the design	n/a
		Safer enclosures for bike parking are needed.	
		Need to protect whole bike. Parts of bikes	
		stolen. Cannot leave a bike on Danforth	
63	Jan 10 2021 01:26 PM	currently.	n/a
		Love 'surprise' green space. No signage	
		needed. With COVID we walk the	
		neighbourhood more often. Enjoy discovering	
		'green pockets' with mini-trails (ie. there's one	
64	Jan 10 2021 01:20 PM	near a dog park SW of East Lynn park)	n/a
		In Montreal the restaurants build wooden	
		patios on the street so the level of the patio	
		floor is the same as the sidewalk. The wooden	
		structure also allow the addition of railings.	
		This should be encouraged or at least not	
65	Jan 10 2021 11:53 AM	restricted.	n/a
		Stop filling our city up with horrible condos.	
		Ban dollar stores. Don't let decades old	
		businesses die out. Protect the trees and	
66	Jan 10 2021 09:21 AM	ravines.	n/a
		Keeping the roads and streets broader for	
67	Jan 09 2021 11:25 PM	easier driving & to avoid accidents	n/a
		you must get rid of those poles at crossing	
68	Jan 09 2021 09:03 PM	intersections, they are such a hazard!	n/a
69	Jan 09 2021 08:13 PM		n/a
		remove astral advertisements blocking	
70	Jan 09 2021 07:43 PM		n/a

Respondents	Response Date	Other (please specify)	Tags
		Fruit markets are taking up 3/4 of sidewalk	- 5
		how about actually having them push back	
		their stands so that we do t have to go into the	
	Jan 09 2021 05:28 PM	bike lanes to get around their stands??	n/a
	Jan 09 2021 04:59 PM	More parking for cars	n/a
	Jan 09 2021 04:37 PM	no cars!	n/a
74	Jan 09 2021 12:34 PM	More park spaces. More greenery.	n/a
		More public art on the street. Paint the entire	,
75	Jan 09 2021 09:07 AM	·	n/a
76	lam 00 2024 04:20 AM	restructuring of bike lanes, no traffic lanes for	2/2
76	Jan 09 2021 04:30 AM	1 0	n/a
77	Jan 08 2021 11:28 PM	Statues, sculptures, beautiful buildings, not just glass buildingd	n/a
		The painted curbs on the street don't make	
		sensethe separates also don't make sense	
78	Jan 08 2021 06:20 PM	·	n/a
		How do you do this when the existing distance	
		between buildings across the street cannot	
79	Jan 08 2021 10:53 AM	grow?	n/a
80	Jan 08 2021 10:39 AM	Do we need so much parking?	n/a
		need to be sure pedestrians can move around	
	Jan 08 2021 09:19 AM	safely and with physical distancing	n/a
82	Jan 07 2021 05:46 PM	Please. None of the above	n/a
		Too much "art" on roads, bins & boxes means	
83	Jan 07 2021 05:22 PM	visual clutterkeep it simple	n/a
8.4	Jan 07 2021 12:09 PM	Consider how to straighten bike lanes and ensure that cars and bicycles can flow together, especially at residential intersections. The Danforth was busy enough but now with added bike lanes, more patios, parking not at the curb and a single lane of car traffic, the "busyness" of the street has increased dramatically. With this increase comes increased safety concerns for all.	n/a
	Jan 06 2021 06:50 PM	,	n/a
	Jan 06 2021 12:48 PM	It is fine. We just need to get more people to come to Danforth and parking is certainly a	n/a
	Jan 06 2021 01:32 AM	smaller side walks to enable going back to two	n/a
88	Jan 06 2021 12:38 AM		n/a
89	Jan 05 2021 09:06 PM	loved the paintings on the street around the bike lanes	n/a

Respondents	Response D	ate	Other (please specify)	Tags
90			Summer 2020 -I loved it all! more please!	n/a
91	Jan 05 2021	06:06 PM	You call that eyesore in the pic above 'art'? That should be illegal	n/a
92	Jan 05 2021	05:42 PM	would be great to have better care for existing trees to create shade	n/a
			Stop building hostile furniture that builds an arm into the middle of a bench they do not help me as a disabled person, they prevent anyone from assisting me because they	
93	Jan 05 2021	03:29 PM	cannot get beside me. Signs that bikers have to obey regarding	n/a
94	Jan 05 2021	02:19 PM	speed crossing side streets etc  More attractive parks in the Character area B -	n/a
95	Jan 05 2021	01:24 PM	the park at Coxwell has nothing in it. It's not very welcoming.	n/a
0.6	Jan 05 2021	12·51 DN	smoother flow of bike lane around cafe spaces. Less cafe spaces in street. Review of use of cafe space. some restaurants didn't seem to use their designated space.	n/a
90	Jan 05 2021	12.51 PW	Less Astroturf. I am ambivalent regarding those huge black planters. Better public waste	П/а
97	Jan 05 2021	11:15 AM		n/a
98	Jan 05 2021	10:05 AM	More square corners at intersections. They slow traffic.	n/a
99	Jan 05 2021	08:58 AM	i i	n/a
100	Jan 05 2021	08:18 AM	Enhance street-level design (e.g., bricks instead of concrete sidewalks)	n/a
			Even MORE bike parking rings!	n/a
			there is never enough bike parking!	n/a
	Jan 04 2021		make more use of vines which are easier to	n/a
	Jan 04 2021 Jan 04 2021		grow than trees and similar greening properties Public bathrooms	n/a n/a
			I have seen patios extended out the front of the restaurant and sidewalks extended out into the road. I think walking through the middle of a restaurant as you go down the street is	
106	Jan 04 2021	09:44 PM	stupid dangerous in a time of COVID-19 Remove onstreet parking and replace with	n/a
107	Jan 04 2021	09:34 PM	green p lots as appropriate.  Wider sidewalks to accommodate patios as	n/a
108	Jan 04 2021	08:28 PM	·	n/a
			Don't add much more - it would be too 'busy'	n/a

Respondents	Response Date	Other (please specify)	Tags
	1 <del>-</del>	Dedicated bike lanes! These were great!	n/a
	Jan 04 2021 07:29 PM	Electric charging stations	n/a
		There might need to be attention to "pinch points" such as the produce stores near Logan and some restaurants who leave their patio enclosures up after patio season is over, narrowing the sidewalk (especially true during	
112	Jan 04 2021 06:14 PM	Covid).	n/a
113	Jan 04 2021 06:10 PM	Make sure to not inhibit traffic flow	n/a
114	Jan 04 2021 06:07 PM	Put some of the cars underground.	n/a
115	Jan 04 2021 05:55 PM	, , , , , , , , , , , , , , , , , , ,	n/a
		Get rid of bike lanes - more accidents	,
116	Jan 04 2021 05:50 PM	happening then before	n/a
447	Jan 04 2021 05:44 PM	More signage for drivers and cyclists - many of us are confused with the new colour schemes	n/a
			n/a
110	Jan 04 2021 05.42 PW	Less high rise buildings	II/a
119	Jan 04 2021 05:42 PM	Definitely more bike rings please and thank you.	n/a
120	Jan 04 2021 05:37 PM	Planting trees while a nice idea, do it in a manner so they don't die every few years and need replacing. Also ENFORCE THE IDLING LAW ON THE DANFORTH PLEASE.	n/a
121	Jan 04 2021 05:37 PM	It was a nightmare to travel or turn on or off streets off the danforth	n/a
	Jan 04 2021 05:36 PM	Consider public art that also creates shade seating (done very successfully in Barcelona).  Just making sure that EVERYONE cyclist, drivers, pedestrians can use the space as	n/a
123	Jan 04 2021 05:25 PM	easily as possible.	n/a
		Take out those streetscape elements. It is too distracting to businesses. Can you not just go for a stroll and look in the shop windows? I agree with putting that stuff on mail boxes to stop graffiti but do you have any designs that are more Canadian? Like Indigenous or Greek	
124	Jan 04 2021 05:14 PM	art ?	n/a
125	Jan 04 2021 04:57 PM	Artistically painted crosswalks as opposed to the standard lines.	n/a
126	Jan 04 2021 04:47 PM	So much of what was done during the summer was confusing to pedestrians and drivers.	n/a

Respondents	Response Date	Other (please specify)	Tags
		Use the existing model of bike lock rings. Bike	
		lockup design around Bloor - Bay should not	
127	Jan 04 2021 04:41 PM	be used	n/a
128	Jan 04 2021 04:35 PM	public water fountains	n/a
		Bathroom access; improved safety via	
129	Jan 04 2021 04:31 PM	permanently divided bike lanes	n/a
130	Jan 04 2021 04:23 PM		n/a
		More parking to support local businesses,	
	Jan 04 2021 04:18 PM	especially from 905 visitors	n/a
	Jan 04 2021 04:17 PM	toilets.	n/a
	Jan 04 2021 04:09 PM	More traffic lanes	n/a
134	Jan 04 2021 03:48 PM	Please stop this madness.	n/a
		Reduce/limit traffic; occasional or permanent	
135	Jan 04 2021 12:30 PM	pedestrianisation	n/a
		definitely more benches. There are not	
		enough public spots to sit. Important for	,
136	Jan 04 2021 11:57 AM	seniors!	n/a
		Better positioning of items in the streetscape.	
		In the image above, the box isn't aligned with	
		the lightpost - making the pedestrain walk zig-	
		zaggy. Also consider allowing non-store	
127	Jan 04 2021 11:21 AM	vendors, e.g. carts or tables, like NYC, selling	n/a
137	Jan 04 2021 11.21 AW	there is way too much visual noise on the	II/a
138	Jan 04 2021 10:58 AM	Danforth.	n/a
130	Jan 04 2021 10.30 AW	More CURBS to separate cars from bikes.	II/a
		There are many places where there are no	
		curbs (mostly around bus stops). keep the	
		stopped bus in the live car traffic lane. A bus	
		comes by very infrequently, but a motor	
		vehicle which is NOT a bus will park in the	
		bike lane all the time. CURBS CURBS	
139	Jan 04 2021 10:52 AM	CURBS - everywhere!!	n/a
		More bike parking could be in the green lots	
		behind the Danforth - again by incorporating	
140	Jan 04 2021 08:26 AM		n/a
		REMOVED THE CLUTTER AND SPEED UP	
141	Jan 03 2021 11:10 PM		n/a
		Consider putting two ways cycling lanes in one	
		side of the street to allow cyclists passing	
		each other or make room when people step	
142	Jan 03 2021 09:54 PM		n/a
4.10	I 00 0004 00 44 514	Please resign John Tory. You are corrupted.	/
143	Jan 03 2021 09:44 PM	We don't want you here	n/a
4.1.	lon 00 0004 00:44 DM	More public seating and benches. Not	m/-
	Jan 03 2021 09:44 PM	( ) ( )	n/a
145	Jan 03 2021 09:30 PM	Love the painted boxes and roadways!	n/a

Respondents	Response Date	Other (please specify)	Tags
		Please go farther: more permanent, higher	
146	Jan 03 2021 09:24 PM	quality improvements	n/a
		please do not remove bike share stations, they	
147	Jan 03 2021 08:52 PM	are useful	n/a
		The street is NOT for seating. It is for cars.	
		This nonsense needs to be removed. You are	
148	Jan 03 2021 08:26 PM	using our tax dollars to keep us off the roads.	n/a
		What worked in a pandemic with many people	
		not commuting will not work after. There are	
		already too many delays for firetrucks, police	
	Jan 03 2021 08:18 PM	cats and ambulances as it is.	n/a
	Jan 03 2021 08:13 PM		n/a
	Jan 03 2021 08:03 PM Jan 03 2021 07:50 PM	Removing it would help improve it	n/a n/a
152	Jan 03 2021 07.30 PM	public toilets!  Normally I would say definitely more Bike park	11/4
		rings, but honestly there are already so many	
		along the Danforth. Doesn't seem to be an	
153	Jan 03 2021 04:46 PM	issue lol.	n/a
		More bike parking options that don't	
		necessarily have to be ON the danforth.	
		perhaps utilize the parkettes and have bike	
		parking stations there (and ensuring there's	
154	Jan 03 2021 11:07 AM	signeage so people know where to park their bikes)	n/a
104	Jan 03 2021 11.07 AW	Need quality/design street furniture (garbage	II/a
		bins usually broken, information kiosks	
155	Jan 03 2021 10:46 AM	unnecessary, planters become ashtrays).	n/a
		get the tables and planters and paint off the	
		roads. Everything you do is worse. Get the	
		tables off the road. Stop putting knee high	
		planters where drivers are trying to navigate	
		and keep everyone alive. Get the tables off the road. oh and one other thing, get the	
156	Jan 03 2021 10:20 AM		n/a
		Bike lockers at subway stations and heavy	
157	Jan 02 2021 11:54 PM	traffic areas	n/a
		The streetscape is great - just consider where	
	Jan 02 2021 10:56 PM	there are pedestrian bottlenecks.	n/a
	Jan 02 2021 10:13 PM	More space for cars	n/a
160	Jan 02 2021 10:03 PM		n/a
161	Jan 02 2021 09:14 PM	Allocated handicapped and eldery crossing across bike paths to cabs and ubers	n/a
101	0411 02 2021 03.14 F W	More car lanes and again get rid of the very	11/4
162	Jan 02 2021 08:45 PM	unsafe bike lanes	n/a
		I	

Hire enough people to deal with folks who park illegally. Enforce it, make money.  More Bike Share stations. With the one at Chester station gone, there is little between In/a  164 Jan 02 2021 07:55 PM Broadview and Pape Less clutter in sidewalks so there's room to actually walk  166 Jan 02 2021 07:55 PM Off leash parks for dogs where possible.  There us so much in the sidewalk that it makes it undesirable to visit Danforth. During the summer I found myself walking on the street to maintain safe distances. In effect I was walking on the street to maintain safe distances. In effect I was walking on the street to maintain safe distances. In effect I was walking on the street to maintain safe distances. In effect I was walking on the street to maintain safe distances. In effect I was walking on the street to maintain safe distances. In effect I was walking on the street to maintain safe distances. In effect I was walking on the street to maintain safe distances. In effect I was walking on the street to maintain safe distances. In effect I was walking on the street to maintain safe distances. In effect I was walking on the street to maintain safe distances. In effect I was walking on the street to maintain safe distances. In effect I was walking on the street to maintain safe distances. In effect I was walking on the street to maintain safe distances. In effect I was walking on the street to the store was making on the street to maintain safe distances. In effect I was walking on the street to the coars. There just seems to enough the parking.  172 Jan 02 2021 10:50 PM  Remember this is Canada. While the city govt seems to enjoy wasting taxpayer money, please consider how these will hold up for the rest of the freezing months.  175 Jan 01 2021 07:22 PM  176 Jan 01 2021 11:58 AM  Remember this is Canada. While the city govt seems to enjoy wasting taxpayer money, please consider how these will hold up for the rest of the freezing months.  177 Dec 31 2020 03:37 PM  178 Dec 31 2020 03:37 PM  More parks the safe that th	Respondents	Response Date	Other (please specify)	Tags
park illegally. Enforce it, make money. More Bike Share stations. With the one at Chester station gone, there is little between at Chester station gone, there is little between broadview and Pape Less clutter in sidewalks so there's room to actually walk off leash parks for dogs where possible.  There us so much in the sidewalk that it makes it undesirable to visit Danforth. During the summer I found myself walking on the street to maintain safe distances. In effect I was walking on the street, and of course there should be a lane for cars. There just seems to be too much on Danforth Ave making it chaotic n/a 168 Jan 02 2021 04:22 PM Easier to use bike parking.  More park spaces n/a More park spaces n/a 171 Jan 02 2021 12:50 PM Remove this waste of tax payers money Less parking because it adds to congestion! Green P's around Greek Town are more effective n/a No bike lanes n/a 173 Jan 02 2021 08:41 AM More roadway and parking n/a Remember this is Canada. While the city govt seems to enjoy wasting taxpayer money, please consider how these will hold up for the rest of the freezing months.  175 Jan 01 2021 07:22 PM Teke out bike areas The Robertson Parkette is currently severely underutilized. Look at options for improving the space, or converting it to some other purpose, such as mid-rise development (including the parking lot next to it).  178 Dec 31 2020 03:39 PM manage empty storefronts.  Keep needs of cars in mind as well. I don't see this mention in any of your considerations.  Seems like a serious bias. Permanent curbs, turning radius to slow cars down n/a Any of the above where the demand justifies same pitch elements make it challenging for				· ugo
More Bike Share stations. With the one at Chester station gone, there is little between Broadview and Pape Less clutter in sidewalks so there's room to actually walk 166 Jan 02 2021 07:55 PM Offleash parks for dogs where possible.  There us so much in the sidewalk that it makes it undesirable to visit Danforth. During the summer I found myself walking on the street to maintain safe distances. In effect I was walking on the street, and of course there should be a lane for cars. There just seems to be too much on Danforth Ave making it chaotic n/a 169 Jan 02 2021 07:45 PM Easier to use bike parking.  167 Jan 02 2021 02:28 PM Easier to use bike parking.  168 Jan 02 2021 12:50 PM Remove this waste of tax payers money n/a Less parking because it adds to congestion! Green P's around Greek Town are more effective not encourage.  172 Jan 02 2021 10:52 AM No bike lanes n/a More roadway and parking n/a n/a Remember this is Canada. While the city govt seems to enjoy wasting taxpayer money, please consider how these will hold up for the rest of the freezing months.  175 Jan 01 2021 11:58 AM Less bike areas n/a The Robertson Parkette is currently severely underutilized. Look at options for improving the space, or converting it to some other purpose, such as mid-rise development (including the parking lot next to it).  178 Dec 31 2020 03:37 PM Manage empty storefronts.  Keep needs of cars in mind as well. I don't see this mention in any of your considerations.  179 Dec 30 2020 08:06 PM Seems like a serious bias.  Permanent curbs, turning radius to slow cars on/a Any of the above where the demand justifies same pinch points on sidewalk where infrastructure, patio elements make it challenging for	163	Jan 02 2021 08:20 PM		n/a
164 Jan 02 2021 08:17 PM Less clutter in sidewalks so there's room to account to a less clutter in sidewalks so there's room to account to a less clutter in sidewalks so there's room to account to a less clutter in sidewalks so there's room to account to a less clutter in sidewalks so there's room to account to accoun				
164 Jan 02 2021 08:17 PM Less clutter in sidewalks so there's room to account to a less clutter in sidewalks so there's room to account to a less clutter in sidewalks so there's room to account to a less clutter in sidewalks so there's room to account to a less clutter in sidewalks so there's room to account to accoun			Chester station gone, there is little between	
Less clutter in sidewalks so there's room to actually walk  166 Jan 02 2021 07:55 PM  Off leash parks for dogs where possible.  There us so much in the sidewalk that it makes it undesirable to visit Danforth. During the summer I found myself walking on the street to maintain safe distances. In effect I was walking on the street, and of course there should be a lane for cars. There just seems to be too much on Danforth Ave making it chaotic. In/a  167 Jan 02 2021 04:22 PM  168 Jan 02 2021 04:22 PM  169 Jan 02 2021 12:50 PM  170 Jan 02 2021 12:50 PM  Remove this waste of tax payers money.  Less parking because it adds to congestion!  Green P's around Greek Town are more offective.  172 Jan 02 2021 10:30 AM  No bike lanes  No are member this is Canada. While the city govt seems to enjoy wasting taxpayer money, please consider how these will hold up for the rest of the freezing months.  175 Jan 01 2021 07:22 PM  176 Jan 01 2021 07:22 PM  177 Dec 31 2020 03:37 PM  (including the parking lot next to it).  178 Dec 30 2020 08:06 PM  Remember this is cars in mind as well. I don't see this mention in any of your considerations.  Seems like a serious bias.  Permanent curbs, turning radius to slow cars down  Any of the above where the demand justifies same  Pinch points on sidewalk where infrastructure, patio elements make it challenging for	164	Jan 02 2021 08:17 PM	_	n/a
There us so much in the sidewalk that it makes it undesirable to visit Danforth. During the summer I found myself walking on the street to maintain safe distances. In effect I was walking on the street to maintain safe distances. In effect I was walking on the street to maintain safe distances. In effect I was walking on the street to maintain safe distances. In effect I was walking on the street, and of course there should be a lane for cars. There just seems to be too much on Danforth Ave making it chaotic n/a Easier to use bike parking. N/a 169 Jan 02 2021 02:28 PM Take out bike lanes n/a Remove this waste of tax payers money n/a Less parking because it adds to congestion! Green P's around Greek Town are more effective n/a 173 Jan 02 2021 10:52 AM No bike lanes No la Remember this is Canada. While the city govt seems to enjoy wasting taxpayer money, please consider how these will hold up for the rest of the freezing months. Less bike areas The Robertson Parkette is currently severely underutilized. Look at options for improving the space, or converting it to some other purpose, such as mid-rise development (including the parking lot next to it). N/a manage empty storefronts. Keep needs of cars in mind as well. I don't see this mention in any of your considerations. N/a Permanent curbs, turning radius to slow cars down Any of the above where the demand justifies same n/a Pinch points on sidewalk where infrastructure, patio elements make it challenging for			·	
There us so much in the sidewalk that it makes it undesirable to visit Danforth. During the summer I found myself walking on the street to maintain safe distances. In effect I was walking on the street to maintain safe distances. In effect I was walking on the street, and of course there should be a lane for cars. There just seems to be too much on Danforth Ave making it chaotic n/a 169 Jan 02 2021 03:13 PM bore park spaces n/a 170 Jan 02 2021 12:50 PM Take out bike lanes n/a 171 Jan 02 2021 12:50 PM Remove this waste of tax payers money Less parking because it adds to congestion! Green P's around Greek Town are more effective n/a 173 Jan 02 2021 10:30 AM No bike lanes n/a 174 Jan 02 2021 10:30 AM No bike lanes n/a 174 Jan 02 2021 10:30 AM No bike lanes n/a 175 Jan 01 2021 07:22 PM Remove this is Canada. While the city govt seems to enjoy wasting taxpayer money, please consider how these will hold up for the rest of the freezing months. n/a 176 Jan 01 2021 11:58 AM Less bike areas 176 Robertson Parkette is currently severely underutilized. Look at options for improving the space, or converting it to some other purpose, such as mid-rise development (including the parking lot next to it). n/a 178 Dec 31 2020 03:37 PM manage empty storefronts. Keep needs of cars in mind as well. I don't see this mention in any of your considerations. 179 Dec 30 2020 08:06 PM Seems like a serious bias. n/a 2020 07:03 PM down n/a 2020 07:03 PM do	165	Jan 02 2021 07:55 PM	actually walk	n/a
There us so much in the sidewalk that it makes it undesirable to visit Danforth. During the summer I found myself walking on the street to maintain safe distances. In effect I was walking on the street, and of course there should be a lane for cars. There just seems to be too much on Danforth Ave making it chaotic n/a 168 Jan 02 2021 03:13 PM Easier to use bike parking. n/a 170 Jan 02 2021 02:28 PM Take out bike lanes n/a 171 Jan 02 2021 12:50 PM Remove this waste of tax payers money less parking because it adds to congestion! Green P's around Greek Town are more effective n/a 173 Jan 02 2021 10:52 AM No bike lanes n/a 174 Jan 02 2021 10:30 AM No bike lanes n/a 174 Jan 02 2021 10:30 AM No bike lanes n/a 174 Jan 02 2021 08:41 AM More roadway and parking n/a Remember this is Canada. While the city govt seems to enjoy wasting taxpayer money, please consider how these will hold up for the rest of the freezing months. n/a 176 Jan 01 2021 11:58 AM Less bike areas The Robertson Parkette is currently severely underutilized. Look at options for improving the space, or converting it to some other purpose, such as mid-rise development (including the parking lot next to it). n/a 178 Dec 31 2020 03:37 PM manage empty storefronts. Keep needs of cars in mind as well. I don't see this mention in any of your considerations. n/a Permanent curbs, turning radius to slow cars down Any of the above where the demand justifies same n/a Pinch points on sidewalk where infrastructure, patio elements make it challenging for	166	Jan 02 2021 07:51 PM	,	n/a
makes it undesirable to visit Danforth. During the summer I found myself walking on the street to maintain safe distances. In effect I was walking on the street, and of course there should be a lane for cars. There just seems to be too much on Danforth Ave making it chaotic n/a 168 Jan 02 2021 04:22 PM Easier to use bike parking.  170 Jan 02 2021 02:28 PM Take out bike lanes n/a 171 Jan 02 2021 12:50 PM Remove this waste of tax payers money n/a Less parking because it adds to congestion! Green P's around Greek Town are more effective n/a 173 Jan 02 2021 10:52 AM More roadway and parking Remember this is Canada. While the city govt seems to enjoy wasting taxpayer money, please consider how these will hold up for the rest of the freezing months.  175 Jan 01 2021 11:58 AM Less bike areas n/a 176 Jan 01 2021 11:58 AM Less bike areas n/a 176 Dec 31 2020 03:37 PM (including the parking lot next to it).  177 Dec 31 2020 02:39 PM manage empty storefronts. Keep needs of cars in mind as well. I don't see this mention in any of your considerations. N/a Permanent curbs, turning radius to slow cars down Any of the above where the demand justifies same pinch points on sidewalk where infrastructure, patio elements make it challenging for				
the summer I found myself walking on the street to maintain safe distances. In effect I was walking on the street, and of course there should be a lane for cars. There just seems to be too much on Danforth Ave making it chaotic n/a 168 Jan 02 2021 03:13 PM be too much on Danforth Ave making it chaotic n/a 169 Jan 02 2021 03:28 PM Take out bike lanes n/a 170 Jan 02 2021 02:28 PM Take out bike lanes n/a 171 Jan 02 2021 12:50 PM Remove this waste of tax payers money n/a Less parking because it adds to congestion! Green P's around Greek Town are more effective n/a 173 Jan 02 2021 10:30 AM No bike lanes n/a No bike lanes n/a 174 Jan 02 2021 10:30 AM No bike lanes n/a Remember this is Canada. While the city govt seems to enjoy wasting taxpayer money, please consider how these will hold up for the rest of the freezing months.  175 Jan 01 2021 07:22 PM rest of the freezing months. n/a 176 Jan 01 2021 11:58 AM Less bike areas The Robertson Parkette is currently severely underutilized. Look at options for improving the space, or converting it to some other purpose, such as mid-rise development (including the parking lot next to it). n/a 178 Dec 31 2020 03:37 PM (including the parking lot next to it). n/a 179 Dec 30 2020 08:06 PM Seems like a serious bias. n/a Permanent curbs, turning radius to slow cars down Any of the above where the demand justifies same pint of elements make it challenging for				
street to maintain safe distances. In effect I was walking on the street, and of course there should be a lane for cars. There just seems to be too much on Danforth Ave making it chaotic n/a 169 Jan 02 2021 04:22 PM Easier to use bike parking. n/a 169 Jan 02 2021 02:28 PM Take out bike lanes n/a 170 Jan 02 2021 12:50 PM Remove this waste of tax payers money Less parking because it adds to congestion! Green P's around Greek Town are more effective n/a 173 Jan 02 2021 10:30 AM No bike lanes n/a 174 Jan 02 2021 10:30 AM No bike lanes n/a 175 Jan 01 2021 07:22 PM Remove this is Canada. While the city govt seems to enjoy wasting taxpayer money, please consider how these will hold up for the rest of the freezing months. n/a 176 Jan 01 2021 11:58 AM Less bike areas n/a 177 Dec 31 2020 03:37 PM (including the parking lot next to it). n/a 178 Dec 31 2020 02:39 PM manage empty storefronts. keep needs of cars in mind as well. I don't see this mention in any of your considerations. Seems like a serious bias. Permanent curbs, turning radius to slow cars down Any of the above where the demand justifies same pinch points on sidewalk where infrastructure, patio elements make it challenging for				
was walking on the street , and of course there should be a lane for cars. There just seems to be too much on Danforth Ave making it chaotic n/a 168 Jan 02 2021 04:22 PM Easier to use bike parking. n/a 170 Jan 02 2021 02:28 PM Take out bike lanes n/a 171 Jan 02 2021 12:50 PM Remove this waste of tax payers money n/a Less parking because it adds to congestion! Green P's around Greek Town are more effective n/a 173 Jan 02 2021 10:30 AM No bike lanes n/a No bike lanes n/a No bike lanes n/a Remember this is Canada. While the city govt seems to enjoy wasting taxpayer money, please consider how these will hold up for the rest of the freezing months. Less bike areas The Robertson Parkette is currently severely underutilized. Look at options for improving the space, or converting it to some other purpose, such as mid-rise development (including the parking lot next to it). n/a 178 Dec 31 2020 03:37 PM Representation in any of your considerations. Seems like a serious bias. Permanent curbs, turning radius to slow cars down Any of the above where the demand justifies same n/a Pinch points on sidewalk where infrastructure, patio elements make it challenging for			, ,	
should be a lane for cars. There just seems to be too much on Danforth Ave making it chaotic n/a  168 Jan 02 2021 07:45 PM 169 Jan 02 2021 03:13 PM 170 Jan 02 2021 02:28 PM 171 Jan 02 2021 12:50 PM 172 Jan 02 2021 12:50 PM 173 Jan 02 2021 10:52 AM 174 Jan 02 2021 10:52 AM 175 Jan 02 2021 10:30 AM 176 Jan 02 2021 10:30 AM 177 Jan 02 2021 10:30 AM 178 Jan 02 2021 08:41 AM 179 Jan 01 2021 07:22 PM 170 Jan 02 2021 10:30 AM 170 Jan 02 2021 10:30 AM 171 Jan 02 2021 10:30 AM 172 Jan 02 2021 10:30 AM 173 Jan 02 2021 10:30 AM 174 Jan 02 2021 10:30 AM 175 Jan 01 2021 07:22 PM 175 Jan 01 2021 07:22 PM 176 Jan 01 2021 07:22 PM 177 Jan 01 2021 07:22 PM 178 Jan 01 2021 07:22 PM 179 Jan 01 2021 07:23 PM 170 Jan 01 2021 07:23 PM 170 Jan 01 2021 07:23 PM 171 Jan 01 2021 07:24 PM 172 Jan 01 2021 07:25 PM 175 Jan 01 2021 07:25 PM 176 Jan 01 2021 07:25 PM 177 Jan 01 2021 07:25 PM 178 Jan 01 2021 07:25 PM 179 Jan 01 2021 07:25 PM 170 Jan 01 2021 07:25 PM 170 Jan 01 2021 07:25 PM 170 Jan 01 2021 07:25 PM 171 Jan 01 2021 07:25 PM 170 Jan 01 2021 07:25 PM 177 Jan 01 2021 07:25 PM 178 Jan 01 2021 07:25 PM 179 Jan 01 2021 07:25 PM 170 Jan 02 2021 07:25 PM 170 Jan 02 2021 07:25 PM 170 Jan 02 2021 07:05 PM 171 Jan 02 2021 07:05 PM 172 Jan 02 2021 07:05 PM 173 Jan 02 2021 07:05 PM 174 Jan 02 2021 07:05 PM 175 Jan 01 2021 10:50 PM 175 Jan 02 2021 10:50 PM 175 Jan 02 2021 10:50 P				
167 Jan 02 2021 07:45 PM be too much on Danforth Ave making it chaotic n/a 168 Jan 02 2021 04:22 PM Easier to use bike parking. 170 Jan 02 2021 02:28 PM Take out bike lanes 171 Jan 02 2021 12:50 PM Remove this waste of tax payers money Less parking because it adds to congestion! Green P's around Greek Town are more effective n/a 173 Jan 02 2021 10:30 AM No bike lanes 174 Jan 02 2021 10:30 AM No bike lanes 175 Jan 01 2021 07:22 PM Remove this is Canada. While the city govt seems to enjoy wasting taxpayer money, please consider how these will hold up for the rest of the freezing months. 175 Jan 01 2021 11:58 AM Less bike areas The Robertson Parkette is currently severely underutilized. Look at options for improving the space, or converting it to some other purpose, such as mid-rise development (including the parking lot next to it). 178 Dec 31 2020 03:37 PM (including the parking lot next to it). 179 Dec 30 2020 08:06 PM Seems like a serious bias. Permanent curbs, turning radius to slow cars down Any of the above where the demand justifies same Pinch points on sidewalk where infrastructure, patio elements make it challenging for				
168 Jan 02 2021 04:22 PM Easier to use bike parking.  169 Jan 02 2021 03:13 PM More park spaces  170 Jan 02 2021 02:28 PM Take out bike lanes  171 Jan 02 2021 12:50 PM Remove this waste of tax payers money  Less parking because it adds to congestion!  Green P's around Greek Town are more  effective  172 Jan 02 2021 10:52 AM No bike lanes  173 Jan 02 2021 10:30 AM No bike lanes  174 Jan 02 2021 08:41 AM More roadway and parking  Remember this is Canada. While the city govt seems to enjoy wasting taxpayer money, please consider how these will hold up for the rest of the freezing months.  175 Jan 01 2021 07:22 PM rest of the freezing months.  176 Jan 01 2021 11:58 AM Less bike areas  The Robertson Parkette is currently severely underutilized. Look at options for improving the space, or converting it to some other purpose, such as mid-rise development (including the parking lot next to it).  177 Dec 31 2020 03:37 PM (including the parking lot next to it).  178 Dec 30 2020 08:06 PM Seems like a serious bias.  Permanent curbs, turning radius to slow cars down  Any of the above where the demand justifies same  Pinch points on sidewalk where infrastructure, patio elements make it challenging for	407	In 00 0004 07 45 D14	•	m / -
169 Jan 02 2021 03:13 PM 170 Jan 02 2021 02:28 PM 171 Jan 02 2021 12:50 PM 172 Jan 02 2021 12:50 PM 173 Jan 02 2021 10:52 AM 174 Jan 02 2021 10:52 AM 175 Jan 02 2021 10:30 AM 176 Jan 01 2021 07:22 PM 176 Jan 01 2021 11:58 AM 177 Dec 31 2020 03:37 PM 178 Dec 31 2020 03:37 PM 179 Dec 30 2020 08:06 PM 180 Dec 30 2020 06:50 PM 176 Jan 01 2021 07:02 PM 176 Jan 01 2021 07:02 PM 177 Dec 30 2020 06:50 PM 178 Dec 30 2020 06:50 PM 179 Dec 30 2020 06:50 PM 170 Jan 01 2021 07:03 PM 170 Jan 01 2020 06:50 PM 170 Jan 02 2021 08:41 AM 171 Jan 02 2021 07:22 PM 172 Jan 03:13 PM 173 Jan 04:2021 07:22 PM 174 Jan 05:2021 07:22 PM 175 Jan 06:2021 07:22 PM 176 Jan 06:2021 07:22 PM 177 Dec 31 2020 07:20 PM 178 Dec 31 2020 07:33 PM 179 Dec 30 2020 08:06 PM 179 Dec 30 2020 07:03 PM 170 Jan 07:02			_	
170 Jan 02 2021 02:28 PM 171 Jan 02 2021 12:50 PM 172 Jan 02 2021 12:50 PM 173 Jan 02 2021 10:52 AM 174 Jan 02 2021 10:30 AM 175 Jan 02 2021 10:30 AM 176 Jan 02 2021 08:41 AM 177 Jan 02 2021 07:22 PM 178 Jan 01 2021 07:22 PM 179 Dec 31 2020 03:37 PM 179 Dec 30 2020 08:06 PM 180 Dec 30 2020 06:50 PM 180 Dec 30 2020 06:50 PM 170 Jan 02 2021 06:50 PM 170 Jan 04 2021 07:05 PM 170 Jan 05 2020 06:50 PM 170 Jan 06 2021 07:05 PM 170 Jan 07 2021 07:05				
171 Jan 02 2021 12:50 PM Remove this waste of tax payers money Less parking because it adds to congestion! Green P's around Greek Town are more effective 173 Jan 02 2021 10:30 AM No bike lanes 174 Jan 02 2021 08:41 AM More roadway and parking Remember this is Canada. While the city govt seems to enjoy wasting taxpayer money, please consider how these will hold up for the rest of the freezing months. 176 Jan 01 2021 07:22 PM 177 Dec 31 2021 11:58 AM Less bike areas The Robertson Parkette is currently severely underutilized. Look at options for improving the space, or converting it to some other purpose, such as mid-rise development (including the parking lot next to it). 178 Dec 31 2020 02:39 PM manage empty storefronts. Keep needs of cars in mind as well. I don't see this mention in any of your considerations. Seems like a serious bias. Permanent curbs, turning radius to slow cars down Any of the above where the demand justifies same Pinch points on sidewalk where infrastructure, patio elements make it challenging for				
Less parking because it adds to congestion! Green P's around Greek Town are more effective  173 Jan 02 2021 10:30 AM No bike lanes  Nore roadway and parking Remember this is Canada. While the city govt seems to enjoy wasting taxpayer money, please consider how these will hold up for the rest of the freezing months.  176 Jan 01 2021 07:22 PM The Robertson Parkette is currently severely underutilized. Look at options for improving the space, or converting it to some other purpose, such as mid-rise development (including the parking lot next to it).  177 Dec 31 2020 03:37 PM The Robertson Parkette is currently severely underutilized. Look at options for improving the space, or converting it to some other purpose, such as mid-rise development (including the parking lot next to it).  178 Dec 31 2020 02:39 PM The Robertson Parkette is currently severely underutilized. Look at options for improving the space, or converting it to some other purpose, such as mid-rise development (including the parking lot next to it).  179 Dec 31 2020 03:37 PM Seems like a serious bias.  179 Dec 30 2020 08:06 PM Seems like a serious bias.  Permanent curbs, turning radius to slow cars down Any of the above where the demand justifies same  Pinch points on sidewalk where infrastructure, patio elements make it challenging for				
Green P's around Greek Town are more effective  173 Jan 02 2021 10:52 AM 174 Jan 02 2021 08:41 AM No bike lanes No land No	171	Jan 02 2021 12:50 PM		n/a
172 Jan 02 2021 10:52 AM 173 Jan 02 2021 10:30 AM 174 Jan 02 2021 08:41 AM 175 Jan 01 2021 07:22 PM 176 Jan 01 2021 11:58 AM 177 Dec 31 2020 03:37 PM 178 Dec 31 2020 02:39 PM 179 Dec 30 2020 08:06 PM 180 Dec 30 2020 06:50 PM 181 Dec 30 2020 06:50 PM 181 Dec 30 2020 06:50 PM 182 Jan 02 2021 10:30 AM 182 Jan 03 2020 10:30 AM 183 Jan 04 2021 10:30 AM 184 No bike lanes 185 No bike lanes 186 More roadway and parking 187 No bike lanes 188 More roadway and parking 189 Jan 04 2021 07:22 PM 189 Jan 04 2021 07:22 PM 180 Jan 04 2021 07:22 PM 180 Jan 04 2021 11:58 AM 180 Jan 0			, ,	
173 Jan 02 2021 10:30 AM No bike lanes n/a 174 Jan 02 2021 08:41 AM More roadway and parking Remember this is Canada. While the city govt seems to enjoy wasting taxpayer money, please consider how these will hold up for the rest of the freezing months.  175 Jan 01 2021 07:22 PM rest of the freezing months.  176 Jan 01 2021 11:58 AM Less bike areas  The Robertson Parkette is currently severely underutilized. Look at options for improving the space, or converting it to some other purpose, such as mid-rise development (including the parking lot next to it).  177 Dec 31 2020 02:39 PM manage empty storefronts.  Keep needs of cars in mind as well. I don't see this mention in any of your considerations.  Seems like a serious bias.  Permanent curbs, turning radius to slow cars down  Any of the above where the demand justifies same  Pinch points on sidewalk where infrastructure, patio elements make it challenging for	470			,
174   Jan 02 2021 08:41 AM   More roadway and parking   Remember this is Canada. While the city govt seems to enjoy wasting taxpayer money, please consider how these will hold up for the rest of the freezing months.   n/a     176   Jan 01 2021 11:58 AM   Less bike areas   n/a     176   Jan 01 2021 11:58 AM   Less bike areas   n/a     177   Dec 31 2020 03:37 PM   The Robertson Parkette is currently severely underutilized. Look at options for improving the space, or converting it to some other purpose, such as mid-rise development (including the parking lot next to it).   n/a     178   Dec 31 2020 02:39 PM   manage empty storefronts.   Keep needs of cars in mind as well. I don't see this mention in any of your considerations.   N/a     Keep needs of cars in mind as well. I don't see this mention in any of your considerations.   N/a     Permanent curbs, turning radius to slow cars down   n/a     Any of the above where the demand justifies same   n/a     Pinch points on sidewalk where infrastructure, patio elements make it challenging for				
Remember this is Canada. While the city govt seems to enjoy wasting taxpayer money, please consider how these will hold up for the rest of the freezing months.  176 Jan 01 2021 11:58 AM Less bike areas n/a  The Robertson Parkette is currently severely underutilized. Look at options for improving the space, or converting it to some other purpose, such as mid-rise development (including the parking lot next to it).  177 Dec 31 2020 02:39 PM manage empty storefronts.  Keep needs of cars in mind as well. I don't see this mention in any of your considerations.  Seems like a serious bias.  Permanent curbs, turning radius to slow cars down  Any of the above where the demand justifies same  Pinch points on sidewalk where infrastructure, patio elements make it challenging for				
seems to enjoy wasting taxpayer money, please consider how these will hold up for the rest of the freezing months.  176 Jan 01 2021 11:58 AM  Less bike areas  The Robertson Parkette is currently severely underutilized. Look at options for improving the space, or converting it to some other purpose, such as mid-rise development (including the parking lot next to it).  178 Dec 31 2020 02:39 PM  manage empty storefronts.  Keep needs of cars in mind as well. I don't see this mention in any of your considerations.  Keep needs of cars in mind as well. I don't see this mention in any of your considerations.  Permanent curbs, turning radius to slow cars down  Any of the above where the demand justifies same  Pinch points on sidewalk where infrastructure, patio elements make it challenging for	1/4	Jan 02 2021 08:41 AM		n/a
please consider how these will hold up for the rest of the freezing months.  176 Jan 01 2021 11:58 AM Less bike areas n/a  The Robertson Parkette is currently severely underutilized. Look at options for improving the space, or converting it to some other purpose, such as mid-rise development (including the parking lot next to it).  177 Dec 31 2020 03:37 PM manage empty storefronts.  Keep needs of cars in mind as well. I don't see this mention in any of your considerations.  Seems like a serious bias.  Permanent curbs, turning radius to slow cars down  Any of the above where the demand justifies same  Pinch points on sidewalk where infrastructure, patio elements make it challenging for			, ,	
175 Jan 01 2021 07:22 PM rest of the freezing months. n/a 176 Jan 01 2021 11:58 AM Less bike areas n/a  The Robertson Parkette is currently severely underutilized. Look at options for improving the space, or converting it to some other purpose, such as mid-rise development (including the parking lot next to it). n/a  178 Dec 31 2020 02:39 PM manage empty storefronts. n/a  Keep needs of cars in mind as well. I don't see this mention in any of your considerations. Seems like a serious bias. n/a  Permanent curbs, turning radius to slow cars down n/a  Any of the above where the demand justifies same n/a  Pinch points on sidewalk where infrastructure, patio elements make it challenging for				
The Robertson Parkette is currently severely underutilized. Look at options for improving the space, or converting it to some other purpose, such as mid-rise development (including the parking lot next to it).  178 Dec 31 2020 02:39 PM manage empty storefronts.  Keep needs of cars in mind as well. I don't see this mention in any of your considerations.  Permanent curbs, turning radius to slow cars down  Any of the above where the demand justifies same  Pinch points on sidewalk where infrastructure, patio elements make it challenging for	175	Ian 01 2021 07:22 PM	i ·	n/a
The Robertson Parkette is currently severely underutilized. Look at options for improving the space, or converting it to some other purpose, such as mid-rise development (including the parking lot next to it).  178 Dec 31 2020 02:39 PM manage empty storefronts.  N/a  Weep needs of cars in mind as well. I don't see this mention in any of your considerations.  Seems like a serious bias.  Permanent curbs, turning radius to slow cars down  Any of the above where the demand justifies same  Pinch points on sidewalk where infrastructure, patio elements make it challenging for			_	
underutilized. Look at options for improving the space, or converting it to some other purpose, such as mid-rise development (including the parking lot next to it).  178 Dec 31 2020 02:39 PM manage empty storefronts.  Keep needs of cars in mind as well. I don't see this mention in any of your considerations.  Seems like a serious bias.  Permanent curbs, turning radius to slow cars down  Any of the above where the demand justifies same  Pinch points on sidewalk where infrastructure, patio elements make it challenging for	170	Jan 01 2021 11.30 AW		II/a
the space, or converting it to some other purpose, such as mid-rise development (including the parking lot next to it).  178 Dec 31 2020 02:39 PM manage empty storefronts.  Keep needs of cars in mind as well. I don't see this mention in any of your considerations.  Seems like a serious bias.  Permanent curbs, turning radius to slow cars down  Any of the above where the demand justifies same  n/a  Pinch points on sidewalk where infrastructure, patio elements make it challenging for			· · · · · · · · · · · · · · · · · · ·	
purpose, such as mid-rise development (including the parking lot next to it).  178 Dec 31 2020 02:39 PM manage empty storefronts.  Keep needs of cars in mind as well. I don't see this mention in any of your considerations.  Seems like a serious bias.  Permanent curbs, turning radius to slow cars down  Any of the above where the demand justifies same  Pinch points on sidewalk where infrastructure, patio elements make it challenging for				
177 Dec 31 2020 03:37 PM (including the parking lot next to it).  178 Dec 31 2020 02:39 PM manage empty storefronts.  Keep needs of cars in mind as well. I don't see this mention in any of your considerations.  Seems like a serious bias.  Permanent curbs, turning radius to slow cars down  Any of the above where the demand justifies same  Pinch points on sidewalk where infrastructure, patio elements make it challenging for				
178 Dec 31 2020 02:39 PM manage empty storefronts.  Keep needs of cars in mind as well. I don't see this mention in any of your considerations.  Seems like a serious bias.  Permanent curbs, turning radius to slow cars down  Any of the above where the demand justifies same  Pinch points on sidewalk where infrastructure, patio elements make it challenging for	177	Dec 31 2020 03:37 PM	1	n/a
Keep needs of cars in mind as well. I don't see this mention in any of your considerations.  179 Dec 30 2020 08:06 PM Seems like a serious bias.  Permanent curbs, turning radius to slow cars down n/a  Any of the above where the demand justifies same n/a  Pinch points on sidewalk where infrastructure, patio elements make it challenging for		2 2 1 2 2 2 2 2 2 2 1 111		
Keep needs of cars in mind as well. I don't see this mention in any of your considerations.  179 Dec 30 2020 08:06 PM Seems like a serious bias.  Permanent curbs, turning radius to slow cars down n/a  Any of the above where the demand justifies same n/a  Pinch points on sidewalk where infrastructure, patio elements make it challenging for	178	Dec 31 2020 02:39 PM	manage empty storefronts.	n/a
this mention in any of your considerations.  Seems like a serious bias.  Permanent curbs, turning radius to slow cars down  Any of the above where the demand justifies same  Pinch points on sidewalk where infrastructure, patio elements make it challenging for				
179 Dec 30 2020 08:06 PM Seems like a serious bias.  Permanent curbs, turning radius to slow cars down  Any of the above where the demand justifies same  Pinch points on sidewalk where infrastructure, patio elements make it challenging for			· ·	
180 Dec 30 2020 07:03 PM down n/a  Any of the above where the demand justifies same n/a  Pinch points on sidewalk where infrastructure, patio elements make it challenging for	179	Dec 30 2020 08:06 PM	• •	n/a
Any of the above where the demand justifies same n/a  Pinch points on sidewalk where infrastructure, patio elements make it challenging for			Permanent curbs, turning radius to slow cars	
181 Dec 30 2020 06:50 PM same n/a Pinch points on sidewalk where infrastructure, patio elements make it challenging for	180	Dec 30 2020 07:03 PM	down	n/a
Pinch points on sidewalk where infrastructure, patio elements make it challenging for			Any of the above where the demand justifies	
patio elements make it challenging for	181	Dec 30 2020 06:50 PM	same	n/a
· ·			Pinch points on sidewalk where infrastructure,	
<b>182</b> Dec 30 2020 06:01 PM pedestrians to pass n/a				
	182	Dec 30 2020 06:01 PM	pedestrians to pass	n/a

Respondents	Response Date	Other (please specify)	Tags
183	Dec 30 2020 05:44 PM	Remove bike lanes	n/a
184	Dec 30 2020 05:16 PM	Bike shar	n/a
185	Dec 30 2020 02:44 PM	This survey is written in a way that makes it a done deal. Why?	n/a
		When it was busy it was hard to socially distance on Danforth on the sidewalk. Wider sidewalks would be fantastic.	n/a
187	Dec 30 2020 02:13 PM	Only now recognizing that some of the seating areas was put there by the city, not by a nearby restaurant. Better signage would fix that.	n/a
400	Doc 20 2020 42:20 DM	mara naukina	n/a
	Dec 30 2020 12:39 PM  Dec 30 2020 11:05 AM	Take out parking and expand the sidewalk. There's plenty of underutilized green P parking. Take out both parking lanes if you	n/a n/a
		Fewer no bike lanes! Like it or not, people prefer to get around using their cars. You can try all you like to "encourage" people to get out of their cars but that will not happen, especially in bad, cold weather.	n/a
		I loved all of this. If we can just maintain it I'd be happy. More green space is always welcome, and always heavily used and appreciated. I think I've made the point on bathrooms. :) Please. More. Like in Japan.	n/a
192	Dec 29 2020 09:31 AM	some of the art is pretty corny	n/a
		Wider bike lanes (so bikes going different speeds can overtake each other safely)	n/a
		Snow clearance at intersections / enforcing clearance on sidewalks and bike lanes).	n/a
195	Dec 26 2020 11:24 AM	More seating and wider sidewalks is in relation to more seniors living nearby and increase of residency in general.	n/a
196	Dec 21 2020 04:17 PM	No condos.	n/a
197	Dec 21 2020 11:53 AM	public use bathrooms	n/a
198	Dec 21 2020 10:51 AM	more is better!	n/a
199	Dec 20 2020 08:27 PM	Please remove parking on Danforth. As stated, the bike lanes and parking lanes don't work on Danforth.	n/a

Respondents	Response Date	Other (please specify)	Tags
	·	More public washrooms for everyone to use &	
		more garbage receptacles that are in close	
200	Dec 19 2020 10:22 PM		n/a
		Ensuring wheelchair and mobility accessibility	
		and animal-friendliness and accessibility as a	
201	Dec 19 2020 02:43 PM	baseline / and more crosswalks	n/a
		Toronto urgently needs a pedestrian zone -	
		one of the reasons why everyone loves	
		European cities. Obviously that won't be the	
		Danforth, but how about ossington or	
		Kensington? Not just once a month,	
202	Dec 19 2020 09:51 AM	permanently.	n/a
		explain colour coding at intersections. (colours	
203	Dec 18 2020 01:58 PM	look great but not sure of intention)	n/a
204	Dec 17 2020 10:11 PM	Decorative lighting	n/a
		make the bump-outs permanent with curbs &	
205	Dec 16 2020 08:52 PM	trees.	n/a
		More protection for cyclists at intersections, for	
		example follow Dutch Intersection or Protected	
206	Dec 15 2020 10:03 PM	Intersection design	n/a
		Have only one bike lane but goes both ways.	
		Allows for easier passing and prevents	
		dooring as passenger will see the bike	
207	Dec 15 2020 01:55 PM		n/a
		Drivers bump the planters into the bike lane	
		The vacuum trucks should bump them back in	
208	Dec 14 2020 08:47 PM	•	n/a
		GET RID OF BIKE LANES SO LOCAL	
209	Dec 14 2020 08:19 AM	PEOPLE CAN SHOP HERE.	n/a
	D 40 0000 00 57 51		,
210	Dec 13 2020 09:57 PM	,	n/a
	D 40 0000 04 00 514	heritage signage, explain the	/
211	Dec 13 2020 04:03 PM	geography/history of the neighbourhood.	n/a
		T. C.	
		The first picture hinglights the conflict between	
		the patios, extended patios, street furniture &	
		planters with pedestrian use. far too narrow in	
		a number of spots in the pilot project. Very	
		silly, esp during the covid but also havardous	
		when motorized wheelchairers go whizzing by. (and the double wide kid strollers commonly	
212	Dec 13 2020 02:08 PM		n/a
212	Dec 13 2020 02.00 FW	improve garbage bins. openings are too small	11/4
		and people throw garbage all around instead	
212	Dec 13 2020 03:57 AM		n/a
213	D00 10 2020 00.01 AW	OF ITISING UTOTT	11/4

Respondents	Response Date	Other (please specify)	Tags
rtoopondonto	rtcoponico Bato	Consider putting patios on sidewalk and	rago
214	Dec 12 2020 09:54 PM	. • .	n/a
	D 00 12 2020 0010 1 1 111	poucoulaire en reau	11,7 44
215	Dec 12 2020 04:50 PM	More coverage from the sun	n/a
	2020 0 1100 1 III	mere coverage mem and can	, 🕳
216	Dec 12 2020 01:52 PM	FV charging stations	n/a
	D 0 12 2020 0 1102 1 111	Driving on Danforth is now like running an	11,7 44
217	Dec 12 2020 01:35 PM		n/a
=117	D00 12 2020 01:00 1 W	Snaky bike path to go around patio spaces is	11, G
218	Dec 12 2020 12:24 PM	awkward to cycle, needs careful design.	n/a
210	D00 12 2020 12.211 W	During the winter, there may be a shortage of	II, G
		street parking because of the pile up of snow,	
219	Dec 12 2020 11:09 AM	so more public parking lots.	n/a
210	2 12 12 2020 11:00 7 W	The state of the s	,
220	Dec 12 2020 10:08 AM	pROTECT THE LANEWAYS	n/a
	= - 2 . = = = 0 10.00 7 HVI	Education about bike safety so pedestrians,	, =.
		cyclists and drivers have the same better	
221	Dec 12 2020 09:43 AM	•	n/a
		Signage for bike traffic. Bikes and pedestrians	,
		always have the right of way. But travelling at	
		20km an hour through a blind turn is not	
222	Dec 12 2020 09:19 AM	_	n/a
		Please don't clutter the area with eyesores like	,
223	Dec 12 2020 12:30 AM		n/a
		I don't know about bike park rings anymore	
		patio spaces. The density in summer can	
224	Dec 11 2020 11:51 PM	*	n/a
		The street paint is so ugly and confusing. Get	
		rid of it. Cheap planters with ornamental grass	
		is not a garden and harken to the cheap	
		cement planters with tiny trees. Plant a hedge	
		as a barrier if you need one but you may have	
		noticed by now that there is no room for much	
		because Toronto was not built for this. The	
		streets are too narrow, the sidewalks are too	
		narrow and the city continues to maintain the	
225	Dec 11 2020 10:15 PM	same setbacks. Shameful!!	n/a
		Less bike lanes. Better coverage in patios for	
		bad weather. Winter heated patios. Bike lanes	
		in the middle of the road with tickets for	
		cyclists failing to stop for people, speeding,	
600	D 44 0000 40 44 DM	going through red lights and failing to provide	
226	Dec 11 2020 10:11 PM	right of way for accessible needs people.	n/a
007	Dog 11 0000 00:40 DM	Covered erece to sit	nla
227	Dec 11 2020 09:46 PM	Covered areas to sit.	n/a

Respondents	Response Date	Other (please specify)	Tags
	·	More safety signage and warnings for	
228	Dec 11 2020 09:21 PM	bicyclists and pedestrians	n/a
		,	
		more safety requirements for	
229	Dec 11 2020 08:59 PM	pedestrians/passengers in cars and bicyclists	n/a
		Personally, I don't feel comfortable sitting on	
		the newpatios that are in the road - feel	
		vulnerable to cars and there would be constant	
230	Dec 11 2020 08:26 PM		n/a
200	D00 11 2020 00:20 1 W	Allow local residents' to plant tiny gardens in	11/4
221	Dec 11 2020 05:47 DM	tree boxes, as they do in NYC.	n/a
231	Dec 11 2020 05.47 FW	tree boxes, as triey do in NTC.	II/a
222	Dec 10 2020 06:58 PM	it looks groat!	n/a
232	Dec 10 2020 00.30 FW		II/a
		Simple, clear, explicit, consistent signage,	
000	Dog 10 2020 01:25 DM	including large signs before intersections to	n/o
233	Dec 10 2020 01:35 PM	indicate what cross street is coming up.	n/a
224	Doc 10 2020 11:57 AM	survival of existing small hiz and restaurants	n/a
234	Dec 10 2020 11.57 AW	survival of existing small biz and restaurants	II/a
00.5	D 40 0000 40 50 AM	Wider sidewalks without impinging on the	,
235	Dec 10 2020 10:58 AM	adequate width for bike lanes.	n/a
	D 00 0000 07 50 DM		,
236	Dec 09 2020 07:52 PM	Better demarcation of cycling lanes	n/a
007	D 00 0000 40 00 AAA		,
237	Dec 09 2020 10:23 AM	trees, trees and more trees	n/a
		Wider bike lanes so passing is possible (slow	
		cyclists currently cause bike traffic jam).	
		Physically protected bike lanes along the	,
238	Dec 09 2020 03:37 AM		n/a
		Wider cycle lanes so that faster cyclists have a	
239	Dec 08 2020 11:50 PM	safe way of overtaking slower cyclists	n/a
240	Dec 08 2020 07:20 PM	No bike lanes.	n/a
241	Dec 08 2020 06:44 PM	do not take away live traffic lanes	n/a
		I loved what was done to the Danforth for the	
242	Dec 08 2020 03:47 PM	pandemic. Please keep all of it.	n/a
		Way finding to other local attractions -	
243	Dec 08 2020 12:44 PM	Withrow Park, Danforth Music Hall,	n/a
		All the crossings with shortened time spent by	
		pedestrian on the road - painted buffers are	
244	Dec 07 2020 08:02 PM	nice visually but they're just paint	n/a
245	Dec 07 2020 01:13 PM	More bins and cleanliness	n/a
		There is enough bike park rings. No need for	
246	Dec 07 2020 01:10 PM		n/a
		I .	

Respondents	Response Date	Other (please specify)	Tags
		the patios looked unattractive and felt unsafe	
	D 07.0000.00.40.414	to me Traffic fumes! Accidents and just not	,
247	Dec 07 2020 08:48 AM	attractively designed	n/a
248	Dec 07 2020 07:50 AM	Retter traffic flow	n/a
240	DCC 07 2020 07.30 AIVI	Better delineation between street and new	II/a
249	Dec 06 2020 08:52 PM		n/a
		I liked the items added during the pilot, and	
		while I think more of everything would be	
		lovely to make the Danforth feel very	
		welcoming to those who use it, I'm aware it comes at a cost (less money for other city	
		initiatives), and so I think the current pilot	
		additions are nice enough, and that the money	
		may be better spent on some other city	
250	Dec 06 2020 07:27 PM	necessities.	n/a
254	Dec 06 2020 04:42 PM	Wider bikelenee	n/a
251	Dec 00 2020 04.42 PW	Wider bikeraries	II/a
252	Dec 06 2020 03:02 PM	Dog parks	n/a
		fewer patios. they take over the sidewalk and	
253	Dec 06 2020 01:54 PM		n/a
054	D 00 0000 04 50 DM	MORE PERMANENT/IMPROVED SPACE	
254	Dec 06 2020 01:50 PM	lets consider something other than concrete -	n/a
		perhaps something porous to allow water to	
		flow through or roads built with materials	
		that generate heat from the movement of	
	D 00 0000 40 40 DM	traffic, thus melting snow without chemicals	,
255	Dec 06 2020 12:46 PM		n/a
256	Dec 06 2020 11:19 AM	What about moving the cycle path to the middle of the street like in Mexico City?	n/a
200	200 00 2020 11.10 7.111	initialis of the other line in Mexico Oily.	II/G
257	Dec 06 2020 10:50 AM	More shade	n/a
	D 00 0000 00 10 111		,
258	Dec 06 2020 09:48 AM	·	n/a
		Gentler navigation (longer curves) on bike lanes around patios. Sometimes the turns are	
259	Dec 06 2020 09:02 AM	-	n/a
		1	., =+
260	Dec 06 2020 08:14 AM		n/a
		Turn turn the expanded sidewalk areas, which	
004	Doo 06 2020 07:04 AM	require a step down and underutilized into	nla
∠61	Dec 00 2020 07:01 AM	expanded sidewalks at the same grade.	n/a
262	Dec 06 2020 12:10 AM	Maintain planted trees	n/a

Respondents	Response Date	Other (please specify)	Tags
		music, permeable sidewalks for rain, nature.	
	D 05 0000 40 54 DM	security - nice police walking, cameras at	,
263	Dec 05 2020 10:54 PM	•	n/a
264	Dec 05 2020 10:08 PM	Greenery and seating could even be	n/a
204	Dec 03 2020 10.00 FW	Relocate trees from sidewalks. Use this space	II/a
		for bikes lanes instead. Add more permanent	
		planters in between cars and people to better	
265	Dec 05 2020 08:06 PM	protect everyone.	n/a
266	Dec 05 2020 07:41 PM	1.	n/a
		Less patio space, make the restuarants install	
267	Dec 05 2020 01:50 PM	large opening window and not spread onto the already cramped sidewalks	n/a
207	DGG GG ZGZG G1.00 F W	Greater accessibility; less clutter in street	11/4
268	Dec 05 2020 12:33 PM	•	n/a
		love the painted boxes. long overdue. How	
		about some interesting building art like we find	
		in Kensington or down on Queen street.	
		Patios need to be spruced up, cheesy	
260	Doc 05 2020 10:50 AM	uncomfortable seating. How about painting patio areas to liven them up	n/a
209	Dec 03 2020 10.30 AIVI	less crap on the sidewalks other than seating	II/a
270	Dec 05 2020 10:10 AM		n/a
		legit stop with the bikes and the stupid patio	
271	Dec 05 2020 09:45 AM	extensions, its so ridiculous	n/a
		Less money on paint, more money in people's	
272	Dec 05 2020 08:29 AM	hands	n/a
		Leastian of trace utility noise and other items	
		Location of trees, utility poles and other items in the right of way relative to new patios. Can	
		pedestrians safety and comfortably walk the	
		street without zig zagging obstacles. need to	
		coordinate placement of new and existing	
273	Dec 05 2020 08:21 AM	items/furniture on the sidewalk	n/a
		Education for the mubic object interesting with	
		Education for the public about interacting with	
		bike lanes. While cycling on the Danforth I come across people frequently stepping off	
		the sidewalk into bike lanes and lingering	
274	Dec 05 2020 07:29 AM	there. This endangers them and the cyclists.	n/a
275	Dec 05 2020 06:20 AM	More accessible especially in winter	n/a
2/5	Dec 03 2020 00.30 AIVI	More accessible especially in winter Remove terrible road art which just confuses	II/a
		drivers and pedestrians and creates more	
276	Dec 05 2020 12:20 AM	·	n/a
			-

Respondents	Response Date	Other (please specify)	Tags
		Sidewalks that slope gradually to the street rather than drop with a curb. Make patios that are on streets look less like they're on a street. Provide (or have businesses provide) places to tie up dogs away from vehicles and pedestrians when quickly dropping into a store or restaurant or sitting on a patio. I often don't stop to shop when I otherwise would because	
277	Dec 04 2020 11:59 PM	I found the graphics on the curb side roads	n/a
278	Dec 04 2020 11:40 PM	very distracting. I didn't know if they signified a no parking zone or were street art.	n/a
270	Dec 04 2020 11:36 PM	Buy the car rental property next to the mosque and turn it into some beautiful gardens with a mosaic fountain instead of a hit parking lot. Make it soke nebachadnezzar hanging garden shit	n/a
219	Dec 04 2020 11.30 PM	More consideration for children's safety and	п/а
280	Dec 04 2020 10:23 PM	ļ	n/a
281	Dec 04 2020 10:09 PM	Barriers between cars and people	n/a
282	Dec 04 2020 10:02 PM	Permanent planters and landscaping - the pilot ones looked cobbled together could have been something more than planters on the road. As a restaurant goer, patios to idling cars was unappealing. Would prefer wider sidewalks and to keep the patios away from the road	n/a
	Dec 04 2020 09:56 PM	Secure bike parking (like an enclosed/covered locker) for better overnight locking or for residents who don't have bike parking for their	n/a
	Dec 04 2020 09:53 PM	See above- new buildings should be set back	n/a
	Dec 04 2020 09:33 PM	Make it easier to cross the street. Shorter light cycles and maybe a new light between Greenwood and Donlands where traffic	n/a
286	Dec 04 2020 09:32 PM	more/better litter/recycling bins	n/a
287	Dec 04 2020 09:20 PM	Public washrooms	n/a
288	Dec 04 2020 09:17 PM	More shade: so hot in the summer	n/a

Respondents	Response Date	Other (please specify)	Tags
		Wider bike lanes and cleared during the winter. More means to discourage speeding on residential streets and discourage non local	
289	Dec 04 2020 08:30 PM	traffic. I miss the quiet street program already!	n/a
290	Dec 04 2020 08:25 PM	Honestly the public art isn't much of an enhanci	n/a
201	Dec 04 2020 07:57 PM	considering that covid is expected to continue to be an issue for the next year the seating areas make no sense and the efforts should be on allowing pedestrians who live int he area to walk safely.	n/a
291	Dec 04 2020 07.57 PM	Uniform tasteful street furniture, lights, bins,	п/а
292	Dec 04 2020 07:41 PM		n/a
293	Dec 04 2020 07:34 PM	Visually all these photos show a busy array of visual clutter which makes travelling unsafe as many don't know what they mean and second it makes finding your destination challenging.	n/a
294	Dec 04 2020 07:28 PM	wider sidewalk in patio areas	n/a
295	Dec 04 2020 07:16 PM	More parking to ramp up business at our local businesses. Designated temporary pick up spots, less planters that stay out in the cold weather for no reason except it seems for people to push them into parking spots,	n/a
296	Dec 04 2020 07:00 PM	Less bike lanes	n/a
	Dec 04 2020 06:54 PM	if cyclists are expected to 'ride' all year add coverage roofs BTW! are these bike lanes going to cleared of SNOW??? And where, pray tell, are the snow removal trucks going to pile SNOW this winter??? We're down to one lane of parking, 1 bike lane, 1 traffic lane I	n/a
297	DGC 04 2020 00.04 PW	Look at what was done at Bloor/Yorville area.	11/4
298	Dec 04 2020 06:53 PM	Real stone on sidewalks and for curbs.	n/a
299	Dec 04 2020 06:49 PM	Facade renewal and enhancement	n/a
300	Dec 04 2020 06:22 PM	More bikeshare stations	n/a
	Dec 04 2020 06:17 PM	Street boulevard adjacent to existing buildings is virtually ignored as potential green space, public art and benches	n/a
302	Dec 04 2020 02:59 PM	The patios on the road made the bike lane incredibly dangerous serving constantly ruins the bike ride and sense of security.	n/a

Respondents	Response Date	Other (please specify)	Tags
303	Dec 04 2020 12:59 PM	More of all of thesel	n/a
303	Dec 04 2020 12.39 FW	Replace utilitarian street lights and create a	11/4
		consistent lighting identity, support BIA	
		branding, rebuild the sidewalk with stone	
304	Dec 04 2020 11:07 AM	paving. Those would all be awesome!	n/a
		Don't change it much & return the streets as	
	D 00 0000 40 00 DM	they were, maybe bike lanes, but NO patios	,
305	Dec 03 2020 10:32 PM		n/a
206	Dec 03 2020 10:05 PM	Pls remove the bike lanes and put in more	n/a
300	Dec 03 2020 10.03 PW	Protective areas from rain/snow especially	II/a
307	Dec 03 2020 09:32 PM	around key transit stops	n/a
	200 00 2020 00:02 1 :::	Motor vehicle parking (short term: 30 min or	11,4
308	Dec 03 2020 08:02 PM	. • • •	n/a
		Physical separation between the end of	
		parking areas and right-turn channels. Cars	
		now use empty parking areas as driving lanes	
309	Dec 03 2020 07:50 PM	to get around traffic pinch points.	n/a
0.40	D 00 0000 05 00 DM	Stop trying to cram everything on Danforth. It	,
310	Dec 03 2020 05:30 PM	looks like a high school musical.	n/a
211	Dec 03 2020 05:29 PM	Garbage cleanup and enforcement on litter	n/a
311	Dec 03 2020 03.29 F W	bugs	II/a
312	Dec 03 2020 05:08 PM	Less bike lanes	n/a
		I would say yes to all of the above as long as it	
		is with keeping with the amount of	
		housing/new residents, including affordable	
		housing, which the area can manage. I wish	
313	Dec 03 2020 05:02 PM	to keep the focus off satisfying cars	n/a
		Patio space on the sidewalk and the parking	
		lane created a narrow strip to walk through.  Trade off worth it for covid but not once	
314	Dec 03 2020 04·58 PM	restaurant can open indoor dining	n/a
<b></b>	200 00 2020 0 1100 1 111	Toolaan am open massi ammg	11, 4
315	Dec 03 2020 01:33 PM	Drinking fountains and bottle filling stations.	n/a
316	Dec 03 2020 01:03 PM	Lower speed on Danforth to 35 km/hr.	n/a
	D 00 0000 45 45 55		,
317	Dec 03 2020 12:46 PM	More bathrooms opened all year round	n/a
240	Doo 02 2020 42:42 DM	NO MORE PATIO SPACES. Oh my god!!!	n/o
318	Dec 03 2020 12:42 PM	Please! Such an eyesore.  More accessible storefront entrances for those	n/a
310	Dec 03 2020 11:34 AM		n/a
010	200 00 2020 11.04 AW	doing mobility devices	11/4

Sidewalk plowing — there are businesses (like the rent-a-car near Donlands) that are lax about clearing their sidewalk of snow and making the pedestrian experience miserable in the winter.  320 Dec 03 2020 09:04 AM the winter.  Please remove the vast majority of obstacles on the street and all the paintings on the road.  7 Please remove the vast majority of obstacles on the street and all the paintings on the road.  8 Please remove the vast majority of obstacles on the street and all the paintings on the road.  8 Please remove the vast majority of obstacles on the street and all the paintings on the road.  8 Please remove the vast majority of obstacles on the street and all the paintings on the road.  8 Please remove the vast majority of obstacles on the street and all the paintings on the road.  8 Please remove the vast majority of obstacles on the street and all the paintings on the road.  8 Please remove the vast majority of obstacles on the street and all the paintings on the road.  8 Please remove the vast majority of obstacles on the street and all the paintings on the road.  8 Please remove the vast majority of obstacles on the street and all the paintings on the road.  8 Please remove the vast majority of obstacles on the street and all the paintings on the road.  8 Please remove the vast majority of obstacles on the road.  8 Please remove the vast majority of obstacles on the road.  8 Please remove the vast majority of obstacles on the road.  8 Please remove the vast majority of obstacles on the road.  9 Please remove the vast majority of obstacles on the road.  9 Please remove the vast majority of obstacles on the vast majority of obstacles on the road.  9 Please remove the vast majority of obstacles on the vast majority of obstacles	Respondents	Response Date	Other (please specify)	Tags
about clearing their sidewalk of snow and making the pedestrian experience miserable in naking the pedestrian experience miserable in the winter.  Please remove the vast majority of obstacles on the street and all the paintings on the road.  321 Dec 03 2020 12:09 AM  They are a huge safety hazard!  notation of the winter of the bick parts of the bick path of the series of a growing segment of the biking population-families.  Anything to make the area more livable, on a human scale. Shop, walk, cycle, sit, smell a flower, I am Jacob of a growing segment of the biking population-families.  Dec 02 2020 05:58 AM  Dec 01 2020 08:36 PM  As in the vast majority of obstacles on the street and all the paintings on the road.  n/a  n/a  n/a  n/a  n/a  n/a  n/a  n/		·	Sidewalk plowing there are businesses (like	
making the pedestrian experience miserable in the winter. Please remove the vast majority of obstacles on the street and all the paintings on the road. They are a huge safety hazard! They are safety are and safety and sa			,	
## The winter.    Please remove the vast majority of obstacles on the street and all the paintings on the road.				
on the street and all the paintings on the road. They are a huge safety hazard! protected bicycle parking for cargo bikes that many families are now purchasing  323 Dec 02 2020 03:30 PM Air filtration machines. More physical separation and signage, especially at intersections ensure that the bike rings don't impede pedestrians Signage, paint to remind pedestrians (and people parking cars) of the bike path. Many 326 Dec 02 2020 01:24 PM step into the bike path unsafely. More obstacles for cars, for motorcycles trying to endanger lives by driving inthe segregated bike lanes.  328 Dec 02 2020 11:33 AM no 329 Dec 02 2020 10:22 AM the cycle track!  Anything to make the area more livable, on a human scale. Shop, walk, cycle, sit, smell a flower. Talk to your neighbours, give directions to tourists. No more drive here, park (often with a wheelchair sticker that allows you to block the mobility of others ie at the foot of Chester), go into a restaurant, leave.  331 Dec 02 2020 05:58 AM less congested sidewalks. no extensions More secure bike parking. More bike parking suitable for bike trailers, cargo bikes, bakfiets, etc. The current parking ignores the needs of a growing segment of the biking population-n/a  332 Dec 01 2020 08:36 PM (reduced) parking; n/a	320	Dec 03 2020 09:04 AM		n/a
321 Dec 03 2020 12:09 AM They are a huge safety hazard! protected bicycle parking for cargo bikes that many families are now purchasing n/a 323 Dec 02 2020 03:30 PM Air filtration machines.  324 Dec 02 2020 02:21 PM especially at intersections n/a 325 Dec 02 2020 01:27 PM especially at intersections n/a 326 Dec 02 2020 01:27 PM people parking cars) of the bike path. Many step into the bike path unsafely. More obstacles for cars, for motorcycles trying to endanger lives by driving inthe segregated bike lanes.  327 Dec 02 2020 11:33 AM no reminders for people to look before crossing the cycle track!  Anything to make the area more livable, on a human scale. Shop, walk, cycle, sit, smell a flower. Talk to your neighbours, give directions to tourists. No more drive here, park (often with a wheelchair sticker that allows you to block the mobility of others ie at the foot of Chester), go into a restaurant, leave.  327 Dec 02 2020 05:58 AM less congested sidewalks. no extensions More secure bike parking. More bike parking suitable for bike trailers, cargo bikes, bakfiets, etc. The current parking ignores the needs of a growing segment of the biking population-families.  328 Dec 01 2020 08:36 PM protected bike lanes through intersections more set backs on new construction; no (reduced) parking;				
protected bicycle parking for cargo bikes that many families are now purchasing  323 Dec 02 2020 03:30 PM  Air filtration machines.  More physical separation and signage, especially at intersections ensure that the bike rings don't impede pedestrians  Signage, paint to remind pedestrians (and people parking cars) of the bike path. Many  More obstacles for cars, for motorcycles trying to endanger lives by driving inthe segregated bike lanes.  327 Dec 02 2020 11:33 AM  no reminders for people to look before crossing the cycle track!  Anything to make the area more livable, on a human scale. Shop, walk, cycle, sit, smell a flower. Talk to your neighbours, give directions to tourists. No more drive here, park (often with a wheelchair sticker that allows you to block the mobility of others ie at the foot of Chester), go into a restaurant, leave.  329 Dec 02 2020 05:58 AM  less congested sidewalks. no extensions More secure bike parking. More bike parking suitable for bike trailers, cargo bikes, bakfiets, etc. The current parking ignores the needs of a growing segment of the biking population-families.  n/a  protected bicycle parking for cargo bikes, bakfiets, etc. The current parking ignores the needs of a growing segment of the biking population-families.  n/a  protected bike lanes through intersections more set backs on new construction; no (reduced) parking;	224	Doc 03 2020 12:00 AM		n/o
323 Dec 02 2020 06:44 PM many families are now purchasing n/a 324 Dec 02 2020 03:30 PM Air filtration machines. More physical separation and signage, especially at intersections ensure that the bike rings don't impede pedestrians Signage, paint to remind pedestrians (and people parking cars) of the bike path. Many step into the bike path unsafely. More obstacles for cars, for motorcycles trying to endanger lives by driving inthe segregated bike lanes.  326 Dec 02 2020 11:33 AM no reminders for people to look before crossing the cycle track!  Anything to make the area more livable, on a human scale. Shop, walk, cycle, sit, smell a flower. Talk to your neighbours, give directions to tourists. No more drive here, park (often with a wheelchair sticker that allows you to block the mobility of others ie at the foot of Chester), go into a restaurant, leave.  327 Dec 02 2020 10:558 AM less congested sidewalks. no extensions More secure bike parking. More bike parking suitable for bike trailers, cargo bikes, bakfiets, etc. The current parking ignores the needs of a growing segment of the biking population- families.  protected bike lanes through intersections nore set backs on new construction; no (reduced) parking;	321	Dec 03 2020 12.09 AIVI		II/a
More physical separation and signage, especially at intersections on the specially at intersections on the special of the bike path of the bike path. Many step into the bike path unsafely.  More obstacles for cars, for motorcycles trying to endanger lives by driving inthe segregated bike lanes.  328 Dec 02 2020 11:33 AM no reminders for people to look before crossing the cycle track!  Anything to make the area more livable, on a human scale. Shop, walk, cycle, sif, smell a flower. Talk to your neighbours, give directions to tourists. No more drive here, park (often with a wheelchair sticker that allows you to block the mobility of others ie at the foot of Chester), go into a restaurant, leave.  330 Dec 02 2020 10:17 AM Chester), go into a restaurant, leave.  331 Dec 02 2020 05:58 AM less congested sidewalks. no extensions More secure bike parking. More bike parking suitable for bike trailers, cargo bikes, bakfiets, etc. The current parking ignores the needs of a growing segment of the biking population-families.  332 Dec 01 2020 08:42 PM protected bike lanes through intersections more set backs on new construction; no (reduced) parking;	322	Dec 02 2020 06:44 PM		n/a
More physical separation and signage, especially at intersections on the specially at intersections on the special of the bike path of the bike path. Many step into the bike path unsafely.  More obstacles for cars, for motorcycles trying to endanger lives by driving inthe segregated bike lanes.  328 Dec 02 2020 11:33 AM no reminders for people to look before crossing the cycle track!  Anything to make the area more livable, on a human scale. Shop, walk, cycle, sif, smell a flower. Talk to your neighbours, give directions to tourists. No more drive here, park (often with a wheelchair sticker that allows you to block the mobility of others ie at the foot of Chester), go into a restaurant, leave.  330 Dec 02 2020 10:17 AM Chester), go into a restaurant, leave.  331 Dec 02 2020 05:58 AM less congested sidewalks. no extensions More secure bike parking. More bike parking suitable for bike trailers, cargo bikes, bakfiets, etc. The current parking ignores the needs of a growing segment of the biking population-families.  332 Dec 01 2020 08:42 PM protected bike lanes through intersections more set backs on new construction; no (reduced) parking;				
324 Dec 02 2020 02:21 PM especially at intersections ensure that the bike rings don't impede pedestrians (and people parking cars) of the bike path. Many step into the bike path unsafely.  326 Dec 02 2020 01:24 PM More obstacles for cars, for motorcycles trying to endanger lives by driving inthe segregated bike lanes.  327 Dec 02 2020 12:42 PM bike lanes.  328 Dec 02 2020 11:33 AM no reminders for people to look before crossing the cycle track!  Anything to make the area more livable, on a human scale. Shop, walk, cycle, sit, smell a flower. Talk to your neighbours, give directions to tourists. No more drive here, park (often with a wheelchair sticker that allows you to block the mobility of others ie at the foot of Chester), go into a restaurant, leave.  330 Dec 02 2020 05:58 AM less congested sidewalks. no extensions More secure bike parking. More bike parking suitable for bike trailers, cargo bikes, bakfiets, etc. The current parking ignores the needs of a growing segment of the biking population-families.  331 Dec 01 2020 08:42 PM protected bike lanes through intersections no more set backs on new construction; no more set back	323	Dec 02 2020 03:30 PM		n/a
ensure that the bike rings don't impede pedestrians Signage, paint to remind pedestrians (and people parking cars) of the bike path. Many step into the bike path unsafely.  More obstacles for cars, for motorcycles trying to endanger lives by driving inthe segregated bike lanes.  7/2  7/3  7/3  7/3  7/3  7/3  7/3  7/3	324	Dec 02 2020 02:21 PM	• • •	n/a
Signage, paint to remind pedestrians (and people parking cars) of the bike path. Many step into the bike path unsafely.  More obstacles for cars, for motorcycles trying to endanger lives by driving inthe segregated bike lanes.  7 Dec 02 2020 12:42 PM bike lanes.  8 Dec 02 2020 11:33 AM no reminders for people to look before crossing the cycle track!  Anything to make the area more livable, on a human scale. Shop, walk, cycle, sit, smell a flower. Talk to your neighbours, give directions to tourists. No more drive here, park (often with a wheelchair sticker that allows you to block the mobility of others ie at the foot of Chester), go into a restaurant, leave.  7 Dec 02 2020 10:17 AM less congested sidewalks. no extensions now a growing segment of the biking population-families.  8 Dec 01 2020 08:42 PM protected bike lanes through intersections now now construction; no now creduced parking; now and now creduced parking.			ensure that the bike rings don't impede	
people parking cars) of the bike path. Many step into the bike path unsafely.  More obstacles for cars, for motorcycles trying to endanger lives by driving inthe segregated bike lanes.  128 Dec 02 2020 11:33 AM no reminders for people to look before crossing the cycle track!!  Anything to make the area more livable, on a human scale. Shop, walk, cycle, sit, smell a flower. Talk to your neighbours, give directions to tourists. No more drive here, park (often with a wheelchair sticker that allows you to block the mobility of others ie at the foot of Chester), go into a restaurant, leave.  129 Dec 02 2020 10:17 AM less congested sidewalks. no extensions n/a  More secure bike parking. More bike parking suitable for bike trailers, cargo bikes, bakfiets, etc. The current parking ignores the needs of a growing segment of the biking population-families.  130 Dec 01 2020 08:42 PM protected bike lanes through intersections n/a more set backs on new construction; no (reduced) parking;	325	Dec 02 2020 01:27 PM	•	n/a
326 Dec 02 2020 01:24 PM step into the bike path unsafely.  More obstacles for cars, for motorcycles trying to endanger lives by driving inthe segregated bike lanes.  328 Dec 02 2020 11:33 AM no reminders for people to look before crossing the cycle track!!  Anything to make the area more livable, on a human scale. Shop, walk, cycle, sit, smell a flower. Talk to your neighbours, give directions to tourists. No more drive here, park (often with a wheelchair sticker that allows you to block the mobility of others ie at the foot of Chester), go into a restaurant, leave.  331 Dec 02 2020 05:58 AM less congested sidewalks. no extensions More secure bike parking. More bike parking suitable for bike trailers, cargo bikes, bakfiets, etc. The current parking ignores the needs of a growing segment of the biking population-families.  332 Dec 01 2020 08:42 PM protected bike lanes through intersections more set backs on new construction; no (reduced) parking;			, , , , , , , , , , , , , , , , , , , ,	
to endanger lives by driving inthe segregated bike lanes.  n/a  328 Dec 02 2020 11:33 AM no reminders for people to look before crossing the cycle track!!  Anything to make the area more livable, on a human scale. Shop, walk, cycle, sit, smell a flower. Talk to your neighbours, give directions to tourists. No more drive here, park (often with a wheelchair sticker that allows you to block the mobility of others ie at the foot of Chester), go into a restaurant, leave.  331 Dec 02 2020 05:58 AM less congested sidewalks. no extensions n/a More secure bike parking. More bike parking suitable for bike trailers, cargo bikes, bakfiets, etc. The current parking ignores the needs of a growing segment of the biking population-families.  n/a  332 Dec 01 2020 08:42 PM protected bike lanes through intersections n/a more set backs on new construction; no (reduced) parking;	326	Dec 02 2020 01:24 PM	, , , , , , , , , , , , , , , , , , , ,	n/a
328 Dec 02 2020 11:33 AM no reminders for people to look before crossing the cycle track!! n/a  Anything to make the area more livable, on a human scale. Shop, walk, cycle, sit, smell a flower. Talk to your neighbours, give directions to tourists. No more drive here, park (often with a wheelchair sticker that allows you to block the mobility of others ie at the foot of Chester), go into a restaurant, leave. n/a  331 Dec 02 2020 05:58 AM less congested sidewalks. no extensions More secure bike parking. More bike parking suitable for bike trailers, cargo bikes, bakfiets, etc. The current parking ignores the needs of a growing segment of the biking population-families. n/a  332 Dec 01 2020 08:42 PM protected bike lanes through intersections more set backs on new construction; no (reduced) parking;				
329 Dec 02 2020 10:22 AM no reminders for people to look before crossing the cycle track!! n/a  Anything to make the area more livable, on a human scale. Shop, walk, cycle, sit, smell a flower. Talk to your neighbours, give directions to tourists. No more drive here, park (often with a wheelchair sticker that allows you to block the mobility of others ie at the foot of Chester), go into a restaurant, leave. n/a  331 Dec 02 2020 05:58 AM less congested sidewalks. no extensions More secure bike parking. More bike parking suitable for bike trailers, cargo bikes, bakfiets, etc. The current parking ignores the needs of a growing segment of the biking population-families. n/a  332 Dec 01 2020 08:42 PM protected bike lanes through intersections more set backs on new construction; no (reduced) parking;	227	Doo 02 2020 12:42 DM		nlo
reminders for people to look before crossing the cycle track!!  Anything to make the area more livable, on a human scale. Shop, walk, cycle, sit, smell a flower. Talk to your neighbours, give directions to tourists. No more drive here, park (often with a wheelchair sticker that allows you to block the mobility of others ie at the foot of Chester), go into a restaurant, leave.  n/a  Dec 02 2020 05:58 AM less congested sidewalks. no extensions More secure bike parking. More bike parking suitable for bike trailers, cargo bikes, bakfiets, etc. The current parking ignores the needs of a growing segment of the biking population-families.  Dec 01 2020 09:30 PM protected bike lanes through intersections more set backs on new construction; no (reduced) parking;	321	Dec 02 2020 12.42 PM	bike laries.	п/а
Anything to make the area more livable, on a human scale. Shop, walk, cycle, sit, smell a flower. Talk to your neighbours, give directions to tourists. No more drive here, park (often with a wheelchair sticker that allows you to block the mobility of others ie at the foot of Chester), go into a restaurant, leave.  331 Dec 02 2020 05:58 AM less congested sidewalks. no extensions n/a  More secure bike parking. More bike parking suitable for bike trailers, cargo bikes, bakfiets, etc. The current parking ignores the needs of a growing segment of the biking population-families.  332 Dec 01 2020 08:42 PM protected bike lanes through intersections more set backs on new construction; no (reduced) parking;	328	Dec 02 2020 11:33 AM	no	n/a
Anything to make the area more livable, on a human scale. Shop, walk, cycle, sit, smell a flower. Talk to your neighbours, give directions to tourists. No more drive here, park (often with a wheelchair sticker that allows you to block the mobility of others ie at the foot of Chester), go into a restaurant, leave.  331 Dec 02 2020 05:58 AM less congested sidewalks. no extensions n/a More secure bike parking. More bike parking suitable for bike trailers, cargo bikes, bakfiets, etc. The current parking ignores the needs of a growing segment of the biking population-families.  332 Dec 01 2020 08:42 PM protected bike lanes through intersections n/a more set backs on new construction; no (reduced) parking;				,
human scale. Shop, walk, cycle, sit, smell a flower. Talk to your neighbours, give directions to tourists. No more drive here, park (often with a wheelchair sticker that allows you to block the mobility of others ie at the foot of Chester), go into a restaurant, leave.  331 Dec 02 2020 05:58 AM less congested sidewalks. no extensions n/a More secure bike parking. More bike parking suitable for bike trailers, cargo bikes, bakfiets, etc. The current parking ignores the needs of a growing segment of the biking population-families.  332 Dec 01 2020 09:30 PM protected bike lanes through intersections n/a more set backs on new construction; no (reduced) parking;	329	Dec 02 2020 10:22 AM	the cycle track !!	n/a
human scale. Shop, walk, cycle, sit, smell a flower. Talk to your neighbours, give directions to tourists. No more drive here, park (often with a wheelchair sticker that allows you to block the mobility of others ie at the foot of Chester), go into a restaurant, leave.  331 Dec 02 2020 05:58 AM less congested sidewalks. no extensions n/a More secure bike parking. More bike parking suitable for bike trailers, cargo bikes, bakfiets, etc. The current parking ignores the needs of a growing segment of the biking population-families.  332 Dec 01 2020 09:30 PM protected bike lanes through intersections n/a more set backs on new construction; no (reduced) parking;			Anything to make the area more livable, on a	
to tourists. No more drive here, park (often with a wheelchair sticker that allows you to block the mobility of others ie at the foot of Chester), go into a restaurant, leave.  331 Dec 02 2020 05:58 AM less congested sidewalks. no extensions n/a  More secure bike parking. More bike parking suitable for bike trailers, cargo bikes, bakfiets, etc. The current parking ignores the needs of a growing segment of the biking population-families.  332 Dec 01 2020 09:30 PM protected bike lanes through intersections more set backs on new construction; no (reduced) parking;			human scale. Shop, walk, cycle, sit, smell a	
with a wheelchair sticker that allows you to block the mobility of others ie at the foot of Chester), go into a restaurant, leave.  331 Dec 02 2020 05:58 AM less congested sidewalks. no extensions More secure bike parking. More bike parking suitable for bike trailers, cargo bikes, bakfiets, etc. The current parking ignores the needs of a growing segment of the biking population-families.  332 Dec 01 2020 09:30 PM protected bike lanes through intersections more set backs on new construction; no (reduced) parking;			, -	
block the mobility of others ie at the foot of Chester), go into a restaurant, leave.  331 Dec 02 2020 05:58 AM less congested sidewalks. no extensions n/a  More secure bike parking. More bike parking suitable for bike trailers, cargo bikes, bakfiets, etc. The current parking ignores the needs of a growing segment of the biking population-families.  332 Dec 01 2020 09:30 PM protected bike lanes through intersections n/a  333 Dec 01 2020 08:42 PM protected bike lanes through intersections n/a  more set backs on new construction; no (reduced) parking;				
331 Dec 02 2020 05:58 AM less congested sidewalks. no extensions n/a  More secure bike parking. More bike parking suitable for bike trailers, cargo bikes, bakfiets, etc. The current parking ignores the needs of a growing segment of the biking population-families.  332 Dec 01 2020 09:30 PM protected bike lanes through intersections more set backs on new construction; no (reduced) parking;  n/a			·	
More secure bike parking. More bike parking suitable for bike trailers, cargo bikes, bakfiets, etc. The current parking ignores the needs of a growing segment of the biking population-families.  332 Dec 01 2020 09:30 PM protected bike lanes through intersections m/a more set backs on new construction; no (reduced) parking;	330	Dec 02 2020 10:17 AM	Chester), go into a restaurant, leave.	n/a
More secure bike parking. More bike parking suitable for bike trailers, cargo bikes, bakfiets, etc. The current parking ignores the needs of a growing segment of the biking population-families.  332 Dec 01 2020 09:30 PM protected bike lanes through intersections m/a more set backs on new construction; no (reduced) parking;	331	Dec 02 2020 05:58 AM	less congested sidewalks no extensions	n/a
etc. The current parking ignores the needs of a growing segment of the biking population-families.  n/a  Dec 01 2020 09:30 PM protected bike lanes through intersections more set backs on new construction; no (reduced) parking;  n/a	001	DGG GZ ZGZG GG.GG / ((V)		11/4
a growing segment of the biking population-families.  n/a  333 Dec 01 2020 09:30 PM protected bike lanes through intersections more set backs on new construction; no (reduced) parking;  n/a				
332 Dec 01 2020 09:30 PM families. n/a  333 Dec 01 2020 08:42 PM protected bike lanes through intersections more set backs on new construction; no (reduced) parking; n/a				
Dec 01 2020 08:42 PM protected bike lanes through intersections n/a more set backs on new construction; no (reduced) parking; n/a	332	Dec 01 2020 09:30 PM		n/a
more set backs on new construction; no (reduced) parking; n/a	302			, -,
334 Dec 01 2020 08:36 PM (reduced) parking; n/a	333	Dec 01 2020 08:42 PM		n/a
	224	Dec 01 2020 08:36 DM		n/a
<b>335</b> Dec 01 2020 07:59 PM Remove the bike lanes n/a	334	DGC 01 2020 00.30 PW	(reduced) parking,	ıı/a
	335	Dec 01 2020 07:59 PM	Remove the bike lanes	n/a

## Danforth Study - Community Meeting 3 Survey

Respondents	Response Date	Other (please specify)	Tags
336	Dec 01 2020 06:40 PM	Consider the apperance of the bike/traffic seperators	n/a
337	Dec 01 2020 06:22 PM		n/a
338	Dec 01 2020 05:55 PM	Need more bike parking!! Not enough at pape and Danforth	n/a
339	Dec 01 2020 04:56 PM	The patios, in some instance, are taking a lot of space from sidewalks. Even in your photo above, there's maybe 4 feet between the end of the sidewalk patio and the edge of the sidewalk, which is nowhere enough in times of social distancing (it's likely not enough without social distancing, given the traffic on the Danforth in the summer).	n/a
340	Dec 01 2020 04:55 PM	Physically raised bump-outs at every intersection.	n/a





## Q 47.Do you have any other comments or suggestions?

Answered 759

Skipped 1768

Respondents	Response Date	Responses	Tags
	i i	Danforth continue to become a true representation of	Ĭ
		how beautiful the neighbourhood really is. MORE ART	
1	Jan 24 2021 07:46 PM	ALWAYS, WE COULD USE SOME MORE CHEER!	n/a
	I 04 0004 04 47 DM	the area needs way more bike parking. Sometimes I go	
	Jan 24 2021 04:47 PM	and can't find anywhere to park my bike	n/a
		at the cost of everything else is the problem. Find ways to support the neighbourhood and guide change while	
3	Jan 24 2021 12:55 PM	still allowing it.	n/a
		something" constantly block the bicycle lanes (and	
		sometimes the walking lanes) with total impunity and	
4	Jan 24 2021 11:47 AM	disregard for the rightful users.	n/a
		Toronto for what it is, a major through street with a	
		frequent transit line underneath. Responsible policy	
		would be to allow this line to densify like is beginning to	
5	Jan 23 2021 07:29 PM	happen in the west of the Bloor line. We need growth nodes like we are seeing at Islington Centre in areas	n/a
	0411 25 202 1 07 .25 1 W	Developing and improving this area is very exciting, but	II/a
		only so long as it preserves and expands the feeling of	
		community. Having the area grow at a rapid pace or by	
6	Jan 23 2021 02:05 PM	a large amount could have a negative effect on this and	n/a
		the bike lanes all the way to Danforth road or even	
7	Jan 23 2021 12:12 PM	better, Birchmount.	n/a
		already too much traffic last year. □	
		Less automobile parking. If desperately needed then	
8	Jan 22 2021 09:51 PM	incorporate to the basement of new developments. But it's still inducing demand.	n/a
	0411 22 202 1 00.0 1 1 W	place than along one of Toronto's few subway lines?	II/G
9	Jan 22 2021 09:15 PM	Mid rise only is not very forward thinking.	n/a
		the area is so popular and has been for 30 years! It did	
		not need a major make-over, just a few tweeks on the	
		sidewalks. I do not feel it is good use of my tax dollar to	
		spend a lot on these things, especially when the city	
		has significant budget problems. Spend the money on	
		more recreational programs for children. I also think the process was highly biased and pre-determined and only	
10	Jan 22 2021 06:21 PM	gives the illusion of being community driven. Alternative	n/a
11	Jan 22 2021 05:03 PM	Thanks for doing this!	n/a
		Limit chain restaurants and cafes. Prioritise/fund	,
12	Jan 22 2021 01:08 PM	independent cafes and restaurants.	n/a
42	Jan 22 2021 12:07 PM	community composting for apartment buildings. Farmers markets.	n/o
13	Jan 22 2021 12.07 PM	Danforth study should be stretch up to vic Park to	n/a
14	Jan 22 2021 11:00 AM	ensure diversity and encourage to unify the community	n/a
	Jan 22 2021 11100 / 1111	and and and an ago to anny the community	. ,, 🛥

Respondents	Response Date	Responses	Tags
		participate in these processes are the people who are already lucky enough to live in the area. Those who are priced out, have no voice in this process. I'm a local	
A.F.	lan 22 2024 40:44 AM	homeowner but want to act as a voice for those who can't live here. I know City Planning already does this,	nla
15	Jan 22 2021 10:44 AM	but you're going to have a lot of homeowners in Playter	n/a
16	Jan 22 2021 07:56 AM	Would like to extend bike lanes east of Victoria Park	n/a
		improved, but overall I feel it's a step in the right direction. By-laws around e-bikes need to be reexamined. Too many of them zooming along the bike lanes - very dangerous. Road rules for how cars and bicycles are supposed to interact need to be clarified. I don't think cyclists should be encouraged to merge with traffic. Please keep the bike lanes! I'm biking to work this winter to cut down on transmission of the virus and the bike lanes help! Pedestrians are still not used to having cyclists on the Danforth - they are constantly in my way even though I follow traffic rules, have lights	
17	Jan 22 2021 06:55 AM	etc. But I think people juat need time to get used to the	n/a
18	Jan 22 2021 01:04 AM	Emphasize that the pilot is an opportunity to learn and improve, then tweak the design.	n/a
19	Jan 22 2021 12:20 AM	perhaps reconsidering the network of one-way street adjacent/parallel to Danforth could provide better traffic flow and reduced volumes on Danforth. Cars are not going away. We need to accommodate them in ways that do not create more pollution with idling in traffic.   Eating a meal with motor vehicles immediate adjacent, either driving or parked is not conducive to a pleasant atmosphere. Sidewalk cafes are great, but it does not make sense to me to place eating areas on the street	n/a
	Odi 22 2021 12.20 7 W	infrastructure to support a greater density. There isn't much capacity in the schools (look at the number of portables there). Furthermore, the traffic is already really tough. I agree that we can promote the use of more subways, but we find that we still need to drive to many places in Toronto. Furthermore, there will be	II/U
20	Jan 21 2021 09:56 PM	issues for parking for the increased number of cars with	n/a
21	Jan 21 2021 09:44 PM	along danforth now and have discovered new shops that I would have never stopped my car for.	n/a
22	Jan 21 2021 09:34 PM	I think this project was a great start and look forward to seeing how this evolves over time.	n/a
23	Jan 21 2021 04:45 PM	made it nearly impossible to navigate by car. It is confusing, time-consuming, traffic-choked, and parking or even stopping is impossible. I used to park and walk -	n/a

Respondents	Response Date	Responses	Tags
		Streets element, but I didn't see anywhere to insert	
		them in that section. □	
		1) Cycle Track use by non-cyclists is a huge problem.	
		Everyday, and increasingly so now that it's winter, I see	
		people walking or running in the cycle track. This is	
		extremely dangerous for both cyclists and others.	
		2) Use of cycle tracks by motorized scooters such as	
		Vespas etc. See above. VERy dangerous. □	
		□	
		3) There have been a few instances where planters and	
		bollards have been pushed/fallen into the cycle track.	
		Again, dangerous. □	
		4) Winter maintenance of the cycle track: not terrible,	
		but not great either. This needs to be monitored and	
		cared for properly. After I recent snowfall (like, a couple	
		of days after), I encountered patches there were still	
		very icy, or where planters and bollards had been	
		kicked into the lane. □	
		E) The east west traffic light at Danfarth and Carlow	
		5) The east-west traffic light at Danforth and Carlaw	
		(crossing Carlaw) is a TRICK light unless you press the	
		button (which now says not to press it unless for	
0.4	L 04 0004 00 00 DM	auditory signal). It regularly will flash the hand and	,
24	Jan 21 2021 03:26 PM	count down to zero only to turn back to the walking	n/a
		Thank you for the opportunity to comment on the	
25	Jan 21 2021 12:25 PM	Danforth Study.	n/a
		Keep up the great work!and bring this to other Main	
26	Jan 21 2021 11:16 AM	Streets in the City.	n/a
		publicly-accessible washrooms (for eg perhaps a 24/7	
		store/restaurant could be paid by the city to make their	
		washroom available to everyone)□	
27	Jan 21 2021 09:48 AM	-consider trying to improve/add connections/access	n/a
		Great work on the pilot! Danforth looked amazing this	
28	Jan 20 2021 09:32 PM	summer	n/a
		about the many Green P parking lots in the area.□	
		I'd like to see the cycle track and complete street design	
		extended past Victoria Park and as far east as possible	
		along Danforth. It's a matter of equity. □	
29	Jan 20 2021 08:44 PM	Thank you.	n/a
		buildings! If we build more 8-9 storey, next it will be 10+,	
		then 20+ and so on. We must keep the casual,	
30	Jan 20 2021 05:14 PM	community feeling alive on Danforth.	n/a
		manage to incorporate old-fashioned streetlamps,	
		please remember to use warm lighting in them. Using	
31	Jan 20 2021 04:30 PM	bright white light undoes the entire effect. Cheers!	n/a
		J	

Respondents	Response Date	Responses	Tags
	·	Coxwell to Victoria Park Study will be integrated into this	
		study as it currently seems to be redundant to overlap	
32	Jan 20 2021 03:04 PM	that earlier study.	n/a
33	Jan 20 2021 02:07 PM	Maximizing density around subway stations.	n/a
		Bike boxes where Danforth bike lanes meet other bike	,
34	Jan 20 2021 02:00 PM	lanes (or just more bike boxes in general)	n/a
35	Jan 20 2021 12:17 PM	and cannot pass other bikes. Keep the flexible flags and lines. I have been riding my bike to work downtown for over 5 years everyday, I appreciate the delineated bike lanes, but find the concrete curbs a hazard for both pedestrians, bikes and people exiting their vehicles.	n/a
	Jan 20 2021 12.17 1 W	park you can't open the doors, pedestrians walk out into	II/a
		bike traffic constantly. business access decreased too much. I hate to go to one of the best areas in my neighborhood, I dont walk drive or cycle there. its a nightmare to navigate or shop in. Put the bike lanes on Cosburn, Broadview to Cosburn and to Woodbine Ave.	
36	Jan 20 2021 11:50 AM		n/a
37	Jan 20 2021 11:15 AM	awareness that they must be mindful of pedestrians crossing Danforth. Many do NOT slow down, and our stroller has been close to being hit by negligent cyclists.	n/a
38	Jan 20 2021 09:58 AM	More cycling connections	n/a
00	0011 20 2021 00.00 7 W	great year for the Danforth. Let's build on this in 2021	11/4
39	Jan 20 2021 07:50 AM	and beyond.	n/a
		,	
40	Jan 19 2021 10:42 PM	no	n/a
41	Jan 19 2021 09:38 PM	what are the arrangements for heavy snow removal from the Danforth with the next streetscape? with the low rise barriers and bike lanes appears to me that might be a problem	n/a
42	Jan 19 2021 09:02 PM	approached this whole study from the standpoint of assuming densification is bad. Planning needs to stop catering solely to wealthy, white, single family home owners and get its collective head out of its ass.	n/a
42	OGIT 13 2021 03.02 FIVI	and vibrant community adjacent to the Danforth and the subway. Please take advantage of it. Go beyond the bare minimum you are showing here and don't be afraid to take on the single family homeowners who live beside subway stations. It has been 52 years since the subway was built. It is outrageous that there are still	II/ G
43	Jan 19 2021 08:20 PM	single family houses beside virtually all of the stations potentially effect businesses, business owners and	n/a
44	Jan 19 2021 02:54 PM	landowners should be contacted as well just because some don't live on the Danforth doesn't mean it won't	n/a

Respondents Response Date	Responses	Tags
	Danforth while stopping the current provincial	
	government from elbowing in and giving developers	
<b>45</b> Jan 19 2021 02:46 PM	what they want - e.g. Yonge/Eglinton.	n/a
	Danforth as it is safe. I also have met friends for dinner	
	etc on the Danforth since the implementation of bike	
	lanes whereas I never frequented the Danforth before.	
	I have concerns about t car congestion - especially	
<b>46</b> Jan 19 2021 08:49 AM	east of Woodbime heading east. THe lanes are	n/a
	I not only do shopping on the danforth and for leasure	
	but thats also my way to cycle to and from work and feel	
<b>47</b> Jan 19 2021 08:19 AM	much safer with the separated lanes!	n/a
	our city for the next century. I hope that planners and	
	officials are not short sighted during this process and	
40 0004 07 07 714	will realistically assign density allowances that will	
<b>48</b> Jan 18 2021 07:27 PM	reflect our current and future needs alike.	n/a
10 1 10 0001 00 07 711	sunlight on Queen Street West is devastating. I would	,
<b>49</b> Jan 18 2021 06:07 PM	not want that to happen to the Danforth.	n/a
	before the transformation . Now it's a go to ( at least ore	
FO I 40 0004 05 00 DM	pandemic!)for shopping , restaurants and cycling . It's	
<b>50</b> Jan 18 2021 05:33 PM	beautiful!	n/a
E4 lon 10 2021 05:20 DM	Futured the hills lange aget of Victoria Dayle	2/2
<b>51</b> Jan 18 2021 05:30 PM	Extend the bike lanes east of Victoria Park	n/a
	pilot, I rarely visited the Danforth. It was unpleasant to	
	get to, and felt unsafe for cyclists and pedestrians. Now, I find it one of the most exciting places in the city. I can't	
<b>52</b> Jan 18 2021 05:21 PM	wait to see which streets get "the Danforth Treatment"	n/a
32 3aii 10 2021 03.211 W	wait to see which streets get the Damorth Treatment	II/a
<b>53</b> Jan 18 2021 05:15 PM	Smaller bike lanes.	n/a
66 641 16 262 1 66.16 1 W	Citianol bino larico.	11/4
<b>54</b> Jan 18 2021 11:39 AM	not at the moment	n/a
	calls when opening their doors to traffic. □	117 -
	Cyclists cannot be seen when making a right hand turn	
	due to the parked cars. □	
<b>55</b> Jan 18 2021 11:09 AM	How do you solve these issues? There are some	n/a
	pedestrians on the Danforth and I have witnessed	
	multiple near misses with bikes and pedestrians. In	
	Vancouver they do it right, please look at how they do it.	
<b>56</b> Jan 18 2021 10:17 AM	The best example was the off Broadway bike route.	n/a
	Complete Streets project. As a resident of the Danforth	
	near Coxwell Ave, the transformation and improvement	
	to the area was breathtaking and improved my sense of	
<b>57</b> Jan 18 2021 10:12 AM	community, wellbeing, and desire to support local	n/a
	plans? Perhaps it is too soon to be considering delivery	
	robots on sidewalks, self driving vehicle issues, electric	
	car charging areas, alternative energy infrastructure on	
<b>58</b> Jan 17 2021 11:27 PM	buildings and the impact of solar/wind/geothermal, on	n/a

Respondents	Response Date	Responses	Tags
		innovation to permit better cycling and more patios	
		they were key to revitalizing the area during COVID.	
59	Jan 17 2021 04:00 PM	Keep up the good work!	n/a
		I've ever seen in this stretch. The changes really	
		boosted positive feelings of my neighbourhood's	
		'liveability'. Loved seeing people in the outdoor dining patios at nighttime, seeing families using the new lanes.	
60	Jan 17 2021 12:13 AM	These changes affected a sense that my area	n/a
	0411 17 2021 12:10 7 (W)	project through the city with very faint consultation. Not	11/4
		everyone in the city rides a bike. Some of us have to	
61	Jan 16 2021 09:18 PM	drive because we work far away and need our cars to	n/a
		side, please. there is no room to walk in front of the	
62	Jan 16 2021 05:52 PM	bank.	n/a
		I think the Dfo is heading in the right direction. Thank	
63	Jan 16 2021 03:46 PM	you!	n/a
	1 40 0004 04 45 DM	Ensure construction is on danforth and does not require	,
64	Jan 16 2021 01:45 PM	appropriation of existing single family homes	n/a
6E	Jan 16 2021 01:43 PM	Ensure mid rise buildings are only along the danforth to protect residential neighbourhoods	n/a
65	Jan 10 2021 01.43 FW	is being proposed and the impact it will have on	11/a
		infrastructure. Reduced sunlight from taller buildings.	
		We are already being faced with a proliferation of	
66	Jan 16 2021 12:16 PM	laneway houses in the neighbourhood. I like what has	n/a
		Keep up the good work!! Let's make the Danforth the	
67	Jan 15 2021 11:22 PM	best street in Toronto Yonge Street who?	n/a
		Please do not let Metrolinx cut into our green space, the	
68	Jan 15 2021 08:17 PM	ravine.	n/a
00	I 45 0004 04:04 DM	implemented. And making this neighbourhood an even	/ -
69	Jan 15 2021 04:01 PM	better place to live, work & play.	n/a
70	lan 15 2021 02:32 PM	You're doing great! Keep it up!!	n/a
70	Jan 13 2021 02.32 1 W	Yonge was a night and day difference. Much better	II/a
		experience on Danforth with the bike lanes separating	
71	Jan 15 2021 02:21 PM	diners from drivers.	n/a
		physical infrastructure ( ie. concrete, planters, stone	
		etc.) vs. Temporary solutions (ie. paint, flimsy bollards,	
72	Jan 15 2021 01:34 PM	jersey barriers, signs)	n/a
		Please make it permanent, for people to use and enjoy,	
73	Jan 15 2021 12:44 PM	as world class public space!	n/a
		international example of a "walkable city." I believe it	
74	Jan 15 2021 12:18 PM	would build on the historical character of this community and keep it from being a "transit corridor" for cars.	n/a
74	Jan 13 2021 12.10 FW	people's assessment would be on how these changes	11/a
		today affected them, and if they would have done	
		anything differently. Without a transit plan associated	
75	Jan 15 2021 08:36 AM	with this, increasing density is going to drive me away.	n/a

Respondents	Response Date	Responses	Tags
	45 0004 07 04 414		,
76	Jan 15 2021 07:31 AM	Please keep the bike lanes these chances will have. Please consider the entire life	n/a
		cycle of everything you're bringing in. There is a high	
77	Jan 15 2021 07:03 AM	need for more parks and greenery in the area.	n/a
• • • • • • • • • • • • • • • • • • • •	0411 10 2021 07.00 AW	need for more parks and greenery in the area.	II/a
78	Jan 14 2021 09:22 PM	Not at this time.	n/a
79	Jan 14 2021 08:17 PM	Protected cycle paths are literally saving my life.	n/a
		Ave, it's caused traffic chaos and I go less often even	
80	Jan 14 2021 07:08 PM	though I live in the neighborhood.	n/a
		housing as possible in this well connected	
81	Jan 14 2021 05:59 PM	neighbourhood.	n/a
		make it real, make it a permanent investment not	
		something that "falls apart" cause it's done cheaply like	
82	Jan 14 2021 05:16 PM	so much else in Toronto	n/a
		bikepath this summer several times. We discovered a	
0.2	Jan 14 2021 05:15 PM	lot of new stuff in that area because of it – we would not have visited otherwise.	n/o
63	Jan 14 2021 05.15 PW		n/a
		wider without street parking. Car free sections would add to the patio space and remove issues around	
84	Jan 14 2021 04:55 PM	pedestrians and safety around bike lanes.	n/a
04	0411 14 2021 04.00 1 W	redevelop the area post-pandemic. Don't let loud-	II/ G
		spoken business owners convince council that these	
		changes will hurt their profits, because that has proven	
85	Jan 14 2021 04:00 PM	to be the opposite of what actually happens in cases	n/a
		that it will become a permanent thing!!!! It has added	
86	Jan 14 2021 03:36 PM	SO much to our neighbourhood!!!!!	n/a
87	Jan 14 2021 01:00 PM	encourage density	n/a
		ones could come and go each day/week would be	
		awesome. Include a permanent seating area and an	
00	Jan 13 2021 09:56 PM	shade/umbrellas. As a use for dead boulevard space	nlo
00	Jan 13 2021 09.30 PW	like beside the shoppers drug mart at Ellerbeck. building types over an attachment to the appearance of	n/a
89	Jan 13 2021 09:36 PM	the neighborhood in the past.	n/a
	0dii 10 2021 00.00 1 W	would you start a study like this there. Why wouldn't	III/G
		you go further east where it is less developed and	
		needs much more improvement. It feels ludicrous to	
		start changing the environment when the past few years	
		have seen new parking lots, green areas, planters, etc.	
90	Jan 13 2021 03:40 PM	Leave it be. You did it. Stop already. and move east	n/a
		garbage bins that are NOT designed for mega-	
		households and that clutter up and block the side-walks	
91	Jan 13 2021 01:13 PM	on garbage days and we need to increase planting of	n/a

Respondents	Response Date	Responses	Tags
		seem low even with the mid-rise model given the	
		access to transit and amenities. Allowing more flexible	
00	lon 12 2021 10:21 AM	zoning in the single family home area to allow small	2/2
92	Jan 13 2021 10:21 AM	multi-units in addition to the Avenue planning could help daughter to live by herself along the Danforth and there	n/a
		are not enough tall condos being built along the	
93	Jan 13 2021 10:19 AM	Danforth!	n/a
94	Jan 13 2021 10:18 AM	I've written a lot in other sections, so nope!	n/a
05	lon 12 2021 05:06 AM	Concern for local small business survival	2/2
95	Jan 13 2021 05:06 AM	given the sites urban location and proximity to mass	n/a
		transit. Increased densities should be suggested. This	
		is an opportunity for the city to build increase the	
		population in desirable neighbourhoods. I understand	
		the desire for building diversity, however anything less	
96	Jan 12 2021 09:05 PM	than a midrise building will do little to benefit the city	n/a
		years. It's changed a lot since then and is transitioning	
		to a gentrified neighborhood for the wealthy few that can afford to purchase a home here. We need more	
		affordable housing options, particular for home	
97	Jan 12 2021 07:52 PM	ownership, to foster a strong and diverse community	n/a
		Increasing housing/jobs density around subway stations	
98	Jan 12 2021 07:45 PM	should be the top priority.	n/a
		on connecting the city east to west. I've seen many	
		more cyclists (lots of kids) enjoy riding along the	
20	1 40 0004 05 04 DM	Danforth. This should be a model for many other	,
99	Jan 12 2021 05:34 PM	corridors across the city. Physically separate lanes	n/a
		summer or 2020. The timing couldn't have been better given the Covid crisis. Keep what's there and keep it	
100	Jan 12 2021 05:01 PM	going!	n/a
		parking reductions for larger developments at major	
101	Jan 12 2021 04:37 PM	intersections and subway nodes.	n/a

Respondents	Response Date	Responses	Tags
		i ne current setup is incredibly dangerous. As a driver, i	
		feel unsafe parking my car on the Danforth. When i get	
		out of my car, i feel like I'm going to be hit by a vehicle.	
		There have been several occasions where huge trucks	
		barrel across the road blaring on their horns and near	
		skim people getting out of their cars, including me (and	
		I'm careful). Making right hand turns is also dangerous -	
		when cars are parked and a vehicle is making a right-	
		hand turn (or left for that matter), it's blind and that puts	
		the cyclists at risk (many of them zip by and the drivers	
		simply cannot see them coming, for the parked cars are	
		blocking their line of sight)!! The wide turns for the	
		vehicles are ridiculous. this setup is not at all friendly	
		towards seniors; when a senior citizen has to get out of	
		a parked vehicle and onto the sidewalk, they have a	
		barrier to go over, which is difficult AND they have to be	
		so mindful of the cyclists whizzing by - again, this is SO	
		dangerous for our older population and the cyclists.	
		This design is also failing the children of our	
		neighborhoods; when they get out of parked cars, they	
		swing their doors open and this becomes dangerous!!!	
		They can never get out of the vehicles on the driver's	
		side, they have to be so incredibly vigilant when getting	
		out of the vehicle on the passenger side - the barrier,	
		the cycliststhey're vulnerable and at risk from both	
		sides of the vehicle. You'll saythen, don't take the	
		carwalk. That's not the point. I have three kids,	
		elderly family and a dog and we NEED to drive to	
102	Jan 12 2021 12:58 PM	different places and the current setup for drivers (and	n/a
		how do we get from the dismal/bleak experience that is	
		the present Danforth to the ten (20?) years time that	
		this plan will entail. □	
		For example, there is an immediate and pressing	
		concern of lots of empty storefronts. This was	
		happening before the present virus crisis. The	
		store/building owners – whose property is increasing in	
		value year over year – are 'sitting' on these properties	
		until blocks are sold to build condos. Is this in the Plan?	
		This is what is happening across the city, for example	
		the Beaches and west Little Italy□	
		Dut no one is naine to invest in The Douglanth if the	
		But no one is going to invest in The Danforth if the	
		street looks like a tired and dated strip mall. This does	
		not attract visitors. □	
		NA/Inite the hills to be a superior to the solution of the	
		While the bike lanes are great, the cyclists are not	
400	Inn 40 0004 40 40 DM	stopping to shop! It is still a drive-through area. □	
103	Jan 12 2021 12:48 PM		n/a

Respondents Res	sponse Date	Responses	Tags
		the summer! Areas previously lacking in vitality became engaging with the patios, greenery and people enjoying to walk.	n/a
<b>105</b> Jan	12 2021 12:13 PM	neighbourhood and the city to not push for a change to the Official Plan which would allow for high rise buildings on a subway line, especially when a second line will be coming. High rises are not the enemy. Lack	n/a
<b>106</b> Jan		Please keep the bike lanes and work to find a balance with motorists.	n/a
<b>107</b> Jan		NO MORE CONDOS!	n/a
<b>108</b> Jan	12 2021 10:52 AM	the neighbourhood and are boring. There is beautiful historic building on the danforth and I'm sick and tired of seeing toronto torn down for some ugly condo,	n/a
<b>109</b> .lan		I love this neighborhood and nave been living here for the past 2 years. I love that I have access to amenities such as healthcare, food, recreation, transit - all within a walking distance. We are very lucky to have that here and I think more people in Toronto should be able to live in such neighborhoods. I'm happy that we are thinking about increasing affordable housing in this community and I'm in support of more density in this neighborhood.   But as I have stated throughout the survey, the development should be spread out further North and South of the Danforth. Medium-density housing (duplexes/triplexes/walk-ups/3-4 stories buildings) should be allowed to be built throughout the neighborhood. It should not be limited only along the Danforth. I feel that limiting the development to only along the Danforth will impact the human-scale and character of the street. If we are able to spread out the development across Rivderdale, we can limit the scale throughout the neighborhood by adding soft density, retaining the character and human-scale (3-4 stories) of the entire neighborhood. I know that there will likely be a lot of pushback from homeowners North/South of the Danforth but I don't think that adding walk-ups of 3-4 stories will impact the character of their neighborhood. Some of these homes are already massive and resemble the size of medium density housing.	n/a
<b>109</b> Jan			n/a

Respondents Response Date	Responses	Tags
	automobile congestion. You are now forcing two lanes of traffic into one (although before, not everyone used	
	the curb-side lanebecause of parked carssome of	
	us did). Now, if you have someone turning left at a non-	
	regulated intersection, it backs up traffic for blocks as	
	they wait for a break in oncoming traffic, which,	
	because of reduced lanes, sometimes is a long ways	
	off. Traffic is horrible. If you don't know how to bike on a main street, don't use it. There are alternative routes.	
	I use the main street, but when I bike with my wife (who	
	isn't as experienced as I) we use the backroads. □	
	Also, don't have affordable (low-income or subsidized)	
	housing. Further east (where we live) there are lots of	
	issues with shootings and murders in the affordable	
	housing areas. We want our neighbourhoods to be	
	safer. □	
<b>110</b> Jan 12 2021 10:34 A	M Also, how will the infrastructure deal with the new influx	n/a
110 Jan 12 2021 10.34 F	M Also, how will the infrastructure deal with the new influx the transition zones. This will not provide affordable	II/a
<b>111</b> Jan 12 2021 10:17 A	·	n/a
711 Gail 12 2021 10111 7	with the adjacent Danforth sites to make larger and	11,7 CA
	deeper sites appropriate for significantly taller and more	
	dense buildings. If shadows remain a consideration and	
	are respected, then this will add more housing to the	
<b>112</b> Jan 12 2021 10:02 A	, ,	n/a
	Danforth and for including the east end of the Danforth	
	out to Victoria Park - often neglected. The bike lanes	
	are wonderful but a bit narrow! and pedestrians have not gotten used to looking for traffic in the bike lanes	
	before they step off the sidewalk. I have been in many	
<b>113</b> Jan 12 2021 09:41 A		n/a
	street just to meet arbitrary density projections and	
	quotas. The Danforth is one of the last unspoilt parts of	
	the city, the last thing we need is another King St East	
<b>114</b> Jan 12 2021 12:02 A	,	n/a
	Because right now it only works because we are not at	
	full city capacity, driving along the Danforth will become	
	a nightmare if and when people go back to their offices	
	and have to drive to work. This project works if you can divert the traffic elsewhere and improve public	
<b>115</b> Jan 11 2021 10:26 F		n/a
5411 11 2521 10:201	absurdly small. The best way to provide affordable	. ,, 🛥
	housing is to build so much of it that it saturates the	
<b>116</b> Jan 11 2021 10:25 F		n/a

Respondents	Response Date	Responses	Tags
117	Jan 11 2021 10:13 PM	street so it is used by many people and reducing the lanes are making more problematic to drive on the Danforth and since you aren't in the mood to drive people who live here use the bikes and makes more road and bikes congested. Also, cleaning it is important and business has to be more accountable about their cleanliness of their business outside and inside please use health inspectors!!!  Alsopest controlrats around business or people	n/a
		fact that previously regular patios were not always full, there is a serious bottleneck with pedestrians colliding with servers and customers coming and going and waiting for tables. I prefer inside as less exhaust smell, traffic and people noise.   The park anytime is a very small gain for a smaller number of cars verses single lane rush hour pushed	
118	Jan 11 2021 09:52 PM	into the residential areas. Without the unnecessary	n/a
119	Jan 11 2021 09:51 PM	local councillors will continue to keep us informed to the progress. Thank you.	n/a
120	Jan 11 2021 09:27 PM	consider allowing more laneway housing and tiny houses in backyards. I dont have a laneway, I would add a tiny house to rent if it were allowed.	n/a
121	Jan 11 2021 09:20 PM	Golden Mile for 20-30+ storey buildings because of an LRT, but heaven forbid we shade the backyards of the single-family homes within crawling distance of subway stations. Don't waste this opportunity, make a real effort to accommodate growth and transit-oriented development by allowing dense, high-rise development near the subway stations, and mid-rise buildings the rest of the way with no stepbacks and standard floorplates to allow for faster and cheaper development along the Danforth. For an area that's had a subway for	n/a

Respondents	Response Date	Responses	Tags
		reduce flooding and manage water, which would also	
		make public areas more appealing to people.   □	
		Also, would love to see public art that is led and created	
		by communities significant to the area. There needs to	
		be art and interpretive elements created by Indigenous	
		folks, and people from the different cultural	
		backgrounds that make up the Danforth (not just Greek!)□	
		Also, I was disappointed to see Indigenous presence	
		noted in the presentation as one tick on the timeline,	
		ending with Treaty 13. This was, and remains, Indigenous land - these are lands subject to the Dish	
		With One Spoon wampum agreement, and the shared	
		and unsurrendered territories of multiple Indigenous	
		peoples. It would be great to see the planning team	
		incorporate this fact meaningfully in the understanding and contextualization of the planning area, rather than	
		focusing so intensely and solely on buildings from the	
122	Jan 11 2021 09:15 PM	early 1900s. What does it mean when we are planning	n/a
		neighbourhood should only accommodate a maximum	
		of mid-rise buildings an area with higher order transit (line 1 subway) and a potential second line coming	
		(downtown relief line, aka Ontario line). This does not	
		plan for the future growth of the city and ensures this	
		area will continue to become more and more	
		homogeneous and "exclusive" as property prices continue to rise. High rise buildings can be done right	
		and allows the neighbourhood to remain accessible to a	
123	Jan 11 2021 08:44 PM	wider range of family types. Affordable housing	n/a
	1 44 0004 00 00 514	Sorry, no. I think that everyone is doing their best to	,
124	Jan 11 2021 08:32 PM	make this work. I love the Danforth!	n/a
		No one wants big developers to destroy our community with high rises. I support mid-rise development	
125	Jan 11 2021 08:31 PM	prioritizing subways stations: Broadview and Pape.	n/a
		must stop urban sprawl and the only way to do this is to	
126	Jan 11 2021 08:24 PM	densify. Let's do it smartly. But let's do it!	n/a

Respondents	Response Date	Responses	Tags
	·	redeveloped, and we will lose the character that the	
		existing older buildings, and uses in those buildings	
		bring to The Danforth. □	
		I understand we need additional space to house	
		residents. □	
		But allowing for basically the wholesale destruction of	
		many of the older buildings on this street to meet a	
		planning ideology I think is sad. This is one of our great	
		streets for strolling, dining, and street life. And getting	
		rid of the old buildings and replacing them with a sea of	
		new, soulless buildings is going to ruin the Danforth. □	
		The City of Toronto back in the 1970s, worked to	
		preserve our inner city neighborhoods, while allowing	
		for intensification where it made sense, and fit the	
		character of the neighborhood. Now these very areas	
		that were protected from over development, are under	
		threat by our very own planning rules now. It makes no	
		sense.	
407	lon 11 2021 00:10 DM	Larente Dienning needs to understand that Tarente's	n/o
127	Jan 11 2021 08:10 PM	Toronto Planning needs to understand that Toronto's	n/a
128	Jan 11 2021 07:48 PM	There should be a plan to keep the bike lanes clear of garbage as well as snow and ice in the winter.	n/a
120	Jan 11 2021 07.40 FW	parkettes and parking above the subway to walk to	II/a
		schools and get about. Less crowed than the danforth,	
129	Jan 11 2021 07:45 PM	safer for kids. Not a place to build housing.	n/a
120	0411 11 2021 07.10 1 101	carer for fittee. Not a place to balla floading.	II/G
130	Jan 11 2021 07:43 PM	Don't let the cars push the people off the danforth.	n/a
		1 1	
131	Jan 11 2021 07:39 PM	Sunlight sunlight	n/a
		community with fresh, modern and inclusive community	
132	Jan 11 2021 07:27 PM	and transportation design!	n/a
		the city, and its surrounding neighborhoods. Traffic	
		flows as a result of changes up/down feeder streets,	
		speeds and safety in neighborhoods as an example.	
		Although not directly part of the Danforth Study area,	
		opportunities to incorporate key areas just north of the	
		Danforth to achieve the same density and economic	
400		objectives by encouraging development at Pape at	,
133	Jan 11 2021 07:16 PM	Pape Village and at Donlands and O'Conner, which	n/a
404	lon 11 2021 06:50 DM	One false move from a driver, and they take out 40	n/c
134	Jan 11 2021 06:58 PM	people. only a matter of time. You know it's true too.	n/a
		green spaces are worth protecting and investing in.	
125	Jan 11 2021 06:43 PM	More water features, green spaces, trees, public gardens, etc. should be part of the plan.	n/a
135	Jan 11 2021 00.43 PM	I am really worried that higher buildings will take away	11/d
136	Jan 11 2021 04:13 PM	from the overall neighbourhood feel that exists now.	n/a
130	Jan 11 2021 04.13 PM	mont the overall heighbourhood feet that exists flow.	ıııa

Respondents	Response Date	Responses	Tags
		Danforth first. Let's not let parasitic developers and	
		other's who profit off the misery of others ruin the future	
137	Jan 11 2021 03:59 PM	of our neighbourhood	n/a
		think 6 stories should be the maximum. It changes the	
		light on the street - the street scape - and the density	
420	Jan 11 2021 03:57 PM	crowds the sidewalks and will actually make driving	2/2
130	Jan 11 2021 03.57 PW	impossible and cycling more of a challenge. Don't do it.	n/a
139	Jan 11 2021 03:30 PM	N/A	n/a
		and people oriented. In other words, a city to live in.	
		My biggest concern is high rise buildings. Too much	
140	Jan 11 2021 03:03 PM	congestion follows these and they tend to be ugly.	n/a
		disabled/wheelchair & other-accessible units on the	
		ground floor and eliminate the need for elevators on	
		mid-rise buildings going up to 5 storeys in order to create more square footage for housing. OR only have	
141	Jan 11 2021 02:03 PM	a maximum 1 elevator depending on the amount of	n/a
141	0411 11 2021 02:00 1 W	a maximum i dievator depending on the amount of	II/G
142	Jan 11 2021 12:37 PM	N/a	n/a
		is going to change our neighbourhood and not for the	
		better. Condos moving in changes everything and	
		brings in higher commercial rents which can harm small	
442	Jan 11 2021 12:16 PM	business. Also, the character of the neighbourhood can	n/a
143	Jan 11 2021 12.10 PW	be completely changed and hurt as a result. Very at the waterfront. The Danforth works well the way it is,	II/a
		why can't development happen in neighborhoods that	
144	Jan 11 2021 12:13 PM	aren't working, to revitalize them?	n/a
		no to affordable housing. Does not fit the area. It will kill	,
145	Jan 11 2021 11:02 AM	the Danforth.	n/a
		Loved the changes to Danforth. Hope to see them	
146	Jan 10 2021 10:11 PM	become permanent!	n/a
		Priority is to convince business owners the ideas are	
147	Jan 10 2021 05:26 PM	good for them. Please keep moving forward.	n/a
		spaces of danforth during the Pilot have really	
		transformed Danfort for the better. The extended patios make the street feel more relaxed, dare I say fun. It is a	
		great thing to see and would be a shame to see	
		removed. I am very weary of future development of	
148	Jan 10 2021 03:59 PM	residential condominiums on the Danforth. If they are	n/a
. 10		I am so happy the city is examining this and making this	
149	Jan 10 2021 03:25 PM	neighbourhood more livable!	n/a
		Danforth neighborhoods with Beaches area. Still	
		aggressive driving at Woodbine/Danforth. Need to focus	
		on cleaning up dilapidated conditions on Danforth east	
450	Ion 40 0004 04:00 DM	of Main St to Victoria Park. The Main/Danforth	n/s
150	Jan 10 2021 01:30 PM	intersection is creepy yet this is near the GO station. I	n/a

Respondents	Response Date	Responses	Tags
rtoopondonto	rtoopenee Bate	to connect the Danforth to beaches or trails like Taylor	I ago
		Creek that would be great. The bike lanes on Woodbine	
151	Jan 10 2021 01:24 PM	are welcome for safety reasons but it's not really an	n/a
101	0411 10 2021 011211 W	get close to an intersection the arrows suggest I can	1170
		keep riding through, even though I should be slowing	
		down and checking for motorists and pedestrians.	
		Because I drive as well as ride it makes me nervous to	
		think how many cyclists barrel through without a	
		thought. Perhaps small bumps in the bike lane to	
152	Jan 10 2021 12:34 PM	remind of a potential slow down. Also if EBikes are	n/a
102	Jan 10 2021 12.3+1 W	creating a beautiful, resilient, safe, climate friendly city	11/4
		that prioritizes people over cars. We need more of	
		these projects. Thanks to the city and to the local	
152	Jan 10 2021 12:09 PM	councillor and community advocates!	n/a
193	Jan 10 2021 12.09 FW	should be extended north of Danforth to the subway line	11/a
		lands. This is especially obvious at Chester and Arundel	
		near where I live (Fulton and Arundel). This may require	
		, , , , , , , , , , , , , , , , , , , ,	
		the addition of physical/visual dividing elements where the residential areas begin. □	
		uie residentiai areas begin.⊔	
154	Jan 10 2021 11:58 AM	I would also be in favour of 2/3/4 plex units either by	n/a
104	Jan 10 2021 11.50 AW	unaffordablity is at an all time high. we need to embrace	11/a
		development and not be afraid of change. wider	
		sidewalks, taller buildings, more housing, brings better	
		bsuinesses, better jobs, and creates vibrant	
155	Jan 10 2021 11:45 AM	neighbourhoods. if we challenege development we will	n/a
133	Jan 10 2021 11.43 AW	history you can see walking down the street. Small	II/a
		unique businesses that have served the community for	
		decades. You cannot manufacture that. You cannot	
		"plan" to build that. This city has allowed developers to	
		destroy our neighbourhoods. Everything that is great	
		about Toronto is dying off. Our ravines, our canopy,	
		small restaurants and shops, all pushed out by	
		developers. There are already Dollarstores on every	
		corner but NO LONGER a place to get your boots	
		mended. Why bother banning plastic bags if every block	
		in Toronto sells enough plastic crap to fill Lake Ontario	
		in one day? Never mind the promise of new green	
		spaces, how about looking after the spaces that already	
		exist? Our ravines are DYING. Our city is OVERRUN	
156	Jan 10 2021 10:46 AM	with invasive trees. Every time there is construction,	n/a
130	0411 10 2021 10.40 AIVI	There needs to be more calm and quiet spaces in the	11/4
157	Jan 10 2021 09:56 AM	area.	n/a
197	Jan 10 202 1 09.30 AW	ai Ga.	11/a

Respondents	Response Date	Responses	Tags
		unsafe for drivers at present also ban on licencing for	
		bars, liquor and cannabis stores in the area and	
		incentives for development and preserving small	
		businesses and more kids, youth, seniors and cultural	
450	L 00 0004 44 50 DM	programs and safe and affordable houses aswell as	,
158	Jan 09 2021 11:50 PM	reduced taxes on houses and affordable safe housing	n/a
		the Danforth Avenue (40-50%), which provides an	
450	lan 00 2024 00:52 DM	opportunity for incentives for smart, attractive, new businesses	nlo
159	Jan 09 2021 09:53 PM		n/a
		In an ideal world, we would all cycle or walk around the Danforth□	
		The reality is that this is Canada. Bike lanes are not	
		even used much except for 2 to 4 months in the	
		summer. We must drive cars given the distances	
		between everything, the climate and the realistic fact	
		that we will not likely see full public transit in the GTA in	
		our lifetimes. The Danforth is a major thoroughfare for	
		people living the east end but working in the core.	
		That's just a fact. Thinking that we can make the trip	
		miserable enough for motorists so we can all smoke	
		weed and cycle like hippies around the city is just	
		delusional idealism. Sorry. We need to prioritize	
		motorists on the Danforth, do our best to accommodate	
		and make safe the commute for cyclists in the limited	
		months that they cycle to work, and accept that. We	
		need to stop wasting so much money trying to please	
		boisterous cyclists and idealists. □	
		I am all for beautifcation, increasing patios, trees,	
		flowers, art, and sensible safety measures, but NOT	
		when it prioritizes one group over another base on	
		idealistic ideology. Sorry again. □	
		This idealistic plan is to me a 90% disaster and waste of	
		funds that has really just ruined the Danforth. I avoid it as much as I can. $\square$	
		Give the road back to those who need it: motorists.	
		Make it safe by having sharing arrows for cyclists etc,	
160	Jan 09 2021 09:18 PM	and better signage. But this way we have lost access to	n/a
100	0011 00 2021 00:10 1 W	i loved the pilot and have never in my life felt so safe	11/4
161	Jan 09 2021 07:44 PM	cycling the danforth	n/a
101	55.7 55 252 1 57.11 1 W	Singapore grants cards to people who require them to	.,, .,
162	Jan 09 2021 06:51 PM	wand at the crosswalk post to give more time to cross	n/a
102	55.7 55 252 1 55.51 1 W	housing /"transition builds" on the north!!! I do not want	. 1/ G
		this anywhere near our still relatively quiet residential	
		street! This will cause HUGE problems! We don't want	
163	Jan 09 2021 05:33 PM	to walk out and see nothing but buildings!	n/a
	2021 00:00 1 111		. ,, =
164	Jan 09 2021 05:24 PM	Public washrooms	n/a
.01	Jan. 33 2021 301217 W		. " ~

Respondents Response Date	Responses	Tags
	Like European cities that have car-free zones, at least	
165 Jan 09 2021 04:38 PM		n/a
	family, above a store, and in a tower. My mother and	
	grandfather and most of my friends grew up here.□	
	We shouldn't let the NIMBYs stop us from changing for	
<b>166</b> Jan 09 2021 03:36 PM	·	n/a
	zones. This would kill this neighbourhood. Our schools,	
	transit, and green spaces are far above capacity. It	
<b>167</b> Jan 09 2021 01:20 PM	,	n/a
	cookie cutter value engineered cheap storefronts that do not enliven the space. The Danforth has a unique	
	vibrant community and feeling that must be maintained.	
	Shadow study/ wind studies on the street would be	
	critical to ensure that the streetscape remains pleasant	
	for walking around, enjoying a cup of coffee and casual	
	interactions with neighbours. Consider a shorter height	
	allowance on the south side of the street to allow for	
	more sunlight. So many Toronto streets have been	
	rendered totally unpleasant because of larger	
	developments - destroying neighborhoods in the process. Please do not allow our precious east end to	
	fall to the same destructive powers that have all but	
	destroyed areas of the west end ie ballot street between	
	sherbourne and St. George, Yonge and Eglintin, Queen	
	St west. These areas were wonderfully vibrant with	
	unique character, and are now dead soulless spaces	
	without character.	
	Roncesvales, Danforth, Bloor St West (b/w Runnymede	
<b>168</b> Jan 09 2021 01:07 PM	· ·	n/a
	danforth and will use every drop of my energy to protest	
<b>169</b> Jan 09 2021 12:34 PM	, , , , , , , , , , , , , , , , , , , ,	n/a
<b>170</b> Jan 09 2021 11:24 AM	I hope what happens of Danforth is expanded city-wide	n/a
474 lon 00 2021 00:50 AA	A NO	2/0
171 Jan 09 2021 09:59 AM	NO Allow small industry and small biz (breweries, coffee	n/a
<b>172</b> Jan 09 2021 09:07 AM	· ·	n/a
172 Gail 60 2021 60.07 740	limit areas for homeless to congregate making outdoor	TI/G
<b>173</b> Jan 09 2021 09:06 AM		n/a
	street detours is a direct result of UNUSED bike lanes	
	(northbound mostly). Re: woodbine bike lanes, the cons	
<b>174</b> Jan 09 2021 04:57 AM	· ·	n/a
	rents and taxes have ensured that the area is a	
475 1, 00 0004 40 40 40	revolving door. How do other large cities attract and	/ -
<b>175</b> Jan 09 2021 12:10 AM	maintain businesses?	n/a

Keep individualism going, conformity and strict rules stifles creativity, respect and inspiration.  Adding density to Danforth should not even be considered until the Downtown Relief Line is running! environmentally friendly, especially not to litter.  Recommend street lights in the ground that light up (have these in Ghent, Belgium. These light up the sides of building at street level) vs common streetlights here that face down, which just shine light on a plain sidewalk. Makes a city feel magical at night.  Love the bike lanes.  More cobblestones please, esp in the parks.  Thank you for seeking community feedback. great, physically-distanced way to get around - BUT the infrastructure has to be there for it to be safe.  I am in love with the Danforth bike lanes. They are awesome!  to preserve the heritage and appeal of this Main St. area. Sunlight is key draw - maintain this on both sides of the street and increase it further on south side, where there are more empty storefronts due to lack of traffic.  Do not allow overbuilding or eyesores (there are many especially highlighted during the pandemic, are more green spaces, affordable housing, supporting small businesses, and safe biking. All planning moving forward on the Danforth should be people-focused, not said these changes were temporary are going to provide a MAJOR traffic jam when we are back to mugging, general safety. Added network of community watch and other means to deter the stated above would be beneficial.  across the city. Increase square footage restrictions on existing detached and semi lots, and make it easier to divide into apartments.  The Danforth is way better than it was just a few years ago, We need to keep going, and to make it possible for any presented by the back Kore was the refer.	Respondents	Response Date	Responses	Tags
Adding density to Danforth should not even be considered until the Downtown Relief Line is running! environmentally friendly, especially not to litter.   Recommend street lights in the ground that light up (have these in Ghent, Belgium. These light up the sides of building at street level) vs common streetlights here that face down, which just shine light on a plain sidewalk. Makes a city feel magical at night.   Love the bike lanes.   More cobblestones please, esp in the parks.   Thank you for seeking community feedback. great, physically-distanced way to get around - BUT the infrastructure has to be there for it to be safe.  I am in love with the Danforth bike lanes. They are awesome!  To preserve the heritage and appeal of this Main St. area. Sunlight is key draw - maintain this on both sides of the street and increase it further on south side, where there are more empty storefronts due to lack of traffic. Do not allow overbuilding or eyesores (there are many especially highlighted during the pandemic, are more green spaces, affordable housing, supporting small businesses, and safe biking. All planning moving forward on the Danforth should be people-focused, not said these changes were temporary are going to provide a MAJOR traffic jam when we are back to mugging, general safety. Added network of community watch and other means to deter the stated above would be beneficial.  Across the city. Increase square footage restrictions on existing detached and semi lots, and make it easier to divide into apartments.  The Danforth is way better than it was just a few years ago. We need to keep going, and to make it possible for			,	
considered until the Downtown Relief Line is running! environmentally friendly, especially not to litter.   Recommend street lights in the ground that light up (have these in Ghent, Belgium. These light up the sides of building at street level) vs common streetlights here that face down, which just shine light on a plain sidewalk. Makes a city feel magical at night.   Love the bike lanes.   More cobblestones please, esp in the parks.   Thank you for seeking community feedback.  great, physically-distanced way to get around - BUT the infrastructure has to be there for it to be safe.  I am in love with the Danforth bike lanes. They are awesome!  to preserve the heritage and appeal of this Main St. area. Sunlight is key draw - maintain this on both sides of the street and increase it further on south side, where there are more empty storefronts due to lack of traffic.  181 Jan 08 2021 12:18 PM  Do not allow overbuilding or eyesores (there are many especially highlighted during the pandemic, are more green spaces, affordable housing, supporting small businesses, and safe biking. All planning moving forward on the Danforth should be people-focused, not said these changes were temporary are going to provide a MAJOR traffic jam when we are back to mugging, general safety. Added network of community watch and other means to deter the stated above would be beneficial.  185 Jan 08 2021 10:43 AM  186 Jan 08 2021 10:43 AM  And the means to deter the stated above would be beneficial.  Across the city. Increase square footage restrictions on existing detached and semi lots, and make it easier to divide into apartments.  The Danforth is way better than it was just a few years ago. We need to keep going, and to make it possible for	176	Jan 08 2021 11:32 PM	· · · · · · · · · · · · · · · · · · ·	n/a
environmentally friendly, especially not to litter.  Recommend street lights in the ground that light up (have these in Ghent, Belgium. These light up the sides of building at street level) vs common streetlights here that face down, which just shine light on a plain sidewalk. Makes a city feel magical at night.  Love the bike lanes.  More cobblestones please, esp in the parks.   More cobblestones please, esp in the parks.   More cobblestones please, esp in the parks.   More cobblestones please, esp in the parks.  More cobblestones please, esp in the parks.   More cobblestones please, esp in the parks.   More cobblestones please, esp in the parks.   More and the parks.   More cobblestones please, esp in the parks.   More and the parks.   More and unit at his one basis.   More and unit at his one basis.   More and one and unit at his one basis.   More and one and unit at his one basis.   More and angeal angeal of this More and angeal angeal of the parks.   More and unit angeal angeal angeal of the parks.   More and unit angeal angeal angeal of the parks.   More and unit angeal angeal a				
Recommend street lights in the ground that light up (have these in Ghent, Belgium. These light up the sides of building at street level) vs common streetlights here that face down, which just shine light on a plain sidewalk. Makes a city feel magical at night.   Love the bike lanes.   More cobblestones please, esp in the parks.   More cobblestones please, esp in the parks.   Thank you for seeking community feedback.  great, physically-distanced way to get around - BUT the infrastructure has to be there for it to be safe.   I am in love with the Danforth bike lanes. They are awesome!  to preserve the heritage and appeal of this Main St. area. Sunlight is key draw - maintain this on both sides of the street and increase it further on south side, where there are more empty storefronts due to lack of traffic.   The Danforth should be people-focused, not said these changes were temporary are going to provide a MAJOR traffic jam when we are back to nugging, general safety. Added network of community watch and other means to deter the stated above would be beneficial.  The Danforth is way better than it was just a few years ago. We need to keep going, and to make it possible for	177	Jan 08 2021 08:42 PM	_	n/a
(have these in Ghent, Belgium. These light up the sides of building at street level) vs common streetlights here that face down, which just shine light on a plain sidewalk. Makes a city feel magical at night.   Love the bike lanes.   More cobblestones please, esp in the parks.   Thank you for seeking community feedback. great, physically-distanced way to get around - BUT the infrastructure has to be there for it to be safe.   I am in love with the Danforth bike lanes. They are awesome!   to preserve the heritage and appeal of this Main St. area. Sunlight is key draw - maintain this on both sides of the street and increase it further on south side, where there are more empty storefronts due to lack of traffic. Do not allow overbuilding or eyesores (there are many especially highlighted during the pandemic, are more green spaces, affordable housing, supporting small businesses, and safe biking. All planning moving forward on the Danforth should be people-focused, not said these changes were temporary are going to provide a MAJOR traffic jam when we are back to mugging, general safety. Added network of community watch and other means to deter the stated above would be beneficial.  across the city. Increase square footage restrictions on existing detached and semi lots, and make it easier to divide into apartments.  The Danforth is way better than it was just a few years ago. We need to keep going, and to make it possible for			environmentally friendly, especially not to litter.	
(have these in Ghent, Belgium. These light up the sides of building at street level) vs common streetlights here that face down, which just shine light on a plain sidewalk. Makes a city feel magical at night.   Love the bike lanes.   More cobblestones please, esp in the parks.   Thank you for seeking community feedback. great, physically-distanced way to get around - BUT the infrastructure has to be there for it to be safe.  I am in love with the Danforth bike lanes. They are awesome!  to preserve the heritage and appeal of this Main St. area. Sunlight is key draw - maintain this on both sides of the street and increase it further on south side, where there are more empty storefronts due to lack of traffic.  Do not allow overbuilding or eyesores (there are many especially highlighted during the pandemic, are more green spaces, affordable housing, supporting small businesses, and safe biking. All planning moving forward on the Danforth should be people-focused, not said these changes were temporary are going to provide a MAJOR traffic jam when we are back to mugging, general safety. Added network of community watch and other means to deter the stated above would be beneficial.  across the city. Increase square footage restrictions on existing detached and semi lots, and make it easier to divide into apartments.  The Danforth is way better than it was just a few years ago. We need to keep going, and to make it possible for			Decembered street lights in the ground that light up	
of building at street level) vs common streetlights here that face down, which just shine light on a plain sidewalk. Makes a city feel magical at night.   Love the bike lanes.   More cobblestones please, esp in the parks.   Image: More cobblestones please, esp in the parks.   Thank you for seeking community feedback.   great, physically-distanced way to get around - BUT the infrastructure has to be there for it to be safe.  I am in love with the Danforth bike lanes. They are awesome!  I am in love with the Danforth bike lanes. They are awesome!  I are a. Sunlight is key draw - maintain this on both sides of the street and increase it further on south side, where there are more empty storefronts due to lack of traffic.  181 Jan 08 2021 12:18 PM Do not allow overbuilding or eyesores (there are many especially highlighted during the pandemic, are more green spaces, affordable housing, supporting small businesses, and safe biking. All planning moving forward on the Danforth should be people-focused, not said these changes were temporary are going to maid these changes were temporary are going to mugging, general safety. Added network of community watch and other means to deter the stated above would be beneficial.  185 Jan 08 2021 10:48 AM ebeneficial.  The Danforth is way better than it was just a few years ago. We need to keep going, and to make it possible for				
that face down, which just shine light on a plain sidewalk. Makes a city feel magical at night.   Love the bike lanes.   More cobblestones please, esp in the parks.   Thank you for seeking community feedback. great, physically-distanced way to get around - BUT the infrastructure has to be there for it to be safe.  I am in love with the Danforth bike lanes. They are awesome!  I am in love with the Danforth bike lanes. They are awesome!  I am os 2021 02:42 PM awesome!  I an in love with the Danforth bike lanes. They are awesome!  I are a Sunlight is key draw - maintain this on both sides of the street and increase it further on south side, where there are more empty storefronts due to lack of traffic.  Do not allow overbuilding or eyesores (there are many especially highlighted during the pandemic, are more green spaces, affordable housing, supporting small businesses, and safe biking. All planning moving forward on the Danforth should be people-focused, not said these changes were temporary are going to maid these changes were temporary are going to provide a MAJOR traffic jam when we are back to mugging, general safety. Added network of community watch and other means to deter the stated above would be beneficial.  Agross the city. Increase square footage restrictions on existing detached and semi lots, and make it easier to divide into apartments.  The Danforth is way better than it was just a few years ago. We need to keep going, and to make it possible for			,	
sidewalk. Makes a city feel magical at night.  Love the bike lanes.  More cobblestones please, esp in the parks.   More cobblestones please, esp in the parks.   More cobblestones please, esp in the parks.   More cobblestones please, esp in the parks.   More cobblestones please, esp in the parks.   More cobblestones please, esp in the parks.   More cobblestones please, esp in the parks.   More cobblestones please, esp in the parks.   More cobblestones please, esp in the parks.   More cobblestones please, esp in the parks.   More cobblestones please, esp in the parks.   More cobblestones please, esp in the parks.   More cobblestones please, esp in the parks.   More cobblestones please, esp in the parks.   More deate parks.   More deate please, esp in the parks.   More deate please, esp in			,	
Love the bike lanes.     Love the bike lanes.			· ·	
More cobblestones please, esp in the parks.     More cobblestones please, esp in the parks.				
More cobblestones please, esp in the parks.     Thank you for seeking community feedback.   n/a great, physically-distanced way to get around - BUT the infrastructure has to be there for it to be safe.   n/a			Love the bike lanes. □	
Thank you for seeking community feedback. great, physically-distanced way to get around - BUT the infrastructure has to be there for it to be safe.  I am in love with the Danforth bike lanes. They are awesome!  180 Jan 08 2021 02:42 PM  To preserve the heritage and appeal of this Main St. area. Sunlight is key draw - maintain this on both sides of the street and increase it further on south side, where there are more empty storefronts due to lack of traffic.  Do not allow overbuilding or eyesores (there are many especially highlighted during the pandemic, are more green spaces, affordable housing, supporting small businesses, and safe biking. All planning moving forward on the Danforth should be people-focused, not said these changes were temporary are going to provide a MAJOR traffic jam when we are back to mugging, general safety. Added network of community watch and other means to deter the stated above would be beneficial. across the city. Increase square footage restrictions on existing detached and semi lots, and make it easier to divide into apartments.  The Danforth is way better than it was just a few years ago. We need to keep going, and to make it possible for				
great, physically-distanced way to get around - BUT the infrastructure has to be there for it to be safe.  I am in love with the Danforth bike lanes. They are awesome!  I am in love with the Danforth bike lanes. They are awesome!  to preserve the heritage and appeal of this Main St. area. Sunlight is key draw - maintain this on both sides of the street and increase it further on south side, where there are more empty storefronts due to lack of traffic.  The Danforth is way better than it was just a few years ago. We need to keep going, and to make it possible for			More cobblestones please, esp in the parks. □	
great, physically-distanced way to get around - BUT the infrastructure has to be there for it to be safe.  I am in love with the Danforth bike lanes. They are awesome!  I am in love with the Danforth bike lanes. They are awesome!  to preserve the heritage and appeal of this Main St. area. Sunlight is key draw - maintain this on both sides of the street and increase it further on south side, where there are more empty storefronts due to lack of traffic.  The Danforth is way better than it was just a few years ago. We need to keep going, and to make it possible for				
180 Jan 08 2021 07:20 PM  Infrastructure has to be there for it to be safe.  I am in love with the Danforth bike lanes. They are awesome!  to preserve the heritage and appeal of this Main St. area. Sunlight is key draw - maintain this on both sides of the street and increase it further on south side, where there are more empty storefronts due to lack of traffic.  181 Jan 08 2021 12:18 PM  Do not allow overbuilding or eyesores (there are many especially highlighted during the pandemic, are more green spaces, affordable housing, supporting small businesses, and safe biking. All planning moving forward on the Danforth should be people-focused, not said these changes were temporary are going to provide a MAJOR traffic jam when we are back to mugging, general safety. Added network of community watch and other means to deter the stated above would be beneficial.  184 Jan 08 2021 10:48 AM  By Jan 08 2021 10:48 AM  The Danforth is way better than it was just a few years ago. We need to keep going, and to make it possible for	178	Jan 08 2021 08:34 PM	Thank you for seeking community feedback.	n/a
l am in love with the Danforth bike lanes. They are awesome!  to preserve the heritage and appeal of this Main St. area. Sunlight is key draw - maintain this on both sides of the street and increase it further on south side, where there are more empty storefronts due to lack of traffic.  Do not allow overbuilding or eyesores (there are many especially highlighted during the pandemic, are more green spaces, affordable housing, supporting small businesses, and safe biking. All planning moving forward on the Danforth should be people-focused, not said these changes were temporary are going to provide a MAJOR traffic jam when we are back to n/a mugging, general safety. Added network of community watch and other means to deter the stated above would be beneficial.  185 Jan 08 2021 10:48 AM across the city. Increase square footage restrictions on existing detached and semi lots, and make it easier to divide into apartments.  The Danforth is way better than it was just a few years ago. We need to keep going, and to make it possible for				
to preserve the heritage and appeal of this Main St. area. Sunlight is key draw - maintain this on both sides of the street and increase it further on south side, where there are more empty storefronts due to lack of traffic.  181 Jan 08 2021 12:18 PM Do not allow overbuilding or eyesores (there are many especially highlighted during the pandemic, are more green spaces, affordable housing, supporting small businesses, and safe biking. All planning moving forward on the Danforth should be people-focused, not said these changes were temporary are going to provide a MAJOR traffic jam when we are back to mugging, general safety. Added network of community watch and other means to deter the stated above would be beneficial.  184 Jan 08 2021 10:48 AM be beneficial.  185 Jan 08 2021 10:43 AM increase square footage restrictions on existing detached and semi lots, and make it easier to divide into apartments.  The Danforth is way better than it was just a few years ago. We need to keep going, and to make it possible for	179	Jan 08 2021 07:20 PM		n/a
to preserve the heritage and appeal of this Main St. area. Sunlight is key draw - maintain this on both sides of the street and increase it further on south side, where there are more empty storefronts due to lack of traffic.  181 Jan 08 2021 12:18 PM  Do not allow overbuilding or eyesores (there are many especially highlighted during the pandemic, are more green spaces, affordable housing, supporting small businesses, and safe biking. All planning moving forward on the Danforth should be people-focused, not said these changes were temporary are going to provide a MAJOR traffic jam when we are back to mugging, general safety. Added network of community watch and other means to deter the stated above would be beneficial.  183 Jan 08 2021 10:48 AM  184 Jan 08 2021 10:48 AM  across the city. Increase square footage restrictions on existing detached and semi lots, and make it easier to divide into apartments.  The Danforth is way better than it was just a few years ago. We need to keep going, and to make it possible for			I	
area. Sunlight is key draw - maintain this on both sides of the street and increase it further on south side, where there are more empty storefronts due to lack of traffic.  181 Jan 08 2021 12:18 PM  Do not allow overbuilding or eyesores (there are many especially highlighted during the pandemic, are more green spaces, affordable housing, supporting small businesses, and safe biking. All planning moving forward on the Danforth should be people-focused, not said these changes were temporary are going to provide a MAJOR traffic jam when we are back to mugging, general safety. Added network of community watch and other means to deter the stated above would be beneficial.  184 Jan 08 2021 10:48 AM  across the city. Increase square footage restrictions on existing detached and semi lots, and make it easier to divide into apartments.  The Danforth is way better than it was just a few years ago. We need to keep going, and to make it possible for	180	Jan 08 2021 02:42 PM		n/a
of the street and increase it further on south side, where there are more empty storefronts due to lack of traffic.  Do not allow overbuilding or eyesores (there are many especially highlighted during the pandemic, are more green spaces, affordable housing, supporting small businesses, and safe biking. All planning moving forward on the Danforth should be people-focused, not said these changes were temporary are going to provide a MAJOR traffic jam when we are back to mugging, general safety. Added network of community watch and other means to deter the stated above would be beneficial.  184 Jan 08 2021 10:48 AM be beneficial.  185 Jan 08 2021 10:43 AM divide into apartments.  The Danforth is way better than it was just a few years ago. We need to keep going, and to make it possible for			, , , , , , , , , , , , , , , , , , , ,	
there are more empty storefronts due to lack of traffic.  Do not allow overbuilding or eyesores (there are many especially highlighted during the pandemic, are more green spaces, affordable housing, supporting small businesses, and safe biking. All planning moving forward on the Danforth should be people-focused, not said these changes were temporary are going to provide a MAJOR traffic jam when we are back to mugging, general safety. Added network of community watch and other means to deter the stated above would be beneficial.  184 Jan 08 2021 10:48 AM be beneficial.  185 Jan 08 2021 10:43 AM The Danforth is way better than it was just a few years ago. We need to keep going, and to make it possible for				
181 Jan 08 2021 12:18 PM Do not allow overbuilding or eyesores (there are many n/a especially highlighted during the pandemic, are more green spaces, affordable housing, supporting small businesses, and safe biking. All planning moving forward on the Danforth should be people-focused, not said these changes were temporary are going to provide a MAJOR traffic jam when we are back to mugging, general safety. Added network of community watch and other means to deter the stated above would be beneficial.  184 Jan 08 2021 10:48 AM be beneficial.  185 Jan 08 2021 10:43 AM increase square footage restrictions on existing detached and semi lots, and make it easier to divide into apartments.  The Danforth is way better than it was just a few years ago. We need to keep going, and to make it possible for				
especially highlighted during the pandemic, are more green spaces, affordable housing, supporting small businesses, and safe biking. All planning moving forward on the Danforth should be people-focused, not said these changes were temporary are going to provide a MAJOR traffic jam when we are back to mugging, general safety. Added network of community watch and other means to deter the stated above would be beneficial.  184 Jan 08 2021 10:48 AM across the city. Increase square footage restrictions on existing detached and semi lots, and make it easier to divide into apartments.  The Danforth is way better than it was just a few years ago. We need to keep going, and to make it possible for	181	Jan 08 2021 12:18 PM	l ·	n/a
green spaces, affordable housing, supporting small businesses, and safe biking. All planning moving forward on the Danforth should be people-focused, not said these changes were temporary are going to provide a MAJOR traffic jam when we are back to m/a mugging, general safety. Added network of community watch and other means to deter the stated above would be beneficial.  184 Jan 08 2021 10:48 AM across the city. Increase square footage restrictions on existing detached and semi lots, and make it easier to divide into apartments.  The Danforth is way better than it was just a few years ago. We need to keep going, and to make it possible for	101	0411 00 2021 12.10 1 W		II/G
businesses, and safe biking. All planning moving forward on the Danforth should be people-focused, not said these changes were temporary are going to provide a MAJOR traffic jam when we are back to mugging, general safety. Added network of community watch and other means to deter the stated above would be beneficial.  184 Jan 08 2021 10:48 AM be beneficial.  185 Jan 08 2021 10:43 AM divide into apartments.  The Danforth is way better than it was just a few years ago. We need to keep going, and to make it possible for				
Jan 08 2021 11:46 AM forward on the Danforth should be people-focused, not said these changes were temporary are going to provide a MAJOR traffic jam when we are back to n/a mugging, general safety. Added network of community watch and other means to deter the stated above would be beneficial.  Jan 08 2021 10:48 AM be beneficial.  across the city. Increase square footage restrictions on existing detached and semi lots, and make it easier to divide into apartments.  The Danforth is way better than it was just a few years ago. We need to keep going, and to make it possible for				
Jan 08 2021 10:54 AM provide a MAJOR traffic jam when we are back to mugging, general safety. Added network of community watch and other means to deter the stated above would be beneficial.  Jan 08 2021 10:48 AM be beneficial.  across the city. Increase square footage restrictions on existing detached and semi lots, and make it easier to divide into apartments.  The Danforth is way better than it was just a few years ago. We need to keep going, and to make it possible for	182	Jan 08 2021 11:46 AM		n/a
mugging, general safety. Added network of community watch and other means to deter the stated above would be beneficial.  across the city. Increase square footage restrictions on existing detached and semi lots, and make it easier to divide into apartments.  The Danforth is way better than it was just a few years ago. We need to keep going, and to make it possible for			said these changes were temporary are going to	
watch and other means to deter the stated above would be beneficial.  184 Jan 08 2021 10:48 AM be beneficial.  across the city. Increase square footage restrictions on existing detached and semi lots, and make it easier to divide into apartments.  The Danforth is way better than it was just a few years ago. We need to keep going, and to make it possible for	183	Jan 08 2021 10:54 AM	provide a MAJOR traffic jam when we are back to	n/a
Jan 08 2021 10:48 AM be beneficial.  across the city. Increase square footage restrictions on existing detached and semi lots, and make it easier to divide into apartments.  The Danforth is way better than it was just a few years ago. We need to keep going, and to make it possible for			, 00 0 0	
across the city. Increase square footage restrictions on existing detached and semi lots, and make it easier to divide into apartments.  The Danforth is way better than it was just a few years ago. We need to keep going, and to make it possible for				
existing detached and semi lots, and make it easier to divide into apartments.  The Danforth is way better than it was just a few years ago. We need to keep going, and to make it possible for	184	Jan 08 2021 10:48 AM		n/a
Jan 08 2021 10:43 AM divide into apartments.  The Danforth is way better than it was just a few years ago. We need to keep going, and to make it possible for			·	
The Danforth is way better than it was just a few years ago. We need to keep going, and to make it possible for	405	Ion 00 2021 10:42 AM		n/o
ago. We need to keep going, and to make it possible for	105	Jan 00 2021 10.43 AW	·	II/a
			· · · · · · · · · · · · · · · · · · ·	
INDICATE OF A CONTROL OF A CONT	186	Jan 08 2021 09:47 AM	even more people to live here. Keep up the great work!	n/a
The dan do 2021 do. 11 7 am determined people to invertible. Reop up the grout work:	.00	53 55 252 1 55.47 7 NVI	The state of the state of the great work.	.,, 4
<b>187</b> Jan 07 2021 09:01 PM Thank you for your hard work :)	187	Jan 07 2021 09:01 PM	Thank you for your hard work :)	n/a
honestly hate the Danforth. I am not against cyclist but				
they need to obey the road rules. Car traffic has now			,	
increased. Cyclist could've been allocated some space			The state of the s	
188 Jan 07 2021 05:48 PM on the extra wide sidewalks danforth offers. n/a	188	Jan 07 2021 05:48 PM	on the extra wide sidewalks danforth offers.	n/a

Respondents	Response Date	Responses	Tags
		affect on quality of life for the next generations. Happy it	
		is being thought ofdon't default to short-term	,
189	Jan 07 2021 05:23 PM	solutions! Good luck.	n/a
		interesting and vibrant place to live. I like the description	
190	Jan 07 2021 12:11 PM	of trying to make it have a more European feel and agree with it. Another comparison is the core of Mexico	n/a
190	Jan 07 2021 12.111 W	initiative, but am highly concerned about the proposed	II/a
		plans to increase building heights along the Danforth.	
		When we purchased our house, this was something we	
		actually looked into (building height restrictions) as an	
		active part of our decision to live in this community. I	
		believe it would completely change/destroy the	
404	lan 07 0004 40:44 AM	neighbourhood and one of the aspects that makes this	n/a
191	Jan 07 2021 10:41 AM	neighbourhood appealing (i.e. a more quaint feel away Danforth, the maintenance of bike lanes are our key	n/a
192	Jan 07 2021 10:30 AM	concern.	n/a
.02	0411 01 2021 10100 7 HH	Nope, just want to reiterate the importance of making	1.,, 4
193	Jan 07 2021 08:08 AM	sure we fix the issues with accessibility.	n/a
		Sitting on crappy chairs, inhaling exhaust fumes on the	
194	Jan 07 2021 01:01 AM	street is no way to dine	n/a
405	L 00 0004 00-40 DM	N.	
195	Jan 06 2021 08:16 PM	No. lanes. Gerrard is picking up the slack. Who's bright Idea	n/a
		was this? I stay off the Danforth now and won't return	
196	Jan 06 2021 07:19 PM	unless they remove the bike lanes.	n/a
197	Jan 06 2021 06:02 PM	thank you	n/a
198	Jan 06 2021 04:32 PM	Thank you Thank you!!	n/a
		more stressul and i cant imagine bike use has	
		increased, i am there often and dont see many bikes and certainly bikers dont really stop to shop or eat, they	
		basically ride through the area so saying they are used	
199	Jan 06 2021 01:32 PM	to bring people to danforth to support businesses is	n/a
		· · · · · · · · · · · · · · · · · · ·	

Respondents	Response Date	Responses	Tags
		keep the street alive. Taxes are too high. BIA charges	
		are too high and most goes to administration. Not	
		enough people in the area that shop in local stores.	
		Many empty stores on the Danforth for a long time,	
		even before covid. Not enough help given to small	
		landlords that have these empty stores. It seems that	
		there is no discussion in the Study about small	
		landlords and how they can be helped to make the	
		street vibrant. More residential density would bring	
		more people in the area and this would greatly help the	
		businesses to keep the area alive. Buildings can be up	
		to 20 floors easily like they are on Danforth East and	
		also on Broadview. There should be NO stepbacks.	
		With a good architectural design this can be	
		accomplished. There should not be a focus only on bike	
		lanes etc because a lot of the cyclists go through the	
		area and do not usually stop to shop. When they do, it	
		is very minimal. They use it mainly as a thoroughfare. In	
200	Jan 06 2021 01:04 PM	order to have a vibrant Danforth area, businesses and	n/a
201	Jan 06 2021 10:10 AM	Don't screw this up. Don't let Metrolinks ruin things.	n/a
		need to leave their homes for fresh air/exercise. This	
		also made people realize that there are no public	
		washrooms accessible that are not inside a commercial	
202	Jan 06 2021 08:29 AM	space. We need public restrooms that are independent	n/a
		Danforth. parking and traffic congestion has kept some	
203	Jan 06 2021 01:34 AM	costumers to no longer shop at our store.	n/a
		The modifications so far are a great improvement to the	,
204	Jan 06 2021 12:39 AM	Danforth. We need to see more of it.	n/a
		resident of this neighbourhood I would likely sell my	
		house and leave if Danforth becomes a series of	,
205	Jan 06 2021 12:10 AM	condos high and mid sized!	n/a
		area felt too busy visually and did not have the expected	
		"cachet". I didn't feel safe crossing the road, especially	
		through the bike lanes. Driving was also nerve racking.	
		Perhaps bike lanes on one side and parking on the	
200	lan 05 2024 40:20 DM	other? Also the extended patios were a good idea but	n/a
206	Jan 05 2021 10:29 PM	sidewalks were quite crowded and made distancing	n/a
207	lan 05 2024 00:06 DM	the pilot was AMAZING! Make it (bike lanes, patios on	n/o
207	Jan 05 2021 09:06 PM	the street) permanent!	n/a
200	lan 05 2024 00:40 DM	drivers not being aware, but maybe just takes getting	n/o
208	Jan 05 2021 08:10 PM	used to	n/a
		has done your bidding well. This project creates	
		congestion, serious danger, and pushes me to	
200	lon 05 2024 07:22 DM	reconsider a trip to the danforth every time I go. It has	n/o
∠09	Jan 05 2021 07:22 PM	added stress to auto, bike and pedestrian traffic. Covid	n/a

Respondents	Response Date	Responses	Tags
	·	out some great improvements that should be	
		permanent. A much friendlier - even cosmopolitan!-	
210	Jan 05 2021 06:13 PM	streetscape. Bravo!	n/a
		input. I do not for a moment think the opinions of	
		myself or anyone else will make any differencel	
		wouldn't be surprised if there is nobody even reading	
		any of this. □	
		I have lived in this neighborhood a long time seen many	
		changes, and although on the surface, what you are	
044	1 05 0004 00 00 DM	saying in the study looks and sounds goodI think it is	,
211	Jan 05 2021 06:09 PM	all smoke and mirrors at the end of the day and that it	n/a
040	1 05 0004 04 50 DM	exclusive cyclist/pedestrian rights-of-way (i.e. to avoid	,
212	Jan 05 2021 04:59 PM	collisions with turning cars).	n/a
040	lan 05 0004 04:40 DM	taking advantage of the new improvements during the	n/s
213	Jan 05 2021 04:18 PM	nicer weather. Thank you for all of your efforts. : )	n/a
		simply by being residential and having access to transit.	
		I grew up here and have children here now. I feel like there is an excessive level of micro-management going	
		on with this type of project. If you ask people what they	
214	Jan 05 2021 04:13 PM	want, they will tell you lots of stuff. If you also tell them	n/a
217	0411 00 2021 01.10 1 W	want, they will tell you lote of stall. If you also tell them	TI/G
215	Jan 05 2021 04:05 PM	this not a village it is a major throughfare	n/a
216	Jan 05 2021 03:58 PM	no	n/a
		parts of the strip and there are clearly many	
217	Jan 05 2021 03:34 PM	opportunities for making the street a great place to be.	n/a
		turn so wide, make even my small car turn out into the	
		opposite traffic lane to avoid the traffic cone or whatever	
		you call it. You don't need to slow cars at short	
		intersections on small streets. Bowden is the one I	
218	Jan 05 2021 03:32 PM	most often use and it doesn't make sense I'm paying	n/a
040	In 05 0004 00.00 DM	actively in mind. Wider sidewalks are great - if you can	/
219	Jan 05 2021 03:06 PM	get to them.	n/a
		most important if encouraging densification. All zoning must reflect this. Otherwise I am sure you will do a good	
220	Jan 05 2021 03:05 PM	job!	n/a
220	00.00 1 W	room for large numbers of pedestrians to walk. Too	11/4
		crowded with booths, etc.	
221	Jan 05 2021 03:03 PM	Please ensure sidewalks are priorty when clearing snow	n/a
		see it keep moving in the same direction. More space	
222	Jan 05 2021 01:46 PM	for people and bikes and less for cars.	n/a
		greenery or fountains as they wouldn't get hit by graffiti.	
		Perhaps some street art that would promote Instrgram	
		photo ops. Tree planters need to be larger so they	
		receive adequate water and can deal with climate	
223	Jan 05 2021 01:28 PM	change and drought periods. Currently they appear like	n/a
			,
224	Jan 05 2021 12:52 PM	no	n/a

Respondents	Response Date	Responses	Tags
225	Jan 05 2021 12:00 PM	Increase density more lanes for cars no bike lanes	n/a
226	Jan 05 2021 11:25 AM	no	n/a
227	Jan 05 2021 11:19 AM	Stop those adult cyclists from riding on the Danforth Avenue sidewalks!	n/a
228	Jan 05 2021 11:10 AM	many of us are in distress because of COVID. I think you should delay a year and come back when the public can truly weigh in.	n/a
229	Jan 05 2021 11:08 AM	long term plans need to disregard current covid restrictions in order to provide long term livability.	n/a
230	Jan 05 2021 10:54 AM	their developments. Remember how apartments/condos used to have green frontage? Now it is all concrete to concrete - boo booo	n/a
231	Jan 05 2021 10:18 AM	Thank you for transforming our neighbourhood! Very excited about the direction things are heading.	n/a
232	Jan 05 2021 10:13 AM	Thanks for consulting. I look forward to hearing more.	n/a
233	Jan 05 2021 09:41 AM	Consider lighting, seniors ability to access, surface transit. Remove hard divisions. Traffic and cyclist must learn to share the road like in Amsterdam. Plug in stations for electric cars and bikes to charge.	n/a
234	Jan 05 2021 07:55 AM	discuss and debate matters during lockdowns and stressful times.	n/a
235	Jan 05 2021 07:48 AM	Step back for upper stories of new developments should start after 3 stories, not 5	n/a
236	Jan 05 2021 07:08 AM	and it just congested both people, bike and traffic and made it more difficult to enjoy and shop on the Danforth. Your trying to make use of space in a way it was not built to do and very porely	n/a
237	Jan 05 2021 06:58 AM	and cycling paths, green spaces and building small scale innovative mixed use residential and business projects, not huge condos	n/a
238	Jan 05 2021 12:47 AM	More bike parking rings	n/a
239	Jan 05 2021 12:32 AM	Make bike lanes permanent! Make sure they are blocked off so cars can't get into them	n/a
240	Jan 04 2021 11:04 PM	have prepared this public survey and congratulate the team on their efforts. I want to also add that accessibility and affordability should continue to be	n/a
241	Jan 04 2021 10:56 PM	□ I'm finding that so much of the recent graffiti is making me notice nearby walls that could have murals.□ Thank you for the pilot and all the improvements.	n/a
242	Jan 04 2021 10:36 PM	Declutter the sidewalks and allow higher density modern buildings.	n/a

Respondents	Response Date	Responses	Tags
		liveable. Less noise, more walking space, patio space,	J
243	Jan 04 2021 08:49 PM	greenery. I really love it! Thank you!	n/a
244	Jan 04 2021 08:18 PM	N/A	n/a
		half measures. The Danforth will only survive if there is	
		more residential capacity, otherwise the businesses on	
245	Jan 04 2021 08:13 PM	the Danforth will not survive.	n/a
		the new bike lanes are pretty dangerous. too many	
246	Jan 04 2021 07:59 PM	blind spots for cars as they make right hand turns	n/a
		answer for the development of the Danforth. A	
		promotion of the existing businesses by creating a	
247	Jan 04 2021 07:55 PM	friendly welcoming environment to outsiders to the	n/a
		Adding seating that is incorporated with art. Enjoyable	,
248	Jan 04 2021 07:49 PM	places to pause.	n/a
0.40	L 04 0004 07:44 DM	to see you are being so thoughtful in planning for the	1-
249	Jan 04 2021 07:41 PM	future.	n/a
		Street" initiative that had the Danforth as a focus for	
		significant change including adding height to buildings. The citizens of Toronto and Riverdale in particular	
250	Jan 04 2021 07:33 PM	deserve action for a change. Enough already with	n/a
200	0411 04 2021 07.001 W	descrive doublinor a change. Enough already with	II/G
251	Jan 04 2021 07:32 PM	no	n/a
		really made the Danforth a more enjoyable place to be	
		in almost every aspect. Cycling feels safer and the	
		environment is generally nicer to exist in. I personally	
252	Jan 04 2021 07:32 PM	view this pilot project to be a massive success.	n/a
		buildings going along the Danforth. We seem	
		determined to wreck everything that is human scaled in	
		our city. Also, if your building more housing, where are	
253	Jan 04 2021 07:29 PM	,	n/a
		priority to people, bicycles, rather than so many	,
254	Jan 04 2021 07:29 PM	conveniences for cars.	n/a
0==	In 04 0004 07 00 DM	impact of the plans to ensure plans are in keeping w the	(
255	Jan 04 2021 07:29 PM	city's CO2 targets.	n/a
050	lan 04 2024 07:29 DM	community. I support higher density which I believe will	n/o
∠56	Jan 04 2021 07:28 PM	add to the vibrancy of the community  Make rental cost of retail space affordable for small	n/a
257	Jan 04 2021 06:51 PM	businesses	n/a
251	Jan 04 2021 00.51 PM	มนอแาะจอะอ	n/a

Respondents	Response Date	Responses	Tags
	·	character along the Danforth to be radically altered by	
		replacing all existing two-storey commercial buildings	
		with eight- or nine-storey residences with somewhat	
		lower "transition" buildings behind them, as as seems to	
		be suggested by the drawings presented here. What a	
		short-sighted idea! The existing various small	
		businesses and restaurants along the strip are essential	
		to the vitality/life of the entire neighbourhood. Monolithic	
		seven- to nine-storey residences along the Danforth would kill interesting street life and unique businesses	
		and eating places. Instead, try to develop infill housing	
258	Jan 04 2021 06:48 PM	in the many laneways to make way for welcome	n/a
200	0411 04 2021 00.40 1 W	in the many laneways to make way for welcome	II/G
259	Jan 04 2021 06:44 PM	Keep up the good work	n/a
		development west of Pape. This will change the	
		character of the shopping district as well as of the	
260	Jan 04 2021 06:39 PM	neighborhood. At this time, this area feels like a village	n/a
		Please don't increase the density significantly without	
		including supportive infrastructure. Don't want big box	,
261	Jan 04 2021 06:38 PM	stores and expensive boutiques. Want things liveable	n/a
000	In 04 0004 00:05 DM	plants in cement) can provide more substantial	
262	Jan 04 2021 06:35 PM	greenery and shade.	n/a
		are more dangers for pedestrians and cyclists. Not sure	
263	Jan 04 2021 06:20 PM	how to address but maybe some no right turn on red signs in perpendicular streets.	n/a
203	Jan 04 2021 00.201 W	addition of bike lanes, on-street parking has become	II/a
		limited and is mostly unavailable. Drivers can not open	
		vehicle doors to get in/out because there is a chance	
		for accidents with vehicles and people. There is a	
		major obstacle and concern when it comes to	
		emergency vehicles and traffic congestion as there is	
		too much congestion and if there were an emergency,	
		emergency vehicles would be stuck trying to get to their	
		location which means extra wait time when the	
264	Jan 04 2021 06:20 PM	individual(s) needing could be in life-threating condition	n/a
		I was delighted by what was done on the Danforth this	
265	Jan 04 2021 06:15 PM	summer and hope to see it flourish.	n/a
		Danforth. Make all the features permanent! Especially	,
266	Jan 04 2021 06:10 PM	the extra patios, seating and the bike lanes.	n/a
267	Jan 04 2021 06:07 PM	A big thank you to all concerned	n/a
		Continue to stress that parking has become a problem	2
268	Jan 04 2021 06:00 PM	with all the space given up to patios and bike Lanes!	n/a
		truck double parking or parking illegally cause traffic	
		problems. Is there a way to move deliveries to non-	
269	Jan 04 2021 05:56 PM	peak hours	n/a

Respondents	Response Date	Responses	Tags
		the point and more question period for the people who	
		live hear and have their business. 10 mins was stupid	
270	Jan 04 2021 05:51 PM	and your little games were stupid.	n/a
		increasing patio space has been a great improvement. The Danforth is a principal and significant neighbourhood along with being an Avenue(def. 'A broad passageway bordered by trees'). While increasing building heights is sustainably positive, so also is maintaining the historical relevance/significance	
		of some areas to afford people the opportunity to reflect	
271	Jan 04 2021 05:50 PM	back. A city does not have to dominate all it's	n/a
272	Jan 04 2021 05:50 PM	buildings as a way of creating densification of this area. But this is only one way, and not necessarily the right way. The movement towards allowing homeowners to create secondary units (backyards, garages, space within houses) still preserves the heritage of this area, while providing what tall buildings can never provide: a sense of community. I know the names of at least 40 of my neighbours on my street. Where can you find	n/a
		strip malls in scarborough or on top of malls like the one at eglinton and Victoria park. This area is becoming congested. There's a lot of consideration and rights for bicyclists but not much in the way of responsibility. There's no law to even wear helmets. I□ My taxes seem to be paying for a lot of things that are frills and not necessarily needed. If Restaurants can't afford rent, why would they open? Many restaurants	
273	Jan 04 2021 05:43 PM	have left the Danforth and moved to pape for that	n/a
274	Jan 04 2021 05:43 PM	Please don't create a wind tunnel along the Danforth — that would just kill it.	n/a
275	Jan 04 2021 05:42 PM	Good luck battling the developers and Queen's Park.	n/a
070	In 04 0004 05:00 DM	plantings. If you want flowers, hang them from	-1-
2/6	Jan 04 2021 05:39 PM	storefronts. Or put planters in front of stores.  Any efforts to provide affordable housing and lowered	n/a
277	Jan 04 2021 05:38 PM	carbon emissions are commendable!	n/a
278	Jan 04 2021 05:36 PM	new separated bike lanes have had on my experience of the Danforth. Would love to see similar north-south corridors in the area.	n/a
270	0411 0 1 202 1 00.00 1 W	Consider some taller than mid-rise building to increase	TI/G
279	Jan 04 2021 05:35 PM	density and better utilize the subway and bike lanes.	n/a
280	Jan 04 2021 05:35 PM	A night lighting strategy could enhance public spaces at night.	n/a
281	Jan 04 2021 05:34 PM	destroy the nature of this area by allowing/encouraging taller "modern-style" buildings. I think that is a shame and is something that no amount of bike lanes and patio seating will ever recover. To me this is like a heritage area that is being destroyed and turned into yet another	n/a

Respondents	Response Date	Responses	Tags
282	Jan 04 2021 05:34 PM	Enforcement of road rules!	n/a
202	0411 0 1 202 1 00:01 1 W	experience frequent power outages in the summer and	TI/ CI
		huge subway crowding at rush-hour; before density is	
283	Jan 04 2021 05:30 PM	increased I feel it paramount that infrastructure and surrounding support be adequate	n/a
		a neigh ourhood, you need to take into account the people that already live in that neighbourhood. I dont believe that this was ever taken into account. People who depend on cars to get to and from work, people with disabilities that depend on wheel trans or private vehicles. Adding more and more people to a neigh iurhood without the space is a very bad idea. I dont	
284	Jan 04 2021 05:29 PM	want to live in downtown Toronto or I would move there.  I live here because it is like a little village, and all of	n/a
20-1	53.1 5 1 252 1 66.20 1 W	activity. Historically, many places on Danforth were not	. 1, 🔾
205	Jan 04 2021 05:22 PM	accessible as washrooms were often in the basement	n/a
205	Jan 04 2021 05.22 PW	and spaces were small. Thank you! automatic approvals unless city staff have identified	II/a
286	Jan 04 2021 05:21 PM	problems within so many weeks.	n/a
287	Jan 04 2021 05:16 PM	you will build as high as you want to build anyway. You are crazy to not keep the quaint village feel of Toronto, for tourism, for the health and well being of the people who live in these areas and for the economic interests	n/a
288	Jan 04 2021 05:13 PM	Overall I think the pilot study is successful.	n/a
289	Jan 04 2021 05:13 PM	if care is taken to protect the character of the Danforth Community and adjacent housing.	n/a
290	Jan 04 2021 05:11 PM	when I'm turning right around the parking and street decorations.	n/a
291	Jan 04 2021 05:09 PM	turns so that drivers can better see the bicycles. Keep the "flavour" of the Danforth so that it continues to draw tourists as a destination.	n/a
292	Jan 04 2021 04:57 PM	concentration of at risk housing in the area has forced me to look for a neighbourhood more suitable and safer to raising my 2 young kids.	n/a
293	Jan 04 2021 04:56 PM	with all the sticks. So ugly. Who's idea was that? Leave it alone.	n/a
294	Jan 04 2021 04:54 PM	Bike lanes are GREAT but, they are too wide I think.	n/a
295	Jan 04 2021 04:53 PM	No	n/a
296	Jan 04 2021 04:51 PM	close to maintain safe distance when either activity is passing each other.	n/a
297	Jan 04 2021 04:50 PM	How about not making a canyon of buildings along the Danforth but rather make it a vibrant human-scale place.	n/a

Respondents	Response Date	Responses	Tags
200	Jan 04 2021 04:49 PM	Great job, be bold	n/a
290	Jan 04 2021 04.49 FW	Difficult to please everyone but all those working on	11/4
299	Jan 04 2021 04:48 PM	these plans should imagine living with them!	n/a
		handled by the BIA but the Danforth could really use	
		more string lights. They make such a difference all year-	
		round. We should do everything to make shopping and	
		dining more enjoyable as we recover from the	
200	Jan 04 2021 04:46 PM	pandemic. String lights are a cheap and effective way to	n/a
300	Jan 04 2021 04.40 FW	add to the enjoyment and character to the area. Lots of	11/a
301	Jan 04 2021 04:44 PM	Close off traffic from time to time	n/a
302	Jan 04 2021 04:41 PM	impressed with the scope and scale of the project	n/a
202	lan 04 2024 04:20 DM	Please keep Danforth walkable. No more Bloor Yonge	n/a
303	Jan 04 2021 04:38 PM	or Yonge Eglinton disasters.	n/a
304	Jan 04 2021 04:35 PM	Keep up the good work!	n/a
		along transit lines, protect pedestrians, cyclists, and	
		transit riders, to bolster access and inclusion in public	
305	Jan 04 2021 04:33 PM	spaces, and to make Toronto healthier and more	n/a
		transition/test to be very overwhelming for all involved	
		whether I'm walking or driving. There's a lot to pay	
		attention to and particularly with cyclists, not a lot of obeying of the rules of the road. I've witness numerous	
306	Jan 04 2021 04:32 PM	yelling matches as people 'battle over the road'. It's a	n/a
000	0411 0 1 202 1 0 1.02 1 W	be built - see quantum passive house, elementfive and	II/G
		see examples from vancouver planning department. It	
		reduces noise of buildings, positively captures carbon,	
307	Jan 04 2021 04:32 PM	and built quicker, and to better quality.	n/a
		Make sure that this safe residential areas do not	,
308	Jan 04 2021 04:30 PM	become overcrowded and remain safe	n/a
		located very close to side street exits. This can be very dangerous as visibility is very limited for drivers	
		attempting to enter the Danforth. These may be signed	
309	Jan 04 2021 04:28 PM	for cars only as larger trucks in these spots block	n/a
		changing the zoning there will be high rises on Danforth	
310	Jan 04 2021 04:27 PM	and that would be bad.	n/a
		should be converted to use that better serves the	
0.1.1	lan 04 0004 04 05 DM	community. Plenty of street parking/encourage	n/c
311	Jan 04 2021 04:25 PM	transit/cycling.	n/a
312	Jan 04 2021 04:24 PM	Yes allow 20 story building with huge underground parking so we can eliminate street parking	n/a
312	OGIT OT 2021 OT.271 W	local businesses - especially long-standing Greek and	11,4
		Italian restaurants which have been the backbone of the	
		strip in recent years. In particular, these restaurants rely	
		heavily on large group events, including birthdays,	
313	Jan 04 2021 04:20 PM	weddings and corporate events, which necessitate	n/a

Respondents Respondents	onse Date	Responses	Tags
		are void of making it too commercial and maintains the	
		smaller restaurant and store front community. I say no to big boxes and large chain restaurants! □	
<b>314</b> Jan 04	4 2021 04:18 PM	to big boxes and large chain restaurants:	n/a
		Great - please work on more density and housing	,
<b>315</b> Jan 04	4 2021 04:18 PM	varieties for vulnerable/ elderly/ DENSITY DENSITY	n/a
<b>316</b> Jan 0/	4 2021 04:17 PM	more benches on the Danforth would be great!	n/a
310 Jan 0-	+ 2021 04.17 FW	More bike rings everywhere, there are never enough on	II/a
<b>317</b> Jan 04	4 2021 04:15 PM	the danforth	n/a
		desirable to choose different modes of transportation-	,
<b>318</b> Jan 04	4 2021 04:10 PM	why is the tic so expensive and limited?	n/a
		prevent that is being considered. Maybe some video cameras along the streets that can monitor these	
<b>319</b> Jan 04	4 2021 04:08 PM	actions.	n/a
<b>320</b> Jan 04	4 2021 03:48 PM	Defund City Council.	n/a
		place, is it reasonable to consider a wider planned right of way width than 27 metres for Danforth Avenue? This	
		would assist in accommodating bike lanes, motor	
		vehicle tubing lanes, on street parking, wide pedestrian	
		sidewalks and restaurant patio space. The widened	
		ROW would also allow for an increase in the total	
		permitted heights while still maintaining the 1:1 ROW	
		width to building height ratio.□	
		Additionally, a provision requiring additional front yard	
		setbacks (4 - 6 metres vs 1.5 - 3 metres) where	
		restaurant or bar uses are permitted would allow for	
		meaningful outdoor dining and entertainment space that	
		is out of the City right of way but still adjacent activating	
		and animating the same. □	
<b>321</b> Jan 04	4 2021 03:47 PM	There are two Green P parking lots, one at Parkmount	n/a
		Was amazing to see how fast the revamp went in last	
<b>322</b> Jan 04	4 2021 03:03 PM	year.	n/a
<b>323</b> lan 0/	4 2021 03:01 PM	Program to force landlords to rent vacant storefronts - short term leases and lowers rents	n/a
323 Jan 0-	+ 202   00.0     W	this pilot project, and I really would not like to lose them.	11/4
<b>324</b> Jan 04	4 2021 11:42 AM	The bike lanes are especially essential to keep!!	n/a
		north side, why not the south side and a south side	
<b>005</b> Jan 0	4 0004 44.00 454	transition zone assuming that you don't block the	2/2
<b>325</b> Jan 04	4 2021 11:22 AM	Danforth of sunlight in the winter. ruining a neighbourhood, There was nothing wrong with	n/a
		it before. Take your energies and put them to parts of	
<b>326</b> Jan 04	4 2021 11:00 AM	the city that really needs help-Dawes Rd and Danforth	n/a

Respondents	Response Date	Responses	Tags
		now. Cars and delivery vehicles block the bike lanes	
		all the time.□	
		The bus stops must NOT be in the bike lane. The bus	
		stops should be in the car zone, and preserving the bike	
327	Jan 04 2021 10:54 AM	zone for bikes - thereby preventing rogue car drivers	n/a
328	Jan 04 2021 10:02 AM	More housing, please.	n/a
520	0411012021101027111	I have lived in this neighbourhood for almost 20 years. It	11,704
329	Jan 04 2021 08:48 AM	is great to see this transformation happen.	n/a
		Thank you for taking this on. Progress - especially	
330	Jan 04 2021 08:27 AM	deliberate and considered, is very much appreciated.	n/a
		keep the improvements and continue improving - the Danforth can be a model for every other business	
		district in the city! Environmental/climate change issues	
331	Jan 04 2021 07:21 AM	need to be the first priority in all decisions.	n/a
		people to be able to live and interact with it, not just a	
332	Jan 04 2021 12:39 AM	place for their cars to nap.	n/a
		AND SEE HOW WELL YOU CAN HANDLE WHILE GOING FROM 4LANES TO 2 LANES WITH ALL	
		THE CLUTTER AROUND WITHOUT HITTING OR	
333	Jan 03 2021 11:15 PM	RUNNING SOMEONE OVER. IT MIGHT MAKE SENSE	n/a
		this whole city is just empty condos on top of empty	
		condos, on top of empty condos, with maybe an	
334	Jan 03 2021 10:45 PM	occasional Shopper's for variety	n/a
		now with the pandemic you can't use any restaurants bathrooms. We need public washrooms bring them	
335	Jan 03 2021 10:32 PM	back.	n/a
		and safer to navigate without a car. Even with one less	
336	Jan 03 2021 10:29 PM	lane, driving along and parking on the Danforth is easy.	n/a
		feel so much safer riding my bike on Danforth. This will	
		greatly improve my commute to work. As a driver, I haven't found the traffic to be any worse and the	
		parking added spots are easy to use. As a customer, I	
		really enjoyed the restaurant patio in the summer. And	
337	Jan 03 2021 10:01 PM	as a pedestrian, I loved walking along the Danforth and	n/a
		winter). There is a major issue with awareness amongst	
		motorists and pedestrians that these are a live traffic lane. Many people step into the lane thinking its an	
		extension of the sidewalk. There is also no and I mean	
		none whatsoever enforcement of the bike lanes so OI	
		am routinely having to cycle into the regular traffic lane	
		to avoid cars blocking the bike lane. The other problem	
		is that many motorists do not think to look when making	
338	Jan 03 2021 09:49 PM	left hand turns off of Danforth. I have witnessed several collisions and confrontations that could have been	n/a
330	0411 00 2021 00.70 1 W	Remove all the bike lanes. Bicycles should not be	. I, G
339	Jan 03 2021 09:45 PM	allowed on the streets.	n/a

Respondents   F	Response Date	Responses	Tags
		streets, it slows down the cars but gives back the	
		Danforth to the people who live here and not the high	,
<b>340</b> J	Jan 03 2021 09:32 PM	speed commuters.	n/a
		making decisions that will immediately impact there	
		revenue. The Danforth is a destination, that brings	
		people from all over the GTA to experience the restaurant, bars, boutique, specialty stores, etc but	
		with less parking, single lane congestion has also	
		deterred people from visiting. If the bike lanes continue,	
<b>341</b> J	Jan 03 2021 09:00 PM	then the burden of funding should not come solely from	n/a
		ways to support the additition of mid-rise projects to	
		bring more residents to the area. Reduce parking	
		ratios for residential development, and leverage	
		government controlled sites such as the LCBO, TPA,	,
<b>342</b> J	Jan 03 2021 08:55 PM	and TTC to demonstrate how intensification can be	n/a
242	Jan 03 2021 08:53 PM	it's very expensive to live. please keep the bike lane	n/a
<b>343</b> J	Jan 03 2021 06.33 PW	along danforth, it's amazing and so needed tables and chairs. The congestion is a nightmare. Stop	II/a
		punishing drivers. Some of us need to use our cars to	
<b>344</b> J	Jan 03 2021 08:28 PM	get around. We need more parking.	n/a
		bike lanes and patios with consistent markup and	
		without improvised barriers etc. Use established best	
<b>345</b> J	Jan 03 2021 08:24 PM	practices i.e. the Dutch approach to bike lanes.	n/a
		afterthought. This need will only increase as density	
<b>346</b> J	Jan 03 2021 08:20 PM	does.	n/a
0.47	L 00 0004 00-44 DM	Please please make this permanent. Pre-pandemic	/ -
<b>347</b> J	Jan 03 2021 08:14 PM	Danforth is a place we should never go back to.	n/a
348	Jan 03 2021 08:13 PM	leave it as it is and fire planning department staff at the city	n/a
340 0	Jan 03 2021 00.131 W	Please make the pilot permanent - the Danforth is	11/4
<b>349</b> J	Jan 03 2021 08:05 PM	tremendously improved.	n/a
		, 1	
<b>350</b> J	Jan 03 2021 08:00 PM	Well done team!	n/a
		Accessibility needs to be a priority. □	
<b>351</b> J	Jan 03 2021 07:34 PM	Safwty	n/a
		lanes from the sidewalks. I had several people step into	
		the bike lane from the sidewalk because the large	
252	Jan 03 2021 04:13 PM	plants didn't allow them to see oncoming traffic.	n/a
<b>352</b> J	Jan 03 2021 04.13 PM	Although I liked the giant leaves, maybe placing them neighbourhoods, why are we trying to change it	11/d
		shouldn't others be modelled after this one? Most of the	
		suggestions in here to add density will negatively impact	
		the positivity of the current neighbourhood. Remove	
<b>353</b> J	Jan 03 2021 01:44 PM	Airbnb, that could make a bigger impact to your	n/a
<b>354</b> J	Jan 03 2021 11:25 AM	I would like TCHC to add more scattered housing	n/a

Respondents	Response Date	Responses	Tags
		lanes make it easier and faster to ride along the	
		Danforth. However I constantly see cyclists not	
		following safe road rules, especially not stopping at red	
		lights and stop signs. This is particularly dangerous at T-	
		intersections where cyclists continue through a red light	
355	Jan 03 2021 11:24 AM	while pedestrians may be crossing. More signage and	n/a
		so that small, independent businesses have a fair	
356	Jan 03 2021 10:50 AM	chance of survival.	n/a
		great to see people of all ages safely biking on	
		Danforth. The patios really livened up the street and	
		were so helpful to the restaurants. The city should allow	
357	Jan 03 2021 10:46 AM	the addional patio space every summer.	n/a
		and put the planters back on the sidewalk where they	
		belong. oh and pick up all those nuisance concrete	
358	Jan 03 2021 10:21 AM	curb thingies.	n/a
			,
359	Jan 03 2021 09:46 AM	Prohibit motorized vehicles from using bike lanes.	n/a
000	L 00 0004 00:00 AM	No	/ -
360	Jan 03 2021 09:39 AM	None.	n/a
		installed along the Danforth it felt so much more alive	
		and vibrant with the patios and people out enjoying the	
		street. It was a dream come true finally feeling safe	
		riding my bike on the Danforth. It was an unsafe	
204	lan 02 2024 00:45 AM	terrifying experience before so thank you! If you build it	n/a
361	Jan 03 2021 08:15 AM	they will come. More people will cycle if they feel safe.	n/a
202	Jan 03 2021 01:12 AM	More bike park rings. It's so hard to find them in some	n/o
362	Jan 03 2021 01.12 AW	places. What does teal mean?□	n/a
		I later found out it was an artistic choice. There should	
		be consistent use of pavement markings/colours	
363	Jan 03 2021 12:36 AM	through out the city to prevent confusion amongst	n/a
000	0011 00 2021 12.00 7 NV	lane combined make it possible to finally cycle commute	11/4
		from east end home to downtown work. This has a	
		huge impact on the health and finances of east end	
		residents and will help ease car traffic ans TTC	
364	Jan 02 2021 11:56 PM	crowding. It is the best thing that has happened in a	n/a
		from Danforth into the single family neighborhoods. It's	
		criminal to have such low density so close to a subway	
365	Jan 02 2021 11:25 PM	station.	n/a
366	Jan 02 2021 10:58 PM		n/a
		the pilot, as a pedestrian and cyclist. I go to the	
		Danforth much more frequently now than I used to,	
		because now I don't feel intimidated to bike along it, and	
		during the summer when COVID restrictions were	
367	Jan 02 2021 10:58 PM	lower, I found myself going into stores a lot more than	n/a
		Danforth much more frequently now than I used to, because now I don't feel intimidated to bike along it, and during the summer when COVID restrictions were	

Respondents	Response Date	Responses	Tags
		Every time I use them there's a car parked in them.	
		Police and 311 should be doing their blitzes or whatever	
000	L 00 0004 40 40 DM	they need to call law enforcement to make themselves	,
368	Jan 02 2021 10:43 PM	feel like cool Nazis and actually enforce the rules.	n/a
		solar passive design in reference to height of buildings is a key aspect in helping with net zero housing. □	
		Is a key aspect in helping with het zero housing. □	
		additionally, accessible mental health services will need	
		to be important to feed the growing pains of inequality in	
		the mix-housing scenarios. □	
369	Jan 02 2021 10:42 PM	more housing will have more traffic and the increase in	n/a
		that they are made permanent. However, they need to	
		be made wider and with no zig zags around the patios	
		in the summer, as those are inconvenient and create multiple blind spots for cyclists and pedestrians trying to	
		cross. Additionally, parking on street needs to be	
370	Jan 02 2021 10:30 PM	removed completely, as that would encourage more	n/a
		amazing to watch and incredible to enjoy. Biking the	
		danforth bike lane with my kids 4 & 7 years old was a	
		highlight of this summer for us all. You should be proud	
371	Jan 02 2021 10:05 PM	of what you achieved! Thank you.	n/a
070	L 00 0004 40 00 DM	planning. I would hope that in the planning of taller	,
3/2	Jan 02 2021 10:00 PM	buildings that the integrity and appeal of the area is not	n/a
272	Jan 02 2021 09:53 PM	are going through intersections and cars are taking rights and lefts. Too dangerous	n/a
373	Jan 02 2021 09.55 F W	rights and letts. 100 dangerous	11/a
374	Jan 02 2021 09:40 PM	Introduction of a car free weekend in summer	n/a
		functional, and FOR THE PEOPLE the Danforth could	
		be. It made me proud of this area and I hope it can be	
375	Jan 02 2021 09:17 PM	made permanent. Also, please please consider more	n/a
		of. Money spent without any consideration for	
376	Jan 02 2021 08:47 PM	constituents you call this a Democrat society	n/a
		Chester subway gone, there is a huge gap between	
377	Jan 02 2021 08:19 PM	Broadview almost to Pape. Hard to shop when nowhere to dock the bike.	n/a
377	0411 02 2021 00.13 1 W	to get by. The bike lanes need to get off the road. It's	11/4
		unsafe for cyclist and drivers. Cyclist do not obey the	
378	Jan 02 2021 08:07 PM	law and often seen running red lights and trying to	n/a
379	Jan 02 2021 07:55 PM	Get rid of bike lanes	n/a
_		Thanks for the progress made to date, let's not lose	,
380	Jan 02 2021 07:10 PM	momentum.	n/a
004	lon 02 2024 04:22 DM	on Danforth. 5 stories should be the limit so as not to be	nlo
381	Jan 02 2021 04:23 PM	overwhelming for pedestrians.	n/a
		block or sosuch that we don't have to drive to get to Value Mart or big box stores? Walking to grocery stores	
382	Jan 02 2021 03:43 PM	would be great!	n/a
- OUZ	54.1 52 202 1 55.76 1 W	institution of the state of the	, ,, G

Respondents	Response Date	Responses	Tags
		addition to how the Danforth can be experienced. Not only is it environmentally friendly, but also fosters a more connected community while ensuring safety for all. The public art has been incremental in providing social media and promotion opportunities through user-	
383	Jan 02 2021 03:18 PM	Green spaces have been shown to be incredibly	n/a
384	Jan 02 2021 03:15 PM	the danforth by having soaring buildings right on the main street. I also hope they continue to make greenspaces, public areas, and connecting bike lanes a key focus during developments	n/a
385	Jan 02 2021 12:51 PM	This pilot project has destroyed the danforth. Remove these ridiculous bike lanes which nobody uses. Do NOT bring your urban planning fantasies on to the danforth!	n/a
386	Jan 02 2021 12:25 PM	come across. More accidents than ever before and businesses have been destroyed because of them.	n/a
387	Jan 02 2021 11:54 AM	Remove the bike lanes it's a waste of space	n/a
388	Jan 02 2021 11:19 AM	Safer way to make turns for vehicle traffic crossing bike lanes.	n/a
389	Jan 02 2021 11:16 AM	sharing however it has created congestion with only one lane on danforth	n/a
390	Jan 02 2021 10:54 AM	bike lanes on side streets with connections to the Danforth in order to reduce traffic and pollution. I agree and support the efforts made to add art and greenery to the area, I just hope this pilot has shown the negative impacts of traffic congestion along a major artery of the	n/a
391	Jan 02 2021 10:32 AM	Danforth. 2 lanes going east and west. Now with traffic due to bike lanes, pollution of cars due to idling because of now 1 lane. Need to remove bike lanes	n/a
392	Jan 02 2021 08:46 AM	are rarely used and cause chaos. I've stopped shopping on danforth since they've been installed	n/a
393	Jan 02 2021 12:02 AM	also love to see car free days once a month. Like Kensington market has done.	n/a
394	Jan 01 2021 11:10 PM	The danforth needs more density to allow more people to live on a street that has an existing subway line. This will provide more customers to the existing businesses beautification projects in a time where businesses are	n/a
395	Jan 01 2021 07:26 PM	forced to close and the weather will not allow 'cyclists' out on their postcard lifestyles	n/a
396	Jan 01 2021 06:56 PM	Thanks for engaging the community!	n/a

Respondents	Response Date	Responses	Tags
		or Yonge and Eglinton where every building is a tall	19
		modern condo. Maintain low buildings, green spaces,	
		bike paths, independent businesses and character!□	
		My husband, daughter and I used the bike lanes	
		extensively after they were installed. Previously I was	
		too scared to ride along Danforth - it was too	
397	Jan 01 2021 03:31 PM	dangerous. Although I am also a drive, I love the bike	n/a
		STOP THE WAR ON CARS and STOP THE DENSITY	
398	Jan 01 2021 01:33 PM	INCREASE in the city!!!!!	n/a
		You have favoured patios and bike lanes - making it	
399	Jan 01 2021 11:59 AM	less appealing for pedestrians. Why??	n/a
		great feel to it. More spaces like that with public	
		squares and seating areas that offer a warm and	
		welcoming feel, with small retailers (cafes, bookstores)	
400	Jan 01 2021 11:55 AM	etc should be considered for other parts of Danforth.	n/a
		cycling world whose motives are self-serving. They do	
401	Jan 01 2021 11:21 AM	not represent the majority position.	n/a
		rules for electric bikes and scooters even electric	
		wheelchairs. I have found some choose to behave as a	
402	Dec 31 2020 06:39 PM	car or bike or person as it suits them which is not fair	n/a
		together. It makes me feel pride in my city! Let's make	
403	Dec 31 2020 04:35 PM	it a permanent direction. Thank you.	n/a
404	Dec 31 2020 03:37 PM	Thanks for offering this survey!	n/a
		appalling how some storefront owners allow their	
		preoperties to rot. It's an ongoing blight. It is also quite	
405	Dec 31 2020 02:43 PM	telling that so little attention is paid to pedestrian safety,	n/a
406	Dec 31 2020 01:04 PM	I think that I have provided a lot of comment!	n/a
407	Dec 31 2020 09:04 AM		n/a
		(side streets after 11 PM on weekdays and midnight on	
408	Dec 30 2020 09:36 PM	Weekends) as it is not in line with the rest of the city	n/a
		more of everything. More outdoor dining, more public	
		art, more opportunities for people to enjoy the Danforth	
		rather than just using it in a utilitarian way. I am a driver	
400	D 00 0000 00 44 DM	and yes, the Danforth slow down a lot when you added	,
409	Dec 30 2020 08:44 PM	these things but I am more than willing to put up with	n/a
		need patience! Overall, the City's becoming more	
		attractive and friendlier so far. The speedsters (both	
		drivers and cyclists) need to be brought under control	
		and become more considerate of others. Pedestrians	
440	Dog 20 2020 06:55 DM	need to be more attentive to cyclists and vice versa.	n/o
410	Dec 30 2020 06:55 PM		n/a
		absolutely love it, and we look forward to see what the	
111	Dec 30 2020 06:21 PM	future will look like on The Danforth. Thank you for your hard work! :)	n/a
411	Dec 30 2020 00.2 1 PW	ilaiu wuin: .)	11/a

Respondents	Response Date	Responses	Tags
		want these changes to our neighborhood. Our thorough	
		streets are important to our safety and ability to	
440	D 20 0000 05.50 DM	evacuate emergencies, and support the movement of	-1-
412	Dec 30 2020 05:52 PM	goods and services affordably.	n/a
		should have height maximum of 4 stories; no more laneway developmentagain this will congest the areas	
		more ; improve enforcement of laws regarding bike	
413	Dec 30 2020 05:46 PM		n/a
		,	
414	Dec 30 2020 05:17 PM	More bike shar stations	n/a
		Area C is going to be neglected - but there are big	
415	Dec 30 2020 05:08 PM	opportunities there as a connector to the valley	n/a
	D 00 0000 04 07 D14		,
416	Dec 30 2020 04:27 PM		n/a
447	Dec 30 2020 04:05 PM	Keep it Green - keep it OPEN & allow people to use the space & be able to sit & rest & ENJOY being outside	n/a
417	Dec 30 2020 04.03 FW	the fixed mindset of "we have never done this before so	II/a
		let's not" is ignored. As a resident it was a marvel. As a	
		cyclist it is much easier and safer to get around with my	
		daughter. As a driver I didn't find a noticeable delay	
		when I needed to drive along the Danforth. □	
		I would love to see this study made permanent for the	
		summer of 2021. □	
		The only thing I would not like to see is spot	
		development higher than the 8-9 stories around the subway stations. The neighbourhood should not be	
		transformed in to a Yonge and Eglington east with 20+	
		story condos around the subway stations. 8-9 story	
		buildings around the subway stations are appropriate	
		and will bring businesses and customers to the area.	
		Is there any requirement to have a certain percentage	
418	Dec 30 2020 03:57 PM	of buildings to be businesses not just condos so the	n/a
		making these changes. All the proposals are about	
		more development and how to cut down on cars on the	
		road. This is quality of life issue in this neighbourhood. There will be overcrowding and it it will definitely affect	
419	Dec 30 2020 02:50 PM	the small unique businesses and the uniqueness/charm	n/a
410	D00 00 2020 02.00 1 W	cyclists even more. Apart from that, I'd love to see	TI/G
		much more connectedness of cycle tracks across the	
		city so that it is safe for everyone to decide to take their	
420	Dec 30 2020 02:38 PM	bike instead of a car. Please keep up the good work!	n/a
421	Dec 30 2020 01:41 PM	0 00 0 1	n/a
400	D 00 0000 04:00 DM	Keep a 3 storey height limit for buildings located on the	
422	Dec 30 2020 01:39 PM	south side of Danforth to let the sun shine.	n/a

Respondents	Response Date	Responses	Tags
423	Dec 30 2020 01:25 PM	no	n/a
424	Dec 30 2020 01:01 PM	No thank you	n/a
425	Dec 30 2020 12:30 PM	Please switch Danforth back, businesses are dieing and i avoid the area now	n/a
		community. Danforth became a pleasant walk with my toddler, and people hanging out on patios and grabbing a coffee really brought life to our part of Danforth (Greenwood to Coxwell) although Jones to Greenwood could use a bit more love and activity. All that to say	n/a
		safely. Consider moving two-way cycling to south side	
	Dec 30 2020 09:36 AM  Dec 29 2020 10:13 PM	of street.  accomodate the needs of the FEW at the inconvenience of the MANY.□  (2) If you reduce the number of parking spots or restrict the free flow of automobile traffic people will simply stop coming down to the Danforth and the businesses in the area will leave! No one cycles from Scarborough (for example) to the Danforth in the winter when it is snowing!□  (3) If you want to GREEN things, increase subsidies on electric cars to encourage people to get rid of their internal combustion engines.□  (4) Get rid of the bike lanes (AGAIN). There might be a small "core" of people who use the bike lanes for their daily errands (not in the winter I bet) but most people	n/a n/a
	Dec 29 2020 04:43 PM	Prioritize pedestrians and cyclists over cars. Reduce carbon emissions!	n/a
	Dec 29 2020 04:43 PM	We should remove parking minimums and the costly development charges on small apartments, and loosen the restrictions on height, shadows, lot coverage, when property owners add density. European cities and New York often has five story apartments on side streets and	
431	Dec 29 2020 03:59 PM	thanks for listening!	n/a
432	Dec 29 2020 03:14 PM	Ensure the changes are economically feasible	n/a
	Dec 29 2020 01:58 PM  Dec 29 2020 01:52 PM	Either anchor planters so they cannot be moved into the bike lanes or eliminate them BEAUTIFUL work they've done in a short time to improve our quality of life. Please read my earlier comments which convey my gratitude and enthusiasm for the changes. I hope the city will maintain these improvements, and expand on them. You are going in a	n/a n/a
		Community space for public gatherings and small	
435	Dec 29 2020 11:50 AM	concerts	n/a

Respondents	Response Date	Responses	Tags
		Thanks to all those involved in the Danforth	
436	Dec 29 2020 11:22 AM	development!	n/a
		inaccessible to pedestrians Cyclists have to go up to Pottery Rd; or jaywalk across the DVP! HELP. □	
		Tottery Ru, or jaywaik across the DVF! HELF.	
427	Dec 29 2020 09:33 AM		n/a
437	Dec 29 2020 09.33 AW	and parks/public spaces. Bury the parking under new	II/a
438	Dec 29 2020 09:27 AM		n/a
		Thank you for the extensive opportunities to be	
439	Dec 28 2020 08:07 PM	informed and contribute feedback!	n/a
		be permanent. There needs to be more public	
110	D 07.0000 40.00 D14	education about keeping pedestrian off these tracks to	,
440	Dec 27 2020 12:32 PM	improve safety, I've come across some incidents of	n/a
		lived near a hwy with the speed of cars. I now love walking/shopping/sitting on patios and cycling along the	
441	Dec 27 2020 12:15 PM	Danforth. It has been an amazing transformation.	n/a
		they must obey traffic signals. Some cyclists ignore	
		signals at "T" intersections where traffic does not cross	
		the bike lane, ignoring the fact that pedestrians still	
442	Dec 26 2020 01:32 PM	must cross the bike lane although vehicles do not.	n/a
		Danforth and Special out-reach to businesses that have	
443	Dec 26 2020 11:27 AM	been forced to close during multiple lock-downs to discover what might entice them to reincarnate locally.	n/a
1.10	D00 20 2020 11.21 7 ((V)	and the material of the second	ı ı, a
444	Dec 26 2020 10:39 AM	na	n/a
		Just want to say THANK YOU and keep up the good	
445	Dec 24 2020 12:49 PM		n/a
		especially lane closings/increased travel times, on the	
		volume and increased speed of traffic on adjacent streets like Browning and Fulton, as motorists use those	
446	Dec 24 2020 11:51 AM	streets to bypass the Danforth.	n/a
		71	
447	Dec 21 2020 04:17 PM	Keep condos out of our neighbourhood.	n/a
		turn lane as an opportunity to jump ahead in the flow.	
		Concrete flower boxes are required. Examples: west	
448	Dec 21 2020 10:56 AM	bound flow at Dawes rd at NW corner, west bound flow at Gledhill Ave at NW corner.	n/a
770	200 2 1 2020 10.00 AW	kept, please remove parking. People should be	11/4
449	Dec 20 2020 08:29 PM	encouraged to visit Danforth via subway not driving.	n/a
		- I hope they've been helpful (and coming from a place	
		of informed care, and commitment to the betterment of	
450	D 40 0000 00 40 D14	a community I've been part of for a very, very long	
450	Dec 19 2020 02:43 PM	time). Thank you for allowing for this consultation!	n/a

Respondents	Response Date	Responses	Tags
	·	going to increase collisions for motor vehicles and are	
		actually less safe for cyclists as drivers are so	
		concentrated on maneuvering the wider turn into a	
		narrowed lane that they don't remember to pay attention	
		to cyclists. I've witnessed this too many times as a	
451	Dec 18 2020 05:18 PM	cyclist in the short period that the changes have been	n/a
450	D 40 0000 00 E4 DM	language data and the language Disease	1-
452	Dec 18 2020 02:54 PM	Improved transit and bike lanes. Please	n/a
452	Dec 18 2020 01:59 PM	Good luck. Change is always difficult but this improves	n/a
453	Dec 16 2020 01.59 PW	our neighborhood. bike on the Danforth but now I use it all the time. Its a	II/a
454	Dec 17 2020 07:00 PM		n/a
454	Dec 17 2020 07.00 PW	much more lively street now. Great work! Keep it up!	II/a
455	Dec 17 2020 06:54 PM	I really like what you've done with the street scape!	n/a
		I hope we can make this permanent - for the health of	
456	Dec 16 2020 08:52 PM	our residents and businesses! Thanks.	n/a
		real hazard. As a driver, I know how challenging it can	
		be to just turn right when there is a lot of bike traffic. As	
		a cyclist and pedestrian it is evidently risky to cross	
457	Dec 15 2020 10:04 PM	intersections when cars are turning. A new approach to	n/a
		The merchants should have better/more customer	
458	Dec 15 2020 01:56 PM	traffic.	n/a
		Keep area as part of the neighbourhood, not just	
459	Dec 15 2020 11:46 AM	another commercial strip.	n/a
		Would be amazing if one day the Danforth could be fully	
460	Dec 15 2020 09:31 AM	closed to cars, at least on the weekends or something!	n/a
	D 44 0000 00 40 D14	from their rendering? What is the pedestrian realm so	,
461	Dec 14 2020 08:48 PM	bland. Need wide sidewalks with nice storefronts.	n/a
462	Dec 14 2020 08:47 PM	no	n/a
402	DCC 14 2020 00.47 1 W		11/G
463	Dec 14 2020 09:53 AM	thanks for your great work!	n/a
		Bike parking needs to be expanded in general across	
464	Dec 14 2020 09:18 AM	the entire city.	n/a
		FORMERLY EASTERN CVOMMERCE SCHOOL	
		WALKWAY AND FIELD. TOTAL DIGRACE THAT AN	
		EASY ACCESS TO HOMES HAS BEEN BLOCKED	
		OFF. EVEN WHEN IN THE SUMMERTIME AND	
465	Dec 14 2020 08:21 AM	THEIR WERE NO STUDENTS DURING COVID 19 WE	n/a
AGG	Dec 1/ 2020 12:00 AM	Please make the bike lanes permanent.	n/a
400	DEC 14 2020 12.00 AIVI	One can try and separate people, cars and bikes as	11/a
467	Dec 13 2020 09:59 PM		n/a
407	DGG 10 2020 03.03 F W	muon do possibio.	11/4
468	Dec 13 2020 07:49 PM	none	n/a
-30	_ 30 .0 _ 020 07.40 1 W		, 🛥

Respondents	Response Date	Responses	Tags
		only - not permanently installed. winter driving	
	D 40 0000 00 40 DM	conditions, snow clearing and little or no use by cyclists	,
469	Dec 13 2020 02:10 PM		n/a
470	Doo 12 2020 10:20 AM	shoeboxes, not big enough for families and not	n/a
470	Dec 13 2020 10:30 AIVI	affordable to most, changing the character of the	n/a
471	Dec 13 2020 10:11 AM	This is a great initiative! Thank you for your hard work.	n/a
472	Dec 13 2020 04:00 AM	development better for the community to have four 1000sq ft retailers that one LCBO at 4000sq ft.	n/a
		are not enough communal spaces. The crowding in parks has been intense. Increasing density in this area will be a strain on parks, transit, ammenites like the pool	
473	Dec 12 2020 09:57 PM	and rinks, schools. Try booking into a city of Toronto	n/a
474	Dec 12 2020 09:30 PM	step in the right direction. But they were just one step. We need to build these ideas into the permanent street infrastructure!	n/a
475	Dec 12 2020 07:09 PM	garden suites for properties that don't back onto laneways	n/a
476	Dec 12 2020 04:25 PM	NOt now.	n/a
477	Dec 12 2020 01:54 PM	have a growing number of EV cars from on-street parking only users. This will grow over the years. Need to plan ahead and start installing EV charging stations	n/a
478	Dec 12 2020 01:38 PM	the Danforth it is obstructing a major traffic corridor.  There was a reason parking was not allowed during rush hour it obstructed traffic. You have now permanently obstructed traffic. If blocking one lane during rush hour was deemed unacceptable to traffic	n/a
479	Dec 12 2020 01:34 PM	no	n/a
480	Dec 12 2020 01:10 PM	Keep those condo/mid-rise (whatever they are) plans out of our neighborhood.	n/a
481	Dec 12 2020 12:25 PM	moving, narrowing intersection approaches, and all you were able to fit in the space (parking, drop-off zones, patios, etc) was very impressive. Great job!	n/a
482	Dec 12 2020 11:18 AM	Keep this a green, walkable neighbourhood. Continue to make cycling safer, with protected bike lanes.	n/a
483	Dec 12 2020 11:11 AM	can't think of anything. Thank you for listening to the folks who live here.  Giving more access to those who want to express thoughts and feelings about the neighbourhood.	n/a
484	Dec 12 2020 10:51 AM	Im really pleased with this initiative	n/a
485	Dec 12 2020 09:46 AM	residential streets, including speeding for safety reasons. Will residents be able to park on their blocks? Look at Gerard Street. It needs way more help!	n/a

Respondents	Response Date	Responses	Tags
486	Dec 12 2020 07:13 AM	1 11 5	n/a
		businesses on the street. At present, you are too close to see them without looking up on the same side of the street and those on the other side are hard to access because of the barrier of cars. Making it more pedestrian friendly while preserving the great new cycling infrastructure. would make it more inviting. Consider making it car free other than Taste of the Danforth. You could start on summer weekends, building up to a major full time car free shopping street as found in many major cities in Europe.   The subway and the many low rise small businesses already there would make this fairly easy other than the ever present auto lobby.  When cars are gone during Taste of the Danforth, I find it much more inviting and usually discover new businesses. I have some craft beer here right now from Louis Cifer Brew works which I discovered while wandering around in the middle of the street during	
487	Dec 12 2020 02:37 AM	Taste of the Danforth. I wouldn't likely have noticed it otherwise. My opinions of the survey questions are not	n/a
488	Dec 12 2020 12:18 AM	look of the Danforth in new plans. The two or three story storefronts with awnings are very representative of Danforth. It would be a shame to turn it into a row of 9 storey blocks that all look the same.	n/a
489	Dec 11 2020 11:55 PM	where there is greater need and possibly for new development. From Broadview to Pape, the development needs to be maintained and fine-tuned	n/a

Respondents Respons	e Date	Responses	Tags
		Our avenues and streets were never designed for the	
		type of planning you are trying to impose on them. As	
		noble as it is. You should take a long term approach	
		and make sure the infrastructure is in place before you	
		add thousands more people to a community that is	
		maximized already. All new builds should have street	
		interest and be set back deeper to begin to gain more	
		road and sidewalk space. Create workable boulevards	
		with large trees, grass and safe bike lanes and walk	
		ways. Cramming all this into over burdened	
		infrastructure and taking half of that away is such a big	
		mistake. Look at the ghost town that the Beach is	
		becoming and how horrible the Race Track	
		development was/is and that was from scratch. The	
		retail has never been successful there as, the street	
		scape is flat, dark, cheap and unappealing. The whole	
		neighbourhood is becoming one big condo with no	
		where to go and no infrastructure to support it. The	
		neighbourhood businesses are being replaced by	
		chains with revolving employee's that could care less	
		about you.	
		Boring flat buildings crowding out the sidewalk, all the	
		small shops leaving and no where to walk and shop.	
		Having moved into a vibrant live neighbourhood about	
		35 years ago with shop keepers that ran their business	
		and new everyone; I am now living in a ghost town of	
		cheap condo buildings and cheap new housing built by	
		profiteering builders. The city has not supported this	
<b>490</b> Dec 11 20	020 10:44 PM	, , , , , , , , , , , , , , , , , , , ,	n/a
100 200 1120	220 101111111	exceptionally biased question framing and completely	1.0 4
		ridiculous trying to get specific results. Try being	
<b>491</b> Dec 11 20	020 10·13 PM	unbiased in how you want the questions answered.	n/a
401 200 1120	2_0 . 0 0 . W	cars, and more about walking and biking. More places	. ,, 🛥
<b>492</b> Dec 11 20	020 09·48 PM		n/a
402 DOS 11 20	22 00. 10 1 W	drivers. Strolling is much more enjoyable anytime of the	.,, 4
		day. Please consider solutions for Pape Ave north of	
		Danforth. Drivers and buses often exceed the speed	
<b>493</b> Dec 11 20	020 09:23 PM	limit when extra lane open for rush hour. Sidewalks are	n/a
100 200 1120		needed is *not* the way to go. Instead we should be	,
<b>494</b> Dec 11 20	020 09·23 PM	, ,	n/a
101 200 1120		that bring people to it but not enough to keep them	.,, 4
		there. I really think we need to transform the Danforth	
		into a destination where people can meet, linger, and	
<b>495</b> Dec 11 20	020 09·22 PM	enjoy. It will make people happier and would lead to	n/a
700 DCC 11 ZC	520 00.22 i ivi	Beautification is nice, but it's not a priority over safety	11/4
<b>496</b> Dec 11 20	120 09·22 PM	and traffic flow.	n/a
700 000 11 20	520 00.22 i ivi	and tamo now.	11/4
<b>497</b> Dec 11 20	020 00·03 PM	Car free sundays	n/a
TO DEC 11 20	02.00 F W	our not suridays	11/4

Respondents	Response Date	Responses	Tags
498	Dec 11 2020 08:59 PM	Danforth set up during Covid was great. Do not make	n/a
499	Dec 11 2020 08:47 PM	too many buildings along there 8 stories too high. Think parts of it need historical designations to preserve	n/a
500	Dec 11 2020 08:38 PM	You are doing such a super job with this!!! Thanks!!!	n/a
501	Dec 11 2020 08:33 PM	Pape station will be a hub north and south enough options for my handicapped parking. That was	n/a
502	Dec 11 2020 08:28 PM	a relief.	n/a
503	Dec 11 2020 08:23 PM	daily and enjoy it more every time - traffic flows better, parking is easier, well done!!	n/a
	Dec 11 2020 08:20 PM	You are on the right track, keep up the good work in density will only add to the congestion. Planners need to be careful not to create an area so busy that no one	n/a
	Dec 11 2020 08:02 PM Dec 11 2020 07:48 PM	can enjoy being there.	n/a n/a
	Dec 11 2020 04:02 PM	no building higher than there is now heights - I had to insert that in other places. The notion that the entire street could have 9-storey buildings completely misunderstands how humans experience the street. One of the reasons the Danforth is so attractive now is that it is relatively low-rise - thus, sunny and open. There's a lot of room for incremental development bringing 2-storey buildings to 4 storeys - which would add a lot of density already. And there's room for some taller buildings at corners near subway stations. But a 9-storey wall along the entire street would create a dull, deadened streetscape. As well, that kind of development would inevitably result in large retail footprints suitable only for chain stores. The variety, small size and independence of the current retail is a key part of the Danforth's appeal. If you zone the Danforth for 9 storeys along its entire length (and of	n/a
		you clean the bike lanes. We've already had a small amount and cyclists are biking in the car lanes which	
	Dec 11 2020 03:28 PM	makes Danforth even slower now because it is one lane. obvious candidate for proper bike infrastructure? I liked the way the bike lanes were temporarily reconfigured to allow more patio space, this is an interesting approach	
509	Dec 11 2020 12:48 PM	like Pape. Improvement to safety at intersections for	n/a
510	Dec 11 2020 12:40 PM	large streets like Pape that connect to Danforth.  Protected bike lanes on large streets that connect to	n/a
511	Dec 11 2020 12:01 PM	I don't understand the entrances to the transtion areas	n/a

Respondents	Response Date	Responses	Tags
		installed in summer 2020 - it's important to provide as	
		much non-car transportation infrastructure as possible	
E40	Dec 11 2020 10:52 AM	to support growth and reduce traffic in the area, even if	n/o
512	Dec 11 2020 10.52 AW	residents need time to adjust to the new street layout. friend and I took our daughters (13, 12, and 11) along	n/a
		the Danforth all the way to Bathurst St. We felt safe	
		and they loved being able to cycle "downtown". Had	
		one small incident with someone turning right and	
513	Dec 10 2020 07:01 PM	almost hitting our girls. have experienced that myself.	n/a
	D 40 0000 04 07 711		,
514	Dec 10 2020 04:27 PM	Low rise. Reduce speeding bikes. Mentality change.	n/a
<b>515</b>	Dec 10 2020 03:42 PM	and art for peace of mind, and ensuring everyone is safe are my main concerns	n/a
313	Dec 10 2020 03.42 FW	vehicle lanes, (bikes and cars) in the middle of the	11/a
		roadway for pedestrian comfort and safety. The current	
516	Dec 10 2020 03:24 PM	2020 Danforth design is a disaster for pedestrians.	n/a
517	Dec 10 2020 03:22 PM	Great job!	n/a
		have worked elsewhere; but, try to make them so that	
540	Dag 40 0000 04:00 DM	they can be easily removed, if they turn out to be less	/-
518	Dec 10 2020 01:36 PM		n/a
		restrictions. Considering how many businesses keep going out of business due to high rents (and this has	
		been happening long before Covid-19), I don't	
519	Dec 10 2020 01:14 PM	understand how the city thinks that adding more density	n/a
		lanes and patios permanent. lanes much safer. expect	
		post covid more busy. □	
F00	D 40 0000 40 00 D14	Car drivers hate bike lanes.	
520	Dec 10 2020 12:00 PM	Need medium density housing. Doubt this will happen.	n/a

Respondents Response Date	Responses	Tags
	I ne current setup is incredibly dangerous. As a driver, I	J -
	feel unsafe parking my car on the Danforth. When i get	
	out of my car, i feel like I'm going to be hit by a vehicle.	
	There have been several occasions where huge trucks	
	barrel across the road blaring on their horns and near	
	skim people getting out of their cars, including me (and	
	I'm careful). Making right hand turns is also dangerous -	
	when cars are parked and a vehicle is making a right-	
	hand turn (or left for that matter), it's blind and that puts	
	the cyclists at risk (many of them zip by and the drivers	
	simply cannot see them coming, for the parked cars are	
	blocking their line of sight)!! The wide turns for the	
	vehicles are ridiculous. this setup is not at all friendly	
	towards seniors; when a senior citizen has to get out of	
	a parked vehicle and onto the sidewalk, they have a	
	barrier to go over, which is difficult AND they have to be	
	so mindful of the cyclists whizzing by - again, this is SO	
	dangerous for our older population and the cyclists.	
	This design is also failing the children of our	
	neighborhoods; when they get out of parked cars, they	
	swing their doors open and this becomes dangerous!!!	
	They can never get out of the vehicles on the driver's	
	side, they have to be so incredibly vigilant when getting	
	out of the vehicle on the passenger side - the barrier,	
	the cycliststhey're vulnerable and at risk from both	
	sides of the vehicle. You'll saythen, don't take the	
	carwalk. That's not the point. I have three kids,	
F04 Day 10 2020 11:51	elderly family and a dog and we NEED to drive to	/
<b>521</b> Dec 10 2020 11:51	• • • • • • • • • • • • • • • • • • • •	n/a
	that electric vehicles are using the bike lanes on a	
	regular basis. The city must determine ways to enforce	
<b>E22</b> Dec 40 2020 44:00	the bylaw which is against this. Secondly, the surface of	2/2
<b>522</b> Dec 10 2020 11:08	the bike lanes need to be repaired to eliminate potholes	n/a
<b>F32</b> Dog 10 2020 11:01	M Thanks for listening Voulre doing a great job	n/a
523 Dec 10 2020 11.017	AM Thanks for listening. You're doing a great job.  advise trough social media if the community would be	11/4
<b>524</b> Dec 10 2020 09:53		n/a
<b>324</b> Dec 10 2020 03.33 I	Remove planter boxes from trees to make space on	II/a
<b>525</b> Dec 10 2020 05:23		n/a
020 10 2020 00.20 1	Danforth felt much nicer and I also felt significantly	11/4
	safer, especially crossing the street. Thank you for	
	paying more attention to pedestrians/cyclists and giving	
	me a space in my neighbourhood that felt like it was	
<b>526</b> Dec 09 2020 07:54		n/a
220 20 2020 07:01	would be far far more beneficial over the year than one-	4
	time events. Taste of the danforth may have gotten too	
	big, changes the character of the event, and few long	
<b>527</b> Dec 09 2020 07:52		n/a
	·-···· <b>y</b> ·	

Respondents	Response Date	Responses	Tags
		cafes/restaurants this past summer. Really appreciate	33
		the extra space for pedestrians and accelerated	
		Danforth bike lane rollout. I've cycled the entire length	
		of the Bloor & Danforth lanes and the Danforth portion	
528	Dec 09 2020 06:54 PM	got it right (The Bloor lanes west of Spadina needs lots	n/a
		& # of jobs. Yes, these are very important but not the	
		only criteria. The inclusivity and diversity of	
		neighbourhoods in Toronto is in decline. Unless	
<b>520</b>	Dec 09 2020 06:15 PM	inclusionary housing policies are mandated, people who	n/a
529	Dec 09 2020 00. 13 PW	we need to do those jobs can no longer be our Bike park rings down the side streets off of Danforth	II/a
530	Dec 09 2020 11:22 AM	would be useful, especially if we have more cyclists.	n/a
330	DC0 03 2020 11.22 7 ((V)	can pass each other, and most importantly, they need	11/4
		to be physically protected from cars. A very long stretch	
		east of (Greenwood? Coxwell?) has only a painted line	
		between bikes and cars. □	
		Need more places to sit quietly on shaded park	
		benches. Hard to find quiet place to sit and read away	
		from playground screaming and smokers, especially	
531	Dec 09 2020 03:41 AM	during COVID lockdown when the parks were the only	n/a
		silver lining in an otherwise horrible year. I wish its	
		changes can be made permanent, improved, and	
	D 00 0000 44 54 DM	extended to the rest of the city, especially in light of	,
532	Dec 08 2020 11:51 PM	recent violence against vulnerable road users.	n/a
		1. If possible, standardize the bike lanes. It is a barrier to safely crossing the street when sometimes the bike	
		lane is right beside the sidewalk, and sometimes starts	
		6 feet out. □	
		This doesn't look at the larger Local Area - public	
533	Dec 08 2020 10:39 PM	transit supporting the Local Area needs to be looked at	n/a
		areas is a bit confusing. The green matches the green	
		that is normally used for bike lanes and the the blue	
		matches the blue that is normally used for accessible	
		parking. It is a bit confusing seeing these colours.	
		Overall, very pleased with the changes made during the	
		pilot. Danforth used to feel like a highway, and from a	
50.4	D 00 0000 00 04 DM	pedestrian perspective I would avoid it like the plague.	
534	Dec 08 2020 09:21 PM	Now it feels so much more pedestrian friendly at a	n/a
		some progressive planning practices in action on Danforth Avenue. It has been so car-centric for so long	
		that I never thought I would see the day. I have noticed	
		a huge uptick in friends who are excited to visit us on	
535	Dec 08 2020 09:14 PM	the east end of the city since Destination Danforth	n/a
		intersection. It is a complete disaster during rush hour	
		now and will become even worse if you keep Danforth	
536	Dec 08 2020 09:11 PM	to one lane in a post covid world	n/a
		1	-

Respondents	Response Date	Responses	Tags
537	Dec 08 2020 08:22 PM	Thanks for asking!!  Overall, with improvements and modifications based on actual use, the pilot could be classed as a great success. We live at the corner of Bowden and Danforth,	n/a
		on the south side, and there are serious traffic flow issues that need to be addressed if this pilot is to	
		remain permanent. This is especially the case if you account for non-COVID traffic of all types and if the City is considering allowing for an increase if population density.	
		While the wider patio space and protected bike lanes are something many of us have been asking for for years, the plans as implemented have cause some serious traffic issues. For example, due to the timing of	
		the lights at Broadview, Playter, and Chester, it was always a bit difficult to turn off of Bowden onto the Danforth. Now, however, with the reduced lanes due to permanent parking lanes, from ~2-6pm it is an absolute nightmare. The current setup does not allow for rush hour traffic to move at all. This then creates a backup of	
		traffic on Bowden, which is a residential street.   An alternative that should be seriously considered is the moving of the bike lanes to one side of the street, which could be bi-directional and take up the equivalent of one	
538	Dec 08 2020 07:32 PM	car lane (like the one around Queen's Park on Wellesley. On the other side, you could then have timed parking that ceases between 3-6 or 7pm. There could be intermittent loading zones that would enable	n/a
		projects upon people who live here. The demographics of this neighbourhood is not condusive to it. Leave	
539	Dec 08 2020 07:22 PM	things alone. Just let things happen naturally. You made	n/a
540	Dec 08 2020 06:46 PM	will be back to regular grid lock - Voters can't be fooled - be cautious and listen to Torontians	n/a
541	Dec 08 2020 04:39 PM		n/a
		of a neighbourhood served by the Broadview Avenue planning study and the city keeps entertaining proposals way outside of the study conclusions without being transparent and explicit about this. All parties	
542	Dec 08 2020 04:24 PM	need to be on the same page re: how these studies are	n/a
543	Dec 08 2020 03:48 PM	happened along the Danforth for the pandemic - bike lanes, patios, artwork - so please keep it.	n/a

Respondents	Response Date	Responses	Tags
	·	zone areas that could be improved by development aka	
		areas between Pape and Greenwood. There are some	
		uses in this area that need to change, and upzoning	
544	Dec 08 2020 12:50 PM	could help with this change.	n/a
		Everybody can bike but not everybody bikes at the	
545	Dec 07 2020 08:04 PM	same speed and overtaking at junctions is scary.	n/a
		subway, convenience to shops and services used	
		frequently, the street trees. I was surprised to learn that	
		the area is only developed to half its current as-of-right	
		capacity. Should not the focus be on achieving the	
		current potential rather than aiming higher? Do we	
		know why development has not yet reached its potential? If we are currently at 2 to 3 storeys, maybe	
		the first step is to aim for 4-6. Unfortunately the LCBO	
546	Dec 07 2020 05:51 PM	and Shoppers at Ellerbeck did not integrate	n/a
340	200 07 2020 00.011 W	gridlock rather than decrease it, and gridlock adds to	11/4
		pollution. The percentage of people in this city that cycle	
		to work in downtown areas during the winter months is	
		less than 1%. So we are cutting vehicle lanes and still	
		surprised by the increase in traffic congestion. I support	
		bike lanes, but they should be removable, and cyclists	
		must share the financial load of maintenance. Because	
547	Dec 07 2020 05:44 PM	in this city, where winters are long and messy, public	n/a
		a destination. We need way more density (taller	
		buildings with 3 bed apartments to support families),	
		larger sidewalks that can support patios, more greenery	
E 40	Dag 07 2020 05:07 DM	(more and taller trees), more traffic calming and keep	n/a
546	Dec 07 2020 05:07 PIVI	the bike lanes. Make the Danforth a place people want and breath in this neighbourhood and raised our family	n/a
		here, would love to see it benefit the community for	
549	Dec 07 2020 05:05 PM	many years to come	n/a
043	D00 07 2020 00.00 1 W	encourage open spaces that invite people into the areas	11/4
		north and south of the Danforth. I would put parking	
550	Dec 07 2020 04:44 PM	underground and use existing parking for parks & patios	n/a
		east york. It's probably beyond the scope of this study	
551	Dec 07 2020 04:10 PM		n/a
		bicyclers and walkers to the Don River and valley as	
552	Dec 07 2020 02:31 PM	well as neighbourhoods west of the Don Valley.	n/a
553	Dec 07 2020 01:14 PM	Great work, fully support the city!	n/a
		Not in favour in shutting a lane of traffic in order to	
554	Dec 07 2020 01:10 PM		n/a
		show that people will come, money will be spent, and	
		small businesses boosted if we open up streets to	
		cyclists and pedestrians rather than prioritizing cars.	
EEE	Dec 07 2020 12:06 PM	Even if there isn't a massive increase in cyclists use, it makes streets safer for pedestrians and drivers too,	n/a
333	Dec 07 2020 12.00 PW	makes succes said for pedestrians and univers too,	11/a

Respondents	Response Date	Responses	Tags
		UNFETTERED WAYSTHEY'VE ALL BUT RUINED	
		THE WATERFRONT BY BLOCKING UP THE VIEW,	
556	Dec 07 2020 11:36 AM	ACCESS AND HEIGHTS.	n/a
557	Dec 07 2020 11:09 AM	reversal! □	n/a
558	Dec 07 2020 10:57 AM	No	n/a
		example, if business owners claim that they need parking spaces immediately outside their shops, don't believe them unless there is evidence.   2. Don't place too much importance on travel times for cars. Travel times for cars will increase, and this is an unavoidable effect of creating a more dynamic neighbourhood for pedestrians, cyclists, business owners, and others. We should prioritize the needs of local residents and businesses over the desire of others to drive fast through our neighbourhood.	
559	Dec 07 2020 10:47 AM	3. Find ways to improve the cycle tracks, especially at are very invasive on corners. for example, Turning from Barrington to Danforth road, jut very far out. Im finding these barriers make it difficult to do a proper turn without cutting far out into the turn. A more gentle	n/a
560	Dec 07 2020 10:15 AM	curve of those barriers instead of a right angle would  Danforth a place for everybody to fully enjoy and limit its	n/a
561	Dec 07 2020 10:07 AM	use for cars only.	n/a
562	Dec 07 2020 09:16 AM	More greenery, more gardens, more community gardens	n/a
563	Dec 07 2020 09:10 AM	Remove the bike lanes especially between Broadview and Jones	n/a
564	Dec 07 2020 06:34 AM		n/a
565	Dec 06 2020 10:12 PM	Encouraging the use of bikes reduces our transportation carbon footprint. This is really important! ☐ Also, can we put a carbon tax on patio heaters please?	n/a
566	Dec 06 2020 10:01 PM	Danforth, as should be the case for any throughfare served by a subway line	n/a
567	Dec 06 2020 09:55 PM	We do not need or want high rise or mid rise condos in our neighborhood.	n/a
568	Dec 06 2020 08:49 PM	Trying to fill in the gaps of have and have not areas on the Danforth	n/a

Respondents	Response Date	Responses	Tags
560		during the harsh time of COVID continues. So many of my neighbours and I have shared that we want it to continue. It felt like the changes really brought out the best of our neighbourhood, and made it feel much more lively and dynamic - like a European destination, or an area that, when people can travel again, would want to come visit and stroll through more. Also, as someone who lived through the shooting here, too, it felt very nurturing, to feel like the transformation brought out the best of this area, an area I truly love so much that I live in it. I think we all needed that - to feel that after something so terrible as that shooting happened, that	n/a
	Dec 06 2020 08:22 PM	Danforth. The character of the area will be ruined. Please don't destroy the Danforth!	n/a
571	Dec 06 2020 07:31 PM	Should allow some highrises	n/a
	Dec 06 2020 04:53 PM	changes for the overall quality of our lives for the area over profits. We have a diverse neighborhood so we want it to stay that way	n/a
573	Dec 06 2020 04:08 PM	wonderful vibrant street that could improve by having more people living and working along it. The subway underneath can move far more people than it does	n/a
574	Dec 06 2020 04:00 PM	survey with the exception of changing the transition zone. It is important to keep this space for parking, parks and rear access.	n/a
575	Dec 06 2020 03:21 PM	improvement. They make it practical to bike on the Danforth. THANK YOU!	n/a
576	Dec 06 2020 03:09 PM	reacting traffic signals for pedestrian crossing. I don't believe additional seating and fountains should be combined as an option in this survey as these are very different things and will lead to poor decisions. stretch in this study, it behooves the city to not include	n/a
577	Dec 06 2020 03:03 PM	the area east of the Donlands. This stretch is in critical need of development and rezoning.	n/a
578	Dec 06 2020 02:58 PM	developers including: reduced parking capacity to diminish car use □ affordable housing in all sizes: 1, 2, 3 bdrms for families □ demand construction companies re-construct roadway portions at project completion □ demand a 10% deposit from all construction companies to support commitment to municipal demands (parking, affordable housing, maintaining street repair, reduced construction interference) □	n/a
579	Dec 06 2020 02:41 PM	I am delighted by some of these suggestions.	n/a

Respondents	Response Date	Responses	Tags
	·	I find the concrete curb barriers that jut out are	
		dangerous and should be removed - there must be	
580	Dec 06 2020 02:28 PM	another option that is more safe.	n/a
		ask that more street trees be planted (and looked after)	
		as the heat and traffic fumes in the summer can be off-	
581	Dec 06 2020 02:13 PM	putting for the pedestrian.	n/a
		issues. I have lost at least 3 parking spots in front of my business and hear from customers about that and what a pain it is to drive on the Danforth. □ I agree with my customers about parking issues, congestion, and driving on Danforth. I am finding I am using side streets to get where im going to avoiding driving on Danforth and perfering to shop on either	
		kingston road or queen rather than the Danforth.	
582	Dec 06 2020 12:58 PM	and general transfer and the particular to	n/a
		Please don't change the height restrictions. Don't sell us	
583	Dec 06 2020 12:45 PM	out.	n/a
		changes are consulted DIRECTLY and not just through this survey. □ This exact type of survey had Laneway Houses built in	
584	Dec 06 2020 12:30 PM	<u> </u>	n/a
585	Dec 06 2020 12:28 PM	for the general public. NY style chairs and tables not cabled together but taken in at night.	n/a
586	Dec 06 2020 12:28 PM	you for the opportunity to input but please we need to increase density in this part of the city and anyone who says otherwise is getting in the way of our being a great city. Intensified neighbourhoods will better support our local businesses purpose built affordable rental properties will diversify the area making it just flat out more interesting. We need to be able to welcome	n/a
		sun shines straight down in the summer and there is little shade, making it difficult to walk long distances (my	
587	Dec 06 2020 12:10 PM	preferred method of getting around and shopping in the	n/a
<b>E</b> 0.0	Dan 00 0000 40 00 PM	Food trucks would be a great idea in those areas that a	
588	Dec 06 2020 12:09 PM	larger street diners near less used side streets	n/a
590	Dec 06 2020 12:02 PM	make sure these initiatives continue and develop in the	n/a
303	Dec 00 2020 12.02 1 W	attention to stop signs/lights. I'm a cyclist, but rogue	11/4
590	Dec 06 2020 11:35 AM	cyclists need to be monitored. It's dangerous.	n/a
	2 3 3 3 2 2 2 3 1 1 1 3 3 1 1 1 1 1	and walking are done in the middle of the street with	
		trees or green on either side of the walkway. It's a	
591	Dec 06 2020 11:20 AM	beautiful way to experience the street.	n/a
592	Dec 06 2020 10:51 AM	Increasing density is a good thing for the Danforth, not something to be discouraged.	n/a
593	Dec 06 2020 10:38 AM	the streets full of people but it's hard to walk with the narrow sidewalks.	n/a
594	Dec 06 2020 09:33 AM	and safety reasons. Maybe a "cycle camera" ticket system to influence cyclists to follow the rules.	n/a

Respondents	Response Date	Responses	Tags
		walks) to raise awareness and pride in the	
595	Dec 06 2020 09:04 AM	neighborhoods.	n/a
		become a model for all major streets. Every major	
		thoroughfare should have bike lanes and only one lane	
596	Dec 06 2020 09:02 AM	of traffic. That's how you get people out of their cars -	n/a
		The sidewalks aren't very pretty. I dream of the wide	
597	Dec 06 2020 09:00 AM	pedestrian boulevards in Europe.	n/a
598	Dec 06 2020 08:14 AM	Stop bending to the cyclist front	n/a
		out this project is much appreciated. As well as the	
		opportunity to give our feedback to Toronto Danforth	
599	Dec 06 2020 06:07 AM	·	n/a
		expand and improve the development of the Danforth.	
		It's a very unique and delightful opportunity for	
600	Dec 06 2020 12:30 AM	interaction with our fellow residents and visitors.	n/a
601	Dec 05 2020 10:54 PM		n/a
		Loving this upgrade. Really makes this feel like a	
602	Dec 05 2020 10:41 PM	vibrant part of the city and not a random suburb.	n/a
		permanent - it's been wonderful to see more people of	
		all ages out walking, cycling, and generally enjoying the	
		Danforth. □	
		Construction, drivers parked in bike lanes, and e-	
		scooters in cycle tracks continue to be problems,	
		however. If the issue is that rules around bike lanes vs.	
		cycle tracks are different, maybe this should be	
		simplified? Or perhaps driver testing should have to	
000	D 05 0000 40 45 DM	incorporate this in urban areas?□	,
603	Dec 05 2020 10:15 PM		n/a
004	Dag 05 0000 00:07 DM	cross the train tracks between Danforth and Gerrard	
604	Dec 05 2020 08:37 PW	without going to a main street.	n/a
COE	Doo 05 2020 00:25 DM	I really hate the idea of sky-rises coming to Danforth.	n/o
605	Dec 05 2020 06.25 PW	This glass cancer has to stop.	n/a
		sidewalks drastically reduce useable space. Need one	
		only between cars and people. This would also free up	
606	Dec 05 2020 08:08 PM	width of parking which is very dangerous as the	n/o
000	Dec 03 2020 06.06 PW	moment as there is not enough room to open the door	n/a
607	Doo 05 2020 05:42 DM	On-street patio dining opportunities should be made	n/o
607	Dec 05 2020 05:42 PM	permanent the neighbourhood Overnight, depforth went from a	n/a
		the neighbourhood. Overnight, danforth went from a	
		pretty characterless, loud, and safety-stressful place to	
		walk/ride, into a vibrant, safe, walkable, world. In a moment of intense isolation, this has had an	
c no	Dec 05 2020 04:54 PM	immeasurable effect on quality of life in my	n/a
000	Dec 03 2020 04.34 PM	minicasurable effect on quality of file in my	11/a

Respondents	Response Date	Responses	Tags
		sidewalks) on Danforth and all over the city. □	
		Ensure there is adequate space for pedestrians around	
		patios (not as important after covid but still needed).	
000	D 05 0000 00:05 DM	With patios and planters, there are some places you	/
609	Dec 05 2020 03:05 PM	have to walk single file just to make it through.	n/a
610	Doo 05 2020 02:24 DM	don't neglect cycling and the importance of providing	n/a
010	Dec 03 2020 02.34 PW	safe spaces for cyclists, pedestrians scooter users etc.	II/a
611	Dec 05 2020 02:29 PM	Keep up the great work. Hoping to see improvements to streetscapes in other parts of the city!	n/a
		nearly 30 years. There has been little improvement,	
		mostly decline. The stores have no attraction, we do not	
		shop there, eat at the mostly poor restaurants or drink at the local bars (The Only being the rare exception).	
		The nearby Legends bar looks like a drug dealers den.	
		(The Eton House! Gosh!) I do not see my neighbours,	
		people from my street on The Danforth. For example,	
		The Taste of The Danforth, everyone plans to be out of	
		town, away from the chaos and the junk food. The	
		Danforth is like a dead zone. □	
		This is in sharp contrast to the housing, lots of interest,	
		sales and renovations going on. The actual people	
		living here seem disconnected/separate from The	
040	D 05 0000 00 40 DM	Danforth. □	,
612	Dec 05 2020 02:13 PM	Domforth is loved many suited an associated off Domforth	n/a
642	Dec 05 2020 01:48 PM	Danforth is loud - more quiet spaces just off Danforth	n/a
013	Dec 03 2020 01.40 FW	(back patios, parkettes with facilities) needed pedestrians wandering into and across them. Also,	11/4
		drivers parking their cars and standing in bike lanes.	
		Plus cyclists on the sidewalk! Hopefully this will work	
614	Dec 05 2020 01:47 PM	itself out as people become accustomed to the changes.	n/a
<u> </u>		province so that we can get an income tax to pay for	
615	Dec 05 2020 01:38 PM	green initiatives in this climate emergency.	n/a
616	Dec 05 2020 01:37 PM	Better enforcement of cars in the bike lanes.	n/a
		to Pape has a certain character. If we loose this	
		character, it is important that you improve and support	
617	Dec 05 2020 12:39 PM	other streets, such as Pape.	n/a
		respond to this survey (which took about 45 minutes)	
		put thought and effort into providing information. I hope	
		it will be taken into serious consideration as we are the	
		people who will be the users the final results of this project and, through our taxes, help to fund it. I suggest	
619	Dec 05 2020 12:38 PM	that, if it is not already part of the official plan, to add	n/a
010	DCC 03 2020 12.30 FW	improvements and think many of the changes would	11/4
619	Dec 05 2020 12:34 PM	make this an even better place to live.	n/a
013	200 00 2020 12.0 <del>1</del> 1 W	mano and an oven botter place to live.	. I, G

Respondents	Response Date	Responses	Tags
		to get it right. This has not been the case for at least the	
		last decade. Learn from past efforts and strive to do	
620	Dec 05 2020 12:28 PM	better.	n/a
621	Dec 05 2020 12:26 PM	beaches area has gone through that and it has greatly changed the character of that neighbourhood.	n/a
021	DC0 00 2020 12.20 1 W	I always imagined what it would be like to have bike	11/4
		lanes on the Danforth. But I knew it was just a fantasy,	
		and probably would never come. The first time I rode on	
		the Danforth's new bike lanes, I actually got teary-eyed.	
622	Dec 05 2020 12:25 PM	It was quite literally a dream come true. Thank you, and	n/a
623	Dec 05 2020 12:01 PM	good over the winter please - we need all the cheering	n/a
020	D00 00 2020 12.011 W	rules (e.g. pedestrians not starting to cross when red	11/4
		hand appears) then traffic would flow better and be	
		safer, the city should increase enforcement accordingly	
624	Dec 05 2020 11:25 AM	to ensure all parties adhere to the law	n/a
625	Dec 05 2020 11:13 AM	No	n/a
020	D00 00 2020 11.10 7 ((v)	New bylaws about empty stores and buildings, stricter	11/4
626	Dec 05 2020 11:12 AM	control of types of storefront and buiness	n/a
		good work trying to keep the Danforth liveable at the	
627	Dec 05 2020 10:28 AM	same time as developing for the future.	n/a
628	Dec 05 2020 10:25 AM	incentives for homeowners for laneway housing	n/a
020	DC0 00 2020 10.20 7 ((V)	indentives for floritedwifers for farleway flousing	11/α
629	Dec 05 2020 10:10 AM	Yes	n/a
		between the parking and the sidewalks led to a lot of	
620	Doo 05 2020 00:46 AM	pedestrians in the bike lanes, especially without	2/2
630	Dec 05 2020 09:46 AM	checking for cyclists. I had a number of close calls with	n/a
631	Dec 05 2020 09:45 AM	nope	n/a
		when people are going homeless and hungry? I get it's	
		an attempt to attract more people to bring money in, but	
		how can we be investing so much in the future when	
		there are so many issues today. Also, why not find a way to embrace the diversity of Danforth. Such a	
632	Dec 05 2020 08:30 AM	beautifully unique stretch Donlands to Coxwell. Let's	n/a
		improve the liveability of this city. Projects like this, if	-
		done well, can make Danforth a street that could pop up	
633	Dec 05 2020 08:26 AM	on travel forums as the 'must see' things to do when	n/a
634	Dec 05 2020 07:44 AM	the process. Let's continually iterate rather than thinking we can figure it out all at once.	n/a
034	DCC 00 2020 07.44 AW	encourage more better quality signage for retail ie: less	11/4
		cheap backlit, allow new sidewalk patios to remain	
		permanently, loosen controls on patios where space	
635	Dec 05 2020 06:52 AM	permits on adjoining side streets with large open areas	n/a

Respondents	Response Date	Responses	Tags
		Get rid of those bike lanes. □	
636	Dec 05 2020 02:56 AM		n/a
		and people return to their daily commutes, to return	
		Danforth to its former 2 lanes per direction layout and to	
637	Dec 05 2020 01:32 AM	ease traffic issues, before any further development	n/a
638	Dec 05 2020 12:28 AM	No	n/a
		distance and cyclists need more space in residential	
639	Dec 05 2020 12:21 AM	neighborhoods.	n/a
640	Dec 05 2020 12:07 AM	no	n/a
		(and similar neighbourhoods) is because of their small-	
		scale, small-town charm. If this is lost by adding bigger	
		and wider buildings, esp. with mediocre to bad	
		architecture, right on the avenue, this charm will be lost,	
641	Dec 05 2020 12:04 AM	destroying what we are in fact trying to improve.	n/a
		considering the magnitude of all the changes. As long	
		long term resident of the neighbourhood I found it a bit	
		distracting both walking and driving between the bike	
		lanes, the tables in the street, and the coloured patterns	
642	Dec 04 2020 11:43 PM	on the road. I also did less shopping since street	n/a
		baby with Regent park/ canary district design and have	
		Jane Jacobs watch while they do it and it will come out	
643	Dec 04 2020 11:37 PM	alright.	n/a
		I am very concerned about laneway houses they take	
644	Dec 04 2020 10:34 PM	away privacy and sunlight, and are not affordable.	n/a
		Independent small businesses and low-to-middle-	-
645	Dec 04 2020 10:33 PM	income population are at risk and need protection.	n/a
		experience. I still don't feel safe walking with my child	
		on the danforth. Road is too busy, sidewalks too busy in	
646	Dec 04 2020 10:23 PM		n/a
		I really appreciate safe cycling lanes on the Danforth	. =-
647	Dec 04 2020 10:00 PM	, , ,	n/a
• • • • • • • • • • • • • • • • • • • •		so important to maintaining the character of the street. I	,
		welcome increased density as long as the street's	
		current diversity is maintained or increased. Small	
		family-owned restaurants such as Makkah, Le Plato,	
		and Sakawa Coffee make the street special and it's	
		important that these businesses are supported. More	
648	Dec 04 2020 09:57 PM	green space and public art would also contribute to	n/a
3.0	= - 5 C . = 0 = 0 0 . 0 . 1 W	O. T. T. P. S. S. S. P. S.	, =.
649	Dec 04 2020 09:33 PM	Let's do this!	n/a
340	2 3 3 1 2020 00.00 1 W	there is hope, where there is determination, there are	. 1/ 🛥
650	Dec 04 2020 09:31 PM	results.	n/a
030	530 01 2020 03.011 W	separated bike lanes, enhanced public transit, and	11/4
		adding additional, large-scale green (i.e. a tree instead	
651	Dec 04 2020 09:27 PM	of a planter)	n/a
031	500 07 2020 03.27 1 W	of a plantof)	11/a

Respondents	Response Date	Responses	Tags
		intersections, Buildings higher than 4 stories will ruin	
		our beautiful neighbourhood. Please, please save the	
652	Dec 04 2020 09:06 PM	beauty and light!	n/a
		difference with the initial pilot. My brother and sister-in-	
		law were visiting this summer and we were actually able	
		to bike all along the Danforth, stopping at shops along the way much more easily without stressing about traffic	
		safety. The patios were a much-needed improvement	
653	Dec 04 2020 08:58 PM	and the whole experience of the Danforth has changed	n/a
	2020 01 2020 00.00 1 III	densification purely for private profit, not for public	11,0
		good. It rarely mentions "affordable housing," never	
		mentions public housing, doesn't touch on transit,	
		seems to completely ignore accessibility issues, and	
		gives me little confidence that the needs of the people	
654	Dec 04 2020 08:53 PM	who live here matter at all. It reads like a survey created	n/a
		(adjacent buildings) with other street furnishings and	
		obstacles to provide minimum 3m clear way on	
		sidewalks. More trees (not in the yorkville annual tree replacement sense) select diverse resilient species.	
		New developments must meet net zero development at	
		a baseline minimum. The Danforth should exemplify	
655	Dec 04 2020 08:33 PM	architectural and design excellence. Buildings must be	n/a
		Eight stories is too high on the Danforth. Perhaps six,	
656	Dec 04 2020 08:31 PM	but preferred five max.	n/a
657	Dec 04 2020 08:30 PM	no	n/a
		Please lower building height. Some look like 7 storeys.	
658	Dec 04 2020 08:30 PM	Too tall for neighborhood	n/a
		Someone should test out turning onto the danforth from	
659	Dec 04 2020 08:20 PM	, ,	n/a
		add real value for the vast majority of the local	
000	D 04 0000 00:44 DM	community. All nice stuff but doesn't mean much	
660	Dec 04 2020 08:11 PM	except to favour the few, excite the bureaucrats and	n/a
661	Dec 04 2020 08:10 PM	The changes we saw this summer were terrific; I wish they will become permanent.	n/a
001	Dec 04 2020 00.101 W	they will become permanent.	11/4
662	Dec 04 2020 08:04 PM		n/a
		protect the health and safety of the residents of the area	
000	Doo 04 2020 07:50 DM	and not on bringing people to the Danforth from outside	nla
663	Dec 04 2020 07:58 PM	the area.	n/a
		ugly,and would be much nicer with tasteful, uniform, street lighting, benches, planters, trees, boxes in all	
664	Dec 04 2020 07:44 PM	,	n/a
	230 01 2020 07.77 1 W	and visual artists. Help keep the small independent	.,, 4
665	Dec 04 2020 07:40 PM	· · · ·	n/a

Respondents	Response Date	Responses	Tags
		busiest streets. It will always have traffic which is great	
		for small businesses that call Danforth home stop	
		catering to cyclists and making it harder to drive	
		especially during a pandemic. We are losing enough	
		residents as it is with people moving further North,	
		losing businesses. Don't make it worse, I grew up here	
		but have to depend on my vehicle, if I cant do it in the	
		city I live I I will eventually move where it is cheaper to	
666	Dec 04 2020 07:20 PM	live and more convenient for myself and my family to	n/a
000	Dec 04 2020 07.20 1 W	developers buying up corners and sitting and waiting .	11/a
007	D = 0.4 2020 07:44 DM	Also public transit Danforth line is s mess too old to be	
667	Dec 04 2020 07:11 PM	·	n/a
		the bike lane without looking. Ensure timely snow	
		clearing of bike lanes. Aggressive ticketing of vehicles	
668	Dec 04 2020 07:10 PM	in bike lanes.	n/a
669	Dec 04 2020 07:00 PM	Would love to see an open market for pop up shops	n/a
		traffic in the new buildings that will come. I hope there is	
		some thought given to construction schedules and other	
		possible disruptions that may occur. I have yet to see	
670	Dec 04 2020 06:58 PM	this worry dealt with in any part of Toronto in my over 70	n/a
		Incorporated green spaces with buildingslove the	
671	Dec 04 2020 06:58 PM	Logan park. Want more of these on the man avenue	n/a
0.1	D00 01 2020 00:00 1 III	Grange Park) with respect to street furniture is so tacky	11,7 4
		and amateurish. Hire somebody from Denmark who has	
		some taste, or find out who did the Grange Park re-	
672	Dec 04 2020 06:56 PM	design. It is a real treasure in our ugly city.	n/a
012	Dec 04 2020 00.30 1 W	deal with this new arrangement, arranged for 'fair-	II/a
070	D 04 0000 00:54 DM	weather' cyclists while the vehicular traffic suffers	1 -
6/3	Dec 04 2020 06:54 PM	more than ever.	n/a
		neighbourhood . I look at what has happened and what	
		is being planned for the west end of Toronto and it is	
674	Dec 04 2020 06:40 PM	terrible, far too many condos, condos do not make a	n/a
		Please prioritise people over cars or multinational	
675	Dec 04 2020 06:36 PM	corporations.	n/a
676	Dec 04 2020 06:32 PM	No.	n/a
		NO BIG BOX STORES. And how many Shoppers Drug	
677	Dec 04 2020 06:26 PM	Marts are in that 6km?! It's ridiculous	n/a
		Focus on maintaining and improving what presently	
678	Dec 04 2020 06:19 PM	exists as opposed to enlarging or replacing it.	n/a
679	Dec 04 2020 06:17 PM	Green space we all need it	n/a
010		community spirit (love that man businesses are run by	
620	Dec 04 2020 05:11 PM		n/a
000	D00 07 2020 00.11 FW	,	11/ CI
694	Dec 04 2020 03:00 PM	No road patios. Better automation with traffic controls.	n/a
001	Dec 04 2020 03.00 PW	Dedicated turning lanes at all intersections.	11/4

Respondents	Response Date	Responses	Tags
		issues. In the pilot project there seemed to be some lack of planning. For example: there is a building west of Greenwood with many seniors but nowhere for them to safely access wheeltrans. The next iteration needs to	
682	Dec 04 2020 01:08 PM	take everyone into account. Particularly those who are	n/a
683	Dec 04 2020 01:04 PM	more often after COVID  More permanent separation for cycle tracks - drivers keep knocking them into the lane  IMPORTANT - ensure any construction done along this area properly accounts for the safety of cyclists by providing a clearly marked space to cycle	n/a
684	Dec 04 2020 12:50 PM	Extend the project past Victoria Park westward please	n/a
685	Dec 04 2020 11:07 AM		n/a
		should be low rise to maintain the character, rising behind that and then an transition zone behind that to blend with the housing behind. I small number of 8-9 storey blocks woud be acceptable but zoning to encourage this along the Danforth would be a disaster	
686	Dec 04 2020 09:41 AM	for the economy of this area, which supports a unique	n/a
687	Dec 04 2020 08:36 AM	drivers are learning to drive with the new bike lanes.  Too many cyclist have been hit by right turning cars.  Keep it simple while people adjust	n/a
688	Dec 04 2020 12:07 AM	to see what is happening. And the public art you added this past summer is wonderful - murals, signal boxes - relatively inexpensive to do, gives artists another canvas, and can be changed easily.	n/a
	D 00 0000 40 40 D14	infrastructure needs to keep up with the increasing	,
689	Dec 03 2020 10:42 PM	population. safe and there is not enough room for everything - cars,	n/a
690	Dec 03 2020 10:37 PM	street patios, bike lanes, parking, loading zones & wider sidewalks. Improve with greenery and some mid-size affordable housing buildings, (esp. east of Pape, which needs an uplift), but keep the character of the Danforth	n/a
090	D00 00 2020 10.07 1 W	needs an apinty, but keep the character of the Daniotti	11/4
691	Dec 03 2020 10:14 PM		n/a
692	Dec 03 2020 10:06 PM	Keep Danforth ad is stop trying to ruin the neighbourhood	n/a
693	Dec 03 2020 09:36 PM	both ways in January not logical) Removable in winter as needed or for special street events. Remove or shrink the intersection extensions.	n/a

Respondents	Response Date	Responses	Tags
		intensification as a general matter and then caving to	
		nimbys when it comes to the specific. It is also driven by	
		the eternal squawk of "where will people park". While	
		the City needs to listen to public concerns it ought not	
		allow opposition to the specific to destroy the general	
694	Dec 03 2020 09:08 PM	plan. Nor should it allow parking and vehicles generally	n/a
		still use it and catering to a select group and causing	
		more traffic takes away time from our families and	
		causes stress on individuals, if we are to feel like we are	
		taking more time to get to and from our occupations.	
		Catering to millennials which as my study shows I am	
695	Dec 03 2020 08:31 PM	, , , , , ,	n/a
		Less bike lanes. Additional off street parking spaces	
696	Dec 03 2020 07:29 PM	and multi level garage	n/a
		downtown. We like the community feeling, of belonging.	
		Hi rise condo impacts that feeling. NO HIGH RISE. Mid	
697	Dec 03 2020 07:10 PM	rise close to subway station only, in very specific	n/a
		The area cannot support higher density and will lose the	
698	Dec 03 2020 07:07 PM	character of a small town we currently have.	n/a
	D 00 0000 00 07 DM	Take into consideration climate breakdown in all	,
699	Dec 03 2020 06:37 PM	decisions including the bike lanes.	n/a
		would beg someone from the city to come eastbound	
		along Danforth and turn right (south) on to Rhodes Ave	
		(just west of Coxwell), in the dark is better but anytime,	
		you can not see the bike lane at all, it is a blind turn.	
		Those garden boxes make it impossible to get close	
700	Dec 03 2020 06:32 PM	enough to see and with the parked cars they block the cyclists. Especially at night, I would estimate 70% of	n/a
700	Dec 03 2020 00.32 FW	the longest time I've lived in one part of the city. I love	11/a
		the walkabilityI love seeing the sunrise on my way to	
		work (I walk most days) and the sunset on my walk	
		home. I love the charm of the local restaurants and	
		businesses. This area caused me to realize why buying	
		local was so important. I love the access I have to	
		transit if I require it. This area has everything a person	
		needs. With the pandemic, planning housing for more	
		people to live in to this area is not ideal. Already on my	
		way home from work I feel the need to detour off the	
		Danforth most times. In the summer especially when	
		the extended patios were opened and bike lanes started	
		I found it impossible to keep a safe distance and would	
		get anxiety trying to maintain social distance. I'd often	
		skip my walk along the Danforth (which typically had me	
		walk in and spending money at local businesses) I	
		found myself trying to get home by walking up	
701	Dec 03 2020 05:48 PM	residential streets and not stopping at business and	n/a
		have to go down a major street? A right turn has	
702	Dec 03 2020 05:33 PM	become dangerous. Wait until there's ice all over it.	n/a

Respondents	Response Date	Responses	Tags
		the danforth without an illegally modified vehicle	
703	Dec 03 2020 05:31 PM	damaging our hearing.	n/a
704	Dec 03 2020 05:30 PM	No condos	n/a
705	Dec 03 2020 05:02 PM	not at the moment. THANK YOU	n/a
706	Dec 03 2020 04:59 PM	appointments and errands with my 8 year old on the road with me. Without bike lanes he would be on the sidewalk carefully dodging pedestrians while I was on	n/a
707	Dec 03 2020 02:35 PM		n/a
708	Dec 03 2020 01:43 PM	more enforcement of driving laws, to ensure that unsafe driving and parking is not tolerated.	n/a
700	Dec 02 2020 04:20 DM	located at the north of Danforth behind the proposed 8-9 story blocks they would inevitably be overshadowed.  The city should incentivize developers to develop smaller lots rather than mega lots to maintain the	
709	Dec 03 2020 01:38 PM	current 'granular' streetfront. impede traffic destined to backfire. Vehicle drivers will	n/a
710	Dec 03 2020 01:20 PM	just avoid shopping there.	n/a
711	Dec 03 2020 01:05 PM	urge you to extend them to at least Victoria Park in the near-term, and start planning for an extension to Kingston Rd. Thank you.	n/a
712	Dec 03 2020 12:50 PM	in a hurry to help restaurants during the pandemic. I get it. In future, if these become permanent, please set some stringent good standards for good design for patio furniture, for sightlines on the sidewalks, for pedestrian right of way on sidewalks. Typically I am a pedestrian and a cyclist. But I do live in the neighbourhood so I frequently drive on Danforth to go out of the neighbourhood. The messy road with all the new markings and patio furniture and cycling lanes and parking spots and turning boxes definitely requires that you drive more slowly. However I am terrified I am going to hit a cyclist racing through an intersection as I turn right. I know the purpose of all this is to reduce collisions and probably to discourage driving by making	n/a
740	Dec 02 2020 44:02 AM	more people access to housing in this wonderful	n/o
113	Dec 03 2020 11:03 AM	neighbourhood	n/a

Respondents	Response Date	Responses	Tags
Respondents	Response Date	especially to car riders and small businesses. Car riders are put at a high safety risk because they can't safely exit their vehicle when parked along the street next to the bike lines. On one side at the bike lanes and on the other side is the road with a very close proximity to the vehicles. A serious accident is inevitable to happen given this situation. I for one can't safely take my baby out of the car when parked on the street to take him to his appointment located on the Danforth. My safest option is to take out my baby from the side of the car closest to the sidewalk curb which ends up being next to the bike lanes, I have no space to safely open my door and no space to safely get out of my car without a cyclist honking their horn and or yelling at me.   I also used to love supporting local shops on the	lags
714	Dec 03 2020 10:17 AM		n/a
715	Dec 03 2020 10:17 AM	building on that and make the Danforth for everyone. Thank you!	n/a
716	Dec 03 2020 10:14 AM	negative impact on the neighbourhood. We need an interim plan.	n/a
717	Dec 03 2020 09:55 AM	good survey.	n/a
718	Dec 03 2020 09:07 AM	day. The pilot has made the whole experience much more liveable the 24 hour parking makes parking easier, driving is less stressful, I feel safer as a pedestrian. I choose to shop on the Danforth more now make Danforth an human-scale example of what	n/a
719	Dec 03 2020 08:58 AM	Toronto neighbourhoods could be.	n/a
720	Dec 03 2020 12:09 AM	No. I would spend more time (and money) on the Danforth	n/a
721	Dec 02 2020 06:57 PM	with the cycle path, patios, nice walking spaces. I would actually spend time there, rather than just go for one thing and leave.	n/a
722	Dec 02 2020 06:45 PM	the rest of Toronto should achieve! NOW expand sidewalks & real protection on the VIADUCT so we can reach it safely from the west end. Thank you.	n/a
723	Dec 02 2020 06:26 PM	Great work! Keep transforming this city to be more urban, more sophisticated, and less 50s car centric!	n/a
724	Dec 02 2020 05:15 PM	the Danforth but my primary mode of transport along the Danforth is by car. I am also a cyclist and do not need the dedicated bike lanes on the Danforth.	n/a
725	Dec 02 2020 05:11 PM	intersection; longer turn lanes; separation of car/bike/pedestrian signals, to clear the intersections	n/a

Respondents	Response Date	Responses	Tags
	·	profile but low usable space. le. new LCBO building	
		(Ellerbeck), new Scotiabank building (Pape). Such	
		architecture is waste of space, where 2-3 floors would	
		have same footprint and more housing.	
		Sidewalk design is extremely important as well.	
		Scotiabank takes 50% width for their accessibility +	
		railings. That applies also for construction process that	
726	Dec 02 2020 05:01 PM	seems to be able to take over all other priorities. Do not	n/a
		Danforth and Main. After two miserable interactions by	
		car, we have stopped shopping at Sobey's, changed our	
		meds to another Shoppers Drug Mart and take Uber to	
		the Woodine Station to catch the subway or use the	
		Kingston Road buses downtown. Please expand this	
727	Dec 02 2020 03:33 PM	idea down Danforth, it will help the restaurants and	n/a
		Long-term, actually mid-term plan to phase out all	
728	Dec 02 2020 02:26 PM	private cars in the study area including EVs.	n/a
		riding on rural highways than on the Danforthtill now.	
		For me, the bike paths have been a game changer and	
		I ride from Broadview to and up Woodbine regularly.	
		But, more signage/paint is needed to help pedestrians	
		and people using the parking as there are many who	
	D 00 0000 04 00 DM	step into or walk in the bike path almost unknowingly.	,
729	Dec 02 2020 01:29 PM	Happens multiple times every single time I ride there.	n/a
		it maintains a more human-scale level of development	
		and retains a connected integration between the	
		streetscape and the dwellings of individuals. As such I strongly support the construction of low to mid rise	
730	Dec 02 2020 01:13 PM	mixed use development along the Danforth to allow	n/a
730	DCC 02 2020 01.101 W	building metaphorical pyramids,designing our efforts to	11/4
		memorialize a past that serves no one's present or	
		future. Just as we know the inequality of the Danforth	
		today stems from height and density restrictions which	
		have endured for more than a century, leading to	
		suffering, we must plan not just for the needs of today,	
		but also of the future, and our lack of ambition to reduce	
		the lack of access and massive inequality is distressing,	
		especially as so much of this planseeks to retrench the	
		ambitions of the 19th century, which caused suffering to	
731	Dec 02 2020 12:46 PM	grow in the 20th century, and with each backwards-	n/a
732	Dec 02 2020 11:53 AM	fewer cars = better	n/a
733	Dec 02 2020 11:34 AM	Remove the bike lanes on the Danforth.	n/a
		gledhill and main. Main access onto danforth by car is	
		at westlake and oakpark. Traffic, any day and time of	
		day is backed up and I am often unable to turn left onto	
734	Dec 02 2020 11:19 AM	danforth as the traffic is backed up through the	n/a

Respondents	Response Date	Responses	Tags
		consultation? How can the artscape or park spaces reflect the indigenous cultures of Toronto and make	
735	Dec 02 2020 11:16 AM	indigenous people feel included in this community? improvement to Danforth from Broadview to Victoria Park. I didn't see much here about the portion from Main to Victoria Park and it is important to include that area and improve it. It is currently pretty unappealing	n/a
736	Dec 02 2020 10:59 AM	visually and the retail mix is poor. The area called "Shoppers World" could stand to be improved a lot as it	n/a
737	Dec 02 2020 10:57 AM		n/a
738	Dec 02 2020 10:24 AM	better, more sustainable future. Forgot to add: can you please put compost bins in the parkettes? Must make sure dog owners don't put dog waste there though.	n/a
739	Dec 02 2020 10:18 AM	more livable for people. Please make the Danforth bike lanes permanent if there is only one thing that stays, that must be the top priority. Finally, we are safe commuting on bikes! Thank you.	n/a
740	Dec 02 2020 10:02 AM	fenced sidewalk patios create bottlenecks even before the addition of further tables, planters etc. Needs to be monitored as this makes physical distancing, one of the objectives, impossible, as well as creating an obstacle	n/a
	Dec 02 2020 08:54 AM	I do not support mid-rise development along the Danforth, only low-rise buildings.	n/a
742	Dec 02 2020 05:59 AM	businesses that are here today gone tomorrow build ttc second exits on the Danforth	n/a
743	Dec 02 2020 12:50 AM	don't dawdle. get it done!	n/a
744	Dec 01 2020 09:52 PM	another way to make patios larger without putting them on the street. Walking between the patios was an awkward experience. For me, all the food and dining should be on one side and all the walking, cycling, parking and driving should be on the other. Just feels chaotic and cluttered to me the way it was this past	n/a
745	Dec 01 2020 09:32 PM	the summer as it was unsafe. As a result we made few trips there for fun as going through back streets wasn't very safe either. This summer we travelled to Danforth frequently to sightsee, run errands or just for a ride. As a result we spent more than usual and discovered many	n/a
746	Dec 01 2020 09:06 PM	no	n/a
	D 04 0000 00 04 714	from passengers existing on drivers side □ Markings for where you can park could be a little clearer, especially car lengths (minimize wasted space by poorly parked cars)□	
747	Dec 01 2020 09:01 PM		n/a

Respondents Response Date	Responses	Tags
	conclusion to the public consultation. Covid is excuse	
- 12 D	for anything councillors want to push through. The	,
748 Dec 01 2020 08:38 PM	·	n/a
	to the Main Danforth area, I hope that putting a park and parkettes for all the residents and dogs that live in	
	this area is a priority. We are very limited to green	
<b>749</b> Dec 01 2020 08:21 PM	·	n/a
	businesses and nabourhood and gridlocking people	
<b>750</b> Dec 01 2020 08:00 PM		n/a
<b></b> 4 D	Consider the safety of the bike connection between	,
<b>751</b> Dec 01 2020 06:41 PM	Sherborne and Broadview.	n/a
<b>752</b> Dec 01 2020 06:33 PM	Include daylighting studies in all your public information.	n/a
200 01 2020 00.001 W	Overall I find what has occured to be very positive. Am	. 1/ 🔾
<b>753</b> Dec 01 2020 06:30 PM		n/a
	caused severe traffic congestion and is delaying shuttle	
	buses when the TTC subway is closed for construction.	
	Restore 4 lanes of traffic on Danforth. The unnecessary	
<b>754</b> Dec 01 2020 06:23 PM	closures of Lake Shore Blvd on 25 consecutive weekends contributed to increased traffic congestion on	n/a
764 Dec 01 2020 00.201 W	The Danforth is a vibrant community that we must try to	II/G
<b>755</b> Dec 01 2020 06:09 PM	· ·	n/a
	normally do not ride bikes on the Danforth (because	
	they didn't feel safe before) that it was a great addition	
	and that they tried it out and really enjoyed it. Some	
	even cycled with their children.	
<b>756</b> Dec 01 2020 05:28 PM	Having the patios extend onto the sidewalk was also	n/a
	to clearly invite more housing. And more housing is	
	very good for retail shops and restaurants ( see the	
	inprovement in the last five years at Woodbine and	
<b>757</b> Dec 01 2020 04:21 PM	, ,	n/a
<b>758</b> Dec 01 2020 03:56 PM	from being one of the worst streets to walk or cycle on to one of the best over a short period of time.	n/a
7 30 Dec 01 2020 03.30 Fiv	Covid was great and should be done every year. It	11/4
	provided a festive air to the street and when tourists	
<b>759</b> Dec 01 2020 02:45 PM	·	n/a





## Q 48. What key points about the history of Danforth Avenue do you think we should know as part of our heritage study?

Answered 572 Skipped 1955

Answer Choices	Responses %	Responses #
1.	99.83%	571
2.	68.53%	392
3.	44.06%	252
4.	21.85%	125
5.	13.29%	76

Respondents	Response Date	1.	Tags	2.	Tags2	3.	Tags3	4.	Tags4	5.	Tags5
-		Greek Neighbourhood!!!!	n/a	n/a	n/a	n/a	n/a	n/a	n/a	n/a	n/a
		Would be interested in more of the history of the middle eastern area of the danforth									
	<b>2</b> Jan 24 2021 05:45 PM	around the mosque	n/a		n/a	n/a	n/a	n/a	n/a	n/a	n/a
;	<b>3</b> Jan 24 2021 12:55 PM	It's a main street	n/a	n/a	n/a	n/a	n/a	n/a	n/a	n/a	n/a
	<b>4</b> Jan 24 2021 11:51 AM	heritage buildings and mom&pop businesses should receive special cosideration	n/a	public washrooms are currently non-existent and are NEEDED NOW Later development since	n/a	n/a What it was like to live	n/a	n/a	n/a	n/a	n/a
	<b>5</b> Jan 22 2021 06:23 PM	Early settlers	n/a	•	n/a	here during those times	n/a	n/a	n/a	n/a	n/a
				History of peoples (cultural groups) who built							
	6 Jan 22 2021 05:06 PM		n/a	,	n/a	n/a	n/a	n/a	n/a	n/a	n/a
	7 Jan 22 2021 01:10 PM	· ·	n/a	Greek heritage	n/a	Original stores	n/a	n/a	n/a	n/a	n/a
		All Faith must be included as				More EV charging	,	Reduced Industrial			
	8 Jan 22 2021 11:11 AM	Heritage	n/a	More aesthetic view	n/a	locations the not-so-great history of	n/a	Vehicles	n/a	Family friendly stores	n/a
· ·	<b>9</b> Jan 22 2021 10:50 AM	Indigenous people who lived in the area prior to the arrival of the settlers, and what happened to them	n/a	The role of the Church and the Glebe Lands; the history of how it was first built in the 1910-1930 burst of construction	n/a	white protestant anti- immigrant attitudes post world war 1 (e.g. Toronto's first anti-vax movement was born here; anti-immigrant protests by WW1 veterans near Earl Haig ave)	n/a	The history of the market gardens in the area is under-appreciated and would be great to highlight	n/a	Set up a call with our fantastic local Danforth historians! (Joanne Doucette and Barbara Myrvold)	n/a
10	<b>0</b> Jan 22 2021 01:10 AM	I don't know this myself, but I would like heritage interpretation to provide a more clear picture of what the area looked like before European settlers arrived, and in the first couple centuries before "development" of the Danforth really began in the late 1800s.	n/a	n/a	n/a	n/a	n/a	n/a	n/a	n/a	n/a
	<b>1</b> Jan 22 2021 12:23 AM	Large buildings like churches and mosques should not be added to the streetscape. What existed should be preserved, but no more. The mosque near Donlands was	n/a		n/a	n/a	n/a	n/a	n/a	n/a	n/a
•	1 Jan 22 2021 12.20 AW	What is was like 100 years	. I/ G	town and how it came to	1./ 4	the link between parks	- ι, α	11/4	11/4	11/4	11/4
1:	<b>2</b> Jan 21 2021 09:35 PM		n/a		n/a	and the community	n/a	n/a	n/a	n/a	n/a
						,					

Respondents	Response Date	1.	Tags	2.	Tags2	3.	Tags3	4.	Tags4	5.	Tags5
						I would like the significant					
						names of places to be					
				how it was accessed		honoured, e.g. Playter					
		Indigenous history, use of,		before the Viaduct was		Av./Estates maybe					
1	<b>3</b> Jan 21 2021 05:22 PM	life along Danforth Av.	n/a	built	n/a	plaques/notice boards	n/a	n/a	n/a	n/a	n/a
		Buildings that are significant		famous architects'							
1	<b>4</b> Jan 21 2021 04:54 PM		n/a	buildings	n/a	n/a	n/a	n/a	n/a	n/a	n/a
				changing immigration				former landmarks and			
1	<b>5</b> Jan 21 2021 04:45 PM	architectural features	n/a	patterns	n/a	postwar growth	n/a	retail institutions	n/a	n/a	n/a
		Signage identifying historic		i e							
1	6 Jan 21 2021 11:59 AM		n/a	n/a	n/a	n/a	n/a	n/a	n/a	n/a	n/a
						This question is so vague -					
		Keep as much of the history				YOU should know the					
1	7 Jan 20 2021 05:17 PM		n/a	Keep all brick buildings.	n/a	history and maintain it!	n/a	Keep all the churches!	n/a	n/a	n/a
	, ,,,,,,,,,,,,,,,,,,,,,,,,,,,,,,,,,,,,,	,		Embrace the history of		, , , , , , , , , , , , , , , , , , , ,					
				originally being on the							
1	8 Jan 20 2021 04:33 PM	Previous land uses.	n/a	wrong side of the city.	n/a	n/a	n/a	n/a	n/a	n/a	n/a
-	5dii 26 262 i 6 ii 66 i iii	How did development occur	117 04	Ownership, whether local	11,7 4		117 64	1,00	11,0	1,1,4	11,7 4
		along the street (eg. dates,		or remote investment				The impact of vehicles		How were buildings	
1	<b>9</b> Jan 20 2021 03:31 PM	, ,	n/a	over time.	n/a	Who were the developers.	n/a	over time (good and bad).	n/a	repurposed over time.	n/a
	0411 20 2021 00:011 111	i'm not sure, i don't really	11/4	over time.	11,74	Title were the developere.	TIVA	ever time (geed and bad).	11/4	repurpeded ever time.	11,7 4
2	20 Jan 20 2021 03:27 PM	-	n/a	n/a	n/a	n/a	n/a	n/a	n/a	n/a	n/a
	21 Jan 20 2021 12:18 PM		n/a	historic moments	n/a	n/a	n/a	n/a	n/a	n/a	n/a
	Jan 20 2021 12.10 1 W	bloor bridge to Woodbine	11/4	transportation, churches,	II/a	TI/A	11/a	II/A	II/a	Ti/a	II/a
2	22 Jan 20 2021 11:52 AM	_	n/a	community history	n/a	n/a	n/a	n/a	n/a	n/a	n/a
	Jail 20 2021 11.32 AW	various cultures that have	11/a	long-forgotten, but much	II/a	II/a	II/a	II/a	II/a	II/a	II/a
•	23 Jan 20 2021 11:18 AM		n/a	loved businesses	n/a	n/a	n/a	n/a	n/a	n/a	n/a
2	Jail 20 2021 11.16 AW		II/a	loved pusifiesses	II/a	II/a	II/a	II/a	II/a	II/a	II/a
		immigrant built									
•	14 Ion 10 2021 10:49 DM	businesses/restaurants -	n/o	n/o	n/o	nla	nlo	n/a	n/o	2/2	n/o
	24 Jan 19 2021 10.46 PW	local mom and pop owned	n/a	n/a	n/a	n/a	n/a	n/a	n/a	n/a	n/a
	E I = 10 0004 40:44 DM	Charle Tayon	-1-	Muslim migration around		- /-		n / n	-1-	10 / n	-1-
2	25 Jan 19 2021 10:44 PM	Greek Town	n/a	Madinah Masjid	n/a	n/a	n/a	n/a	n/a	n/a	n/a
	40 0004 00 47 504		,	History of relations with	,	from forestry, farming to	,	History of the Don Valley	,	History of the evolution of	,
2	Jan 19 2021 09:47 PM	History of area pre-columbian	n/a	First Nations & Europeans	n/a		n/a	and the Viaduct ???	n/a	Danfroth Avenue	n/a
		a description what the area		11		DAnforth as a home and					
	- 1 40 0004 05 40 DM	would have looked like	,	How it started as a	,	community for the waves	,	,	,	,	,
2	27 Jan 19 2021 05:10 PM	before it was colonized	n/a	community	n/a	of immigrants	n/a	n/a	n/a	n/a	n/a
		0 (11 )									
		Some of the businesses on		Danforth has a rich							
		the Danforth have been there		history, it should be							
	lan 40 0004 00 00 D14	for over 50 years you should	- 1-	highlighted by preserving	-1-	- /-	n / s	- I-		n / n	- 1c
2	28 Jan 19 2021 03:08 PM		n/a	some of its charm.	n/a	n/a	n/a	n/a	n/a	n/a	n/a
		Signs to identify Little									
		Ethiopia (at Greenwood) and									
	1 40 0004 40 40 41	Little Bangladesh (at	/ .		1	/ -	/ .		1		1
	29 Jan 19 2021 10:10 AM	,	n/a	n/a	n/a	n/a	n/a	n/a	n/a	n/a	n/a
3	30 Jan 19 2021 08:50 AM	Promote ethnic diversity	n/a	Subway	n/a	n/a	n/a	n/a	n/a	n/a	n/a

Respon	idents Response Date	1.	Tags	2.	Tags2	3.	Tags3	4.	Tags4	5.	Tags5
	<b>31</b> Jan 18 2021 06:46 PM	Maintain historical buildings	n/a	n/a	n/a	n/a	n/a	n/a	n/a	n/a	n/a
		How the construction of the Prince Edward Viaduct made the Danforth less isolated and a more 'connected' part									
	<b>32</b> Jan 18 2021 05:32 PM	-	n/a	n/a	n/a	n/a	n/a	n/a	n/a	n/a	n/a
	<b>33</b> Jan 18 2021 11:12 AM	The Greek Community - which seems to be deminishing	n/a	More open markets	n/a	n/a	n/a	n/a	n/a	n/a	n/a
	<b>34</b> Jan 17 2021 11:50 PM		n/a	Diversity	n/a	Immigration	n/a	Architecture	n/a	Entertainment	n/a
	<b>35</b> Jan 17 2021 04:02 PM		n/a	importance of viaduct	n/a	n/a	n/a	n/a	n/a	n/a	n/a
	<b>36</b> Jan 17 2021 12:20 AM	the original settlement of	n/a	Social history – working lives! architectural history ie.	n/a	Recognize individual's who've contributed to Toronto's development or cultural life	n/a	n/a	n/a	n/a	n/a
		east side and evolution to		churchs, viaduct,							
	<b>37</b> Jan 16 2021 08:07 PM	present day	n/a	riverdale park	n/a	traditions and celebrations	n/a	n/a	n/a	n/a	n/a
	<b>38</b> Jan 16 2021 03:47 PM	Ethnic and racial communities	n/a	Historical buildings	n/a	•	n/a	n/a	n/a	n/a	n/a
	40,0004,00,04,004	having points of interest	,	in back lanes off the	,	keeping store fronts the	,		,		
	<b>39</b> Jan 16 2021 02:01 PM	•	n/a	danforth	n/a	same on major streets	n/a	n/a	n/a	n/a	n/a
	45 1 45 0004 07 57 414	Immigrants working in the	,		,	E	,		,		
	<b>40</b> Jan 15 2021 07:57 AM	viaduct	n/a	Original use of land	n/a		n/a	n/a	n/a	n/a	n/a
	<b>41</b> Jan 14 2021 09:24 PM	Architect	n/a	Construction date	n/a	Former tenants and uses of the building	n/a	n/a	n/a	n/a	n/a
		Cultural how different grps									
	<b>42</b> Jan 14 2021 07:42 PM		n/a	n/a	n/a	n/a	n/a	n/a	n/a	n/a	n/a
	<b>43</b> Jan 14 2021 05:17 PM	brickworks	n/a	built	n/a	suburb	n/a	n/a	n/a	n/a	n/a
	<b>44</b> Jan 14 2021 03:25 PM	Greek Heritage Centre	n/a	Main Street	n/a	n/a	n/a	n/a	n/a	n/a	n/a
	<b>45</b> Jan 13 2021 10:00 PM	History and age of buildings	n/a	Waves of settlement/cultures of people who settled	n/a	n/a	n/a	n/a	n/a	n/a	n/a
		what businesses were in the	,	before and after pictures				,			
	<b>46</b> Jan 13 2021 10:26 AM		n/a	along the route	n/a	n/a	n/a	n/a	n/a	n/a	n/a
	<b>47</b> Jan 13 2021 10:23 AM	Different cultural groups that have lived in the area.	n/a	n/a	n/a	n/a	n/a	n/a	n/a	n/a	n/a
		I don't know too much about									
	<b>48</b> Jan 13 2021 10:20 AM		n/a	I would like to know more	n/a	n/a	n/a	n/a	n/a	n/a	n/a
		changes in the concentration of different ethnicities		lived on the Danforth or had a special connection							
	<b>49</b> Jan 13 2021 08:49 AM		n/a	to it	n/a	n/a	n/a	n/a	n/a	n/a	n/a
		Keep the low height		shops. Too many on					, , ,		
	<b>50</b> Jan 12 2021 11:21 PM		n/a	Danforth	n/a	n/a	n/a	n/a	n/a	n/a	n/a

Respondents	Response Date	1.	Tags	2.	Tags2	3.	Tags3	4.	Tags4	5.	Tags5
	<b>51</b> Jan 12 2021 09:19 PM	Historic Greek Town	n/a	n/a	n/a	n/a	n/a	n/a	n/a	n/a	n/a
	<b>52</b> Jan 12 2021 07:53 PM	Immigrant communities that lived here	n/a	Building heritage	n/a	n/a	n/a	n/a	n/a	n/a	n/a
	<b>53</b> Jan 12 2021 05:54 PM	Danforth before the building of the viaduct	n/a		n/a	Street names; their roots	n/a	Indigenous history	n/a	Development of business and industry	n/a
	<b>54</b> Jan 12 2021 05:41 PM	History of landmark buildings	n/a	,	n/a	n/a	n/a	n/a	n/a	n/a	n/a
	<b>55</b> Jan 12 2021 04:42 PM	ground to 3 rd. floor old world character encouraged to provide historic scale and character of Danforth past.	n/a	levels above especially at key intersections and subway nodes will not affect what is perceived below.	n/a	developments to trade off portions of their larger lots to allow more public spaces and functions at lower levels.	n/a	n/a	n/a	n/a	n/a
	0.000	onaractor of Damoran pact	.,, .	Whatever 'hertiatge' there was is long destroyed		letter lettelet	.,,	.,,	.,, a	1,74	1,,,,
	<b>56</b> Jan 12 2021 12:51 PM	None	n/a	and gone	n/a	n/a	n/a	n/a	n/a	n/a	n/a
						development of the					
	<b>57</b> Jan 12 2021 12:44 PM	Role of the streetcar	n/a	Employment in the area	n/a	Danforth	n/a	n/a	n/a	n/a	n/a
				Life before and after the							
	<b>58</b> Jan 12 2021 12:05 PM		n/a	subway was built	n/a	n/a	n/a	n/a	n/a	n/a	n/a
		Community diversity before and after the Bloor Viaduct				Walk score - can everyone walk to e.g.					
	<b>59</b> Jan 12 2021 11:24 AM		n/a	Immigration impacts	n/a	groceries, banks, etc	n/a	n/a	n/a	n/a	n/a
	<b>60</b> Jan 12 2021 10:52 AM		n/a	Scale of the buildings	n/a	n/a	n/a	n/a	n/a	n/a	n/a
	<b>61</b> Jan 12 2021 10:18 AM	neighbourhood connection	n/a	walking neighbourhood	n/a	n/a	n/a	n/a	n/a	n/a	n/a
	<b>62</b> Jan 12 2021 10:03 AM	I don't know enough about the history to comment. I will leave this to the pros who do.	n/a	n/a	n/a	n/a	n/a	n/a	n/a	n/a	n/a
		Making a museum of the		Keeping the character of				Enhance architectural		Keeping architectural future buildings and	
	63 Jan 11 2021 10:24 PM		n/a	the neighborhood	n/a	More Art	n/a	character of Toronto	n/a	houses the same.	n/a
	<b>64</b> Jan 11 2021 10:02 PM	n/a	n/a	Greek town	n/a	m	n/a	n/a	n/a	n/a	n/a
	<b>65</b> Jan 11 2021 09:57 PM	Public transit line (streetcars before subways)	n/a	Brick yards and quarries	n/a	History of the pubs e.g. Linsmore	n/a	Dairy/dairies e.g. Riverdale Dairy, Rice Bros.	n/a	n/a	n/a
	<b>66</b> Jan 11 2021 09:16 PM	Indigenous *presence* (not just a historical blip on a timeline)	n/a	Theatres and venues	n/a	Queer history	n/a	Waves of immigration and how this has shaped the area	n/a	Construction of subway and streetcar	n/a
		Changing cultural makeup	n/a		n/a	n/a	n/a	n/a	n/a	n/a	n/a
	0411 11 202 1 00.40 1 W	Changing cultural makeup	11/4	Divordity of food options	11/4	11/4	TI/ U	11/4	11/4	How much growth can it	11/4
	<b>68</b> Jan 11 2021 08:37 PM		n/a	Who lived there?	n/a	Who lives there now?	n/a	What is the future?	n/a	sustain?	n/a
	<b>69</b> Jan 11 2021 08:33 PM	I think you know it already and shared it at tonight's meeting (Jan 11/21)	n/a	n/a	n/a	n/a	n/a	n/a	n/a	n/a	n/a
	Jan 11 2021 00.33 PW	The Danforth is not stagnant;	11/4	must continue to be	11/4	ı ı, a	II/a	ı ıı a	II/d	11/a	11/4
	<b>70</b> Jan 11 2021 08:25 PM	•	n/a	walkable	n/a	n/a	n/a	n/a	n/a	n/a	n/a
	Jan 11 2021 00.23 FW	it keeps evolving	11/a	Walkabie	11/4	II/A	11/4	II/a	11/4	11/4	11/4

Respondents Response Date 1. Tags 2. Tags2 3. Tags3 4. Tags3 4. Tags2 5. Tags2 5. Tags2 7. Tags3 6. Tags3 7. Ta	ags4 5.		Tags5
· ' ' ' ' ' ' ' ' ' ' ' ' ' ' ' ' ' ' '			
71 Jan 11 2021 07:45 PM develop as the city grew? n/a and leave the city? n/a Danforth? n/a n/a n/a			
The state of the s	/a n/a		n/a
72 Jan 11 2021 07:28 PM Community History n/a Architectural Landmarks n/a n/a n/a n/a n/a n/a	/a n/a		n/a
Which Immigrant groups Important and unique			
73 Jan 11 2021 06:55 PM (have given the character) n/a buildings n/a n/a n/a n/a n/a n/a			n/a
74 Jan 11 2021 06:38 PM preserving storefronts n/a immigrant culture n/a n/a n/a n/a n/a n/a			n/a
75 Jan 11 2021 06:30 PM The Greek community n/a			n/a
76 Jan 11 2021 05:25 PM Building style exterior decor n/a n/a n/a n/a n/a n/a n/a n/a n/a			n/a
To Jan 11 2021 04:46 PM who lived in the 'hood n/a heritage houses identified n/a where identify tree types, flora, heritage houses identified n/a where identify tree types, flora, in the parks n/a		o lived in the housesie 1 soldiers	n/a
names of streets-any city or historical significance to these n/a where were ravines and small streams filled in n/a n/a n/a n/a n/a n/a n/a	/a n/a		n/a
buildings should be preserved and new Scale - maintain the historic buildings designed in a  79 Jan 11 2021 04:00 PM street scape scale n/a similar fashion n/a n/a n/a n/a n/a n/a	/a n/a		n/a
80 Jan 11 2021 03:47 PM cultural history n/a commercial history n/a evolution of built form n/a n/a n/a n/a			n/a
Miantian its walkable  Be able to shop for	11/4		TI/G
81 Jan 11 2021 03:16 PM character n/a everything locally n/a Maintain bike lanes n/a More public art n/a	/a n/a		n/a
Who emigrated there.  How it developed the character it currently	How Tord	w it contributed to onto's character	
82 Jan 11 2021 03:08 PM When? Why? n/a Food history. n/a possses. n/a How it links to the bridge. n/a			n/a
83 Jan 11 2021 02:05 PM Age of buildings n/a History of buildings n/a n/a n/a n/a n/a n/a n/a	/a n/a		n/a
styles blend, as opposed to glass and concrete		e way the sun interacts	
84 Jan 11 2021 12:17 PM historical architecture n/a Importance of use n/a corridors n/a Historical walkability n/a			n/a
Jan 10 2021 05:27 PM Origins n/a Immigrants influence n/a			n/a
86 Jan 10 2021 01:35 PM the area n/a standards n/a worse as they age n/a buildings n/a  Just don't destroy old architectural beauty try to	/a n/a		n/a
87 Jan 10 2021 01:34 PM I don't know n/a keep some of the charm n/a n/a n/a n/a n/a n/a	/a n/a		n/a
a neighborhood brings interest and insight to the  Changes over time. 100, 50, years ago etc. I love Each neighborhood has an ethnic history. Acknowledge this and honour it in the feel  a neighborhood brings interest and insight to the patrons. Cherish past people who contributed to a neighborhood, past events etc. Who owned this land before it became			
88         Jan 10 2021 12:42 PM         of the area .         n/a         eye opener.         n/a         a park etc.         n/a         n/a         n/a	/a n/a		n/a

Respon	ndents Response Date	1.	Tags	2.	Tags2	3.	Tags3	4.	Tags4	5.	Tags5
	·			still miss the old Sunkist							
		it has always had a mix of		Market, but glad there are		creation of Prince Edward					
	<b>89</b> Jan 10 2021 12:06 PM		n/a	fruit/veg stands	n/a	Viaduct impact on growth	n/a	n/a	n/a	n/a	n/a
		only designate properties									
	<b>90</b> Jan 10 2021 11:46 AM	with real architectural merit	n/a	n/a	n/a	n/a	n/a	n/a	n/a	n/a	n/a
						family run businesses,					
				unique rentals above		used clothing stores, book					
				small family owned		shopswe have lost so					
	<b>91</b> Jan 10 2021 11:08 AM	low rise architecture	n/a	shops, fruit stands, etc	n/a	much already	n/a	trees	n/a	n/a	n/a
	<b>92</b> Jan 10 2021 12:04 AM	Danforth village	n/a	Greek town	n/a	Madina masjid	n/a	The estates	n/a	Old toronto	n/a
				bakeries, shops, coffee		,					
	<b>93</b> Jan 09 2021 09:57 PM	Danforth Music Hall	n/a	shops	n/a	multicultural venues	n/a	great schools	n/a	families & professionals	n/a
	<b>94</b> Jan 09 2021 09:19 PM	this survey is too long sorry	n/a	n/a	n/a	n/a	n/a	n/a	n/a	n/a	n/a
	<b>95</b> Jan 09 2021 08:09 PM	, ,	n/a	Names heroes	n/a	n/a	n/a	n/a	n/a	n/a	n/a
	<b>96</b> Jan 09 2021 05:36 PM	· ·	n/a	n/a	n/a	n/a	n/a	n/a	n/a	n/a	n/a
	54.7 55 E5E 1 55.55 1 W	building the bloor danforth	,		. ,, ,		. ,, 🛥	history of green/public	. ,, 🛥		, ~
	<b>97</b> Jan 09 2021 05:27 PM		n/a	history of immigrants	n/a	landmark/historical events	n/a	space	n/a	indigenous history	n/a
	01 001 00 2021 00.27 1 W	Preserve and incorporate	TI/ CI	Pedestrian-friendly above	11/4	idilananyinotoriodi ovonto	TI/ CI	do not allow large stores	11/4	Greek history and	11/4
	<b>98</b> Jan 09 2021 04:41 PM	·	n/a	all	n/a	keep sizes of stores small	n/a	and chains to increase	n/a	character	n/a
	30 dan 03 2021 04.411 W	Being an East Ender is an	TI/G	all	11/G	Recp sizes of stores small	11/G	and onains to morease	II/G	Our connections to the	TI/G
		identity - especially before								parks to the south	
		the viaduct and		We are not downtown		Immigrant communities		small retail is important to		(withrow, riverdale, etc)	
	<b>99</b> Jan 09 2021 03:44 PM		n/a	Toronto	n/a	are important to us	n/a	US	n/a	are important	n/a
	33 Jan 09 2021 03.44 FW	amaigamation	11/a	indicating importance of	II/a	are important to us	II/a	us	11/a	are important	II/a
	<b>100</b> Jan 09 2021 02:30 PM	Immigration patterns	n/a	sites	n/a	n/a	n/a	n/a	n/a	n/a	n/a
	<b>101</b> Jan 09 2021 01:20 PM		n/a	n/a	n/a	n/a	n/a	n/a	n/a	n/a	n/a
	101 Jan 09 2021 01.20 PM	low rise buildings	II/a	II/a	II/a	II/a	II/a	II/a	II/a	II/a	II/a
						Intograted foodloops				ra arasta biatariaal	
				De not demolish older		Integrated facades of		projectoje jeto svitv of		re-create historical	
	<b>102</b> Jan 09 2021 01:10 PM	Drogonyo oldor buildingo	n/o	Do not demolish older	n/o	older buildings into new	n/o	maintain integrity of	nla	buildings previously	lo n/o
	Jan 09 2021 01.10 PM	•	n/a	buildings	n/a	builds	n/a	existing architecture	n/a	demolished into new build	is II/a
	402 Inn 00 2024 04:00 DM	Any of the older brick		- 1-		1	/ -	1			-1-
	103 Jan 09 2021 01:09 PM	9	n/a	n/a	n/a	n/a	n/a	n/a	n/a	n/a	n/a
	<b>104</b> Jan 09 2021 12:35 PM	Greeк neritage	n/a	Neighbourhood feel	n/a	Low rise character	n/a	n/a	n/a	n/a	n/a
				Discouraging big box							
	40-	Not Alexander the Great		retailers who generally			,		,	,	,
	<b>105</b> Jan 09 2021 11:27 AM		n/a	destroy history	n/a	n/a	n/a	n/a	n/a	n/a	n/a
		The Greek population from			,				,		
	<b>106</b> Jan 09 2021 10:00 AM	·	n/a	n/a	n/a	n/a	n/a	n/a	n/a	n/a	n/a
		History of demographics of									
		the people, but not		,				,		,	
		exclusively Greek narrative.	n/a	n/a	n/a	n/a	n/a	n/a	n/a	n/a	n/a
	<b>108</b> Jan 08 2021 11:36 PM	What's under the ground.	n/a	Indigenous lives	n/a	Indigenous structures	n/a	n/a	n/a	n/a	n/a
						Newer and evolving					
		Prevailing village aspect of				ethnicities and related					
	<b>109</b> Jan 08 2021 01:23 PM	,	n/a	Greek heritage	n/a	businesses	n/a	n/a	n/a	n/a	n/a
		Original peoples - what		The Don Valley and							
	<b>110</b> Jan 08 2021 11:50 AM	Indigenous land is this?	n/a	ravine systems	n/a	n/a	n/a	n/a	n/a	n/a	n/a

Respondents Res	ponse Date	1.	Tags	2.	Tags2	3.	Tags3	4.	Tags4	5.	Tags5
<b>111</b> Jan	08 2021 10:57 AM	Historic buildings!		n/a	n/a	n/a	n/a	n/a	n/a	n/a	n/a
		People/ groups that built the									
<b>112</b> Jan	08 2021 10:49 AM	neighbourhood	n/a	Notable architecture	n/a	n/a	n/a	n/a	n/a	n/a	n/a
				Long standing business						Social, event, disruption	
<b>113</b> Jan	08 2021 12:00 AM	Demographics	n/a	owners	n/a	Language and culture	n/a	Architecture	n/a	history	n/a
<b>114</b> Jan	07 2021 09:01 PM	Indigenous history	n/a	Local businesses - historic	n/a	n/a	n/a	n/a	n/a	n/a	n/a
		different immigrants settled									
<b>115</b> Jan	07 2021 05:36 PM	along the area	n/a	n/a	n/a	n/a	n/a	n/a	n/a	n/a	n/a
		That this was agricultural									
		land at one point and cut off									
<b>116</b> Jan	07 2021 10:42 AM	from the downtown core.	n/a		n/a	n/a	n/a	n/a	n/a	n/a	n/a
				give the history of how							
				the Danforth developed, giving credit to the blue							
				collar workers that							
				invested in it, raised							
				families here, don't just							
		It's always fun to know 'what		focus on the colonial							
<b>117</b> Jan	06 2021 08:50 PM		n/a	history and the 'big'	n/a	n/a	n/a	n/a	n/a	n/a	n/a
<b>118</b> Jan	06 2021 06:50 PM	Greek	n/a	Small businesses	n/a	Old school	n/a	n/a	n/a	n/a	n/a
<b>119</b> Jan	06 2021 06:14 PM	Stories about Danforth Village	n/a	n/a	n/a	n/a	n/a	n/a	n/a	n/a	n/a
<b>120</b> Jan	06 2021 04:33 PM	Too new to tell	n/a	n/a	n/a	n/a	n/a	n/a	n/a	n/a	n/a
<b>121</b> Jan	06 2021 02:11 PM	Indigenous history	n/a	n/a	n/a	n/a	n/a	n/a	n/a	n/a	n/a
		We cannot let the heritage									
		study keep the area from									
		moving forward and being									
400	00 0004 04 07 014	viable. Small landlords need	,	,	,	,	,		,	,	,
<b>122</b> Jan	06 2021 01:07 PM	help, not just restrictions.	n/a		n/a	n/a	n/a	n/a	n/a	n/a	n/a
400 Jan	00 0004 40.05 414	la dinana a sa na ata	1	Immigration through the	-1-		/	-1-	/ -	- /-	/
123 Jan	06 2021 10:05 AM	indigenous roots	n/a	decades	n/a	n/a	n/a	n/a	n/a	n/a	n/a
		The year certain buildings		Name of		Cultural meaning behind older buildings, or where					
<b>124</b> Jan	06 2021 08:30 AM		n/a		n/a	old buildings used to be	n/a	n/a	n/a	n/a	n/a
					n/a	n/a	n/a	n/a	n/a	n/a	n/a
120 dan	00 Z0Z 1 00.07 1 W	and to not important to me	. 1, G	i i d	11/U	Its role as a food	11/4	Its role as a meeting	TI/ CI	11/ U	11/4
<b>126</b> Jan	05 2021 07:24 PM	Immigration's influence	n/a	Its role as a thoroughfare.	n/a	destination.	n/a	street.	n/a	n/a	n/a
120 00.11	00 202 1 01 12 1 1 111	I I I I I I I I I I I I I I I I I I I	1.,, G	ito reio de a mereaginare.	11,04		11,7 44		11, 4		1,,,,
		Talk to the Riverdale									
		Historical Society. Councillor									
		Fletcher knows of them and									
<b>127</b> Jan	05 2021 06:10 PM	has attended our meetings.	n/a	n/a	n/a	n/a	n/a	n/a	n/a	n/a	n/a

Res	spondents Response Date	1.	Tags	2.	Tags2	3.	Tags3	4.	Tags4	5.	Tags5
		Appreciate the elements of Greek culture and heritage that created this area - families, family businesses, open spaces, low density,									
	<b>128</b> Jan 05 2021 04:28 PM		n/a	n/a	n/a	n/a	n/a	n/a	n/a	n/a	n/a
	<b>129</b> Jan 05 2021 04:08 PM	use experts	n/a	make certain new buildings blend with old Churches, mosques,	n/a	n/a	n/a	n/a	n/a	n/a	n/a
	<b>130</b> Jan 05 2021 04:01 PM	Immigrants who settled here and developed the area	n/a	synogogues, cemateries in the area	n/a	1st grocer store, fruit and veg market	n/a	families who lived in area, historic homes	n/a	Danforth Music Hall history (love that place)	n/a
	<b>131</b> Jan 05 2021 03:35 PM		n/a	Viaduct connection	n/a	Past Theatres	n/a	Subway	n/a	n/a	n/a
		Its "lost" rivers and creeks that once crossed Danforth		Fruit and vegetable		Facades of the brick			,		
	<b>132</b> Jan 05 2021 01:31 PM	especially at Jones.	n/a	merchants	n/a	buildings	n/a	Lamposts and lighting	n/a	Large storefront windows	n/a
	<b>133</b> Jan 05 2021 12:15 PM	Pre-settler habitation and use	n/a	n/a	n/a	n/a	n/a	n/a	n/a	n/a	n/a
	<b>134</b> Jan 05 2021 12:13 PM	Bloor Viaduct and all the Italian immigrants that	n/a	Don Valley transformation over the years (separated the city from east to west historically)	n/a	Riverdale Park	n/a	n/a	n/a	n/a	n/a
	<b>135</b> Jan 05 2021 11:44 AM		n/a	Greek Town and its Heyday before the area's ethnic shift, should continue to be recognized and celebrated. There were groups of men in black gossiping on street corners and widows in black with bundlebuggies.	n/a	Groceteria site? Some say it was the first Loblaws, but not sure if that's true. Also the various buidings on the Danforth Av that were local gas stations, car dealerships, neighborhood theatres and stuff that's bigger now and less local than it used to be.	n/a	There were more Irish stores when I first moved here, selling lace and linens and imported products to a market that must have existed then.	n/a	There does not seem to be a Danforth local historical society, in that the Riverdale group is focussed a little further southward than the Danforth Avenue.	n/a
		as complete a collection of archived history in pictures and facts as far back as									
	<b>136</b> Jan 05 2021 11:35 AM	possible - moving forward.  keep allowing the fruit and veg stores to spill into the	n/a	n/a improve the very old, 2 story buildings, some of	n/a	n/a	n/a	n/a	n/a	n/a	n/a
	<b>137</b> Jan 05 2021 11:22 AM		n/a	them need work	n/a		n/a	n/a	n/a	n/a	n/a
	<b>138</b> Jan 05 2021 10:37 AM	low buildings	n/a	low density History of immigrant	n/a	small independent businesses	n/a	lots of green space	n/a	n/a	n/a
	<b>139</b> Jan 05 2021 10:21 AM	Indigenous communities and treaty history	n/a	workers who lived and worked in the area  East end character -	n/a	Connection to brickworks	n/a	Indigenous flora, landscapes	n/a	n/a	n/a
	<b>140</b> Jan 05 2021 10:17 AM	Greek history	n/a	across the bridge	n/a	Small town feel	n/a	n/a	n/a	n/a	n/a
	<b>141</b> Jan 05 2021 10:06 AM	•	n/a	n/a	n/a		n/a	n/a	n/a	n/a	n/a
	<b>142</b> Jan 05 2021 09:48 AM	Churches	n/a	Parks	n/a	markets	n/a	Cafes	n/a	Theatre	n/a

Respondents	Response Date	1.	Tags	2.	Tags2	3.	Tags3	4.	Tags4	5.	Tags5
143	Jan 05 2021 09:20 AM	fine-grain retail	n/a	rental housing above	n/a	n/a	n/a	n/a	n/a	n/a	n/a
		History of Buildings and		Their History -							
144	Jan 05 2021 08:32 AM	Their Uses	n/a	"storytelling"	n/a	n/a	n/a	n/a	n/a	n/a	n/a
145	Jan 05 2021 08:00 AM	Fresh fruit markets - who and when started	n/a	Greek heritage	n/a	Old photos to see a corner or location	n/a	Access to Din Valley brickworks and trails visible	n/a	Walking distances between areas to give pedestrians, runners and cyclists a sense of time and place	n/a
146	Jan 05 2021 07:50 AM	Immigrant groups	n/a	Notable retail	n/a	Notable residents	n/a	n/a	n/a	n/a	n/a
147	Jan 05 2021 07:33 AM		n/a		n/a	n/a	n/a	n/a	n/a	n/a	n/a
148	Jan 05 2021 01:20 AM	Small owner operated stores and green grocers	n/a	Heritage architecture of brick buildings	n/a	No more eyesores like the Bank of Nova Scotia	n/a	n/a	n/a	n/a	n/a
149	Jan 04 2021 11:47 PM	Different cultural groups that have had impact on the development of the street	n/a	Quite a few churches and the mosque	n/a	Still has a neighborhood feel	n/a	n/a Good walking	n/a	n/a One of the best concert	n/a
150	Jan 04 2021 11:11 PM	Not just Greek	n/a		n/a	Fantastic restaurants	n/a	neighbourhood	n/a	venues in the city	n/a
151	Jan 04 2021 11:06 PM	The story of the people	n/a	The story of the different businesses	n/a	n/a	n/a	n/a	n/a	n/a	n/a
	Jan 04 2021 11:06 PM Jan 04 2021 10:36 PM	Lost rivers all the rivers and creeks that were covered Construction	n/a n/a		n/a n/a	n/a Who was first owner	n/a n/a	n/a Unique features	n/a n/a	n/a Amenities	n/a n/a
154	Jan 04 2021 10:12 PM	the different ethnic populations over the years	n/a	n/a	n/a	n/a	n/a	n/a	n/a	n/a	n/a
155	Jan 04 2021 09:48 PM	i would like to see interpretive points talking about the history and development in Toronto	n/a		n/a	n/a	n/a	n/a	n/a	n/a	n/a
156	Jan 04 2021 08:51 PM	vendors	n/a	significant buildings (apothecary etc)	n/a	n/a	n/a	n/a	n/a	n/a	n/a
		The Only Cafe has been celebrated in books and songs for decades.  Diversity of residents  Buildings designated as	n/a n/a	n/a n/a	n/a n/a	n/a n/a	n/a n/a	n/a n/a	n/a n/a	n/a n/a	n/a n/a
159	Jan 04 2021 08:15 PM	"historical" should be maintained.  Multicultural aspect it has	n/a	n/a	n/a	n/a	n/a	n/a	n/a	n/a	n/a
160		grown within - history of the new immigrants that settled during different periods and made it their own	n/a	Changes over time of the residents - economics, family histories, family businesses	n/a	Photographic record - building of Bloor viaduct, etc	n/a	Influence of the Don river on the children growing up here	n/a	Usage of buildings - eg Pape avenue library has existed on that sight since the 30s of not earlier	n/a
161	Jan 04 2021 07:44 PM	the waves of different immigrant groups	n/a	the importance of the schools	n/a	transit history along Danforth	n/a	what retail has been there the longest	n/a	n/a	n/a

Respor	ndents Response Date	1.	Tags	2.	Tags2	3.	Tags3	4.	Tags4	5.	Tags5
		I don't know. The photos are									
	<b>162</b> Jan 04 2021 07:43 PM		n/a	n/a	n/a	n/a	n/a	n/a	n/a	n/a	n/a
		It is a place where immigrants small entrepreneurs get their start with green grocers, butchers, fishmongers, etc. I think that characteristic should be		The area was originally farm land and apple		The are was developed post WW1 to house returning vets, new immigrants, and I understand Eaton's					
	<b>163</b> Jan 04 2021 07:42 PM	maintained	n/a	orchards	n/a	employees	n/a	n/a	n/a	n/a	n/a
	<b>164</b> Jan 04 2021 07:40 PM	Greek culture	n/a	Grocery stands	n/a		n/a	n/a	n/a	n/a	n/a
		it's role as gateway to the		it's success before cars		it's healthy small business					
	<b>165</b> Jan 04 2021 07:36 PM		n/a	ruled	n/a	•	n/a	n/a	n/a	n/a	n/a
	166 Jan 04 2021 07:24 PM	Maintaining its Greek heritage	n/a	Architecture	n/a	Religious - churches	n/a	n/a	n/a	n/a	n/a
	<b>167</b> Jan 04 2021 06:58 PM		n/a	historic figures	n/a	<u> </u>	n/a	n/a	n/a	n/a	n/a
	<b>168</b> Jan 04 2021 06:40 PM	0 .	n/a	n/a	n/a	n/a	n/a	n/a	n/a	n/a	n/a
	<b>169</b> Jan 04 2021 06:28 PM		n/a	Greek Heritage	n/a	n/a	n/a	n/a	n/a	n/a	n/a
		•	n/a	It has not always been Greek - it was previously more Italian and it is not very Greek anymore. However, both cultural heritages should be acknowledged.	n/a	,	n/a	I like the old "entrance" to the Danforth, marked by two bank buildings at Broadview, but those hideous girders and concrete blocks on top of Joy of Dance's building (put up after the fire in 1990 or so) spoil the grandness.	n/a	An awful lot of "creative types" live and have lived in the area. They may not necessarily want the exposure, but what about someone like Paul Quarrington, who is no longer with us? Half the Toronto Star, the CBC, independent filmmakers, music people all live around here.	n/a
	<b>171</b> Jan 04 2021 06:23 PM <b>172</b> Jan 04 2021 06:20 PM	History of Demographics in the neighbourhood for the stretch of area noted in the	n/a n/a	Patio culture since 70s	n/a n/a	n/a	n/a n/a	n/a	n/a	n/a n/a	n/a n/a
	112 can o i 202 i conzo i in	The different ethnic groups	11/0	How it evolved as a	11/54		11,7 4	1.7.4	117 G	1170	11, 6
	<b>173</b> Jan 04 2021 06:14 PM	0 1	n/a	commercial strip.	n/a	n/a	n/a	n/a	n/a	n/a	n/a
	<b>174</b> Jan 04 2021 06:11 PM	How the economic base has changed from heavy industry to cultural/creative enterprises.	n/a	n/a	n/a		n/a	n/a	n/a	n/a	n/a
	47E lon 04 0004 00:00 DM	The Creek History	nle	The Greengrocers that	n/c	Any interesting history I	nla	nlo	2/0	nlo	n/c
	175 Jan 04 2021 06:03 PM	-	n/a	were 24/7	n/a		n/a	n/a	n/a	n/a	n/a
	<b>176</b> Jan 04 2021 06:01 PM		n/a	Small little businesses	n/a	neighborhood	n/a	n/a	n/a	n/a	n/a
	<b>177</b> Jan 04 2021 05:58 PM		n/a	the importance of small shopkeepers	n/a	n/a	n/a	n/a	n/a	n/a	n/a
	<b>178</b> Jan 04 2021 05:56 PM	please consult with local historical groups	n/a	terrible that this is a Tim Hortons	n/a	don't do what you did to the Roxy	n/a	n/a	n/a	n/a	n/a

Respondent	s Response Date	1.	Tags	2.	Tags2	3.	Tags3	4.	Tags4	5.	Tags5
				Role of Danforth in the							
,	<b>179</b> Jan 04 2021 05:56 PM		n/a	City's history	n/a	n/a	n/a	n/a	n/a	n/a	n/a
		History of left-wing Greek				1919 labour action and					
	100 lon 04 2021 05:54 DM	and Chilean expat	2/2	Νέοι Καιροί (New Times)	n/o	organizing Danforth	nlo	n/o	2/2	n/o	n/o
	180 Jan 04 2021 05:54 PM		n/a	paper	n/a	restaurant workers	n/a	n/a	n/a	n/a	n/a
,	<b>181</b> Jan 04 2021 05:53 PM	I can't imagine any points	n/a	The mercantile history	n/a	The immigration story	n/a	n/a	n/a	n/a	n/a
		All Churches should remain	n/a	n/a	n/a	n/a	n/a	n/a	n/a	n/a	n/a
				Green grocers as shown				Legacy neighbourhoods and streets (e.g. Logan, Jackman, Withrow and			
	<b>183</b> Jan 04 2021 05:49 PM	Greek town	n/a	in photo	n/a	Beautiful churches	n/a	Riverdale)	n/a	Nearby Farmer's Market	n/a
	<b>184</b> Jan 04 2021 05:47 PM	Ironically, the heritage of the area is holding it back. It's a diverse and dynamic community. Would be nice if that could be better reflected.	n/a	n/a	n/a	n/a	n/a	n/a	n/a	n/a	n/a
		Immigration waves that									
,	<b>185</b> Jan 04 2021 05:46 PM	shaped it.	n/a	Key buildings/sites	n/a	n/a	n/a	n/a	n/a	n/a	n/a
	<b>186</b> Jan 04 2021 05:45 PM	You should know the Danforth's heritage is not limited to the area bound by Broadview to Coxwell	n/a	n/a	n/a	n/a	n/a	n/a	n/a	n/a	n/a
	<b>187</b> Jan 04 2021 05:44 PM	not sure what to put here. Contextual signage is a must for any buildings, etc. you wish to promote as heritage sites.	n/a	n/a	n/a	n/a	n/a	n/a	n/a	n/a	n/a
	<b>188</b> Jan 04 2021 05:44 PM	Tell us about the various demographic/ethnic groups that have lived in the area. It's not even really Greek anymore	n/a	Connect the residential areas to the industry that is long gone. There were major factories to the south.	n/a	Explain how the Viaduct 'opened up the area'	n/a	Some information about the connection to the Don River. You can still hear its tributaries in the sewers in the area	n/a	Information about indigenous use of the land before settlement	
	100 Can C 1 2021 CC. 1 1 1 W	Riverdale history as farming	TI, G	Journ.	TI/ CI	oponiou up uno urou	TI/ CI	coword in the area	11/4	botoro cottionioni	11/4
	<b>189</b> Jan 04 2021 05:41 PM	,	n/a	Building of the viaduct	n/a	n/a	n/a	n/a	n/a	n/a	n/a
	<b>190</b> Jan 04 2021 05:40 PM	changing composition of the area over time	n/a	consideration of past land uses, especially farming		discussion of natural environment, (i.e., selection of street trees that were chosen, etc.)	n/a	n/a	n/a	n/a	n/a
		Past retail i.e. car		,		·					
		dealerships and independent									
	<b>191</b> Jan 04 2021 05:38 PM	markets	n/a	n/a	n/a	n/a	n/a	n/a	n/a	n/a	n/a
	<b>192</b> Jan 04 2021 05:38 PM	Former uses in the area	n/a	Famous or influential families in the area	n/a	Significant architecture including the viaduct	n/a	Greek heritage	n/a	n/a	n/a
	100 Levi 04 2004 25 22 511	Luddin a Ludi			/-	history of migration and communities that came to	/ -		/ -		/ -
	Jan 04 2021 05:29 PM	building heritage and history	n/a	commercial life history	n/a	live in the Danforth	n/a	n/a	n/a	n/a	n/a

Respondents	s Response Date	1.	Tags	2.	Tags2	3.	Tags3	4.	Tags4	5.	Tags5
	<b>194</b> Jan 04 2021 05:25 PM	history of the areas	n/a	photos	n/a	n/a	n/a	n/a	n/a	n/a	n/a
		·								the old houses in the	
1	<b>195</b> Jan 04 2021 05:25 PM	Greek heritage	n/a	Playter Estates	n/a	the great old buildings	n/a	the street car	n/a	neighbourhood	n/a
		An area of small retail and		A great meeting place for							
1	<b>196</b> Jan 04 2021 05:24 PM	restaurants not chains	n/a	people from other areas	n/a	n/a	n/a	n/a	n/a	n/a	n/a
						Important					
						social/political/cultural					
	<b>197</b> Jan 04 2021 05:23 PM		n/a		n/a	incidents if any	n/a	n/a	n/a	n/a	n/a
	<b>198</b> Jan 04 2021 05:22 PM		n/a		n/a	green space	n/a	n/a	n/a	n/a	n/a
	<b>199</b> Jan 04 2021 05:19 PM	·	n/a		n/a	n/a	n/a	n/a	n/a	n/a	n/a
2	200 Jan 04 2021 05:18 PM	Playter Family history.	n/a	n/a	n/a	n/a	n/a	n/a	n/a	n/a	n/a
								The Music Hall was		Playter Hall (dance hall)	
		Albany Clinic was once a	,	East of that was Hogans	,	Shoppers Drug Mart was	,	formerly the Century	,	was atop SE corner of	,
2	Jan 04 2021 05:16 PM	nouse, now LCBO	n/a		n/a	a funeral home	n/a	Movie Theatre	n/a	Broadview Danforth	n/a
	000 Law 04 0004 05:44 DM	NA/le are levelled in order and act and	- 1-	The changing racial and	/	n / n	-1-	-1-	-1-	n / n	-1-
	Jan 04 2021 05:14 PM	when buildings erected	n/a		n/a	n/a	n/a	n/a	n/a	n/a	n/a
	002 Ion 04 2024 05:12 DM	Indiagnous bistories	n/o	transit system changes	nlo	wotomwowo	n/o	nla	n/o	2/2	n/a
	Jan 04 2021 05:13 PM	maigenous histories	n/a	(streetcar to subway)	n/a	waterways	n/a	n/a	n/a	n/a	n/a
						occupations of people in		why do most bank buildings or former bank			
		the area's time as farmland				late 19th and early 20th		buildings of former bank buildings have lopped off			
	<b>204</b> Jan 04 2021 05:10 PM		n/a	life before the Viaduct	n/a	centuries	n/a	front corners	n/a	n/a	n/a
	Jan 04 202 1 03. 10 1 W	Maintain heritage building on	II/a	life before the viaduct	II/a	centunes	II/a	Horit corners	11/4	II/a	II/a
2	205 Jan 04 2021 05:09 PM		n/a	n/a	n/a	n/a	n/a	n/a	n/a	n/a	n/a
-	5411 541 252 1 55.55 1 W	on our soupe	II/G	Tird	11/4	11/4	ΠII	construction of the	11/4	Tiva	IIIa
								subway thereby linking			
								the Danforth more closely			
								to the City, and providing			
		Originally laid out by Col.		Prince Edward Viaduct		The Playter family and		the string of parks and			
2	<b>206</b> Jan 04 2021 05:08 PM	Danforth	n/a	connected it to the City	n/a	other early settlers	n/a	parking lots.	n/a	n/a	n/a
		The origin of certain		·							
		buildings (ie. Music Hall,		Street art showing the		Street art depicting the					
2	<b>207</b> Jan 04 2021 05:05 PM	theatres)	n/a	evolution of the Danforth	n/a	diversity of Toronto	n/a	n/a	n/a	n/a	n/a
				Key figures, including				as part of history of the			
2	<b>208</b> Jan 04 2021 05:02 PM	Building history	n/a	lesser-known, BIPOC, etc	n/a	as part of Toronto history	n/a	area (indigenous, etc)	n/a	buried waters, if any	n/a
				Block history (history of							
	<b>209</b> Jan 04 2021 04:58 PM		n/a	. ,	n/a	n/a	n/a	n/a	n/a	n/a	n/a
2	<b>210</b> Jan 04 2021 04:58 PM	Don't know.	n/a	n/a	n/a	n/a	n/a	n/a	n/a	n/a	n/a
		attract the forerunners of the									
		Danforth in ways to bring									
		them back tobalance the									
2	211 Jan 04 2021 04:55 PM		n/a	n/a	n/a	n/a	n/a	n/a	n/a	n/a	n/a
		maintain the different styles									
		and entrances of brick	,		,		,		,		
	212 Jan 04 2021 04:53 PM		n/a		n/a	n/a	n/a	n/a	n/a	n/a	n/a
	213 Jan 04 2021 04:53 PM	maintain historical buildings	n/a	n/a	n/a	n/a	n/a	n/a	n/a	n/a	n/a

Responden	ts Response Date	1.	Tags	2.	Tags2	3.	Tags3	4.	Tags4	5.	Tags5
				How the community		What was destroyed in		The people who made		The ethnic changes and	
	<b>214</b> Jan 04 2021 04:53 PM	How the community began	n/a	changed	n/a	the evolution of the area	n/a	history in this area	n/a	growth of the area	n/a
		, ,		Arrivals of different ethnic		How business types have		,			
	<b>215</b> Jan 04 2021 04:52 PM	It's development/history	n/a	groups	n/a	changed with time	n/a	n/a	n/a	n/a	n/a
		1 , 3				<u> </u>					
		Toronto Civic Railways									
		(streetcar) used to run along									
		the Danforth before the									
		subway. This fact should be									
	<b>216</b> Jan 04 2021 04:49 PM		n/a	n/a	n/a	n/a	n/a	n/a	n/a	n/a	n/a
	<b>217</b> Jan 04 2021 04:47 PM	-	n/a	Street scape shops	n/a	n/a	n/a	n/a	n/a	n/a	n/a
		macedonian not just greek in	1.0	- 1 - 1 - 1 - 1 - 1 - 1 - 1 - 1 - 1 - 1					1.0		
		this area currently and									
	<b>218</b> Jan 04 2021 04:45 PM	•	n/a	n/a	n/a	n/a	n/a	n/a	n/a	n/a	n/a
		The housing in the	1.11		111 -				1.7.		1.77
		residential streets have a									
		unique character. Howe									
		ever, increasingly the new									
		constructions are overbuilt									
		with reduced green spaces;									
		increased height; more									
		shadows for next door									
	<b>219</b> Jan 04 2021 04:38 PM	neighbours	n/a	n/a	n/a	n/a	n/a	n/a	n/a	n/a	n/a
		Which Indigenous territory it									
		belongs to/land									
	<b>220</b> Jan 04 2021 04:36 PM	acknowledgement	n/a	n/a	n/a	n/a	n/a	n/a	n/a	n/a	n/a
		Get a library book on the									
	<b>221</b> Jan 04 2021 04:36 PM	•	n/a	n/a	n/a	n/a	n/a	n/a	n/a	n/a	n/a
		I would defer to those with									
	<b>222</b> Jan 04 2021 04:34 PM	relevant expertise	n/a	n/a	n/a	n/a	n/a	n/a	n/a	n/a	n/a
		·		Variety of fantastic		Community feel that					
				restaurants (it's being		makes it a destination vs.					
	<b>223</b> Jan 04 2021 04:33 PM	Greek acknowledgement	n/a	overrun by fast food)	n/a	just another busy street.	n/a	n/a	n/a	n/a	n/a
		5		,		3					
		It's always been known as									
	<b>224</b> Jan 04 2021 04:31 PM	The Danforth, not The Danny	n/a	n/a	n/a	n/a	n/a	n/a	n/a	n/a	n/a
	<b>225</b> Jan 04 2021 04:30 PM	Age of buildings	n/a	Previous use of buildings	n/a	Cultural groups	n/a	n/a	n/a	n/a	n/a
	<b>226</b> Jan 04 2021 04:29 PM	Greek roots	n/a	Public areas	n/a	Green spaces	n/a	n/a	n/a	n/a	n/a
				maintaining the building		•					
		what is heritage vs. what is a		or the small retail use at							
	<b>227</b> Jan 04 2021 04:26 PM	brick building	n/a		n/a	n/a	n/a	n/a	n/a	n/a	n/a
		Maintain the scale of the		Signage to commemorate		Italian in the 1960s and					
		heritage strip (mostly two-to-		First Nations communities		70s before Greeks moved		Rob Ford's epic Taste of			
	<b>228</b> Jan 04 2021 04:26 PM		n/a		n/a	in	n/a	the Danforth visit in 2013	n/a	n/a	n/a
		,		It needs two car lanes in							
				each direction with		Bikes should stay on side		Sidewalks are for people,		Urban planners are really	
	<b>229</b> Jan 04 2021 03:51 PM	It's already good.	n/a		n/a	streets.	n/a	not patios.	n/a	stupid.	n/a
		, ,						'		'	

Respondents	Response Date	1.	Tags	2.	Tags2	3.	Tags3	4.	Tags4	5.	Tags5
<u>-</u>	Jan 04 2021 03:24 PM	People and places!	n/a	n/a	n/a	n/a	n/a	n/a	n/a	n/a	n/a
		Historical Buildings and their		Lost Rivers/Buried Rivers							
231	Jan 04 2021 03:04 PM		n/a	Markings	n/a	n/a	n/a	n/a	n/a	n/a	n/a
232	. Jan 04 2021 02:12 PM	Contribution of this area to building 'modern' Toronto (brickworks, etc)	n/a	the centuries - which communities have made this area their home (Greek, Italian, Ethiopian, etc)	n/a	n/a	n/a	n/a	n/a	n/a	n/a
		Terry Fox I believe ran down		The theatre where there is now a Tim Hortons at greenwood and danforth		Personally would like to know more about felstead					
	Jan 04 2021 01:35 PM	•	n/a	has history	n/a		n/a	n/a	n/a	n/a	n/a
234	Jan 04 2021 12:04 PM	Natural history	n/a	Economic history	n/a	Personal histories	n/a	n/a	n/a	n/a	n/a
235	Jan 04 2021 11:25 AM	Where's did the streams used to run? What forests were here?	n/a	What were the original farms?	n/a	Who were the original store owners?	n/a	The Danforth lost it's connection to the Don Valley when the original road to the valley instead became the Don Valley Expressway On-Ramp. How can the Danforth be reconnected to the Don?	n/a	n/a	n/a
				n/a						n/a	
	Jan 04 2021 11:00 AM		n/a	<u> </u>	n/a	n/a	n/a	n/a	n/a		n/a
	7 Jan 04 2021 10:55 AM B Jan 04 2021 08:51 AM		n/a n/a	the old streetcar line. What used to be in current buildings when first built.	n/a n/a	n/a Who built them.	n/a n/a	n/a Names of early "pioneers" that built the Danforth.	n/a n/a	n/a n/a	n/a n/a
	Jan 03 2021 10:34 PM		n/a	Local shops	n/a	scene	n/a	n/a	n/a	n/a	n/a
	Jan 03 2021 09:52 PM		n/a	Bicycles should not be allowed	n/a	Quality of life	n/a	No affordable housing	n/a	A qualified mayor that we desperately need. John Tory is the worst mayor in the history of Toronto	n/a
		Didn't the batch listings									
241	Jan 03 2021 09:49 PM	already go to Council?	n/a	n/a	n/a	n/a	n/a	n/a	n/a	n/a	n/a
242	2 Jan 03 2021 09:39 PM	Vincenzo's Supermarket 2406 Danforth Ave.	n/a	n/a There is diversity in the	n/a	n/a Incorporating history is	n/a	n/a	n/a	n/a	n/a
243	Jan 03 2021 09:28 PM	_	n/a	history. Greek, yes, but also Japanese, Ethiopian, war veterans Etc.	n/a	much more than plaques and retaining heritage buildings.	n/a	n/a	n/a	n/a	n/a
244	Jan 03 2021 09:02 PM	Post plaque and signs on areas of significance Photos of the Danforth's past	n/a	n/a	n/a	n/a	n/a	n/a	n/a	n/a	n/a
245	Jan 03 2021 08:23 PM	•	n/a	n/a	n/a	n/a	n/a	n/a	n/a	n/a	n/a
	Jan 03 2021 08:25 PM		n/a	Architecture	n/a	Food	n/a	n/a	n/a	n/a	n/a
	Jan 03 2021 08:14 PM	•	n/a	keep old buildings	n/a	change nothing	n/a	n/a	n/a	n/a	n/a
	Jan 03 2021 08:13 PM		n/a	The Fruit Markets	n/a	n/a	n/a	n/a	n/a	n/a	n/a
240	Jan 03 2021 00.13 FW	CICGRIOWII	11/a	THE FIUIT WAINERS	11/4	II/Q	11/4	I I/ G	11/4	Π/G	11/4

Respondents	Response Date	1.	Tags	2.	Tags2	3.	Tags3	4.	Tags4	5.	Tags5
24	<b>9</b> Jan 03 2021 08:08 PM	Brick manufacturing history	n/a	Viaduct construction	n/a	n/a	n/a	n/a	n/a	n/a	n/a
	<b>10</b> Jan 03 2021 08:00 PM		n/a	n/a	n/a	n/a	n/a	n/a	n/a	n/a	n/a
25	1 Jan 03 2021 07:51 PM	(unsure)	n/a	n/a	n/a	n/a	n/a	n/a	n/a	n/a	n/a
				The character of the		Appreciation of history		More plaques regarding			
25	<b>2</b> Jan 03 2021 07:42 PM	Historic buildings	n/a	Danforth	n/a	and new	n/a	historic landmarks	n/a	Culture	n/a
25	3 Jan 03 2021 04:55 PM	Greek heritage	n/a	Sicilian heritage	n/a	Ethiopian heritage	n/a	n/a	n/a	n/a	n/a
25	4 Jan 03 2021 04:16 PM	Indegenous History	n/a	Early settlement	n/a	n/a	n/a	n/a	n/a	n/a	n/a
25	<b>5</b> Jan 03 2021 03:56 PM	Indigenous history of the land	n/a	From Market gardens to a developed street	n/a	immigrant/cultural transitions to neighbourhood	n/a	Greek history/culture of Danforth	n/a	Notable buildings and residents	n/a
25	6 Jan 03 2021 11:33 AM	·	n/a	nicer /variety stores that look like they did in the past	n/a	more TCHC scattered housing	n/a	more smaller ma and pa stores	n/a	more diversity of restaurant's (not just Greek)	n/a
25	7 Jan 03 2021 11:25 AM	- Contract of the contract of	n/a	n/a	n/a	n/a	n/a	n/a	n/a	n/a	n/a
25	8 Jan 03 2021 11:14 AM	,	n/a	n/a	n/a	n/a	n/a	n/a	n/a	n/a	n/a
25	<b>9</b> Jan 03 2021 10:57 AM	The many different ethnic groups who contributed to the history & development of the neighbourhood, not just the Greek community.	n/a	The neighbourhood's interrelationships with adjacent areas/industries/events	n/a	n/o	n/a	n/a	n/o	nla	n/a
25	Jan 03 2021 10:57 AW		n/a	(ie. Brickworks, Viaduct).	n/a	n/a	n/a	n/a	n/a	n/a	n/a
		Indigenous history (I don't know it but you should be									
26	Jan 03 2021 07:11 AM	-	n/a	Black history (as above)	n/a	n/a	n/a	n/a	n/a	n/a	n/a
	1 Jan 03 2021 05:19 AM	,	n/a	n/a	n/a	n/a	n/a	n/a	n/a	n/a	n/a
	2 Jan 02 2021 11:57 PM		n/a	Music scene post-1960s	n/a	n/a	n/a	n/a	n/a	n/a	n/a
		Find ways to support small retailers in new developments (not just big	TIV C	India desire pest reces	Till d	TH C	1174		1174	11/4	i i i u
26	3 Jan 02 2021 11:26 PM	chain)	n/a	n/a	n/a	n/a	n/a	n/a	n/a	n/a	n/a
26	<b>4</b> Jan 02 2021 11:09 PM	Greek heritage is key	n/a	Other cultures: Ethiopian/Eritrean, Islamic, etc., important	n/a	The viaduct and the subway	n/a	1918 anti-Greek riots (and community resilience)	n/a	Discrete, but not insignificant, permanent memorial re Danforth shooting	n/a
	F Inn 00 0004 44 07 514	History of small scale/fine		Examination of heritage		Greektown cultural heritage - evolution of the Greek community in		More recent cultural heritage - Ethiopian and Eritrean communities further east by		Transportation heritage - aspects like the subway or the Danforth streetcar before it, and the Prince	
	5 Jan 02 2021 11:07 PM		n/a	buildings	n/a	Toronto	n/a	Greenwood	n/a	Edward Viaduct	n/a
	6 Jan 02 2021 10:07 PM		n/a	Green space.	n/a	Waterways.	n/a	n/a	n/a	n/a	n/a
26	<b>7</b> Jan 02 2021 09:17 PM	Early Immigration	n/a	n/a	n/a	n/a	n/a	n/a	n/a	n/a	n/a
	10 Jan 00 0004 00 04 514	History of specific structures		History of surrounding residential buildings before tearing down to		events — Greek parades, Taste of the Danforth — and how changes will affect pedestrian and					
26	Jan 02 2021 08:24 PM	e.g.where the Globe Bistro is	n/a	create transition zone	n/a	traffic flow	n/a	n/a	n/a	n/a	n/a

Respondents	Response Date	1.	Tags	2.	Tags2	3.	Tags3	4.	Tags4	5.	Tags5
_	<b>69</b> Jan 02 2021 08:08 PM	Local demographic	n/a	n/a	n/a	n/a	n/a	n/a	n/a	n/a	n/a
	0 0 0 0 0 0 0 0 0 0 0 0 0 0 0 0 0 0 0 0		,	Buildings named after	,	Name some of oldest	,		,	1,7,4	1 , =.
2	70 Jan 02 2021 07:57 PM	Age of buildings	n/a	famous people	n/a	merchants still operating	n/a	Acknowledge minorities	n/a	n/a	n/a
	Gail 62 262 1 67 .67 1 W	7 go or bandingo	11/4	таптово робрю	TI/G	How Indigenous peoples	11/4	7 tokinowiougo minoritioo	11/4	11/4	11/4
						have been displaced by					
						the Danforth and how to					
		Indigenous history and		Indigenous plants native		reconnect and repair this					
2.	71 Jan 02 2021 03:19 PM	peoples	n/a	to the area	n/a	relation	n/a	n/a	n/a	n/a	n/o
2	Jan 02 2021 03.19 FW	There are lots of minorities	II/a	to the area	II/a	Telation	II/a	II/a	II/a	II/a	n/a
		who have lived here who									
		may not have had their									
		history as well preserved as									
01	Laur 00 0004 00:40 DM	others about their impact on		/-	1-	/ -	1	- 1 -	1	/ -	/ -
	72 Jan 02 2021 03:16 PM		n/a	n/a	n/a	n/a	n/a	n/a	n/a	n/a	n/a
	<b>73</b> Jan 02 2021 11:55 AM		n/a	n/a	n/a	n/a	n/a	n/a	n/a	n/a	n/a
27	<b>74</b> Jan 02 2021 11:17 AM		n/a	n/a	n/a	n/a	n/a	n/a	n/a	n/a	n/a
		Multicultural ever-changing									
		history of the danforth		Music history (danforth							
27	<b>75</b> Jan 02 2021 10:58 AM	(greek, italian, ethiopian)	n/a	music hall, local bars)	n/a	n/a	n/a	n/a	n/a	n/a	n/a
		Need cars to drive without									
27	<b>76</b> Jan 02 2021 10:33 AM	congestion of bike lanes	n/a	n/a	n/a	n/a	n/a	n/a	n/a	n/a	n/a
		Information plaques with				Acknowledgment of		Historical photos used to			
2	<b>77</b> Jan 02 2021 12:09 AM	historical events	n/a	Dates on buildings	n/a	indigenous lands	n/a	show before pics.	n/a	n/a	n/a
		key historical dates and		curtain longstanding		highlight the cultural					
27	<b>78</b> Jan 01 2021 03:45 PM	demo stats	n/a	businesses	n/a	diversity	n/a	n/a	n/a	n/a	n/a
		There are a lot of old/original				·					
		buildings that should be									
27	<b>79</b> Jan 01 2021 03:34 PM	maintained	n/a	n/a	n/a	n/a	n/a	n/a	n/a	n/a	n/a
		area was a neighbourhood		already too many							
		shopping area and should		franchise locations on							
28	<b>80</b> Jan 01 2021 12:12 PM	_ · · · · ·	n/a	danforth	n/a	n/a	n/a	n/a	n/a	n/a	n/a
	81 Jan 01 2021 12:00 PM		n/a	n/a	n/a	n/a	n/a	n/a	n/a	n/a	n/a
	32 Jan 01 2021 11:22 AM	,	n/a	n/a	n/a	n/a	n/a	n/a	n/a	n/a	n/a
20	Janut ZUZ I II.ZZ AW	Preservation of historical	11/4	ı ı/a	II/a	II/a	II/a	II/a	II/a	ıııa	II/a
	<b>83</b> Dec 31 2020 06:41 PM		n/a	n/a	n/o	n/a	n/o	2/2	n/o	n/a	n/a
20	Dec 31 2020 00.41 PM		II/a	ı ı/a	n/a	n/a	n/a	n/a	n/a	II/a	n/a
0.0	04 Dec 24 2020 05:44 DM	Maintain nod to Greek	2/2	n/a	2/2	7/2	n/a	2/2	2/2	2/2	2/2
28	Dec 31 2020 05:41 PM	neritage	n/a	n/a	n/a	n/a	n/a	n/a	n/a	n/a	n/a
				Evolution of							
				demographics over time							
		Evolution of businesses over	,	(including traditional	,		,	Policies that shaped		,	,
28	<b>B5</b> Dec 31 2020 04:44 PM	time	n/a	indigenous inhabitants)	n/a	Historical events of note	n/a	those events	n/a	n/a	n/a
						changes in commerce;					
						e.g. there used to be inns					
						on the Danforth where					
		immigration patterns and				farms stayed overnight					
		how neighbourhoods/		our Indigenous peoples		between their farms and					
28	Dec 31 2020 01:10 PM	communities evolved	n/a	and what was there first	n/a	the St Lawrence Market	n/a	n/a	n/a	n/a	n/a

Respondents	s Response Date	1.	Tags	2.	Tags2	3.	Tags3	4.	Tags4	5.	Tags5
		what it was like before the		local families who made							
2	<b>287</b> Dec 31 2020 11:26 AM	viaduct	n/a	the area	n/a	n/a	n/a	n/a	n/a	n/a	n/a
2	<b>288</b> Dec 31 2020 09:04 AM	the greek town	n/a	n/a	n/a	n/a	n/a	n/a	n/a	n/a	n/a
		Small-scale independent		Mix of local and non-local							
2	<b>289</b> Dec 31 2020 08:45 AM	business should be preserved	n/a	residents (local tourism)	n/a	n/a	n/a	n/a	n/a	n/a	n/a
		People and diversity									
2	<b>290</b> Dec 30 2020 10:16 PM		n/a	Architecture	n/a	n/a	n/a	n/a	n/a	n/a	n/a
		Protecting the identity and									
2	<b>291</b> Dec 30 2020 09:42 PM		n/a		n/a	n/a	n/a	n/a	n/a	n/a	n/a
		Would be nice to Mark		Would be nice to Mark		Celebrate the ethnic					
		interesting buildings we're		interesting buildings we're		heritage of the					
		sites that are key to the		sites that are key to the		neighbourhood with the					
	Dag Dag 20 2020 00:45 DM	development of the	/	development of the		different groups moving in	-1-	/-	-1-	-1-	
	<b>292</b> Dec 30 2020 08:45 PM		n/a		n/a		n/a	n/a	n/a	n/a	n/a
	Dec 30 2020 07:29 PM	<u> </u>	n/a	,	n/a	Geography of this area	n/a	n/a	n/a	n/a	n/a
	Doc 20 2020 07:47 DM	Original inhabitants - First	2/2	Early growth and	n/a	Ethnic make up and	2/2	7/2	2/2	7/0	2/2
4	Dec 30 2020 07:17 PM		n/a	development	n/a	changes over time.	n/a	n/a	n/a	n/a	n/a
		Not sure; there must be a									
		great deal; certainly the Greek connection; historical									
		blogs; diversity, Indigenous									
		peoples, transitioning to									
	295 Dec 30 2020 07:01 PM		n/a	n/a	n/a	n/a	n/a	n/a	n/a	n/a	n/a
-	202 30 2020 31:311 W	8 months of the year north	11/4	1174	11/ 04	1174	117 4	1174	TI/ CA	11/4	11,4
		side sun makes Danforth		parking not congestion		24 hour retail brings		food from the world			
2	<b>296</b> Dec 30 2020 06:01 PM		n/a		n/a		n/a	brings people	n/a	n/a	n/a
	<b>297</b> Dec 30 2020 05:51 PM	•	n/a	•	n/a	low rise buildings only	n/a	no billboards	n/a	green space important	n/a
	298 Dec 30 2020 05:06 PM		n/a		n/a	n/a	n/a	n/a	n/a	n/a	n/a
		, -		Old Farms from before						-	
2	<b>299</b> Dec 30 2020 04:00 PM	Greek historical residents	n/a	1920s	n/a	n/a	n/a	n/a	n/a	n/a	n/a
	<b>300</b> Dec 30 2020 03:32 PM		n/a	n/a	n/a	n/a	n/a	n/a	n/a	n/a	n/a
										Car and foot traffic	
								Family oriented		friendly along with good	
3	<b>301</b> Dec 30 2020 02:54 PM	Architecture	n/a	Multicultural	n/a	Small unique businesses	n/a	neighbourhood	n/a	access to downtown	n/a
		What groups have come		How life on the Danforth		The Social aspects. There					
		through and made it their		continues long traditions,		were many theatres along				The buildings themselves.	
		own. The Greeks,		such as the		the Danforth, as well as		History of public		Who built them, why, how	
		immigrants from Sicily, &		greengrocers, the		billiard halls and other		transportation along the		has their use changed or	
	<b>302</b> Dec 30 2020 02:21 PM		n/a	,	n/a	places to gather.	n/a	Danforth	n/a	not?	n/a
	B03 Dec 30 2020 01:55 PM		n/a		n/a	n/a	n/a	n/a	n/a	n/a	n/a
	<b>304</b> Dec 30 2020 01:03 PM	,	n/a		n/a	n/a	n/a	n/a	n/a	n/a	n/a
3	<b>B05</b> Dec 30 2020 12:31 PM	Greek cultural identity	n/a	n/a	n/a	n/a	n/a	n/a	n/a	n/a	n/a

Respondents	Response Date	1.	Tags	2.	Tags2	3.	Tags3	4.	Tags4	5.	Tags5
		The historic and continuing contribution of Greeks to the		The small businesses that have been on the Danforth forever (e.g. Percy Waters, Beckers Bridal, Foodland/IGA.		The churches, the catholic and Greek Orthodox churches along the		The Taste of the			
30	06 Dec 29 2020 10:22 PM	area.	n/a	Modern optical, etc.)	n/a	Danforth.	n/a	Danforth.	n/a	n/a	n/a
20	07 Doc 20 2020 04:07 DM	walkablo	n/o	always a park poarby	n/o	access to good public	n/o	amenable to restaurant	n/o	amenable to small	n/o
	08 Dec 29 2020 02:12 PM	Indigenous history with careful interpretation, including honouring the languages	n/a	about settlement, not just early colonial era settlers, but later 20th century post-war immigrants. What parts of Greece and Italy did they come from? Who came first? Why did they come? Are their families still here? Is the western end of the Danforth truly Greektown anymore? Who is here now? What about areas of Pakistani and Ethiopian/Somali communities further east along the Danforth? What are the stories that	n/a	Move beyond the emphasis on adult male colonial settlers in the early 1900s. What about the rich history of children in the Danforth communities? Where did they play, and how? More historical interpretation around elementary schools and playgrounds	n/a	More interpretation of labour history in the area. What did people do for a living? Working conditions?	n/a	n/a	n/a
		closeness of community, small merchants, caring									
30	Dec 29 2020 01:04 PM	merchants and neighbours, history of building of street	n/a	n/a history of changing uses	n/a	n/a	n/a	n/a	n/a	n/a	n/a
3.	<b>10</b> Dec 29 2020 01:03 PM		n/a		n/a	n/a	n/a	n/a	n/a	n/a	n/a
3,	<b>11</b> Dec 29 2020 12:11 PM	You didn't allow cars to rule planning the way they do now when the Danforth first came to be.	n/a	family home owners to rule planning the way you do now when the Danforth was first developed.	n/a	Heritage doesn't mean old; there's plenty of modernist architecture that also has heritage value.	n/a	Heritage considerations shouldn't neuter adaptive reuse through redevelopment.	n/a	n/a	n/a
3′	<b>12</b> Dec 29 2020 10:20 AM	Immigrant stories	n/a	maintin historic buildings	n/a	n/a	n/a	n/a	n/a	n/a	n/a
3′	<b>13</b> Dec 29 2020 10:07 AM	Ethnic makeup through the years	n/a		n/a	Role of the bridge over the Don Valley in linking Danforth to downtown Toronto	n/a	Photos showing changes to street scape over the years to enhance understanding	n/a	n/a	n/a
3′	<b>14</b> Dec 29 2020 09:35 AM	Greek/Macedonian history	n/a	building of the Danforth Viaduct	n/a	n/a	n/a	n/a	n/a	n/a	n/a
3′	<b>15</b> Dec 29 2020 09:28 AM	Role of Greek and Ethiopian immigrants	n/a	•	n/a	n/a	n/a	n/a	n/a	n/a	n/a
3.	<b>16</b> Dec 28 2020 08:18 PM	Indigenous/pre-colonial	n/a	Early settlers, focusing on people, work & retail	n/a	20th century, focusing on people, work & retail	n/a	Diversity of cultures, ethnicities & languages	n/a	n/a	n/a

Respondents	Response Date	1.	Tags	2.	Tags2	3.	Tags3	4.	Tags4	5.	Tags5
		Discover and centre		Discover and centre							
2.	47 Doo 29 2020 12:54 DM	historical land use by First	nlo	buried and diverted water	n/a	n/o	n/a	nlo	n/o	n/a	n/o
3	<b>17</b> Dec 28 2020 12:54 PM	nations people	n/a	ways	n/a	n/a Old pictures of the historic	п/а	n/a	n/a	n/a	n/a
3 <sup>,</sup>	<b>18</b> Dec 27 2020 12:23 PM	Streetcars along the Danforth	n/a	Indigenous communities that first lived here	n/a	buildings that still exist, or pictures that show what it used to look like	n/a	First settler families (e.g. like Ashbridge estate)	n/a	Changes in landscape (e.g. Taylor Creek, Smalls Creek)	n/a
						LOngest standing shops. Percy Waters FLowers,					
3.	<b>19</b> Dec 26 2020 11:32 AM	Greek Community	n/a	RIverdale community	n/a	Beckers Bridal etc.	n/a	n/a	n/a	n/a	n/a
33	<b>20</b> Dec 26 2020 10:42 AM	keep exterior buildings and history	n/a	keep a mix of restaurants, grocery stores and retails shops	n/a	n/a	n/a	n/a	n/a	n/a	n/a
		Not sureI don't know too much about the history, but									
32	<b>21</b> Dec 24 2020 12:54 PM	would love to learn more!	n/a	n/a	n/a	n/a	n/a	n/a	n/a	n/a	n/a
3:	<b>22</b> Dec 21 2020 04:18 PM	No condos	n/a	houses which are over 100 years old.	n/a	Make housing affordable.	n/a	n/a	n/a	n/a Playter blvd (a park is	n/a
3:	23 Dec 21 2020 11:04 AM	Dawes rd train junction	n/a	East Lynn creek	n/a	Greenwood subway yard	n/a	Pape cemetery	n/a	required)	n/a
		Buildings can be kept but please modernize them.		Renovate the old buildings and provide affordable housing to							
	<b>24</b> Dec 20 2020 08:31 PM	Any Indigenous history/connections/contributi ons to this land, history of immigrant communities that settled/moved on from	n/a	Inspiring people, leaders,	n/a	n/a Historical buildings, landmarks, restaurants,	n/a	n/a Environmental eco-	n/a	n/a  History of community compassion, dark sides of history & how people	n/a
32	<b>25</b> Dec 19 2020 11:13 PM	Danforth neighbourhood	n/a	community spirit/building,	n/a	local leaders,	n/a	friendly initiatives,	n/a	overcame them	n/a
32	<b>26</b> Dec 19 2020 02:52 PM	Ethnic diversity	n/a	Animal-friendliness and accessibility	n/a	Community organizing and development	n/a	Jack Layton's role in the community	n/a	Multigenerational families	n/a
33	<b>27</b> Dec 18 2020 02:03 PM	Playter Estates history	n/a	the evolution of "The Danforth" after the viaduct was completed.	n/a	how the ethnicity of The Danforth has changed over time	n/a	n/a	n/a	n/a	n/a
32	28 Dec 17 2020 10:13 PM	Greek Immigrant heritage	n/a	Danforth Music Hall history	n/a	Playter Family influence	n/a	Bloor Viaduct history	n/a	Indigenous history of the Don Valley	n/a
32	<b>29</b> Dec 17 2020 04:16 PM		n/a	first businesses	n/a	n/a	n/a	n/a	n/a	n/a	n/a
3:	<b>30</b> Dec 16 2020 08:53 PM	Indigenous culture and any reference points	n/a	n/a	n/a	n/a	n/a	n/a	n/a	n/a	n/a
3:	<b>31</b> Dec 15 2020 10:05 PM	history of small grocers should be continued	n/a	building on the SW corner of Logan and Danforth	n/a	n/a	n/a	n/a	n/a	n/a	n/a
3;	<b>32</b> Dec 15 2020 02:23 PM	evolution over time: streetcars to subway etc and changes to the streetscape	n/a	n/a	n/a	n/a	n/a	n/a	n/a	n/a	n/a

Respondents Response Date	1.	Tags	2.	Tags2	3.	Tags3	4.	Tags4	5.	Tags5
	Histories progress,		Danforth's history							
	Greektown is so because of		regarding public transit							
	refugees after the Greek		should also be brought to		Preserve squares and					
333 Dec 14 2020 08:55 PM	Civil war.	n/a	the public realm	n/a	parkettes	n/a	n/a	n/a	n/a	n/a
	How the past of the danforth		Why these street names				was the area known for			
<b>334</b> Dec 14 2020 08:49 PM	was many years ago	n/a	got its name	n/a	Who lived in these areas	n/a	something big?	n/a	n/a	n/a
335 Dec 14 2020 07:31 PM	Immigration	n/a	Education	n/a	Retail	n/a	n/a	n/a	n/a	n/a
336 Dec 14 2020 08:21 AM	GREEKTOWN	n/a	VIA DUCT	n/a	n/a	n/a	n/a	n/a	n/a	n/a
337 Dec 13 2020 10:04 PM	What have we learned?	n/a	What has been created?	n/a	Timeline of events?	n/a	n/a	n/a	n/a	n/a
	Origin of Greeks moving into		History of east side of							
338 Dec 13 2020 09:16 PM	area	n/a	Toronto, brickworks	n/a	n/a	n/a	n/a	n/a	n/a	n/a
339 Dec 13 2020 07:50 PM	Keep it walkable.	n/a	n/a	n/a	n/a	n/a	n/a	n/a	n/a	n/a
			Labour connection to the							
<b>340</b> Dec 13 2020 04:28 PM	First Nations history	n/a	community	n/a	n/a	n/a	n/a	n/a	n/a	n/a
					market gardening				story of brickmaking/use	
					history/history of				of watercourses as	
	pre-Contact land-		post-glacial geology/Lake		annexation by City/waves				landfill/restoring history of	
<b>341</b> Dec 13 2020 04:11 PM	use/archaeological sites	n/a	Iroquois shoreline	n/a	of immigration/	n/a	story of streetcar suburbs	n/a	lost creeks	n/a
	maintain full main floor,									
<b>342</b> Dec 13 2020 02:11 PM	single use	n/a	n/a	n/a	n/a	n/a	n/a	n/a	n/a	n/a
	Largely composed of small									
	hard working immigrant		Greek identity is has							
343 Dec 13 2020 04:09 AM	retailers	n/a	taken over the years	n/a	n/a	n/a	n/a	n/a	n/a	n/a
344 Dec 12 2020 10:00 PM	Original buildings	n/a	The look of the street	n/a	Original use of buildings	n/a	n/a	n/a	n/a	n/a
	Make people and everyday									
	life #1. That's what made									
	Danforth great, today's									
345 Dec 12 2020 09:32 PM		n/a	n/a	n/a	n/a	n/a	n/a	n/a	n/a	n/a
			Cultures that come to this		Mixture of retail housing		Keep heritage buildings			
<b>346</b> Dec 12 2020 05:07 PM	History of area	n/a	area	n/a	parks etc	n/a	and repurpose	n/a	n/a	n/a
			some key historic points							
			like what were the ames							
	Some of its original		of the original villages							
	businesses and residence.		along this route and when							
<b>347</b> Dec 12 2020 04:28 PM	the more diverse the better.	n/a	did they get absorbed.	n/a	key figures in this area.	n/a	n/a	n/a	n/a	n/a
					A village atmosphere,					
					where people can stroll		Preservation/protection of			
	Merchants living in tn their		Greek town has virtually		and go to the butcher		heritage buildings e.g.			
<b>348</b> Dec 12 2020 02:35 PM	buildings, above stores	n/a	disappeared!	n/a	shop, the bakery, etc	n/a	churches	n/a	n/a	n/a
<b>349</b> Dec 12 2020 02:32 PM	Greek immigration	n/a	n/a	n/a	n/a	n/a	n/a	n/a	n/a	n/a
	Greek heritage (I am not		Building character		Neighbourhood character					
<b>350</b> Dec 12 2020 01:39 PM	Greek!)	n/a	retention	n/a	retention	n/a	n/a	n/a	n/a	n/a
			Withrow park and		interesting history on the					
	The old buildings and houses		Alexander the Great		danforth and there should		We love our small			
	in the neighborhood give it its		square are important		be more done to highlight		businesses and			
<b>351</b> Dec 12 2020 01:15 PM		n/a	hubs for our community.	n/a	it.	n/a	restaurants.	n/a	n/a	n/a
<b>352</b> Dec 12 2020 12:27 PM	Not knowledgable enough	n/a	n/a	n/a	n/a	n/a	n/a	n/a	n/a	n/a
			'		'		'		· ·	

Respondent	s Response Date	1.	Tags	2.	Tags2	3.	Tags3	4.	Tags4	5.	Tags5
				Information about							
				interesting people that							
	353 Dec 12 2020 10:52 AM	historic building information	n/a	have lived in the area	n/a	n/a	n/a	n/a	n/a	n/a	n/a
		The street was here before		certain parts becomes a		for mobility and ease of					
		there was a Dani. The		strolling avenue for		use if facilities. It has a					
	<b>354</b> Dec 12 2020 09:25 AM	farming and industrial(brick)	n/o	families of all ages and make up.	n/a	small town yet urban charm.	n/a	n/a	n/a	n/a	n/a
	Dec 12 2020 09.23 AW	riistory is strong.	n/a	шаке ир.	11/a	original architectural style	II/a	II/a	II/a	distinct cultural identities	II/a
	<b>355</b> Dec 12 2020 09:18 AM	age of buildings	n/a	history of buildings	n/a	protected	n/a	Immigrant history	n/a	be remembered	n/a
	BOO 12 2020 00:10 7 1111	Don't protect buildings simply	11/4	motory or buildings	II/G	protootou	II/G	ining and motory	II/G	DO TOTTIONIDOTOG	TI/G
		because of their "age". Most									
		of the buildings' facades									
		have been altered/destroyed									
		over the years. FEW									
		buildings have any									
	050 D = 40 0000 00:40 AM	redeeming qualities left, if		1-	/ -			/ -	/ -		/ -
	356 Dec 12 2020 08:42 AM 357 Dec 12 2020 07:27 AM	,	n/a n/a	n/a	n/a n/a	n/a Variety stores	n/a n/a	n/a n/a	n/a n/a	n/a n/a	n/a
	358 Dec 12 2020 07:27 AM		n/a	No large chain stores small scale, diverse retail	n/a	restaurants and patios	n/a	diversity, diversity	n/a	n/a	n/a n/a
	359 Dec 12 2020 07:17 AM	, ,	n/a	Famous people	n/a	Different cultures	n/a	n/a	n/a	n/a	n/a
	Dec 12 2020 00.44 AW	revious businesses	II/a	The restaurants attract	II/a	Small shops and	II/a	II/a	II/a	II/a	II/a
	<b>360</b> Dec 12 2020 12:35 AM	The Greek heritage	n/a	tourists	n/a	boutiques add character	n/a	n/a	n/a	n/a	n/a
	DOS 12 2020 12:00 7 1111	The Greek Heritage	1174	tourioto	11/4	boundage and character	TI/ CI	History of small market	11/4	11/4	TI/G
		The first families and stores		Different ethinic groups in		Importance of streetcar		stores before advent of		Creation of subway and	
;	<b>361</b> Dec 12 2020 12:25 AM	after viaduct built	n/a	the area over time	n/a	line to growth of Danforth	n/a	larger grocery stores	n/a	effect on businesses	n/a
				families. First businesses				Children's activities			
		Indigenous people's history		and diversification of		Arts development - the		historically and schools		Transportation	
	<b>362</b> Dec 12 2020 12:19 AM		n/a	business.	n/a	Music hall etc.	n/a	in this area.	n/a	development.	n/a
		Cultural heritage - groups									
	000 Dec 44 0000 44.00 DM	who populated the area over	/	Former usage of		n la	-1-	-1-	- 1-	-1-	
•	363 Dec 11 2020 11:09 PM		n/a	buildings and stores	n/a	n/a	n/a	n/a	n/a	n/a	n/a
		The history and continued presence of Chinese, Greek,									
		and Ethiopian communities									
	<b>364</b> Dec 11 2020 10:52 PM		n/a	n/a	n/a	n/a	n/a	n/a	n/a	n/a	n/a
			111 =1	., .	1 17 21	Call the Historical	1 1 1 1	Contact ERA architects		Walk along and take a	1 17 21
		Go to the archives and read		There are books written		association and find an		who know the city		look at all the perod	
	<b>365</b> Dec 11 2020 10:48 PM	your history.	n/a	about it.	n/a	expert.	n/a	heritage upside down	n/a	building built since 1905.	n/a
		Small businesses with									
		unique variety. Change the									
		law so they can be leased for									
		3 month segments the cost				No more than medium					
	366 Dec 11 2020 10:25 PM	of rent is too much for this	n/a	Great restaurants.	n/a	size businesses. No big box stores	n/a	Fresh Meat butchers	n/a	Fresh flower shape	n/o
•	Dec 11 2020 10.23 PM	History pre "Greektown'	II/d	Immigration history and	11/a	DOY SIGICS	n/a	1 16911 MIGAL DUICHEIS	II/d	Fresh flower shops	n/a
	<b>367</b> Dec 11 2020 09:37 PM		n/a	expansion	n/a	Don Jail history	n/a	n/a	n/a	n/a	n/a
	DOC 11 2020 00.07 1 W	andryardo, idimo, oto	11/ U	onpuliolol1	11/4	2311 dail filotory	11,4	111 G	11/4	1.74	11/4

Responden	ts Response Date	1.	Tags	2.	Tags2	3.	Tags3	4.	Tags4	5.	Tags5
	·			contact the East York							
		keeping the historical		Historical Society for							
		facades as the rule rather		details on your question							
	<b>368</b> Dec 11 2020 09:24 PM	than exception	n/a	as I don't know.	n/a	n/a	n/a	n/a	n/a	n/a	n/a
		immigrants who built the		expansion of city from							
	<b>369</b> Dec 11 2020 09:08 PM	_	n/a	downtown core	n/a	n/a	n/a	n/a	n/a	n/a	n/a
		Culture and population									
	<b>370</b> Dec 11 2020 09:03 PM		n/a	Role in the city	n/a	Big events	n/a	n/a	n/a	n/a	n/a
	<b>371</b> Dec 11 2020 09:01 PM		n/a	movie theatres	n/a	n/a	n/a	n/a	n/a	n/a	n/a
				sites should be marked							
				(like this used to be the							
		Existing heritage buildings		stagecoach station or							
	<b>372</b> Dec 11 2020 08:40 PM		n/a	whatever)	n/a	n/a	n/a	n/a	n/a	n/a	n/a
	373 Dec 11 2020 08:35 PM		n/a	Playter estates	n/a	With row park	n/a	n/a	n/a	n/a	n/a
	<b>374</b> Dec 11 2020 08:30 PM		n/a	Family friendly	n/a	n/a	n/a	n/a	n/a	n/a	n/a
	0.1 2020 00:00 1 M	Cood to be farmand	II/ G	years ago when Greek	11/4	1174	11/4	1174	11/4	1174	11/4
				people actually lived here							
		not all old buildings have		it was not considered							
	<b>375</b> Dec 11 2020 08:25 PM	_	n/a	GreekTown	n/a	n/a	n/a	n/a	n/a	n/a	n/a
	0,0 200 11 2020 00:20 1 iii	meterical or deergit value	, 🔾	Orden Sum	117 4		1.0		11,704	Keep community spirit	11,7 4
						More emphasis on green				and small businesses as	
	<b>376</b> Dec 11 2020 08:25 PM	Greek town	n/a	Diverse residential areas	n/a	travel	n/a	Affordable housing	n/a	a priority for larger chains	n/a
	576 Bos 11 2020 00:20 1 M	the cultural groupings who	II/ G	Bivered redigential areas	11/4	uavoi	11/4	, morado nodeling	11/4	a priority for larger ename	1174
		have come before us and									
		established vibrant									
	<b>377</b> Dec 11 2020 08:06 PM		n/a	n/a	n/a	n/a	n/a	n/a	n/a	n/a	n/a
	<b>378</b> Dec 11 2020 08:03 PM		n/a	n/a	n/a	n/a	n/a	n/a	n/a	n/a	n/a
	576 Bos 11 2020 00:001 III	The importance of Holy	II/ G	11/4	11/4	11/4	11/4	1174	TI/ G	1170	11/4
		Name parish when the									
	<b>379</b> Dec 11 2020 05:49 PM	•	n/a	n/a	n/a	n/a	n/a	n/a	n/a	n/a	n/a
	5.5 5.7 2020 00.40 T W		. ,, \		, .	The retail, offices and	11/4	There used to be a lot of	. 1/ 4	T., G	, .
		It has been home to a variety		A lot of it was built during		apartments have always		employment along the			
	<b>380</b> Dec 11 2020 04:03 PM	,	n/a	the art deco era	n/a	been affordable	n/a	Danforth	n/a	n/a	n/a
	<b>381</b> Dec 11 2020 12:50 PM		n/a	n/a	n/a	n/a	n/a	n/a	n/a	n/a	n/a
	DCC 11 2020 12:30 1 W	Greeky	II/a	of businesses on the	11/a	II/a	11/4	II/a	II/a	TI// C	11/a
				danforth - e.g. shoppers							
				drugmart that used to be							
		pre-TTC transit history, e.g.		the oldest business on		immigration history +					
		streetcars from Toronto Civic		danforth ave, a funeral		settlement of ethnic					
	<b>382</b> Dec 11 2020 10:56 AM		n/a	home	n/a	groups in the area	n/a	n/a	n/a	n/a	n/a
	202 11 2020 10.00 AW	A landing point for new	11/ G	A diverse mix of retail	11/4	A good mix of daytime	11/4	11/ M	ı ı, u	11,0	11/4
	<b>383</b> Dec 10 2020 09:37 PM	<u> </u>	n/a	opportunities	n/a	and late night activieis	n/a	n/a	n/a	n/a	n/a
	DCG 10 2020 03.37 1 W	Historic events, people	11/4	opportunitios	11/4	and late might deliviors	11/4	11/4	11/4	11/4	11/4
		assoc. with building or									
	<b>384</b> Dec 10 2020 08:29 PM	_	n/a	n/a	n/a	n/a	n/a	n/a	n/a	n/a	n/a
	DCC 10 2020 00.23 1 W	location	11/4	11/4	11/4	11/4	11/4	11/4	11/4	11/4	11/4

Respondent	s Response Date	1.	Tags	2.	Tags2	3.	Tags3	4.	Tags4	5.	Tags5
		historic movements/public		events leading up to				(sorry can't comment on specifics; would be nice to see role women, diverse groups of immigrants, and refugees have played in			
;	<b>385</b> Dec 10 2020 07:10 PM	events that have taken place	n/a		n/a	historic parades	n/a	developing the Danforth))	n/a	n/a	n/a
:	386 Dec 10 2020 06:53 PM	Greek Town/Greek Immigration	n/a	Famous Greek-Canadians	n/a	Greek-Canadian Architecture	n/a	n/a	n/a	n/a	n/a
;	<b>387</b> Dec 10 2020 06:35 PM	Recent history (i.e. last 20-30 years) should be considered	n/a	n/a	n/a	n/a	n/a	n/a	n/a	n/a	n/a
	388 Dec 10 2020 04:44 PM	<u> </u>	n/a		n/a	n/a	n/a	n/a	n/a	n/a	n/a
	Dec 10 2020 04:24 PM	what ethnicity/peoples were	n/a	How did danforth get it's	n/a	how long has danforth	n/a	how long the street is in	n/a	n/a any significant occurrences that took	n/a
	390 Dec 10 2020 03:51 PM 391 Dec 10 2020 03:24 PM	Tell me more about the time before European settlement.	n/a n/a	Diversity and all the places of the world that	n/a n/a	been a street for n/a	n/a n/a	n/a	n/a n/a	place on danforth	n/a n/a
:	Dec 10 2020 12:01 PM	don't know what you got till it's gone a focus on immigrants and	n/a	n/a	n/a	n/a the importance of the first	n/a	n/a how people used to run	n/a	n/a what is truly important in	n/a
;	393 Dec 10 2020 11:54 AM	_	n/a	architecture	n/a	settlers	n/a	their businesses	n/a	life?	n/a
;	394 Dec 10 2020 11:04 AM	How many movie houses used to exist here	n/a	Some Greek Immigration history	n/a	and how other natural waterways were re-routed for industry	n/a	The indigenous people that lived and worked in the area	n/a	n/a	n/a
;	<b>395</b> Dec 10 2020 10:58 AM	Maintaining original buildings & design	n/a	New building copying older designs	n/a	Esthetic designs like the old Victorians	n/a	Plaques to give details of older buildings if significant	n/a	n/a	n/a
	Dec 10 2020 09:55 AM	Architecture	n/a		n/a	Markets	n/a	Population	n/a	Location	n/a
;	Dec 10 2020 09:32 AM	Use of building materials. There are very few historical	n/a	Smaller stores or perceived store fronts	n/a	n/a	n/a	n/a	n/a	n/a	n/a
	200 Dee 40 0000 00 40 AM	features of the neighbourhood that stand out - most of the buildings are quite boring and could be			/-						
	398 Dec 10 2020 09:18 AM	Would love to know more a out the area that was garden	n/a	Where rivers used to	n/a	All the waves of	n/a	Indigenous history perhaps the new First Nations School (old	n/a	n/a	n/a
;	399 Dec 09 2020 07:57 PM	district, growers, etc historically	n/a	runjones and danforth etc.	n/a	immigrants from different places	n/a	eastern commerce high) could be a resource	n/a	n/a	n/a

Respon	dents Response Date	1.	Tags	2.	Tags2	3.	Tags3	4.	Tags4	5.	Tags5
				Mom and pop,	·					History as a	
		Greek, Italian and working		independent small		Progressive, eco-friendly		Family-oriented,		walkable/cyclable street	
	<b>400</b> Dec 09 2020 07:11 PM	class roots	n/a	businesses	n/a	businesses/non-profits	n/a	welcoming	n/a	and meeting space	n/a
				treatises with		The development of the					
				Mississauga and		Prince Edward Viaduct in					
				Chippewa First Nations to		1918 and how it changed		The Toronto Civic		Farming & Industrial	
	<b>401</b> Dec 09 2020 06:24 PM	Indigenous Trail	n/a	obtain title to the land	n/a	the area	n/a	Railway Company	n/a	History of Region	n/a
	<b>402</b> Dec 09 2020 04:42 PM	Diversity	n/a	n/a	n/a	n/a	n/a	n/a	n/a	n/a	n/a
						Photo archives. I hope					
				People archives. Who		with all the development,					
				were the people/pioneers		that consideration will be					
		New buildings should include		of business and trade in		given to an indoor or					
		a heritage plaque describing		the area. This should be		outdoor museum space					
	100 D 00 0000 04 47 DM	history or notable historic	,	public and posted in the	,	for historic images of the	,	,		,	
	<b>403</b> Dec 09 2020 04:17 PM		n/a		n/a	neighbourhoods.	n/a	n/a	n/a	n/a	n/a
	<b>404</b> Dec 09 2020 11:25 AM	99 cent Roxy	n/a	n/a	n/a	n/a	n/a	n/a	n/a	n/a	n/a
		The independent of the second									
		The independant restaurants									
	<b>405</b> Dec 09 2020 11:23 AM	and retail historically, there	nlo	n/o	n/o	n/o	nlo	2/2	nlo	2/2	2/0
	405 Dec 09 2020 11.23 AM	were rewer chains	n/a	n/a	n/a	n/a	n/a	n/a	n/a	n/a	n/a
								Large scale areas no longer in existence (e.g.			
								early airstrips, golf			
		Major backgrounds of people		Impact of the Bloor Street		Buildings still existing but		courses, dumps,		Historical streams and	
	<b>406</b> Dec 08 2020 10:42 PM		n/a	•	n/a	repurposed (e.g. theaters)	n/a	tanneries, etc)	n/a	water courses.	n/a
	400 Bas as 2020 To. 12 T W	Importance of Greek	11,4	Vidualit	11/4	repulpeded (e.g. theaters)	11,4	tarmenes, stej	11/4	Water sources.	TI/ G
	<b>407</b> Dec 08 2020 09:12 PM		n/a	n/a	n/a	n/a	n/a	n/a	n/a	n/a	n/a
		The control of the co	. ,,	history of immigrant	,		,	history of the indigenous	,		1,7,4
	<b>408</b> Dec 08 2020 07:49 PM	development history	n/a	, ,	n/a	natural history	n/a	people in the area	n/a	n/a	n/a
	<b>409</b> Dec 08 2020 07:23 PM		n/a		n/a	n/a	n/a	n/a	n/a	n/a	n/a
	<b>410</b> Dec 08 2020 06:46 PM		n/a		n/a	n/a	n/a	n/a	n/a	n/a	n/a
		11110 001100	,	The relationship between	.,,		,	· · · ·	,		1,7,5
		Ethnic mix of the businesses		the Danforth and the Don		The development of the					
	<b>411</b> Dec 08 2020 03:53 PM		n/a		n/a	viaduct.	n/a	n/a	n/a	n/a	n/a
				sidewalk commerce, eg.							
				Green grocers sidewalk							
				displays, ditto flower							
				shops and some street							
		Keep the feel of a walkable		food opportunities on the							
	<b>412</b> Dec 08 2020 02:07 PM	village	n/a	sidewalk	n/a	n/a	n/a	n/a	n/a	n/a	n/a
						PROPERTIES FIT IN					
	<b>413</b> Dec 08 2020 11:03 AM	AGE OF BUILDINGS	n/a	HISTORY OF BUILDINGS	n/a	NOW	n/a	n/a	n/a	n/a	n/a
		Danforth has often had									
		empty stores, or stores used		Need more people living							
	<b>414</b> Dec 07 2020 08:41 PM		n/a		n/a	n/a	n/a	n/a	n/a	n/a	n/a
		Immigrations waves and their		Native people history in							
	<b>415</b> Dec 07 2020 08:05 PM	additions	n/a	the area	n/a	n/a	n/a	n/a	n/a	n/a	n/a

Res	pondents Response Date	1.	Tags	2.	Tags2	3.	Tags3	4.	Tags4	5.	Tags5
		Uncovering the buried/lost									
		creeks and ravines that once				The Jewish cemetery just					
		crossed where the Danforth		Cultural history of the		south of the danforth, on					
	<b>416</b> Dec 07 2020 07:35 PM		n/a	neighbourhoods	n/a	Jones/Blake	n/a	n/a	n/a	n/a	n/a
		The locations where		The history of		The dark history of		The first Black mayor			
	<b>417</b> Dec 07 2020 05:59 PM	indigenous peoples lived.	n/a	immigration.	n/a	colonialisation	n/a	(Broadview)	n/a	The demographics now.	n/a
	<b>418</b> Dec 07 2020 05:51 PM	,	n/a	n/a	n/a	n/a	n/a	n/a	n/a	n/a	n/a
		Greek Heritage (Greek style									
	<b>419</b> Dec 07 2020 05:08 PM	6 floor apts would be lovely)	n/a	n/a	n/a	n/a	n/a	n/a	n/a	n/a	n/a
	<b>420</b> Dec 07 2020 05:06 PM	greek	n/a	italian	n/a	n/a	n/a	n/a	n/a	n/a	n/a
		History of the expansion of									
		the city east of the Don Valley	n/a		n/a		n/a	n/a	n/a	n/a	n/a
	<b>422</b> Dec 07 2020 02:24 PM	The Danforth Music Hall	n/a	n/a	n/a	n/a	n/a	n/a	n/a	n/a	n/a
		Influence of 1918 anti-Greek		Changing face of retail							
		riots on Greek immigration to		(e.g. Carrot Common was		Public transportation -					
	<b>423</b> Dec 07 2020 02:11 PM	the area.	n/a	a car dealership)	n/a	prior to subway, streetcar	n/a	n/a	n/a	n/a	n/a
	<b>424</b> Dec 07 2020 01:15 PM	Historical buildings	n/a	n/a	n/a	n/a	n/a	n/a	n/a	n/a	n/a
		use of wide sidewalk/patio									
	<b>425</b> Dec 07 2020 11:56 AM	area for retail purposes	n/a	n/a	n/a	n/a	n/a	n/a	n/a	n/a	n/a
				MORE PHOTO'S AND							
	<b>426</b> Dec 07 2020 11:37 AM	EARLY RESIDENTS	n/a	PLAQUES	n/a	n/a	n/a	n/a	n/a	n/a	n/a
	<b>427</b> Dec 07 2020 11:32 AM	old streetcars	n/a	gentrification	n/a	evolving ethnic populations	n/a	n/a	n/a	n/a	n/a
	<b>428</b> Dec 07 2020 11:15 AM	Wartime era/post-war houses	n/a	n/a	n/a	n/a	n/a	n/a	n/a	n/a	n/a
						to be designated for					
	<b>429</b> Dec 07 2020 10:10 AM	Logan plaza	n/a	The Various Churches	n/a	heritage	n/a	Carrot Commons	n/a	n/a	n/a
				any history of sex work in							
	<b>430</b> Dec 07 2020 09:17 AM	women's history in the area	n/a	the area	n/a	n/a	n/a	n/a	n/a	n/a	n/a
	<b>431</b> Dec 07 2020 08:13 AM	Greek immigrants	n/a	n/a	n/a	n/a	n/a	n/a	n/a	n/a	n/a
				plaques about significant							
	<b>432</b> Dec 07 2020 06:51 AM	store fronts and buildings	n/a	buildings	n/a	n/a	n/a	n/a	n/a	n/a	n/a
		It should remain a walking									
	<b>433</b> Dec 06 2020 09:56 PM	and bike riding street	n/a	n/a	n/a	n/a	n/a	n/a	n/a	n/a	n/a
	<b>434</b> Dec 06 2020 08:55 PM	brick making	n/a	Todmorden Mills	n/a	Don River	n/a	n/a	n/a	n/a	n/a
		How it grew and changed in									
		different parts of Toronto		What peoples lived where		Any significant historical					
	<b>435</b> Dec 06 2020 08:32 PM	history	n/a	along it, and when	n/a	events or spaces	n/a	n/a	n/a	n/a	n/a
		The Danforth's role in									
		opening up the east part of									
	<b>436</b> Dec 06 2020 08:27 PM	Toronto 100 years ago.	n/a	n/a	n/a	n/a	n/a	n/a	n/a	n/a	n/a
		Ethic heritage - Greek,		Arts - theatres, music							
	<b>437</b> Dec 06 2020 07:33 PM	Ethiopian etc	n/a	halls	n/a	n/a	n/a	n/a	n/a	n/a	n/a
		cultural history at least post		Italian, Greek, South							
	<b>438</b> Dec 06 2020 07:26 PM	WWII	n/a	Asian, Ethiopian,	n/a	n/a	n/a	n/a	n/a	n/a	n/a

Respondents	Response Date	<b> 1.</b>	Tags	2.	Tags2	3.	Tags3	4.	Tags4	5.	Tags5
		Provide more pictures of the									
		Danforth in the 1900's along									
4.0	D 00 0000 04 00 DIA	the corridor to give citizens	,		,	,			,	,	,
43	Dec 06 2020 04:02 PM		n/a	n/a	n/a	n/a	n/a	n/a	n/a	n/a	n/a
		The connection to the city after the viaduct was		The different waves of							
1/	10 Dec 06 2020 03:18 PM		n/a		n/a	n/a	n/a	n/a	n/a	n/a	n/a
4-	Dec 00 2020 03. 10 F W	completed.	II/a	iningrants to settle here	II/a	II/a	II/a	Performing Arts	II/a	II/a	II/a
		Its relationship to the Don				Other cultures and their		communities including			
44	11 Dec 06 2020 03:04 PM	•	n/a	The Greek diaspora	n/a	place	n/a	Music Hall;	n/a	n/a	n/a
-	71 DGG GG 2020 GG.G 1 1 III	Importance of the viaduct in	11,7 4	the early years of the last	1174	Settlement patterns and	III/G	early businesses and	11/4	liva .	Ti, G
44	12 Dec 06 2020 02:39 PM		n/a		n/a	origin of the settlers	n/a	places of entertainment	n/a	The Greek influx	n/a
•		architecture must be	,	Greektown must be	.,		,	process of other community	,		1,1,1
44	13 Dec 06 2020 02:32 PM		n/a	preserved	n/a	Churches in the area	n/a	n/a	n/a	n/a	n/a
-				Processing			1				.,, .,
44	14 Dec 06 2020 02:20 PM	photo history displays rotating	n/a	n/a	n/a	n/a	n/a	n/a	n/a	n/a	n/a
		, , , , ,				history/geography					
						(provides the longer-term					
				the Danforth before the		context/trajectory for					
				bridge-cross-the-Don was		current history - and, yes,					
44	<b>15</b> Dec 06 2020 02:11 PM	the market gardens	n/a	built	n/a	we have "paved some	n/a	n/a	n/a	n/a	n/a
		different cultural		social, cultural - theatres,							
44	<b>16</b> Dec 06 2020 01:58 PM	backgrounds over the years.	n/a	cinemas (which we need).	n/a	n/a	n/a	n/a	n/a	n/a	n/a
				underground railroad							
				were many of the houses							
				in the neighbourhood.						The Playter Society	
				Also William Peyton						Building - the third floor	
			,	Hubbard was Toronto's	,	Price edward viaduct			,	used to be a place for	,
	17 Dec 06 2020 01:26 PM		n/a	first black alderman	n/a	building	n/a	Owen Staple's artwork	n/a	community social events	n/a
	18 Dec 06 2020 12:31 PM	·	n/a	Old Danforth photos	n/a	Paintings and murals	n/a	n/a	n/a	n/a	n/a
	19 Dec 06 2020 12:29 PM		n/a	n/a	n/a	n/a	n/a	n/a	n/a	n/a	n/a
45	Dec 06 2020 12:11 PM	Greektown	n/a	Old Chinatown	n/a	n/a	n/a	n/a	n/a	n/a	n/a
				if there are any		waves of immigration and					
41	7 Dag 06 2020 42:04 DM	transition from farms to	n/o	Indigenous makers that	2/2	interesting stories about	n/o	2/2	2/2	2/2	20/0
4:	Dec 06 2020 12:04 PM		n/a	could be highlighted	n/a	the residents	n/a	n/a	n/a	n/a	n/a
AL	52 Dec 06 2020 12:00 PM	Development since Bloor	n/o	Contributions of	nlo	nla	nlo	nla	n/o	2/2	2/0
43	Dec 06 2020 12:00 PM	viaduci	n/a	immigrants	n/a	n/a	n/a	n/a	n/a	n/a	n/a
		movie theatres - apparently		any famous/important people who had							
ΛΙ	53 Dec 06 2020 11:47 AM	used to be 6 or possibly more	n/a	businesses?	n/a	any famous buildings?	n/a	any famous happenings?	n/a	n/a	n/a
	54 Dec 06 2020 11:45 AM	•	n/a	History of the area	n/a	n/a	n/a	n/a	n/a	n/a	n/a
45	Dec 00 2020 11.40 AIVI	Building Origin	11/a	ו ווסנטו אַ טו נווכ מוכמ	11/a	history of land plots and	II/a	ıwa	11/a	II/a	II/a
		age, link to the west side of		ethnic background of		how they evolved to					
A	55 Dec 06 2020 09:36 AM		n/a	residents	n/a	today's subdivision	n/a	n/a	n/a	n/a	n/a
40	DCC 00 2020 03.30 AW	uio valicy	11/4	TOGIGOTICS	11/4	today 3 Subdivision	11/4	II/G	II/a	TI/ CI	11/4

Respond	dents Response Date	1.	Tags	2.	Tags2	3.	Tags3	4.	Tags4	5.	Tags5
		How building use has		How different immigrant groups have occupied different neighborhoods		How transit (public and private) has changed over		What was here before it was built up (farms,		Indigenous history including how Europeans successfully took the land over from its original	
	<b>456</b> Dec 06 2020 09:06 Al	<u> </u>	n/a	over time	n/a	time	n/a	forests)	n/a	inhabitants	n/a
		M Relationship to downtown	n/a	Notable architecture	n/a	History of communities	n/a	n/a	n/a	n/a	n/a
	<b>458</b> Dec 06 2020 09:01 Al	VValking toirs	n/a	Information	n/a	Proper labels	n/a	n/a	n/a	n/a	n/a
	<b>459</b> Dec 06 2020 08:58 Al	Plaques that explain the significant street names e.g.	n/a	Descriptive installations pointing out unique areas e.g.Greenwood Park a former brickworks	n/a	A small storefront museum with historical photos and long time residents comments.	n/a	n/a	n/a	n/a	n/a
	<b>460</b> Dec 06 2020 08:43 AM		n/a	Culture	n/a	n/a	n/a	n/a	n/a	n/a	n/a
	<b>400</b> Dec 00 2020 00.40 7 (	The push by developers 'to	11/4	Guitaro	TI/G	11/4	II/G	Tiva	TI/ CI	II/d	Π/α
	<b>461</b> Dec 06 2020 06:12 Al	increase density'. This wouldby force—involve cutting all the 100-year-old+ Manitoba Maple trees that line Craven Road bet. Dundas Street East & Lower Gerrard Street	n/a	n/a	n/a	n/a	n/a	n/a	n/a	n/a	n/a
	101 200 00 2020 00.12 / 11	. Last.	1174	Artistic talents - music,	11/4	1174	TI/ CI	Tira	11// 4	1,,,	TI/ G
	<b>462</b> Dec 06 2020 12:46 Al	Cultures living here over the decades.	n/a	art, design - from past into present.	n/a	n/a	n/a	n/a	n/a	n/a	n/a
	<b>463</b> Dec 05 2020 08:44 PN	Retail businesses that have continued, ie Percy Waters  ## Florist	n/a	Ethnic makeup of neighbourhoods past and present	n/a	n/a	n/a	n/a	n/a	n/a	n/a
		home of workers who built									
	<b>464</b> Dec 05 2020 05:00 PM		n/a	n/a	n/a	n/a	n/a	n/a	n/a	n/a	n/a
	<b>465</b> Dec 05 2020 03:34 PM	<u> </u>	n/a	Immigrants	n/a	Community-oriented	n/a	n/a	n/a	n/a	n/a
	100 0 05 0000 00 17 0	Don't lose the history of the	,			,			,		,
		freek influx to this area.  too much time is spent on "heritage" buildings that aren't really very old or interesting. Let the	n/a	n/a	n/a	n/a	n/a	n/a	n/a	n/a	n/a
	<b>467</b> Dec 05 2020 02:36 PM	neighbourhood evolve!	n/a	n/a	n/a	n/a	n/a	n/a	n/a	n/a	n/a
				this is considered a local							
	<b>468</b> Dec 05 2020 02:16 PM		n/a	joke	n/a		n/a	n/a	n/a	n/a	n/a
	<b>469</b> Dec 05 2020 01:56 PM	, ,	n/a	Working class history	n/a	Industial roots	n/a	n/a	n/a	n/a	n/a
		I love all of it and I love									
	<b>470</b> Dec 05 2020 01:49 PM		n/a	n/a	n/a	n/a	n/a	n/a	n/a	n/a	n/a
		the area is very much a village, or really a series of		the commercial aspects serve the surrounding		tourist destination it is first our home, we shouldn't					
	<b>471</b> Dec 05 2020 01:28 PM	M villages	n/a	residential areas	n/a	lose that	n/a	n/a	n/a	n/a	n/a

Respondent	Response Date	1.	Tags	2.	Tags2	3.	Tags3	4.	Tags4	5.	Tags5
		Some buildings and neighbourhood features are not strictly "heritage" based									
		on existing definitions.  However, some of them are									
		historically important and/or									
		embody the character of early times on the Danforth.									
		Preserve such features and									
		buildings along with ones that do meet the "heritage"									
		definition/criteria. For example, several old									
		churches and shops may not be "heritage buildings" but									
		were important community									
		landmarks and/or resources or embody the character of									
		earlier times on the Danforth. Soemtimes it is not the									
		building or feature that is									
		important, but rather, what it symbolizes or stands for in									
•	Dec 05 2020 12:50 PM	the community is.	n/a		n/a	n/a	n/a	n/a	n/a	n/a	n/a
		Even as a non-Jew, I am		document how the Danforth accommodated different ethnic groups at				I think the lenguage			
		interested in learning about how we got the beautiful walled cemetery on Jones	,	different times. People move out, but their stories should be		I'd like murals/art that would bring the Danforth's		I think the laneway developmentshousing, beautification could be a			
•	Dec 05 2020 12:40 PM	Ave	n/a	preserved	n/a	past into its presence.	n/a	huge boon. History of small, family-	n/a	n/a Contributions of our	n/a
	174 Dec 05 2020 42:22 DM	Pre 1914 history as garden	2/2	Many, now buried, creeks	2/2	Role of the east end in	2/2	owned shops and	2/2	Greek neighbours to the	2/2
•	Dec 05 2020 12:33 PM	Ethno-cultural	n/a	across the Danforth.	n/a	brick making.	n/a	restaurants.	n/a	Danforth character.	n/a
•	Dec 05 2020 12:28 PM	history/immigration Was a destination for	n/a	Art history	n/a	n/a	n/a	n/a	n/a	n/a	n/a
		different waves of immigrants . Would like to									
	176 Dec 05 2020 12:02 PM	recognize these groups and tell their stories.	n/a	n/a	n/a	n/a	n/a	n/a	n/a	n/a	n/a
	177 Dec 05 2020 11:38 AM	Immigrant history	n/a		n/a		n/a	n/a	n/a	n/a	n/a
	B 05 0000 11 00 111	existing heritage buildings should be protected from			,		,	,	,		
	178 Dec 05 2020 11:26 AM	demolishshion	n/a	n/a	n/a	n/a	n/a	n/a	n/a	n/a	n/a

Respondents	Response Date	1.	Tags	2.	Tags2	3.	Tags3	4.	Tags4	5.	Tags5
		History of immigrant living in		Architectural styles (retail		Danforth was not easily connected to TO before the viaduct was built. How it developed because of		In recent times, the area celebrated as GreekTown has become a destination for tourists and Torontonians. Greek Town is the character of the place. If development genericizes the inherent character, the attraction		Clever future planning for this important part of Toronto will set an example for success in other parts of TO (ie:	
4	79 Dec 05 2020 10:48 AM	east TO	n/a	next to residential)	n/a	that and who lived there.	n/a	will die.	n/a	Bloor St W.)	n/a
A	80 Dec 05 2020 10:26 AM	greek identity	n/a	small scale retail especially grocery	n/a	n/a	n/a	n/a	n/a	n/a	n/a
			n/a	n/a	n/a	n/a	n/a	n/a	n/a	n/a	n/a
		this was always greektown, focus on the history of that		keep small shops, you can go to brampton for		small independent stores are what keeps this area					
4	<b>82</b> Dec 05 2020 09:51 AM		n/a	big box stores	n/a	cool	n/a	n/a	n/a	n/a	n/a
4	83 Dec 05 2020 09:07 AM	All the immigrant groups , not only the Greeks, though	n/a	n/a	n/a	n/a	n/a	n/a	n/a	n/a	n/a
		I don't know anything about the history, but again,		Educate people on the racism that takes place in our streets and how to							
	<b>84</b> Dec 05 2020 08:32 AM		n/a	beat address it	n/a	n/a	n/a	n/a	n/a	n/a	n/a
	B86 Dec 05 2020 07:48 AM	The former print shop at 59 Cambridge was created to oppose the military junta takeover in Greece in 1964. Il believe the former Prime Mlinter of Greece Georgios Papandreou may have asked	n/a	n/a	n/a	n/a	n/a	n/a	n/a	n/a n/a	n/a
	DCC 00 2020 07.40 AW	Successive waves of	11/4	11/C	11/a	11/C	11/a	II/Q	II/a	11/4	II/a
4	<b>87</b> Dec 05 2020 07:05 AM		n/a	Playter estates	n/a	n/a	n/a	n/a	n/a	n/a	n/a
	88 Dec 05 2020 12:29 AM		n/a	n/a	n/a	n/a	n/a	n/a	n/a	n/a	n/a
	89 Dec 05 2020 12:23 AM		n/a	Bike lanes not needed or safe.	n/a	n/a	n/a	n/a	n/a	n/a	n/a
	00 Dec 05 2020 42:49 AM	Where the old movie/vaudevill houses and arts/music establishments	2/0	Where various ethnic groups used to be centred. Any indigenous history/settlements/pathw		Buildings of architectural interest, and/or designed	n/a	Buildings of historic interest, including the first	n/o	2/2	2/0
	90 Dec 05 2020 12:18 AM 91 Dec 05 2020 12:08 AM		n/a n/a	ays. n/a	n/a n/a	by respected architects.	n/a n/a	buildings of early settlers.	n/a n/a	n/a n/a	n/a n/a
	92 Dec 04 2020 12:06 AM	,	n/a n/a	Horses	n/a	Horses	n/a	Horses	n/a	Horses	n/a
		Greek Heritage points priority		n/a	n/a	n/a	n/a	n/a	n/a	n/a	n/a
	94 Dec 04 2020 11:33 PM	-	n/a	Subway	n/a	Stores	n/a	n/a	n/a	n/a	n/a
4	DEC 04 2020 10.30 FIVE	Dullulings	11/a	Cubway	11/4	Otoles	11/a	I I/ G	11/4	II/a	11/4

Respondents	s Response Date	1.	Tags	2.	Tags2	3.	Tags3	4.	Tags4	5.	Tags5
		More emphasis on Little									
4	<b>195</b> Dec 04 2020 10:23 PM	Ethiopia	n/a	n/a	n/a	n/a	n/a	n/a	n/a	n/a	n/a
				Venues incl Danforth		Origin of TPA as way to					
		Greek, South Asian and		Music Hall, Apollo/Roxy,		use land after subway		Churches and the			
4	<b>196</b> Dec 04 2020 10:19 PM	Sicilian immigration waves.	n/a	Linsmore Tavern etc	n/a	construction.	n/a	Mosque	n/a	n/a	n/a
4	<b>197</b> Dec 04 2020 10:16 PM	Landmarks of old	n/a	Citizen history	n/a	n/a	n/a	n/a	n/a	n/a	n/a
		History of immigrant									
		communities (Greek,		History of small		Construction of the				Lives and occupations of	
4	<b>198</b> Dec 04 2020 10:10 PM	Ethiopian, Italian)	n/a	businesses in the area	n/a	Danforth Bridge	n/a	Broadview Jail	n/a	average people in the area	n/a
								built heritage &			
		building of Bloor Viaduct as		social/cultural makeup of		changes in nature of		importance of			
4	<b>199</b> Dec 04 2020 09:39 PM	development catalyst	n/a	population (then & now)	n/a	businesses along street	n/a	preservation	n/a	n/a	n/a
	Dec 04 2020 09:34 PM	History	n/a	Photos	n/a	n/a	n/a	n/a	n/a	n/a	n/a
		How immigration has		How did the street look							
ŧ	<b>501</b> Dec 04 2020 09:23 PM	changed Danforth	n/a	throughout history	n/a	n/a	n/a	n/a	n/a	n/a	n/a
		Outdoor public images of									
		Danforth history in key									
		places, for all to see (much									
		like a mural, but an image of									
Ę	Dec 04 2020 08:59 PM	a photo)	n/a	n/a	n/a	n/a	n/a	n/a	n/a	n/a	n/a
				the immigrant		The history of the oldest					
Ę	Dec 04 2020 08:35 PM	The story behind the name	n/a	communities	n/a	and active businesses	n/a	n/a	n/a	n/a	n/a
		History of cultural movement									
	Dec 04 2020 08:35 PM		n/a	n/a	n/a	n/a	n/a	n/a	n/a	n/a	n/a
Ę	Dec 04 2020 08:34 PM	<u> </u>	n/a	Indigenous	n/a	Indigenous	n/a	n/a	n/a	n/a	n/a
		I don't know enough about									
		the history of the area to say		n/a	n/a	n/a	n/a	n/a	n/a	n/a	n/a
Ę	Dec 04 2020 07:41 PM	small businessess	n/a	a variety of cultures	n/a	Greek heritage	n/a	low rise buildings	n/a	n/a	n/a
				Gough" who was "		A history of the groups of					
Ę	Dec 04 2020 07:14 PM	•	n/a	Carlaw"?	n/a	new comets Irish, on up.	n/a	n/a	n/a	n/a	n/a
_		late 19th/early 20th century	,	_		,			,	,	<b>.</b> .
	Dec 04 2020 07:09 PM	residents/ businesses	n/a	n/a	n/a	n/a	n/a	n/a	n/a	n/a	n/a
				the contribution of the							
_	D 04 0000 07 00 D14	any buildings of historical	,	Danforth to the city's	,	evolution of the Danforth			,		,
	Dec 04 2020 07:02 PM	significance	n/a	development	n/a	over time	n/a	n/a	n/a	n/a	n/a
_	144 D 04 0000 07:04 DNA	The Course of Torontial and		The restaurant	1-	the small mom and pop	1	! -	1	1-	/ -
	Dec 04 2020 07:01 PM		n/a	destination zone	n/a	shops	n/a	n/a	n/a	n/a	n/a
	Dec 04 2020 07:00 PM	Greektown	n/a	n/a	n/a	n/a	n/a	n/a	n/a	n/a	n/a
	740 D 04 0000 00:50 DM			final la sul sus!	1-	first shopkeepers &	1	IE:	1-	1 -	/ -
•	Dec 04 2020 06:56 PM	multi-cultural roots	n/a	first 'settlers'	n/a	businesses	n/a	any 'firsts'	n/a	n/a	n/a
	44 Dec 04 2020 06:42 DM	Who some have and why?	2/2	What has changed in the	m/a	2/2	n/a	2/2	2/2	7/0	2/2
	Dec 04 2020 06:42 PM	,	n/a	past 30 years	n/a	n/a	n/a	n/a	n/a	n/a	n/a
	15 Doc 04 2020 06:24 DM	Original First Nations	n/o	Original Settlers	n/o	n/a	n/o	n/a	n/o	n/a	n/o
	515 Dec 04 2020 06:31 PM	•	n/a	Perpsective Parks	n/a	n/a	n/a	n/a	n/a	n/a	n/a
	<b>516</b> Dec 04 2020 06:26 PM		n/a		n/a	Walking paths	n/a	Small store retail	n/a	Aged individuals	n/a
	Dec 04 2020 06:19 PM		n/a	Bare naked ladies song	n/a	Rob Ford incident	n/a	n/a	n/a	n/a	n/a
	Dec 04 2020 06:14 PM	misiory or buildings	n/a	History of parks	n/a	n/a	n/a	n/a	n/a	n/a	n/a

Respo	ondents Response Date	1.	Tags	2.	Tags2	3.	Tags3	4.	Tags4	5.	Tags5
		The classic old Toronto look									
	<b>519</b> Dec 04 2020 03:00 PM	should always be maintained	n/a	n/a	n/a	n/a	n/a	n/a	n/a	n/a	n/a
	<b>520</b> Dog 04 2020 04:07 DM	The earliest history of the area (e.g. indigenous history, use as farmland, early	nlo	The phases of change it has gone through in little more than a century (e.g. subsequent waves of immigration changing the	n/a	The history of buildings in the area (e.g. previous uses of commercial buildings, historical	nlo	n/a	2/0	nla	nla
	<b>520</b> Dec 04 2020 01:07 PM		n/a n/a	character of the area).	n/a	i , ,	n/a	n/a	n/a	n/a	n/a
	521 Dec 04 2020 01:04 PM 522 Dec 04 2020 07:56 AM	Recognition of history along the Danforth is minimal and could be enhanced	n/a	n/a Buildings over 100 years should be recognized	n/a n/a	n/a supports diversity and reflects the history of the area	n/a n/a	n/a n/a	n/a n/a	n/a n/a	n/a n/a
		Do not remove any existing									,
	523 Dec 04 2020 12:09 AM 524 Dec 03 2020 10:50 PM	Original or earlier businesses and the families who owned them, that are located in	n/a n/a	n/a  Development of the surrounding neighbourhoods	n/a n/a	n/a it home over time (indigenous, Greek, ethiopian, the specific cultural group who began the mosque etc)	n/a n/a	n/a n/a	n/a n/a	n/a n/a	n/a n/a
	<b>524</b> Dec 03 2020 10.50 PW	Preserve its European	II/a	Preserve the churches as	II/a	the mosque etc)	II/a	II/a	II/a	II/a	II/a
	<b>525</b> Dec 03 2020 10:41 PM	heritage - Irish, Italian and	n/a	they are and the CIBC at Broadview and Danforth.	n/a	n/a	n/a	n/a	n/a	n/a	n/a
						Building and conception of bloor viaduct with space for subway before there					
	<b>526</b> Dec 03 2020 10:19 PM	Greek immigration	n/a	Farming history	n/a	were subways.	n/a	n/a	n/a	n/a	n/a
	<b>527</b> Dec 03 2020 09:37 PM		n/a	n/a	n/a	n/a	n/a	n/a	n/a	n/a	n/a
	<b>528</b> Dec 03 2020 09:10 PM	settlement of the area	n/a	key buildings - repurpose	n/a	n/a	n/a	n/a	n/a	n/a	n/a
	<b>529</b> Dec 03 2020 08:32 PM	Danforth music hall	n/a	n/a	n/a	n/a	n/a	n/a	n/a	n/a	n/a
	<b>530</b> Dec 03 2020 06:39 PM	The history of adjacent glebe lands.	n/a	The historic impact of the viaduct but minimal emphasis.	n/a	n/a	n/a	n/a	n/a	n/a	n/a
	<b>531</b> Dec 03 2020 06:06 PM	Changed the name of the Danny back to the Danforth and have some respect.	n/a	n/a	n/a	n/a	n/a	n/a	n/a	n/a	n/a
	<b>532</b> Dec 03 2020 05:51 PM	I don't know enough about the history but would love to know more before it's destroyed.	n/a	n/a	n/a	n/a	n/a	n/a	n/a	n/a	n/a
	<b>533</b> Dec 03 2020 05:36 PM	If a heritage study is engaged, stop the criminal delivers from swinging the wrecking ball until a conclusion.	n/a	Maintain facades.	n/a	n/a	n/a	n/a	n/a	n/a	n/a
	<b>534</b> Dec 03 2020 05:09 PM		n/a	Restaurants	n/a		n/a	Residential Area	n/a	East York History	n/a

Responden	ts Response Date	1.	Tags	2.	Tags2	3.	Tags3	4.	Tags4	5.	Tags5
		can't think at the moment but									
		sure there are some. I									
		LOVE the idea of historical									
	<b>535</b> Dec 03 2020 05:04 PM	buildings.	n/a	n/a	n/a	n/a	n/a	n/a	n/a	n/a	n/a
	<b>536</b> Dec 03 2020 01:06 PM	History of Danforth streetcars	n/a	n/a	n/a	n/a	n/a	n/a	n/a	n/a	n/a
	<b>537</b> Dec 03 2020 12:48 PM	Ethnic contribution	n/a	Architecture	n/a	n/a	n/a	n/a	n/a	n/a	n/a
		The subway. Cars are less necessary here, we have the		Festivals like Taste of the		The Danforth has always been a welcoming community for immigrants (Greektown, Danforth Mosaic) and affordable housing is a very					
	<b>538</b> Dec 03 2020 10:22 AM	•	n/a	Danforth	n/a		n/a	n/a	n/a	n/a	n/a
		Danforth is rooted in Greek heritage and that is slowly	.,,		.,,		.,,		.,,		
	<b>539</b> Dec 03 2020 10:17 AM	_	n/a	n/a	n/a	n/a	n/a	n/a	n/a	n/a	n/a
	<b>540</b> Dec 03 2020 10:15 AM	Indigenous history	n/a	Black history	n/a	Working class history	n/a	n/a	n/a	n/a	n/a
		Maintain it's original buildings		Protect their Greek		, , ,					
	<b>541</b> Dec 03 2020 12:10 AM	if possible.	n/a	heritage.	n/a	n/a	n/a	n/a	n/a	n/a	n/a
				Help us to remember the		Maintain our unique street					
	<b>542</b> Dec 02 2020 09:42 PM	Keep it local	n/a	vibrancy of the past	n/a	scape	n/a	n/a	n/a	n/a	n/a
	<b>543</b> Dec 02 2020 06:46 PM	immigration history	n/a	architecture	n/a	culinary	n/a	n/a	n/a	n/a	n/a
		The people who have lived there for more than thirty		The people who have lived there for more than		The people who have lived there for more than					
	<b>544</b> Dec 02 2020 03:35 PM	years.	n/a	twenty years.	n/a	ten years.	n/a	n/a	n/a	n/a	n/a
	<b>545</b> Dec 02 2020 01:07 PM	Former industrial character	n/a	Bridge	n/a	n/a	n/a	n/a	n/a	n/a	n/a
	<b>546</b> Dec 02 2020 12:49 PM	Its scale should scale with its population, e.g. heritage form for a city of 200,000 should today be scaled to our current 3,000,000 residents, and with an eye to where Toronto will be in a century, as this heritage has impacted us today with its reach at least that long.	n/a	Diversity of people, which can only be solved by increasing access, reducing barriers and inequality, all of which comes from density.	n/a	n/a	n/a	n/a	n/a	n/a	n/a
	<b>547</b> Dec 02 2020 11:36 AM	Age	n/a	Hertage	n/a	Usage	n/a	n/a	n/a	n/a	n/a
	<b>548</b> Dec 02 2020 11:04 AM	Greek ethnic heritage history	n/a	n/a	n/a	n/a	n/a	n/a	n/a	n/a	n/a
	<b>549</b> Dec 02 2020 11:03 AM	· •	n/a	Industrial history (train yards, grain elevator, manufacturing, etc)	n/a	n/a	n/a	n/a	n/a	n/a	n/a
	FF0 D 00 0000 10 00 111	Fruit and veg vendors. They		Dia annia in t	/ -	Danfanda M. 1. 11. II		/ -			/ -
	<b>550</b> Dec 02 2020 10:22 AM	made the street.	n/a	Bloor viaduct.  Bank buildings at the NE and SE corner of	n/a	Danforth Music Hall.	n/a	n/a	n/a	n/a	n/a
	<b>551</b> Dec 02 2020 08:56 AM	Danforth Music Hall	n/a		n/a	n/a	n/a	n/a	n/a	n/a	n/a

Responde	nts Response Date	1.	Tags	2.	Tags2	3.	Tags3	4.	Tags4	5.	Tags5
	<b>552</b> Dec 02 2020 06:17 AM	Mixed backgrounds	n/a	n/a	n/a	n/a	n/a	n/a	n/a	n/a	n/a
	<b>553</b> Dec 02 2020 06:00 AM	_	n/a	n/a	n/a	n/a	n/a	n/a	n/a	n/a	n/a
		First Nations history of the						POC contribution to			
	<b>554</b> Dec 01 2020 11:06 PM	,	n/a	History of settlement	n/a	Lens on immigration	n/a	neighbourhood	n/a	n/a	n/a
	<b>555</b> Dec 01 2020 11:05 PM	Maintain the existing storefront size as much as possible	n/a	two storey spaces where there is new infill construction - instead encourage smaller retail spaces	n/a	don't prevent all modernization - there should be a mix of old and know	n/a	n/a	n/a	n/a	n/a
		Flows of different immigrant		·							
	<b>556</b> Dec 01 2020 10:29 PM	communities into the	n/a	Impacts of communities on architecture	n/a	n/a	n/a	n/a	n/a	n/a	n/a
	<b>557</b> Dec 01 2020 10:08 PM	•	n/a	Eastminister United Church	n/a	Danforth Music Hall	n/a	All heritage corner banks and corner of Broadview and Danforth	n/a	Saint Barnaby's Church	n/a
	<b>558</b> Dec 01 2020 09:45 PM	Consult with Riverdale	n/a	n/a	n/a	n/a	n/a	n/a	n/a	n/a	n/a
	<b>336</b> Dec 01 2020 09.43 FW	Unsure as I'm not familiar with any heritage elements	II/a	II/a	II/a	II/a	II/a	IIIa	П/а	II/a	II/a
	<b>559</b> Dec 01 2020 09:33 PM		n/a	n/a	n/a	n/a	n/a	n/a	n/a	n/a	n/a
		Land Grants that brought									
	<b>560</b> Dec 01 2020 09:17 PM	settlers to the area	n/a	n/a	n/a	n/a	n/a	n/a	n/a	n/a	n/a
	<b>561</b> Dec 01 2020 09:12 PM	past uses	n/a	demographic changes	n/a	n/a	n/a	n/a	n/a	n/a	n/a
		How did it previously look		work here? including		What significant events					
	<b>562</b> Dec 01 2020 09:10 PM	and be used?	n/a	ethnicities	n/a	happened here	n/a	How did the area evolve?	n/a	n/a	n/a
	<b>563</b> Dec 01 2020 08:39 PM	density	n/a	tradition	n/a	simplicity	n/a	n/a	n/a	n/a	n/a
	<b>564</b> Dec 01 2020 08:30 PM	The rail history Playter Area and it's impact	n/a	The Indigenous history of the area	n/a	The importance of the ravines and water way systems close to Danforth	n/a	The preservation and restoration of whatever buildings still exists along Danforth Ave	n/a	Knowledge of indigenous trees, plants of the area	n/a
		on the development of									
	<b>565</b> Dec 01 2020 08:20 PM	·	n/a	n/a	n/a	n/a	n/a	n/a	n/a	n/a	n/a
	<b>566</b> Dec 01 2020 07:38 PM	Former major streetcar route with many intersecting, not well known	n/a	n/a	n/a	n/a	n/a	n/a	n/a	n/a	n/a
	<b>567</b> Dec 01 2020 07:23 PM	Danforth Music Hall	n/a	n/a	n/a	n/a	n/a	n/a	n/a	n/a	n/a
	<b>568</b> Dec 01 2020 06:36 PM		n/a	The grand corner buildings, Royal bank and the building at Broadview.		The open fruit stands at Logan.	n/a	The various ethnic groups that have lived here. Not just Greektown.	n/a	n/a	n/a
	<b>569</b> Dec 01 2020 06:24 PM		n/a	Allow developers to build more housing, don't give any more buildings heritage designations	n/a	Allow developers to build more housing, don't give any more buildings heritage designations	n/a	Allow developers to build more housing, don't give any more buildings heritage designations	n/a	Allow developers to build more housing, don't give any more buildings heritage designations	n/a
		ethnic origins of merchants		small shops specializing							
	<b>570</b> Dec 01 2020 05:29 PM		n/a	in their wares	n/a	n/a	n/a	n/a	n/a	n/a	n/a
	<b>571</b> Dec 01 2020 04:47 PM	Pape Danforth Library	n/a	n/a	n/a	n/a	n/a	n/a	n/a	n/a	n/a

## Danforth Study - Community Meeting 3 Survey

Respondents	Response Date	1.	Tags	2.	Tags2	3.	Tags3	4.	Tags4	5.	Tags5
						be fully compensated by					
						the City which may					
						include property tax					
						reductions and the					
		Comment- I am very		The choice should have		preservation work needed					
		concerned that Hertiage will		strong merit as individual		upon renewal or					
		be used as a NIMBY for		buildings, and maybe one		redevelopment should be					
5	<b>72</b> Dec 01 2020 04:25 PM	change on the Danforth.	n/a	block also has merit block		at City Cost.	n/a	n/a	n/a	n/a	n/a





## Q 49. What buildings, areas or features of the area should be conserved given their importance to the Danforth's history?

(The Heritage Study will be completed from Broadview Avenue to Coxwell Avenue.)

Answered 581 Skipped 1946

Answer Choices	Responses %	Responses #
1.	100.00%	581
2.	61.79%	359
3.	39.93%	232
4.	23.24%	135
5.	12.74%	74

Responde	ents Response Date	1.	Tags	2.	Tags2	3.	Tags3	4.	Tags4	5.	Tags5
	<b>1</b> Jan 24 2021 12:55 PM	Danforth Music Hall	n/a	n/a	n/a	n/a	n/a	n/a	n/a	n/a	n/a
	<b>2</b> Jan 24 2021 11:51 AM	green spaces	n/a	n/a	n/a	n/a	n/a	n/a	n/a	n/a	n/a
	<b>3</b> Jan 23 2021 11:38 PM	Old Allenby Theatre	n/a	Alexander the Great Parquette	n/a	Danforth Music Hall	n/a	n/a	n/a	n/a	n/a
	<b>4</b> Jan 23 2021 02:06 PM	The historical buildings on the street corners	n/a	Danforth Music Hall	n/a	Churches	n/a	n/a	n/a	n/a	n/a
	<b>5</b> Jan 22 2021 06:23 PM	Danforth music hall	n/a	n/a	n/a	n/a	n/a	n/a	n/a	n/a	n/a
	<b>6</b> Jan 22 2021 05:06 PM	I love the greek and Italian influences along this stretch	n/a	I love the Mosque	n/a	Some of the churches might be repurposed	n/a	n/a	n/a	n/a	n/a
	<b>7</b> Jan 22 2021 01:10 PM	?	n/a	n/a	n/a	n/a	n/a	n/a	n/a	n/a	n/a
	<b>8</b> Jan 22 2021 11:11 AM	All Religious or Faith related structures	n/a	All races should be reflected in the heritage	n/a	More rich Libraries	n/a	Having something for All age groups	n/a	High Safety for public, advance future technologies and local income generating activities	n/a
		I don't think any one building is essential. Preserving the little green space we have		That said, things like the Danforth Music Hall (which is probably going to go out of business from covid lockdowns) should be preserved as one of the few live music venues left in the city,							
	<b>9</b> Jan 22 2021 10:50 AM	left, is essential.	n/a	and a historical no less	n/a	n/a	n/a	n/a	n/a	n/a	n/a
								Riverdale			
	<b>10</b> Jan 22 2021 07:01 AM	Playter building	n/a	Riverdale Park	n/a	Old Don Jail	n/a	library	n/a	n/a	n/a
				Houses turned into green grocers (Kensington Market style) like on NW corner of Danforth &				Holy Name			
	<b>11</b> Jan 22 2021 01:10 AM	Danforth Music Hall	n/a	Logan.	n/a	The Viaduct	n/a	Church	n/a	mosques	n/a
	<b>12</b> Jan 21 2021 09:35 PM	Architecture of the buildings	n/a	special lighting along the streets	n/a	calmness after you leave the danforth for one of the side streets	n/a	the important of elementary school age kids having a place to play (eg. parks) and grow (eg. kids services close to Danforth) in the city	n/a	n/a	n/a
	21 2321 33133 1111	The little building at the SW		The Playter building at		buildings with unique		,			
		corner of Broadview &		SE corner of Broadview		brickwork (often on					
	<b>13</b> Jan 21 2021 05:22 PM	Danforth h	n/a	& Danforth	n/a	2nd storeys)	n/a	n/a	n/a	n/a	n/a

Respondents Response Date	1.	Tags	2.	Tags2	3.	Tags3	4.	Tags4	5.	Tags5
			beautiful but perhaps							
<b>14</b> Jan 21 2021 04:54 PM	per above	n/a	dilapidated, that could be restored/repurposed	n/a	n/a	n/a	n/a	n/a	n/a	n/a
14 Jan 21 2021 04.54 FW	per above	II/a	restored/repurposed	II/a	II/a	II/a	Again, YOU	11/a	II/a	II/a
							should know			
							the heritage			
<b>15</b> Jan 20 2021 05:17 PM	My gosh, there are so many!	n/a	All the churches.	n/a	All brick buildings.	n/a	and maintain it!	n/a	n/a	n/a
<b>16</b> Jan 20 2021 04:33 PM	Danforth Music Hall	n/a	Allens/Dora Keogh	n/a	The Only Café	n/a	Carrot Common	n/a	Churches	n/a
10 Gail 20 2021 6 1.00 1 W	Barrer at Masie Flair	TI/ G	Retail frontages, bay	TI/ CI	The Only Guid	TI/G	Carrot Common	TI/ G	Official	TI/ CI
			width, floor height, vision		Residential and/or		Open spaces		Wide sidewalks and	
	All churches and other		glass and pedestrian and		office uses above		and through-		continuous street tree	
<b>17</b> Jan 20 2021 03:31 PM	places of worship.	n/a	loading access.	n/a		n/a	block access.	n/a	planting.	n/a
18 Jan 20 2021 03:28 PM	Buried ravines	n/a	n/a	n/a		n/a	n/a	n/a	n/a	n/a
<b>19</b> Jan 20 2021 03:27 PM	as above	n/a	n/a	n/a	n/a	n/a	n/a	n/a	n/a	n/a
					TTC Danforth		Large blocks of older store			
<b>20</b> Jan 20 2021 02:17 PM	Allenby Theater	n/a	Danforth Music Hall	n/a	Carhouse and Garage	n/a	fronts	n/a	CALC	n/a
20 0011 20 2021 02.17 1 101	Alleriby Triedeci	11/G	Damortii Wasio Haii	II/ G	Carriouse and Carage	11/4	Bus Terminal	TI/G	Playter Society	11/G
<b>21</b> Jan 20 2021 01:43 PM	Allen's	n/a	Danforth Music Hall	n/a	Allenby Theatre	n/a	at Coxwell	n/a	Building at Broadview	n/a
<b>22</b> Jan 20 2021 12:18 PM	historic buildings	n/a	n/a	n/a	· · · · · · · · · · · · · · · · · · ·	n/a	n/a	n/a	n/a	n/a
	i don't know the history I									
	would like to know it ive lived									
23 Jan 20 2021 11:52 AM	her for 25 years	n/a	n/a	n/a	n/a	n/a	n/a	n/a	n/a	n/a
							Alexandria			
					old facades such as		Parkette and the buildings at			
<b>24</b> Jan 20 2021 11:18 AM	the church/mosque spires	n/a	Danforth music hall	n/a	the Greenwood esso	n/a	Logan	n/a	n/a	n/a
24 Gail 20 2021 11:10 / Wi	and charcinined que opines	TI/ G	Barriorar madio nan	TI/ CI	and Groonwood Good	11/4	do not	TI/ CI	TI/A	TI/ CI
							demolish			
	old storefronts/architecture		churches should stay				historic			
<b>25</b> Jan 19 2021 10:48 PM	should stay	n/a	and be preserved	n/a	parkettes should stay	n/a	buildings	n/a	n/a	n/a
									Tim Hortons/Gas	
									Station on	
									Greenwood (turn it into an arts	
<b>26</b> Jan 19 2021 10:44 PM	Madinah Masjid	n/a	Alexander Parkette	n/a	Eastminister Church	n/a	Monarch Park	n/a	performance centre)	n/a
20 Sail 10 2021 10.77 1 W	danian maojid	1,, 4	, sometime i directio	11,13	How horses were	. ,, u	Monaron Lank	1114	portormanoo oontio)	11, 4
	Entertainment buidlings like				used and housed		Significant			
<b>27</b> Jan 19 2021 09:47 PM	the Music Hall and bars	n/a	First businesses	n/a	along the street	n/a	churces	n/a	Alexander Place	n/a
<b>28</b> Jan 19 2021 08:46 PM	Live music venue	n/a	n/a	n/a	n/a	n/a	n/a	n/a	n/a	n/a
			Flag where							
	All former cinemas with any		creeks/ravines							
	architectural merit. Flag		historically crossed the							
<b>29</b> Jan 19 2021 06:02 PM	Odeon Danforth, now a gym, just west of Pape, south side	n/a	Danforth (see Lost Rivers website)	n/a	n/a	n/a	n/a	n/a	n/a	n/a
0411 19 2021 00.02 FW	Just west of Fape, south side	11/4	TAVOIS WODSILE)	11/4	11/U	11/4	11/4	11/4	11/4	11/4

Respondents   Response Date	1.	Tags	2.	Tags2	3.	Tags3	4.	Tags4	5.	Tags5
	TD bank at Logan and Danforth, that build has been		Some of the longest running businesses, like Square boys and Billiards Academy should be recognized as long		The many religious buildings surrounding this area have been pillars in their					
<b>30</b> Jan 19 2021 03:08 PM	here longer the most.	n/a	time stalwarts.	n/a	communities.	n/a	n/a	n/a	n/a	n/a
	Gas Station / Tim Hortons at Greenwood that was a									
<b>31</b> Jan 19 2021 10:10 AM	theatre	n/a	n/a	n/a	n/a	n/a	n/a	n/a	n/a	n/a
<b>32</b> Jan 19 2021 09:13 AM	danforth music hall	n/a	n/a	n/a	n/a	n/a	n/a	n/a	n/a	n/a
33 Jan 18 2021 01:51 PM	Holy Name	n/a	n/a	n/a	n/a	n/a	n/a	n/a	n/a	n/a
<b>34</b> Jan 18 2021 11:12 AM	Alexandre the Great Park	n/a	n/a	n/a	n/a	n/a	n/a	n/a	n/a	n/a
<b>35</b> Jan 17 2021 11:50 PM	Too man to list: 55 Danforth, TTC & medical buildings at Coxwell, Trull building at 1111 Danforth, RBC at Pape, all old churches	n/a	As many of the lovely 2/3 storey shops/apts as possible	n/a	More integrity when saving (Roxy theatre as a gas station/variety store isn't the best)	n/a	All historical rentals like 1160 Danforth	n/a	Danforth Music Hall	n/a
			fruit stores with sidewalk							
<b>36</b> Jan 17 2021 04:02 PM	viaduct	n/a	displays	n/a	historic bank buildings	n/a	n/a	n/a	n/a	n/a
<b>37</b> Jan 17 2021 12:20 AM	Theatre at Greenwood & Danforth that is now a Tim Horton's. [How sad].	n/a	n/a	n/a	n/a	n/a	n/a	n/a	n/a	n/a
							lavatory, roxy			
38 Jan 16 2021 08:07 PM	banks, churches,	n/a	viaduct	n/a	fruit stores,	n/a	theatre,	n/a	original buildings	n/a
	all heritage buildings should									
<b>39</b> Jan 16 2021 05:53 PM	be preserved	n/a	n/a	n/a	n/a	n/a	n/a	n/a	n/a	n/a
<b>40</b> Jan 16 2021 03:47 PM	Classic banks	n/a	Former movie theatres	n/a	n/a	n/a	n/a	n/a	n/a	n/a
<b>41</b> Jan 16 2021 02:01 PM	buildings deemd historical	n/a	having placards outside historical sites as to what this building use in the past	n/a	walking tours giving historical reference to the developement of the area	n/a	n/a	n/a	n/a	n/a
<b>42</b> Jan 16 2021 01:44 PM	Greenwood avenue	n/a	n/a	n/a	n/a	n/a	n/a	n/a	n/a	n/a
<b>43</b> Jan 16 2021 12:17 PM	Danforth Music Hall	n/a	n/a	n/a	n/a	n/a	n/a	n/a	n/a	n/a
<b>44</b> Jan 15 2021 07:10 PM	Greektown	n/a	Ethiopian businesses	n/a	n/a	n/a	n/a	n/a	n/a	n/a
<b>45</b> Jan 15 2021 06:46 PM	It's Greek Heritage	n/a	The Barns at Danforth & Coxwell	n/a	The music hall	n/a	n/a	n/a	n/a	n/a
<b>46</b> Jan 15 2021 02:37 PM	Intersection of Danforth / Logan	n/a	n/a	n/a	n/a	n/a	n/a	n/a	n/a	n/a

Respondents	Response Date	1.	Tags	2.	Tags2	3.	Tags3	4.	Tags4	5.	Tags5
		Honestly, the entire groundfloor store/upstairs apartment should be preserved. Even if the									
		building does not have any particular importance, the volume of these buildings defines the street. Bringing									
47	Jan 15 2021 12:19 PM	out their historical nature would be awesome.	n/a	n/a	n/a	n/a	n/a	n/a	n/a	n/a	n/a
48	Jan 15 2021 08:37 AM	All of it. I'm not sure what buildings you intend to remove?	n/a	n/a	n/a	n/a	n/a	n/a	n/a	n/a	n/a
	Jan 15 2021 07:05 AM	Danforth music Hall	n/a	Older unique looking buildings	n/a	Logan Avenue and Danforth	n/a	n/a	n/a	n/a	n/a
50	Jan 14 2021 09:24 PM	Maintain places of worship	n/a	Keep Danforth Music Hall	n/a	n/a	n/a	n/a	n/a	n/a	n/a
51	Jan 14 2021 06:01 PM	Buildings of high quality only.	n/a	n/a	n/a	n/a	n/a	n/a	n/a	n/a	n/a
52	Jan 14 2021 05:17 PM	corner buildings w interesting architectural features	n/a	n/a	n/a	n/a	n/a	n/a	n/a	n/a	n/a
	Jan 14 2021 03:55 PM	The beautiful ones	n/a	n/a	n/a	n/a	n/a	n/a	n/a	n/a	n/a
54 .	Jan 13 2021 10:00 PM	Danforth music hall	n/a	Buildings with unique architectural details	n/a	Low rise development street. High rises should be setback at street level/first 3 stories.	n/a	n/a	n/a	n/a	n/a
55	Jan 13 2021 01:15 PM	Any of the churches (although I'm not religious!)	n/a	As many of the 3-4 storey brick buildings as possible.	n/a	n/a	n/a	n/a	n/a	n/a	n/a
56	Jan 13 2021 10:23 AM	Theatres	n/a	n/a	n/a	n/a	n/a	n/a	n/a	n/a	n/a
57	Jan 13 2021 08:49 AM	Royal Bank building at Pape and Danforth	n/a	Eastminster United Church	n/a	Danforth Music Hall	n/a	n/a	n/a	n/a	n/a
58	Jan 12 2021 11:21 PM	The Danforth Music Hall	n/a	CIBC Building on Broadview	n/a	Church on Danforth/Jackman	n/a	Water Fountain & parkette on Danforth/Logan	n/a	Allenby	n/a
59	Jan 12 2021 07:53 PM	RBC bank	n/a	n/a	n/a	n/a	n/a	n/a	n/a	n/a	n/a
	Jan 12 2021 05:54 PM	The Playter Society Building	n/a	Danforth Music Hall	n/a	Some of the bank buildings eg. at Broadview, at Pape	n/a	Alexander the Great Park, an homage to the Greeks of Toronto	n/a	Perhaps some of the churches - Holy Name for example	n/a
61	Jan 12 2021 05:41 PM	The Music Hall	n/a	Churches like Eastminster, St Barnabas, Holy Name,	n/a	Some of the older bank buildings (RBC at corner of Pape)	n/a	Madinah Masjid	n/a	n/a	n/a

Respondents	Response Date	1.	Tags	2.	Tags2	3.	Tags3	4.	Tags4	5.	Tags5
63	<b>2</b> Jan 12 2021 04:42 PM	small scale and width up tp 3 storey old world character, but allow higher new developments higher above.	n/a	Some older feature brick buildings such as the old plater house building and lot	n/a	churches	n/a	n/a	n/a	n/a	n/a
6:	<b>3</b> Jan 12 2021 12:51 PM	None.	n/a	There is nothing of architectural interest left	n/a	n/a	n/a	n/a	n/a	n/a	n/a
64	<b>4</b> Jan 12 2021 12:05 PM	Alot of the older churches have beautiful glass and woodwork.	n/a	Theatres and cinemas	n/a	Some of the drinking establishments/tavern s are colourful.	n/a	n/a	n/a	n/a	n/a
6	<b>5</b> Jan 12 2021 11:24 AM	Anything old in decent shape	n/a	Broadview to Pape stretch	n/a	Church buildings if they are still used for community purposes	n/a	Schools	n/a	n/a	n/a
68	6 Jan 12 2021 10:03 AM 7 Jan 11 2021 11:40 PM 8 Jan 11 2021 10:27 PM 9 Jan 11 2021 10:24 PM	I don't know enough about the history to comment. I will leave this to the pros who do. Withrow park music hall Parks	n/a n/a n/a n/a	n/a n/a n/a n/a	n/a n/a n/a n/a	n/a n/a n/a n/a	n/a n/a n/a n/a	n/a n/a n/a n/a	n/a n/a n/a n/a	n/a n/a n/a n/a	n/a n/a n/a n/a
	Jan 11 2021 10:02 PM	The old bank buildings	n/a	Many churches	n/a	some original store fronts given a Heritage emblem	n/a	n/a	n/a	n/a	n/a
7	<b>1</b> Jan 11 2021 09:57 PM	Public schools	n/a	Church buildings	n/a	Bank buildings	n/a	Brownstone apartment buildings	n/a	n/a	n/a
72	<b>2</b> Jan 11 2021 09:16 PM	Theatres and venues  – preserve buildings and work to conserve uses	n/a	Canted bay windows on second/upper stories	n/a	Brick facades	n/a	Decorative elements on tops of buildings	n/a	Churches/mosques/cu	ı n/a
7:	<b>3</b> Jan 11 2021 08:53 PM	Good examples shown in the presentation: 8daa-CityPlanning-2021-01-07-Danforth-Study_Community_Meeting	n/a	would be good to see some of the single/two- storey buildings incorporated into mid-rise buildings or even as allowed by as-of-right zoning	n/a	n/a	n/a	n/a	n/a	n/a	n/a
	<b>4</b> Jan 11 2021 08:46 PM	churches may be redeveloped but try to retain their facades and set back any higher additions	n/a	n/a	n/a	n/a	n/a	n/a	n/a	n/a	n/a
	5 Jan 11 2021 08:37 PM	Places of worship.	n/a	The greenspaces.	n/a	Old rows of shops and their storefronts.	n/a	Old pubs/hotels.	n/a	Public art.	n/a
70	6 Jan 11 2021 08:33 PM	Churches	n/a	Danforth Music Hall	n/a	Everything else is eyesore	n/a	n/a	n/a	n/a	n/a
7	<b>7</b> Jan 11 2021 08:25 PM	The Music Hall	n/a	n/a	n/a	n/a	n/a	n/a	n/a	n/a	n/a

Respondents	Response Date	1.	Tags	2.	Tags2	3.	Tags3	4.	Tags4	5.	Tags5
		bank at nw corner of pape									
	<b>78</b> Jan 11 2021 08:22 PM	and danforth	n/a	n/a	n/a	n/a	n/a	n/a	n/a	n/a	n/a
								no buildings			
								should be			
		no buildings should be		no buildings should be		no buildings should		legally required		no buildings should	
		legally required to be		legally required to be		be legally required to		to be		be legally required to	
	<b>79</b> Jan 11 2021 08:09 PM	conserved	n/a	conserved	n/a	be conserved	n/a	conserved	n/a	be conserved	n/a
	<b>80</b> Jan 11 2021 08:04 PM	fruit markets	n/a	facades of old buildings	n/a	n/a	n/a	n/a	n/a	n/a	n/a
	<b>81</b> Jan 11 2021 08:02 PM	Danforth Music Hall	n/a	Allen's	n/a	n/a	n/a	n/a	n/a	n/a	n/a
				Crossroads and adjacent							
	<b>82</b> Jan 11 2021 07:45 PM	Sarah's Pub	n/a	buildings	n/a	n/a	n/a	n/a	n/a	n/a	n/a
				Historic Retail		Theatres Danforth		,			
	83 Jan 11 2021 07:28 PM	Churches	n/a	Storefrontage	n/a	Music Hall	n/a	n/a	n/a	n/a	n/a
	<b>84</b> Jan 11 2021 06:46 PM	The Danforth Music Hall	n/a	St. Barnabas	n/a	n/a	n/a	n/a	n/a	n/a	n/a
		Historical cultural heritage	,		,		,	,	,		,
	85 Jan 11 2021 06:30 PM	buildings	n/a	n/a	n/a	n/a	n/a	n/a	n/a	n/a	n/a
	<b>86</b> Jan 11 2021 05:33 PM	Danforth music hall	n/a	n/a	n/a	n/a	n/a	n/a	n/a	n/a	n/a
	<b>87</b> Jan 11 2021 04:46 PM	residential/business	n/a	businesses	n/a	all of them	n/a	churches	n/a	houses	n/a
				Early twentieth century							
	20 1 44 0004 04 00 514	Small scale, Main Street	,	two and three storey	,		,	,	,		,
	88 Jan 11 2021 04:30 PM	commercial building type	n/a	buildings	n/a	n/a	n/a	n/a	n/a	n/a	n/a
				"village" or small area							
				names that are no longer		churches, earliest					
		atracta signa on sides of		used but important to		retails spaces,					
	<b>89</b> Jan 11 2021 04:20 PM	streets signs on sides of	n/o	understand history of	n/o	community meeting	n/a	n/o	n/o	n/a	n/a
	39 Jan 11 2021 04.20 PM	older buildings	n/a	area	n/a	places	п/а	n/a	n/a	n/a	п/а
	<b>90</b> Jan 11 2021 03:55 PM	churches	n/a	norke	n/o	community places for	n/a	n/a	n/a	n/a	n/a
	Jan 11 2021 03.55 PM		II/a	parks	n/a	gathering	II/a	II/a	II/a	II/a	II/a
	<b>91</b> Jan 11 2021 03:16 PM	Keep all existing green	n/a	Koon it poople friendly	n/a	n/a	n/a	n/a	n/a	n/a	n/a
	31 Jan 11 2021 03.10 PW	spaces	II/a	Keep it people friendly	II/a		II/a	II/a	II/a	II/a	II/a
	<b>92</b> Jan 11 2021 03:08 PM	All parks.	n/a	Old bank buildings.	n/a	Buildings over 100 years old.	n/a	n/a	n/a	n/a	n/a
	32 Jan 11 2021 03.06 PW	All parks.	II/a	Old bank buildings.	II/a	Shopping in small	II/a	Parkettes and	II/a	II/a	II/a
				Shopping areas like the		street side fruit		any green		Intersection corner	
	<b>93</b> Jan 11 2021 12:17 PM	All churches	n/a	carrot common	n/a	markets	n/a	spaces	n/a	buildings	n/a
	33 Jan 11 2021 12.17 1 W	All Gluiches	II/a	The historic buildings -	11/a	markots	11/a	эрассэ	11/a	buildings	11/a
		The Alexander the Great		the character they bring		The fruit stands at					
	<b>94</b> Jan 10 2021 10:13 PM	Parkette	n/a	is key	n/a	Logan	n/a	n/a	n/a	n/a	n/a
	Juli 10 2021 10.10 1 W	The heritage study needs to	TI/U	ю коу	11/4	Logan	11/4	11/4	11/4	11/4	11/4
	<b>95</b> Jan 10 2021 01:35 PM	look further East as well	n/a	n/a	n/a	n/a	n/a	n/a	n/a	n/a	n/a
	CC CALL TO 2021 O1.001 W	ISSICIATION EAST AS WON	11,4	Plan facade of new	. I, G	11/4	. I, G	11/4	11/4	11/4	11/4
				development to keep				Church in			
	<b>96</b> Jan 10 2021 01:34 PM	Talk to historians	n/a	some of the 'texture'	n/a	Danforth Music Hall	n/a	Greektown	n/a	n/a	n/a

Respon	ndents Response Date	1.	Tags	2.	Tags2	3.	Tags3	4.	Tags4	5.	Tags5
		Any building with historical									
		importance should be									
		preserved. You can always produce another glass and									
		cement building but once the									
		true old structures are gone									
	<b>97</b> Jan 10 2021 12:42 PM	that is the last of them	n/a	n/a	n/a	n/a	n/a	n/a	n/a	n/a	n/a
								TD Bank @			
								Logan /CIBC		Alexander the Great	
	<b>98</b> Jan 10 2021 12:06 PM	Danforth Music Hall	n/a	Carrot Common	n/a	Holy Name	n/a	@ Broadview	n/a	Parkette	n/a
	00 lan 40 0004 44.40 AM	banks, churches, institutional	/	-1-	-1-	- I-	-1-	- I -	/ -	n / n	/-
	<b>99</b> Jan 10 2021 11:46 AM	buildings,	n/a	n/a	n/a	n/a The Danforth was	n/a	n/a	n/a	n/a	n/a
						built by immigrants,		it depresses me to do this			
						that is part of what		because no			
						makes it unique.		one trusts that			
				ANY building with unique		Don't make it		the city will do			
		TTC owned factory/building		architectural		homogenous like		anything other			
		at Coxwell and Danforth	,	elements/built before		everywhere else in		than ruin the	,		
	100 Jan 10 2021 11:08 AM	should be preserved	n/a	1970	n/a	the city.	n/a	Danforth	n/a	n/a	n/a
	<b>101</b> Jan 10 2021 09:32 AM	Dandorth music hall	n/a	The churches	n/a	n/a	n/a	n/a	n/a	n/a	n/a
		images of what certain areas used to look like (e.g., the									
		posters in Greenwood									
	<b>102</b> Jan 10 2021 08:28 AM	station)	n/a	n/a	n/a	n/a	n/a	n/a	n/a	n/a	n/a
		,				The madina mosque					
	<b>103</b> Jan 10 2021 12:04 AM	Areas along Danforth village	n/a	Greektown and area	n/a	and area	n/a	Playter estate	n/a	n/a	n/a
				Alexander the Great							
	<b>104</b> Jan 09 2021 09:57 PM	Danforth Music Hall	n/a	Square	n/a	n/a	n/a	n/a	n/a	n/a	n/a
	405 L 00 0004 00 40 DM	all churches, and historical	,		,		,	,	,	,	,
	105 Jan 09 2021 09:19 PM	, , ,	n/a	n/a	n/a	n/a	n/a	n/a	n/a	n/a	n/a
	<b>106</b> Jan 09 2021 08:09 PM	Music hall	n/a	Churches	n/a	Carrot Common	n/a	n/a	n/a	n/a	n/a
		From Broadview to Pape - Greektoen should be									
		maintained as is low-rise and									
		mainly restaurants with									
	<b>107</b> Jan 09 2021 05:36 PM	patios in SUNLIGHT!!!	n/a	n/a	n/a	n/a	n/a	n/a	n/a	n/a	n/a
	<b>108</b> Jan 09 2021 05:00 PM	Eastminster United Church	n/a	n/a	n/a	n/a	n/a	n/a	n/a	n/a	n/a
										greektown/ muslim	
								carrot common		stores around	
	400 L 00 0004 00 44 DM	Corner bank buildings are	,	holy name is key to	,	music hall is key to	,	is key to	,	mosque are key to	
	109 Jan 09 2021 03:44 PM	key to character	n/a	character	n/a	character	n/a	character	n/a	character.	n/a
	<b>110</b> Jan 09 2021 01:49 PM	Danforth music hall	n/a	Churches along danforth	n/a	n/a	n/a	n/a	n/a	n/a	n/a
	<b>111</b> Jan 09 2021 01:10 PM	churches	n/a	government buildings	n/a	preserve older buildings	n/a	n/a	n/a	n/a	n/a
	111 Gail 60 2021 01.101 W	3.1013133	11,4	Consideration for Taste	11/4	zalidii 190	11/4	11/4	11/4	,α	TI/ CI
	<b>112</b> Jan 09 2021 01:09 PM	Any and all green spaces	n/a	of the Danforth	n/a	n/a	n/a	n/a	n/a	n/a	n/a

Respondents	Response Date	1.	Tags	2.	Tags2	3.	Tags3	4.	Tags4	5.	Tags5
		Low rise construction, no									
113	Jan 09 2021 12:35 PM	midrise	n/a	n/a	n/a	n/a	n/a	n/a	n/a	n/a	n/a
		Buildings don't matter,									
114	Jan 09 2021 11:27 AM	people do. Focus on people.	n/a	n/a	n/a	n/a	n/a	n/a	n/a	n/a	n/a
	Jan 09 2021 09:09 AM Jan 09 2021 09:06 AM	Small family owned retail tells a story. We can't preserve them forever, but memorializing it with plaques with images would be good. low buildings	n/a n/a	n/a churches	n/a n/a	n/a n/a	n/a	n/a n/a	n/a n/a	n/a n/a	n/a
			1 4 5		- 11 - 1	Any site with			., -		
117	Jan 09 2021 12:13 AM	Danforth music hall	n/a	The churches - at least as heritage sites	n/a	distinctive architectural interest	n/a	Remember Jane Jacobs	n/a	n/a	n/a
118	Jan 08 2021 11:36 PM	Development of merchants	n/a	Stories of people	n/a	Works of art	n/a	n/a	n/a	n/a	n/a
119	Jan 08 2021 08:36 PM	Music box theatre	n/a	Theatre that tim hortons is in. :(	n/a	n/a	n/a	n/a	n/a	n/a	n/a
120	Jan 08 2021 01:23 PM	Churches	n/a	Older bank buildings	n/a	2-3 story existing mixed-use buildings	n/a	Danforth Music Hall	n/a	Playter Society Building	n/a
121	Jan 08 2021 11:50 AM	Not sure	n/a	n/a	n/a	n/a	n/a	n/a	n/a	n/a	n/a
122	Jan 08 2021 10:57 AM	historic buildings	n/a	n/a	n/a	n/a	n/a	n/a	n/a	n/a	n/a
123	Jan 08 2021 10:50 AM	The local parks and it's history. Withrow Park, Monarch Park	n/a	n/a Promote restorations/	n/a	n/a	n/a	n/a	n/a	n/a	n/a
124	Jan 08 2021 10:49 AM	Main Street look. Consider restrictions on commercial signage size.	n/a	preservation of building facades. Most have been lost	n/a	n/a	n/a	n/a	n/a	n/a	n/a
125	Jan 08 2021 12:00 AM	Churches	n/a	Parks	n/a	Long standing businesses	n/a	Historical architecture and signs	n/a	Ability to see the sky and not be tunnelled in	n/a
126	Jan 07 2021 05:36 PM	churches along Danforth	n/a	n/a	n/a	n/a	n/a	n/a	n/a	n/a	n/a
		The churches; however, many of them are struggling to stay open and are in disrepair. How can they be "used" to provide more affordable housing, shopping, etc. without being torn down and have some other non-descript building									
127	Jan 07 2021 12:15 PM	be put up.  Most original or older	n/a	n/a	n/a	n/a	n/a	n/a	n/a	n/a	n/a
400	lon 07 2024 06:27 AM	buildings with architectural	n/a	2/0	n/c	2/2	n/c	n/o	n/c	n/o	n/c
	Jan 07 2021 06:37 AM	features	n/a	n/a	n/a	n/a	n/a	n/a	n/a	n/a	n/a
129	Jan 06 2021 11:25 PM	Building facades	n/a	n/a	n/a	n/a	n/a	n/a	n/a	n/a	n/a

Respondents	Response Date	1.	Tags	2.	Tags2	3.	Tags3	4.	Tags4	5.	Tags5
		Any building that has a story,									
		not just big churches and									
130	Jan 06 2021 08:50 PM	banks	n/a	n/a	n/a	n/a	n/a	n/a	n/a	n/a	n/a
		Older buildings should not necessarily be razed without a historical significance study being done by local									
131	Jan 06 2021 08:18 PM	historical societies.	n/a	n/a	n/a	n/a	n/a	n/a	n/a	n/a	n/a
	Jan 06 2021 07:21 PM	danforth bowl	n/a	the Danforth Music Hall	n/a	n/a	n/a	n/a	n/a	n/a	n/a
	Jan 06 2021 06:14 PM	Holy Name Parish Church N side, at Pape	n/a	RBC Royal Bank, N side, at Pape	n/a	TTC Danforth Garage S side, just east of Coxwell	n/a	Toronto Hydro bldg S side, at Morton	n/a	BMO Bank of Montreal, S side at Woodbine	n/a
		Just the churches and bank									
134	Jan 06 2021 01:07 PM	buildings.	n/a	n/a	n/a	n/a	n/a	n/a	n/a	n/a	n/a
		The Danforth Radio floor									
	Jan 06 2021 11:04 AM	tiles at Treasure Island Toys	n/a	n/a	n/a	n/a	n/a	n/a	n/a	n/a	n/a
136	Jan 06 2021 10:05 AM	Unique building facades	n/a	Places of worship	n/a	n/a	n/a	n/a	n/a	n/a	n/a
	Jan 05 2021 10:43 PM	City Adult Learning Centre (great modernism)	n/a	Danforth Music Hall (and neighbouring buildings to east and west)	n/a	Broadview/Danforth northeast corner (gateway to Danforth)		n/a	n/a	n/a	n/a
138	Jan 05 2021 09:07 PM	this is not important to me	n/a	n/a	n/a	n/a	n/a	n/a	n/a	n/a	n/a
	Jan 05 2021 08:11 PM	eastminster church	n/a	church across from second cup	n/a	n/a	n/a	n/a	n/a	n/a	n/a
140	Jan 05 2021 07:24 PM	Retail facades	n/a	Churches	n/a	Green spaces.	n/a	n/a	n/a	n/a	n/a
141	Jan 05 2021 06:30 PM	Maintain facades of original buildings on Danforth	n/a	n/a	n/a	n/a	n/a	n/a	n/a	n/a	n/a
142	Jan 05 2021 06:10 PM	As above, re Rivewrdale Historical Society	n/a	n/a	n/a	n/a	n/a	n/a	n/a	n/a	n/a
143	Jan 05 2021 04:28 PM	The 4-story building at Logan is already an eyesore. Nothing new over 3 stories.	n/a	n/a	n/a	n/a	n/a	n/a	n/a	n/a	n/a
						Mosque btw Donlands and					
	Jan 05 2021 04:01 PM	Danforth Music Hall	n/a	Holy Name Church	n/a	Greenwood	n/a	Withrow Park	n/a	n/a	n/a
	Jan 05 2021 03:28 PM	None	n/a	n/a	n/a	n/a	n/a	n/a	n/a	n/a	n/a
	Jan 05 2021 03:08 PM	NW corner at pape.	n/a	Church at Gough Ave	n/a	n/a	n/a	n/a	n/a	n/a	n/a
	Jan 05 2021 02:32 PM	Danforth music hall	n/a	madinah masjid	n/a	n/a	n/a	n/a	n/a	n/a	n/a
148	Jan 05 2021 01:31 PM	see above	n/a	n/a	n/a	n/a	n/a	n/a	n/a	n/a	n/a
149	Jan 05 2021 12:15 PM	The music hall	n/a	Churches	n/a	Anything older than 100 years	n/a	n/a	n/a	n/a	n/a

Respondents Response Date	1.	Tags	2.	Tags2	3.	Tags3	4.	Tags4	5.	Tags5
<b>150</b> Jan 05 2021 11:44 AM	Corner fruit/produce stands as were typical and smaller scale than today's larger retail businesses.	n/a	Loblaw's Groceteria, as example of above.	n/a	Sites of historic local neighborhood theatres, bowling alleys, car dealerships, gas stations that used to exist as neighborhood venues.	n/a	Refer to the TPL handbook for this neighborhood.	n/a	The abundance of church buildings required to make the Danforth appealing in attracting residents to locate here.	n/a
<b>151</b> Jan 05 2021 11:35 AM	structurally viable buildings with historic design features without considerations of buildings maintaining original uses - churches for example.	n/a	n/a	n/a	n/a	n/a	n/a	n/a	n/a	n/a
<b>152</b> Jan 05 2021 11:22 AM	all the old, small 2 story buildings, if they go or are enlarged, you will lose the character of the Danforth	n/a	n/a	n/a	n/a	n/a	n/a	n/a	n/a	n/a
			maintaining historic shopping areas will require parking availability, ie off road							
<b>153</b> Jan 05 2021 11:11 AM	historic building facades	n/a	green P	n/a	n/a	n/a	n/a	n/a	n/a	n/a
454 Lon 05 0004 40/50 AM	Bank buildings - maintain			1-	I -	/ -	1-	/ -	I-	/ -
<b>154</b> Jan 05 2021 10:56 AM	historical architecture	n/a	n/a	n/a	n/a	n/a	n/a	n/a	n/a	n/a
<b>155</b> Jan 05 2021 10:21 AM	Area churches	n/a	Old bank buildings	n/a	n/a	n/a	n/a	n/a	n/a	n/a
<b>156</b> Jan 05 2021 10:17 AM	Danforth Music Hall	n/a	Low rise storefronts - eg pool hall	n/a	Banks	n/a	Patios	n/a	n/a	n/a
157 Jan 05 2021 10:06 AM	Music Hall	n/a	Theatre at Greenwood	n/a	n/a	n/a	n/a	n/a	n/a	n/a
158 Jan 05 2021 09:38 AM	Danforth Music Hall + neighbouring restaurants (Allen's and Dora Keogh)	n/a	Building that currently houses 884 Danforth Ave		TPL - Danforth Coxwell Branch	n/a	all the row houses, but especially rowhomes on Danforth between Donlands and Coxwell	n/a	Madina Masjid	n/a
<b>159</b> Jan 05 2021 09:20 AM	Danforth Music Hall	n/a	Bank at Broadview and Danforth that has columns and corner feature	n/a	Church on north side west of Pape	n/a	n/a	n/a	n/a	n/a
400 1 05 0004 00 00 414	Those of Historic and/or	-15		-1-	10/0	- 1-		n / s	-1-	-1-
160 Jan 05 2021 08:32 AM  161 Jan 05 2021 08:22 AM	Architectural Significance Churches	n/a n/a	n/a Original storefronts ( windows, recessed doorways)	n/a n/a	n/a Original mouldings ( lintels,etc.)	n/a n/a	n/a n/a	n/a n/a	n/a n/a	n/a n/a

Respondents	s Response Date	1.	Tags	2.	Tags2	3.	Tags3	4.	Tags4	5.	Tags5
				Respect aid to cultures							
		Before and now picture are		who contribute to area							
1	<b>162</b> Jan 05 2021 08:00 AM	alwaysvnetedtin	n/a	not only Greeks	n/a	n/a	n/a	n/a	n/a	n/a	n/a
1	<b>163</b> Jan 05 2021 07:50 AM	Streetscape - human scale	n/a	n/a	n/a	n/a	n/a	n/a	n/a	n/a	n/a
		Anything over 100 years old,									
		possibly newer if visually									
	<b>164</b> Jan 05 2021 07:41 AM	pleasing.	n/a	n/a	n/a	n/a	n/a	n/a	n/a	n/a	n/a
1	<b>165</b> Jan 05 2021 07:33 AM	Music hall	n/a	Churches	n/a	n/a	n/a	n/a	n/a	n/a	n/a
						No more eyesores					
		Small owner operated stores		Heritage architecture of	,	like the Bank of Nova	.		.		
	166 Jan 05 2021 01:20 AM	and green grocers	n/a	brick buildings	n/a	Scotia	n/a	n/a	n/a	n/a	n/a
1	<b>167</b> Jan 05 2021 12:48 AM	Dangorth Music Hall	n/a	Allen's	n/a	n/a	n/a	n/a	n/a	n/a	n/a
		Churches and any early									
1	168 Jan 04 2021 11:47 PM	brick structures	n/a	n/a	n/a	n/a	n/a	n/a	n/a	n/a	n/a
						Buildings of religious					
1	<b>169</b> Jan 04 2021 11:33 PM	Danforth Music Hall	n/a	Public Libraries	n/a	purposes	n/a	Parks	n/a	n/a	n/a
		Most low rise brick buildings		The theatre near							
1	<b>170</b> Jan 04 2021 11:19 PM	along Danforth	n/a	Broadview	n/a	The churches	n/a	n/a	n/a	n/a	n/a
						heritage bank					
	<b>171</b> Jan 04 2021 11:16 PM	danforth music hall	n/a	roxy theatre facade	n/a	buildings	n/a	n/a	n/a	n/a	n/a
1	<b>172</b> Jan 04 2021 11:11 PM	Danforth Music Hall	n/a	n/a	n/a	n/a	n/a	n/a	n/a	n/a	n/a
								most of the			
		the old coach house, now on		SE and NE corner of				church			
1	<b>173</b> Jan 04 2021 11:06 PM	Bowden (?) behind stores	n/a	Broadview and Danforth	n/a	the Music Hall	n/a	buildings	n/a	n/a	n/a
						The religious					
		Some of the original		The retail shops in older		buildings (even if					
1	<b>174</b> Jan 04 2021 11:06 PM	restaurants/facades	n/a	buildings	n/a	they are repurposed).	n/a	n/a	n/a	n/a	n/a
		All older building facades									
1	<b>175</b> Jan 04 2021 10:59 PM	should be preserved.	n/a	n/a	n/a	n/a	n/a	n/a	n/a	n/a	n/a
				A few facades could be							
				preserved. Like the							
		The old churches, IE: Banks		funeral home front door							
	<b>176</b> Jan 04 2021 10:39 PM	Cibc Broadview Danforth	n/a	where shoppers is.	n/a	n/a	n/a	n/a	n/a	n/a	n/a
1	<b>177</b> Jan 04 2021 10:36 PM	Residential homes	n/a	Apt buildings rentals	n/a	Greenspace	n/a	Grocery	n/a	Schools	n/a
		some of the older little stores									
		are actually quite beautiful,									
		the 50's and newer stuff is									
	<b>178</b> Jan 04 2021 09:48 PM	usually the opposite	n/a	n/a	n/a	n/a	n/a	n/a	n/a	n/a	n/a
				Old bank building at							
		5 6 11 1 11		monarch Park and	,	,	,	,	,	,	,
	179 Jan 04 2021 09:25 PM	Danforth music hall	n/a	danforth	n/a	n/a	n/a	n/a	n/a	n/a	n/a
	180 Jan 04 2021 08:51 PM	architectural detail	n/a	n/a	n/a	n/a	n/a	n/a	n/a	n/a	n/a
1	<b>181</b> Jan 04 2021 08:49 PM	The Only Cafe	n/a	n/a	n/a	n/a	n/a	n/a	n/a	n/a	n/a
				Some smaller buildings							
				with architectural	,	Some of the historical	,	Danforth music	,	,	
	<b>182</b> Jan 04 2021 08:31 PM	Churches	n/a	significance	n/a	bank buildings	n/a	hall	n/a	n/a	n/a

Responde	nts Response Date	1.	Tags	2.	Tags2	3.	Tags3	4.	Tags4	5.	Tags5
	<b>183</b> Jan 04 2021 08:15 PM	Buildings of significance such as the Catholic Church on Pape and Danforth.	n/a	n/a	n/a	n/a	n/a	n/a	n/a	n/a	n/a
	<b>184</b> Jan 04 2021 08:09 PM	The now-closed Globe restaurant was a bowling alley at one time	n/a	History of the Danforth music hall	n/a	Long-standing businesses that closed forever due to COVID	n/a		n/a	n/a	n/a
	<b>185</b> Jan 04 2021 07:50 PM	Danforth Music Hall	n/a	Old bank buildings	n/a	Alexander square	n/a	Withrow Park (obviously)	n/a	n/a	n/a
	<b>186</b> Jan 04 2021 07:44 PM	all the churches, or temples, or mosques	n/a	historic bank buildings	n/a	sites of historic events , or where important people lived	n/a	indigenous history of the area	n/a	n/a	n/a
	<b>187</b> Jan 04 2021 07:43 PM	Nice to keep some examples of the 1920s buildings.	n/a	The churches and mosque are nice.	n/a	n/a	n/a	n/a	n/a	n/a	n/a
	<b>188</b> Jan 04 2021 07:42 PM	Churches	n/a	Low rise buildings that allow for small immigrant owned grocers, butchers, etc.	n/a	Land Mark sites - Danforth Music Hall, restaurants such as Allen's, the Greek flavour	n/a	Danforth from Greenwood to Woodbine has an Italian immigrant heritage that should not be lost.	n/a	n/a	n/a
	<b>189</b> Jan 04 2021 07:42 PM	Danforth Music Hall	n/a	Greek restaurants	n/a	n/a	n/a	n/a	n/a	n/a	n/a
	<b>190</b> Jan 04 2021 07:36 PM	holy family church	n/a	southeast corner of Danforth at Broadview	n/a	its history as a landing place for Greek and Italian	n/a	n/a	n/a	n/a	n/a
	<b>191</b> Jan 04 2021 07:33 PM	Alexander Parkette	n/a	n/a	n/a	-	n/a	n/a	n/a	n/a	n/a
	<b>192</b> Jan 04 2021 07:30 PM	All beautiful buildings! Churches	n/a	n/a	n/a	n/a	n/a	n/a	n/a	n/a	n/a
	<b>193</b> Jan 04 2021 07:24 PM	The Greek parkette at Logan	n/a	Holy Name Church	n/a	n/a CIBC at Danforth and	n/a	n/a	n/a	n/a	n/a
	<b>194</b> Jan 04 2021 07:15 PM	Churches	n/a	Danforth Music Hall	n/a		n/a	n/a	n/a	n/a	n/a
	<b>195</b> Jan 04 2021 06:58 PM	Danforth Music Hall	n/a	The Baptist Church	n/a		n/a	n/a	n/a	n/a	n/a
	<b>196</b> Jan 04 2021 06:52 PM	Keep as much as possible of the existing Danforth streetscape. New housing is necessary and desirable but not at the cost of dramatically altering a very livable neighbourhood with its many vital small businesses.	n/a	n/a	n/a		n/a	n/a	n/a	n/a	n/a
	54. 5 . 252 i 55.52 i Wi	12.3.11000001	. ", ~		. ,, 👊		, ~	, ~	. ,, ч	~	.,, ~

espondents	Response Date	1.	Tags	2.	Tags2	3.	Tags3	4.	Tags4	5.	Tags5
				Bank on NE corner of							
197	Jan 04 2021 06:51 PM	Big carrot mews	n/a	Broadview and Danforth	n/a	n/a	n/a	n/a	n/a	n/a	n/a
		Any character buildings.									
		Brick buildings with		,	,		,	,	,	,	
198	Jan 04 2021 06:48 PM	interesting details.	n/a	n/a	n/a	n/a	n/a	n/a	n/a	n/a	n/a
				Conserve older		Keep it like a					
	Jan 04 2021 06:40 PM	Small businesses	n/a	architecture	n/a	neighbourhood	n/a	n/a	n/a	n/a	n/a
200	Jan 04 2021 06:40 PM	I do not know.	n/a	n/a	n/a	n/a	n/a	n/a	n/a	n/a	n/a
		I love the shiny white Royal		As mentioned above, the "entrance" at Broadview should have some attention (I don't mind the Pizza Pizza, it's the old bank on the south side		Anything happening with the old public washroom at		I love what the Esso at Greenwood did with the old		Don't let anything happen to the Square Boy! Or the Music Hall! Will the Detroit Eatery ever return? And what is happening to the	
201	Jan 04 2021 06:28 PM	Bank at Pape.	n/a	that bugs me!)	n/a	Broadview?	n/a	theatre.	n/a	Only Cafe?	n/a
202	Jan 04 2021 06:23 PM	Churches	n/a	Alexander parkette	n/a	Carrot common	n/a	East Lynn Park	n/a	n/a	n/a
203	Jan 04 2021 06:14 PM	Small storefronts.	n/a	Bank buildings.	n/a	Churches.	n/a	n/a	n/a	n/a	n/a
204	Jan 04 2021 06:01 PM	Greek Town	n/a	n/a	n/a	n/a	n/a	n/a	n/a	n/a	n/a
205	Jan 04 2021 05:59 PM	The Tim Hortons movie theatre near Greenwood	n/a	The mosque on Danforth Ave	n/a	Ensuring there is a diversity on the Danforth where many cultures are represented along the way.	n/a	contains many Ethiopian restaurants, near Donlands contain many halal restaurants, and of course greektown.	n/a	n/a	n/a
206	Jan 04 2021 05:58 PM	there are several bank buildings that need to be protected	n/a	the square at Logan, north side	n/a	n/a	n/a	n/a	n/a	n/a	n/a
		please consult with local		facade of the Roxy - terrible that this is a Tim		don't do what you did					
207	Jan 04 2021 05:56 PM	historical groups	n/a	Hortons	n/a	to the Roxy	n/a	n/a	n/a	n/a	n/a
	Jan 04 2021 05:56 PM	Danforth Music Hall	n/a	n/a	n/a	n/a	n/a	n/a	n/a	n/a	n/a
200	Jan 04 2021 05.50 PW	Bloor Viaduct! (even though	II/a	II/a	II/a	II/a	II/a	II/a	11/a	II/a	II/a
200	Jan 04 2021 05:56 PM	it's west)	n/a	North Riverdale Park	n/a	n/a	n/a	n/a	n/a	n/a	n/a
209	Jan 04 2021 03.30 FW	Frankly all should be	II/a	North Niverdale Faik	II/a	II/a	II/a	II/a	II/a	II/a	II/a
		conserved unless deemed									
210	Jan 04 2021 05:53 PM	structurally unsound	n/a	n/a	n/a	n/a	n/a	n/a	n/a	n/a	n/a
210	Jan 04 2021 00.00 FIVI	There are quite a few	II/a	IIIa	11/4	II/a	11/4	11/a	ıı/a	11/4	II/a
211	Jan 04 2021 05:52 PM	buildings on the Danforth that should remain	n/a	n/a	n/a	n/a	n/a	n/a	n/a	n/a	n/a
		Any historic building (e.g. the Bank building on NW side of									
040	Jan 04 2021 05:49 PM	Carlaw/Danforth)	n/a	Any park area	n/a	All churches	n/a	All schools	n/a	No high rises	n/a

Respor	ndents	Response Date	1.	Tags	2.	Tags2	3.	Tags3	4.	Tags4	5.	Tags5
			I would say the facade of the 'main street' buildings but many of them are now									
	213	Jan 04 2021 05:47 PM	stucco monstrosities.	n/a	n/a	n/a	n/a	n/a	n/a	n/a	n/a	n/a
	214	Jan 04 2021 05:46 PM	Danforth hall,	n/a	Churches	n/a	n/a	n/a	n/a	n/a	n/a	n/a
	215	Jan 04 2021 05:44 PM	not sure what to put here. Certainly any still exisiting HOUSES along the Danforth should be assessed, noted and possibly kept (most of them are storefronts now).	n/a	Talk to Heritage Toronto and the Heritage Architecture folks, and community cultural groups.	n/a	n/a	n/a	n/a	n/a	n/a	n/a
					Examples of storefronts		Designate all early		When there are good photographs or maps of block create an interpretative display at that			
	216	Jan 04 2021 05:44 PM	All trees and green spaces	n/a	before 1960	n/a	homes in the area.	n/a	spot	n/a	n/a	n/a
			as above, focus on the street									
	217	Jan 04 2021 05:40 PM	trees	n/a	n/a	n/a	n/a	n/a	n/a	n/a	n/a	n/a
			Anything pre 1970 that has									
	218	Jan 04 2021 05:38 PM	not be drastically altered.	n/a	n/a	n/a	n/a	n/a	n/a	n/a	n/a	n/a
			Any building with period									
	219	Jan 04 2021 05:38 PM	architecture or nice detailing	n/a	n/a	n/a	n/a	n/a	n/a	n/a	n/a	n/a
		Jan 04 2021 05:29 PM	low-level building that create a small town feel and welcome the walker	n/a	Holy Name Church and RBC building at Pape and Danforth	n/a	Stores around Alexander the Great Parkette	n/a	n/a	n/a	n/a	n/a
	221	Jan 04 2021 05:29 PM	Too many to count	n/a	n/a	n/a	n/a	n/a	n/a	n/a	n/a	n/a
	222	Jan 04 2021 05:25 PM	all old buildings	n/a	the Bloor St bridge	n/a	the Logan garden	n/a	the behind street parks	n/a	the churches	n/a
	223	Jan 04 2021 05:24 PM	Building at the north east corner of Broadview & Danforth	n/a	Buildings on the south side of Danforth (Factory Girl, De La Mer, Zed 80)	n/a	St. Barnabas Church	n/a	Carrot Common	n/a	Eastminster United Church	n/a
	224	Jan 04 2021 05:24 PM	As many as possible, not just those already designated heritage	n/a	n/a	n/a	n/a	n/a	n/a	n/a	n/a	n/a
	225	Jan 04 2021 05:23 PM		n/a	n/a	n/a	n/a	n/a	n/a	n/a	n/a	n/a
			heritage buildings like				,	,			,	,
		Jan 04 2021 05:22 PM	Danforth Music Hall	n/a	n/a	n/a	n/a	n/a	n/a	n/a	n/a	n/a
		Jan 04 2021 05:19 PM	Banks	n/a	Churches	n/a	Possibly storefronts	n/a	n/a	n/a	n/a	n/a
	228	Jan 04 2021 05:18 PM	90 Danforth	n/a	95 Danforth	n/a	Carrot Common	n/a	480 Danforth	n/a	all churches	n/a

Respondents	Response Date	1.	Tags	2.	Tags2	3.	Tags3	4.	Tags4	5.	Tags5
								Royal Bank			
	L 04 0004 05 40 DN4		,	DI ( 11    DI	,		,	bldg Pape and	,		
229	Jan 04 2021 05:16 PM	CIBC building	n/a	Playter Hall Bldg	n/a	Holy Name Church	n/a	Danforth	n/a	n/a	n/a
000	I 04 0004 05-44 DM	Churches, mosques and	1-	Danila hadildin ar		1-		1-		1-	1-
230	Jan 04 2021 05:14 PM	other buildings of worship	n/a	Bank buildings	n/a	n/a	n/a	n/a	n/a	n/a	n/a
231	Jan 04 2021 05:10 PM	the buildings at corners where the banks built solid and stylish (for the time)	n/a	the churches	n/a	a few blocks where the old low-rise buildings remain without additional floors being built	n/a	enhance the areas around the subway stations	n/a	maintain and mark the oldest buildings - don't allow significant changes	n/a
	Jan 04 2021 05:10 PM	Music Hall	n/a	Public Lavatory	n/a	n/a	n/a	n/a	n/a	n/a	n/a
	Jan 04 2021 05:09 PM	Banks and churches.	n/a	n/a	n/a	n/a	n/a	n/a	n/a	n/a	n/a
200	0411 0 1 202 1 00:00 1 101	the bank buildings on	11/4	1174	11,7 4	TIV CI	11/4	TI/ CI	11,7 4	III G	11/4
234	Jan 04 2021 05:08 PM	corners: Broadview, Pape etc.	n/a	early homes nearby	n/a	n/a	n/a	n/a	n/a	n/a	n/a
				Any old movie houses or							
235	Jan 04 2021 05:05 PM	Danforth Music Hall	n/a	theatres	n/a	Churches	n/a	n/a	n/a	n/a	n/a
						All the parks and		Leave it all			
236	Jan 04 2021 04:58 PM	Churches	n/a	All the buildings	n/a	parkettes	n/a	alone.	n/a	n/a	n/a
237	Jan 04 2021 04:58 PM	As many facades as possible	n/a	n/a	n/a	n/a	n/a	n/a	n/a	n/a	n/a
238	Jan 04 2021 04:55 PM	Keep historic fascades but build up to 5 stories	n/a	n/a	n/a	n/a	n/a	n/a	n/a	n/a	n/a
239	Jan 04 2021 04:53 PM		n/a	n/a	n/a	n/a	n/a	n/a	n/a	n/a	n/a
		keep the raged building									
240	Jan 04 2021 04:53 PM	fronts and heights	n/a	n/a	n/a	n/a	n/a	n/a	n/a	n/a	n/a
241	Jan 04 2021 04:53 PM	All buildings under 6 floors should be preserved	n/a	Churches, Mosques and places of worship	n/a	Whatever green spaces we have	n/a	The oldest trees should be properly cared for (as they are not now)	n/a	n/a	n/a
242	Jan 04 2021 04:52 PM	The church	n/a	n/a	n/a	n/a	n/a	n/a	n/a	n/a	n/a
	Jan 04 2021 04:49 PM	NOT the A&W building at Coxwell. I note is now listed. It's next to subway and not worth keeping.	n/a	n/a	n/a	n/a	n/a	n/a	n/a	n/a	n/a
243	Jail 04 2021 04.49 PM	worth keeping.	11/d		II/d		II/a	11/4	II/d	11/4	II/d
0.14	Law 04 0004 04:00 DM	Den a Library	-1-	Royal Bank building, Pape intersection NW		Bank building NE corner Broadview	n/a	n/a	n / n		
244	Jan 04 2021 04:39 PM	Pape Library	n/a	corner	n/a	intersection	n/a	n/a	n/a	n/a	n/a
245	Jan 04 2021 04:38 PM	The above comment applies here	n/a	n/a	n/a	n/a	n/a	n/a	n/a	n/a	n/a

Respondents Respons	se Date	1.	Tags	2.	Tags2	3.	Tags3	4.	Tags4	5.	Tags5
<b>246</b> Jan 04 2		Make sure to recognize the various ethnicities that made the Danforth the Danforth	n/a	All older buildings should be refurbished and not torn down	n/a	n/a	n/a	n/a	n/a	n/a	n/a
<b>247</b> Jan 04 2	2021 04:36 PM	Carrot Common	n/a	Alexander the Great Parkette	n/a	n/a	n/a	n/a	n/a	n/a	n/a
<b>248</b> Jan 04 2			n/a	n/a	n/a	n/a	n/a	n/a	n/a	n/a	n/a
<b>249</b> Jan 04 2		Churches and other historical buildings could remain or facades be maintained as	n/a	n/a	n/a	n/a	n/a	n/a	n/a	n/a	n/a
<b>250</b> Jan 04 2	2021 04:30 PM	Older buildings	n/a	n/a	n/a	n/a	n/a	n/a	n/a	n/a	n/a
<b>251</b> Jan 04 2	2021 04:29 PM	Fountain area at Logan	n/a	Greek signage	n/a	n/a	n/a	n/a	n/a	n/a	n/a
<b>252</b> Jan 04 2		ı o	n/a	n/a	n/a	n/a	n/a	n/a	n/a	n/a	n/a
<b>253</b> Jan 04 2		Old Canada Post building at 685 Danforth (currently Dollarama near Pape)	n/a	Holy Name Church	n/a	RBC at 650 Danforth Ave (at Pape)	n/a	Linsmore Tavern	n/a	Eton House	n/a
<b>254</b> Jan 04 2	2021 04:26 PM	Music Hall	n/a	Holy Name Church Build the Queen Street	n/a	Great Square	n/a	Carrot Common	n/a	n/a	n/a
<b>255</b> Jan 04 2	2021 03:51 PM	All buildings.	n/a	subway!	n/a	n/a	n/a	n/a	n/a	n/a	n/a
		the original banks -	n/a	n/a	n/a	n/a	n/a	n/a	n/a	n/a	n/a
<b>257</b> Jan 04 2		Holy Name Catholic Church	n/a	Some of the Corner buildings that representic historic builds	n/a	The viaduct - how it was built, by whom, why, etc.	n/a	n/a	n/a	n/a	n/a
<b>258</b> Jan 04 2		The Only cafe, important staple in the community	n/a	Any ravines or wild growth should be preserved, protected and maintained	n/a	Parks could potentially look at planting more shrubs and flowers that protect local birds, bees and butterflies	n/a	n/a	n/a	n/a	n/a
			_	Eastminister United		_			_		
<b>259</b> Jan 04 2	2021 12:04 PM	Danforth Music Hall	n/a	Church	n/a	Linsmore Tavern	n/a	Madinah Masjid	n/a	n/a	n/a
<b>260</b> Jan 04 2			n/a	really any building front which hasn't been grossly manipulated is heritage.	n/a	n/a	n/a	n/a	n/a	n/a	n/a
<b>261</b> Jan 04 2		Keep small store fronts and avoid long stretches of blank window treatments	n/a	n/a	n/a	n/a	n/a	n/a	n/a	n/a	n/a

Respondents   Response Date	1.	Tags	2.	Tags2	3.	Tags3	4.	Tags4	5.	Tags5
<b>262</b> Jan 04 2021 10:	29 AM Danforth Music Hall	n/a	n/a	n/a	n/a	n/a	n/a	n/a	n/a	n/a
	All historic (original) buildings should remain and if possible roll-back to their									
<b>263</b> Jan 04 2021 08:	51 AM original appearance.	n/a	n/a	n/a	n/a	n/a	n/a	n/a	n/a	n/a
<b>264</b> Jan 04 2021 12: <b>265</b> Jan 03 2021 10:	\ \ \ \ \ \ \ \ \ \ \ \ \ \ \ \ \ \ \	n/a n/a	Original storefronts (if facades have been added that look shoddy) Carrot Common	n/a	Fruit & vegetable markets	n/a n/a	The Greektown sign and Greek-language street signs	n/a n/a	The European-esque corner restaurants with big side patios.	n/a n/a
<b>266</b> Jan 03 2021 10:	13 PM Danforth Music Hall	n/a	Allenby Theatre	n/a	n/a	n/a	n/a	n/a	n/a	n/a
<b>267</b> Jan 03 2021 09:	No bicycles should be allowed on the streets.	n/a	Safer roads and streets for cars	n/a	Destroy all the affordable housing	n/a	Bring back the quality of life	n/a	Any socialism idea should be a crime	n/a
<b>268</b> Jan 03 2021 09:	Didn't the batch listings 49 PM already go to Council?	n/a	n/a	n/a	n/a	n/a	n/a	n/a	n/a	n/a
	Danforth garage (excluding		Church buildings (even if		If there's anything not well known, but more than superficially relevant. But otherwise I hate to say that much of it					
<b>269</b> Jan 03 2021 093	,	n/a	repurposed)	n/a	can go.	n/a	n/a	n/a	n/a	n/a
<b>270</b> Jan 03 2021 09:		n/a	n/a	n/a	n/a	n/a	n/a	n/a	n/a	n/a
<b>271</b> Jan 03 2021 08	15 PM Danforth Music Hall all of the building should be	n/a	n/a	n/a	n/a	n/a	n/a	n/a	n/a	n/a
<b>272</b> Jan 03 2021 08:	_	n/a	n/a	n/a	n/a	n/a	n/a	n/a	n/a	n/a
<b>273</b> Jan 03 2021 08:	13 PM Small businesses	n/a	Fruit markets	n/a	Restaurants	n/a	n/a	n/a	n/a	n/a
<b>274</b> Jan 03 2021 08:	08 PM Allenby Theatre	n/a	Holy Name Church	n/a	n/a	n/a	n/a	n/a	n/a	n/a
<b>275</b> Jan 03 2021 08:	00 PM N/a	n/a	n/a	n/a	n/a	n/a	n/a	n/a	n/a	n/a
<b>276</b> Jan 03 2021 07:	51 PM (unsure)	n/a	n/a	n/a	n/a	n/a	n/a	n/a	n/a	n/a
<b>277</b> Jan 03 2021 07:	Preserving historic Store fronts	n/a	Historic buildings such as banks ie Scotia, TD	n/a	Plaques for designated historical landmarks	n/a	n/a	n/a	n/a	n/a
<b>278</b> Jan 03 2021 04:	55 PM Alexander the Great parkette	e n/a	Allenby theatre	n/a	Greektown	n/a	Square Boy drive-in	n/a	Taste of Danforth	n/a
<b>279</b> Jan 03 2021 04:	16 PM Music Hall	n/a	The churches	n/a	Many of the brick buildings (in general)	n/a	n/a	n/a	n/a	n/a
<b>280</b> Jan 03 2021 03:		n/a	The buildings above The Only	n/a	Major Danforth churches	n/a	Bank building at Danforth/Pape NW corner	n/a	Any very old and beautiful store/building fronts	n/a
<b>281</b> Jan 03 2021 03:	·	n/a	n/a	n/a	n/a	n/a	n/a	n/a	n/a	n/a
<b>282</b> Jan 03 2021 11:	make the Danforth more old fashioned stores	n/a	no high rise buildings	n/a	More patios	n/a	movie theatres	n/a	small ma and pop shops	n/a

Re	spondents Re	esponse Date	1.	Tags	2.	Tags2	3.	Tags3	4.	Tags4	5.	Tags5
	<b>283</b> Jar	n 03 2021 11:14 AM	The old banks	n/a	The church at danforth and pape	n/a	the Kids in the Hall building on Danforth and Broadview	n/a	n/a	n/a	n/a	n/a
		00 0004 40 57 414	Conserve the street's mismatched, jumbled up character. We don't need more generic, soulless			,	,			,		
		n 03 2021 10:57 AM	buildings or businesses.	n/a	n/a	n/a	n/a	n/a	n/a	n/a	n/a	n/a
		n 03 2021 09:14 AM	churches	n/a	mosques	n/a	n/a	n/a	n/a	n/a	n/a	n/a
	<b>286</b> Jar	n 02 2021 11:57 PM	Greek town	n/a	n/a	n/a	n/a	n/a	n/a	n/a	n/a	n/a
	<b>287</b> Jar	n 02 2021 11:09 PM	Low-rise, brick buildings	n/a	Churches and banks (heritage buildings)	n/a	Carrot Common	n/a	Danforth Music Hall	n/a	n/a	n/a
	<b>288</b> Jar	n 02 2021 11:07 PM	Performance spaces eg Danforth Music Hall	n/a	Buildings on street corners - often these seem to be the most impressive and act as gateways to/from the adjoining neighbourhoods	n/a	Churches and other faith institutions	n/a	Public artwork/murals	n/a	Public green spaces	n/a
					The Royal Bank building		The main street character of the brick		The twin buildings at			
	<b>289</b> Jar	n 02 2021 10:49 PM	The church at gough	n/a	at pape	n/a	façades	n/a	Broadview	n/a	The carrot common	n/a
	<b>290</b> Jar	n 02 2021 10:14 PM	GREENWOOD TO coxwell north and south side	n/a	Broadview area on Danforth	n/a	Pape to Chester	n/a	Really the whole strip should remain heritage	n/a	n/a	n/a
		00 0004 40 0 <b>7 D14</b>				,	,	,	,	,		,
		n 02 2021 10:07 PM	Withrow Park.	n/a	Alexander the Great Park.		n/a	n/a	n/a	n/a	n/a	n/a
	<b>292</b> Jar	n 02 2021 09:17 PM	Greektown	n/a	Historical Buildings	n/a	n/a	n/a	n/a	n/a	n/a	n/a
	000 1	00 0004 00 07 DM	Dayforth Marcia Hall	1	Alexander the Great	1	0	/ -	1-		1-	/ -
	<b>293</b> Jar	n 02 2021 08:27 PM	Danforth Music Hall	n/a	Parkette	n/a	Carrot common	n/a	n/a	n/a	n/a	n/a
	<b>294</b> Jar	n 02 2021 08:24 PM	Building on southeast corner of Broadview & Danforth	n/a	Globe Bistro	n/a	Banks on the corners in the old architecture	n/a	Churches	n/a	n/a	n/a
	<b>295</b> Jar	n 02 2021 08:08 PM	Local demographic	n/a	n/a	n/a	n/a	n/a	n/a	n/a	n/a	n/a
	<b>296</b> Jar	n 02 2021 07:57 PM	Age	n/a	Explain where immigrants settled in the last 75 years	n/a	Older restaurants	n/a	Places where the first festival or cultural event started	n/a	n/a	n/a
	<b>297</b> Jar	n 02 2021 06:59 PM	Danforth Music Hall	n/a	n/a	n/a	n/a	n/a	n/a	n/a	n/a	n/a
	<b>298</b> Jar	n 02 2021 04:25 PM	Human scale facades	n/a	Recessed doorways, often with inlaid tile business names, and their angled windows	n/a	Original building names/ dates in the facades	n/a	n/a	n/a	n/a	n/a
		n 02 2021 12:26 PM	Madinah mosque	n/a	n/a	n/a	n/a	n/a	n/a	n/a	n/a	n/a
		n 02 2021 11:48 AM	Danforth Music Hall	n/a	n/a	n/a	n/a	n/a	n/a	n/a	n/a	n/a

301 Jan 0/2 20/1 13/3 AM   Colores to Greenwood over your process of the proces	Respondents Response Date	1.	Tags	2.	Tags2	3.	Tags3	4.	Tags4	5.	Tags5
30 Jan 02 2021 10:33 AM   No blake lanes on Darkorth   No   Rosy theates, Danforth   Rosy theates, Danfo	<b>301</b> Jan 02 2021 11:17 AM	Jones to Greenwood ave	n/a				n/a	n/a	n/a	n/a	
Roys theatre, Danforth   Na	<b>302</b> Jan 02 2021 10:58 AM	Danforth music hall	n/a	Libraries	n/a	n/a	n/a	n/a	n/a	n/a	n/a
304 Jan 02 2021 12:09 AM music hall nia All Churches n/a closer to broadview n/a carrot common n/a pape/Danforth n/a n/a 130 Jan 01 2021 03:45 PM parks and landmarks n/a older banks n/a	<b>303</b> Jan 02 2021 10:33 AM	No bike lanes on Danforth	n/a	n/a	n/a	n/a	n/a	n/a	n/a	n/a	n/a
305   4an 01 2021 11:11 PM   RBC building on Pape   N/a   broadtwew   N/a	<b>304</b> Jan 02 2021 12:09 AM		n/a		n/a	_	n/a	Carrot common	n/a		n/a
Theatres	<b>305</b> Jan 01 2021 11:11 PM	RBC building on Pape	n/a	broadview	n/a	n/a	n/a	n/a	n/a	n/a	n/a
307 Jan 01 2021 03:45 PM  40 Jan 01 2021 03:34 PM  40 Jan 01 2021 03:34 PM  40 Jan 01 2021 03:34 PM  40 Jan 01 2021 12:12 PM  510 Jan 01 2021 12:12 PM  511 Jan 01 2021 11:55 AM  512 Dec 31 2020 06:41 PM  513 Dec 31 2020 06:41 PM  513 Dec 31 2020 02:47 PM  514 Danforth Music Hall  515 Dec 31 2020 01:10 PM  516 Dec 31 2020 11:26 AM  517 Dec 31 2020 11:26 AM  518 Dec 31 2020 08:45 AM  519 Dec 30 2020 09:42 PM  510 Denographics  610 Danforth and Pape  710 Danforth and Pape  711 Danforth and Pape  712 Danforth and Pape  713 Danforth and Pape  714 Danforth and Pape  715 Danf	<b>306</b> Jan 01 2021 06:58 PM	Theatres	n/a	become yonge st	n/a	n/a	n/a	n/a	n/a	n/a	n/a
Holy name parish and other   name date   name so them   name so them   name date   name so them   na	<b>307</b> Jan 01 2021 03:45 PM	parks and landmarks	n/a	older banks	n/a	n/a	n/a	n/a	n/a	n/a	n/a
Mathematics	<b>308</b> Jan 01 2021 03:34 PM		n/a	contain stones with dates/names on them	n/a	n/a	n/a	n/a	n/a	n/a	n/a
311 Jan 01 2021 11:55 AM his as a blueprint for other spaces!  312 Dec 31 2020 06:41 PM he early 1900's		stay		must be renovated as needed							
this as a blueprint for other spaces!  n/a	<b>310</b> Jan 01 2021 12:00 PM		n/a	n/a	n/a	n/a	n/a	n/a	n/a	n/a	n/a
312 Dec 31 2020 06:41 PM the early 1900's	<b>311</b> Jan 01 2021 11:55 AM	this as a blueprint for other spaces!	n/a	n/a	n/a	n/a	n/a	n/a	n/a	n/a	n/a
313 Dec 31 2020 02:44 PM Danforth Music Hall n/a view and Danforth n/a restaurants n/a	<b>312</b> Dec 31 2020 06:41 PM		n/a	n/a	n/a		n/a	n/a	n/a	n/a	n/a
314 Dec 31 2020 02:07 PM	<b>313</b> Dec 31 2020 02:44 PM	Danforth Music Hall	n/a	_	n/a	street' look and feel for all retailers, offices and	n/a	n/a	n/a	n/a	n/a
316 Dec 31 2020 01:10 PM years old years old Everything over 75 years old. Everything over 75 years old. Everything. old. old. old. old. old. old. old. old		Danforth Music Hall	n/a	n/a							
316 Dec 31 2020 12:05 PM old. Everything.		any building that is over 100 years old									
317 Dec 31 2020 11:26 AM any older than 50 years n/a architecture n/a	<b>316</b> Dec 31 2020 12:05 PM	, ,	n/a		n/a	n/a	n/a	n/a	n/a	n/a	n/a
Most important is the type of business n/a		,		architecture							
319 Dec 31 2020 08:45 AM business n/a	318 Dec 31 2020 09:04 AM		n/a	n/a	n/a	n/a	n/a	n/a	n/a	n/a	n/a
Alexander The Great Parkette  n/a  Holy Name Church  n/a  Dec 30 2020 07:29 PM  Demographics  n/a  History of this area  n/a  Building (Current MoneyMart) at Monarch Park  n/a  Monarch Park  n/a  N/a  n/a  n/a  n/a  n/a  n/a  n/a	<b>319</b> Dec 31 2020 08:45 AM		n/a	n/a	n/a	n/a	n/a		n/a	n/a	n/a
321 Dec 30 2020 07:29 PM Demographics n/a History of this area n/a area n/a n/a n/a n/a n/a n/a n/a	<b>320</b> Dec 30 2020 09:42 PM	_	n/a	Holy Name Church	n/a	Danforth and Pape	n/a	Building (Current MoneyMart) at	n/a	TTC Barns at Coxwell	n/a
						Geography of this					
322 Dec 30 2020 07:17 PM Theatres n/a Banks n/a Parks n/a n/a n/a n/a n/a n/a n/a n/a				-							
	<b>322</b> Dec 30 2020 07:17 PM	Theatres	n/a	Banks	n/a	Parks	n/a	n/a	n/a	n/a	n/a

Respondents Response Date	1.	Tags	2.	Tags2	3.	Tags3	4.	Tags4	5.	Tags5
			Churches and places of				Check with the Architectural Conservancy			
<b>323</b> Dec 30 2020 07:01 PM	Bloor Street Viaduct	n/a	worship	n/a	Ravines and parks	n/a	Ontario	n/a	n/a	n/a
<b>324</b> Dec 30 2020 06:01 PM	churches	n/a	store fronts	n/a	parking	n/a	parking	n/a	parking	n/a
<b>325</b> Dec 30 2020 05:51 PM	primarily foot traffic	n/a	small business focus	n/a	low rise buildings	n/a	green space important	n/a	n/a	n/a
<b>326</b> Dec 30 2020 04:00 PM	The neoclassical buildings along the danforth like the building that used to house the Nando's Chicken	n/a	The brick 2-4 story buildings with the stone lintels above the windows		The old theatres like the Danforth music hall and the Circle K at Greenwood.	n/a	n/a	n/a	n/a	n/a
<b>327</b> Dec 30 2020 02:54 PM	ALL buildings should be conserved/preserved!	n/a	4 lane car traffic	n/a	wide sidewalks	n/a	parking for cars	n/a	benches for seating	n/a
328 Dec 30 2020 02:21 PM	Anything older that 1950	n/a	n/a	n/a	n/a	n/a	n/a	n/a	n/a	n/a
<b>329</b> Dec 30 2020 01:27 PM	The Music Hall	n/a	n/a	n/a	n/a	n/a	n/a	n/a	n/a	n/a
<b>330</b> Dec 30 2020 01:03 PM	N to s	n/a	n/a	n/a	n/a	n/a	n/a	n/a	n/a	n/a
<b>331</b> Dec 30 2020 12:31 PM	Greek cultural identity	n/a	n/a	n/a	n/a	n/a	n/a	n/a	n/a	n/a
<b>332</b> Dec 30 2020 11:51 AM	music hall	n/a	basement bowling alley	n/a	n/a	n/a	n/a	n/a	n/a	n/a
<b>333</b> Dec 29 2020 10:22 PM	The churches, the catholic and Greek Orthodox churches along the Danforth.	n/a	The theater at Coxwell and Danforth	n/a	No facade should be removed! Clean up and enhanced but preserved.	n/a	Most of the banks at the corners should be preserved.	n/a	n/a	n/a
<b>334</b> Dec 29 2020 04:38 PM	don't restrict density by giving heritage status to mediocre architecture (which describes 95% of buildings on Danforth).	n/a	n/a	n/a	n/a	n/a	n/a	n/a	n/a	n/a
<b>335</b> Dec 29 2020 04:07 PM	Eastminster United Chruch	n/a	Danforth Music Hall	n/a	Holy name parish	n/a	Series of parks north of danforth along subway line	n/a	Roxy Theatre/Tim Horton at Greenwood	n/a
<b>336</b> Dec 29 2020 02:12 PM	TTC subways stations as community gathering places, not just transit points.	n/a	The beautiful parks, Withrow and Riverdale Parks, plus the treasured small green spaces and small playgrounds and parkettes that become "backyard" for people in apartments, especially children.	n/a	The old churches, I suppose, although they seem like empty shells sometimes.	n/a	Schools and daycares	n/a	Small storefront retail. Walkable marketing district. A farmer's market. Many of us are concerned that small businesses, although much appreciated, will not survive the covid-19 lockdown periods. They define the character of the neighbourhood.	n/a

Respondents	Response Date	1.	Tags	2.	Tags2	3.	Tags3	4.	Tags4	5.	Tags5
337	Dec 29 2020 01:04 PM	all churches	n/a	Alexander the great square	n/a	RBC at Pape/Danforth	n/a	CIBC at Broadview/Danf orth	n/a	n/a	n/a
		Buildings (at least the		Bilingual signages							-
338	Dec 29 2020 11:24 AM	facade) over 40 years old	n/a	(English & Greek)	n/a	n/a	n/a	n/a	n/a	n/a	n/a
339	Dec 29 2020 10:56 AM	Danforth Music Hall	n/a	n/a	n/a	n/a	n/a	n/a	n/a	n/a	n/a
340	Dec 29 2020 10:07 AM	Churches	n/a	Buildings with a heritage designation	n/a	n/a	n/a	n/a	n/a	n/a	n/a
341	Dec 29 2020 09:35 AM	history of Broadview Ave has been forgotten	n/a	n/a	n/a	n/a	n/a	n/a	n/a	n/a	n/a
342	Dec 28 2020 08:18 PM	Buildings constructed before WWI, where feasible	n/a	n/a	n/a	n/a	n/a	n/a	n/a	n/a	n/a
343	Dec 27 2020 12:34 PM	Danforth music Hall	n/a	The theatre that's now a Tim's near Greenwood	n/a	n/a	n/a	n/a	n/a	n/a	n/a
344	Dec 27 2020 12:23 PM	Church(es)	n/a	Music hall(s) / theatres	n/a	Broadview public washroom	n/a	Coxwell ttc yard (may be just outside study area) and other former ttc buildings	n/a	n/a	n/a
345	Dec 26 2020 01:33 PM	Playter Building	n/a	RBC at Pape	n/a	n/a	n/a	n/a	n/a	n/a	n/a
346	Dec 26 2020 11:32 AM	Buildings with character	n/a	n/a	n/a	n/a	n/a	n/a	n/a	n/a	n/a
347	Dec 26 2020 10:42 AM	exterior of old buildings should be preserved	n/a	parks should be maintained	n/a	parkettes should be sesonally decorated	n/a	n/a	n/a	n/a	n/a
348	Dec 21 2020 04:18 PM	The Royal bank at the corner of pape and Danforth, and the former scotia bank	n/a	The old Victorian the toronto Public library is in Danforth/Coxwell	n/a	All the parks and Parkettes	n/a	n/a	n/a	n/a	n/a
	Dec 21 2020 12:03 PM	Danforth TTC Garage	n/a	Toronto Public Library	n/a	Robertson Parkette	n/a	n/a	n/a	n/a	n/a
350	Dec 20 2020 08:31 PM	As above.	n/a	n/a	n/a	n/a	n/a	n/a	n/a	n/a	n/a
351	Dec 19 2020 02:52 PM	Broadview Manor, 80 Danforth	n/a	The Carrot Common	n/a	(What is now) GoodLife Fitness at Danforth and Pape	n/a	The Danforth Music Hall	n/a	Madinah Masjid	n/a
352	Dec 18 2020 05:20 PM	Danforth music hall	n/a	The church on the corner of Gough	n/a	n/a	n/a	n/a	n/a	n/a	n/a
353	Dec 18 2020 02:03 PM	the churches and their changing roles	n/a	n/a	n/a	n/a	n/a	n/a	n/a	n/a	n/a
354	Dec 17 2020 10:13 PM	Danforth Music Hall	n/a	Playter building (SE corner of Broadview/Danforth)	n/a	The churches	n/a	CIBC bank building	n/a	n/a	n/a

Respondents R	esponse Date	1.	Tags	2.	Tags2	3.	Tags3	4.	Tags4	5.	Tags5
<b>355</b> D	ec 17 2020 09:20 PM	All churches	n/a	CIBC @ Danforth & Broadview	n/a	Danforth Music Hall	n/a	Most of the original brick two story buildings from Danforth to he Music Hall	n/a	Royal bank of Canada @ Pape, etc.	n/a
		buildings with historical									
<b>356</b> D	ec 15 2020 10:05 PM	importance	n/a	n/a	n/a	n/a	n/a	n/a	n/a	n/a	n/a
257	15 2020 02:22 DM	small apartment buildings	n/o	n/a	2/2	n/a	2/2	2/2	n/a	n/o	2/2
	ec 15 2020 02:23 PM ec 14 2020 08:55 PM	already here!	n/a n/a	n/a n/a	n/a n/a	n/a n/a	n/a n/a	n/a n/a	n/a n/a	n/a n/a	n/a n/a
350 D	ec 14 2020 06.55 PW	Parks and squares	п/а	П/а	п/а	place it in a more	II/a	п/а	п/а	II/a	II/a
<b>359</b> D	ec 14 2020 08:49 PM	Showing a back story	n/a	making it very appealing	n/a	public area	n/a	n/a	n/a	n/a	n/a
<b>360</b> D	ec 14 2020 07:31 PM	Older buildings	n/a	Greentown restaurants	n/a	n/a	n/a	n/a	n/a	n/a	n/a
<b>361</b> D	ec 14 2020 08:21 AM	NO ANSWER	n/a	n/a	n/a	n/a	n/a	n/a	n/a	n/a	n/a
<b>362</b> D	ec 13 2020 10:04 PM	Their essence.	n/a	n/a	n/a	n/a	n/a	n/a	n/a	n/a	n/a
	ec 13 2020 09:41 PM	Danforth Music Hall	n/a	n/a	n/a	n/a	n/a	n/a	n/a	n/a	n/a
<b>364</b> D	ec 13 2020 07:50 PM	Not sure	n/a	n/a	n/a	n/a	n/a	n/a	n/a	n/a	n/a
<b>365</b> D	ec 13 2020 04:28 PM	If you plan on tearing down anything built before 1945, keep the facade intact to keep the charm of the Danforth	n/a	n/a	n/a	n/a	n/a	n/a	n/a	n/a	n/a
		There's a 19C farmhouse that now looks onto the alley and backs of stores but it once looked onto the Danforth. Can't remember				early streetcar suburb apartment buildings/space suitable for single women entering workforce in early					
<b>366</b> D	ec 13 2020 04:11 PM	exact location	n/a	theatres/music halls	n/a	20C	n/a	n/a	n/a	n/a	n/a
367 D	ec 13 2020 11:25 AM	Danforth Music Hall	n/a	Alexander the Great Parkette	n/a	All of the older churches along danforth from Broadview to Pape (Eastminster etc)	n/a	Would love to see the former St Louis BBQ concerted back to an open air market like the archival picture above	n/a	Carrot Common	n/a
	ec 13 2020 10:31 AM	All of them	n/a	n/a	n/a	n/a	n/a	n/a	n/a	n/a	n/a
<b>500</b> B	00 10 2020 10.017 W	Would have to look at	11/4	11/4	71/4	11,0	11/4	11/4	11/4	11,4	71/4
	ec 12 2020 10:00 PM	streetscape map	n/a	To identify buildings	n/a	n/a	n/a	n/a	n/a	n/a	n/a
<b>370</b> D	ec 12 2020 09:32 PM	Anything built before 1945.	n/a	n/a	n/a	n/a	n/a	n/a	n/a	n/a	n/a
<b>371</b> D	ec 12 2020 05:07 PM	Churches	n/a	Banks	n/a	Lowrise retail	n/a	Quiet neighborhood n and s of Danforth	n/a	n/a	n/a

Respondents Response Date	1.	Tags	2.	Tags2	3.	Tags3	4.	Tags4	5.	Tags5
	The Churches, all of them,				the row of stores,					
	even if they are converted to		the Royal Bank building		south side, from		the Danforth			
<b>372</b> Dec 12 2020 02:35 PM	condos	n/a	at Pape	n/a	bowden heading east	n/a	Music Hall	n/a	n/a	n/a
<b>373</b> Dec 12 2020 01:39 PM	Many small buildings	n/a	n/a	n/a	n/a	n/a	n/a	n/a	n/a	n/a
	Any of the older buildings									
	should be kept or at least the									
<b>374</b> Dec 12 2020 01:25 PM	facades	n/a	n/a	n/a	n/a	n/a	n/a	n/a	n/a	n/a
			Adding new buildings to							
			this area will forever							
075 Day 40 0000 04:45 DM	Anything built prior to 1980	1	destroy what most of us	/ -	1 -	1	1-	/ -	1-	
<b>375</b> Dec 12 2020 01:15 PM	should be kept.	n/a	hold dear to this area.	n/a	n/a	n/a	n/a	n/a	n/a	n/a
	Preserve selected sections		Preserve key buildings							
<b>376</b> Dec 12 2020 12:27 PM	of traditional streetfront.	n/a	(don't know enough to select them.)	n/a	n/a	n/a	n/a	n/a	n/a	n/a
377 Dec 12 2020 12:27 PM	churches	n/a	n/a	n/a	n/a	n/a	n/a	n/a	n/a	n/a
378 Dec 12 2020 11:20 AM	churches	n/a	bank facades	n/a	unique architecture	n/a	n/a	n/a	n/a	n/a
379 Dec 12 2020 11:10 AM	As many as possible!	n/a	n/a	n/a	n/a	n/a	n/a	n/a	n/a	n/a
380 Dec 12 2020 09:49 AM	Historic bank buildings	n/a	Church buildings	n/a	Parks	n/a	n/a	n/a	n/a	n/a
<b>360</b> Dec 12 2020 09.49 AW	Maintaining connection to	II/a	Charci ballaligs	11/a	rains	II/a		II/a	II/a	II/a
	the land. Markets and green		Maintaining/strengthening		Maintaining and					
<b>381</b> Dec 12 2020 09:25 AM	spaces.	n/a	multi faith respect.	n/a	expanding parkettes	n/a	n/a	n/a	n/a	n/a
661 DCG 12 2020 GG.20 / IIVI	at least keepsake of the	TI/ CI	maia raidi respect.	11/4	expanding parkettes	TI/G	TI/G	ΠII	11/4	TI/G
	beautiful façades and									
	incorporate them in new		new builds should speak							
<b>382</b> Dec 12 2020 09:21 AM	builds	n/a	to our souls	n/a	n/a	n/a	n/a	n/a	n/a	n/a
		-			the first settlers					
					buildings (if still in					
383 Dec 12 2020 09:18 AM	Churches	n/a	the "Greek connections"	n/a	existence)	n/a	the Pubs	n/a	hight of buildings!!!	n/a
384 Dec 12 2020 07:17 AM	Danforth music hall	n/a	n/a	n/a	n/a	n/a	n/a	n/a	n/a	n/a
<b>385</b> Dec 12 2020 12:35 AM	The Catholic church at Pape	n/a	n/a	n/a	n/a	n/a	n/a	n/a	n/a	n/a
					Some image of the		Greek			
			Building SE corner of		traditional two storey		orthodox			
386 Dec 12 2020 12:25 AM	Danforth music hall	n/a	broadview and danforth	n/a	storefronts	n/a	church	n/a	Greektown	n/a
	Early settlement, Greek						Connection to		Any connection to	
	history in area, immigration,						the Brickworks		Aniskinabek or other	
	and the architecture of the				School development		and		indigenous groups	
<b>387</b> Dec 12 2020 12:19 AM	area - small town.	n/a	Mosque and churches,	n/a	as the area grew,	n/a	Todmorden,	n/a	first living here.	n/a
388 Dec 11 2020 11:09 PM	Music hall	n/a	n/a	n/a	n/a	n/a	n/a	n/a	n/a	n/a
389 Dec 11 2020 10:52 PM	See above	n/a	n/a	n/a	n/a	n/a	n/a	n/a	n/a	n/a
							Use your			
	<b>D</b>				The ones that are		inspectors or			
200 Da - 44 0000 40 40 DM	Read above and do your	-1-	Designate the most	-1-	designated you must		hire somedo		n / n	-1-
390 Dec 11 2020 10:48 PM	home work.	n/a	important.	n/a	respect.	n/a	we have any?	n/a	n/a	n/a
<b>391</b> Dec 11 2020 10:31 PM	None	n/a	n/a	n/a	n/a	n/a	n/a	n/a	n/a	n/a

Respondents	Response Date	1.	Tags	2.	Tags2	3.	Tags3	4.	Tags4	5.	Tags5
		No more churches or funeral									
		homes on the main street.									
		They are not cultural in									
		modern times. They can				Danforth before		My favorite			
		easily be build on roads like				Coxwell to Victoria		area is from		My second favorite	
		pape or greenwood or				Park including Mall		before Chester		area is from	
	Dec 11 2020 10:25 PM	coswell	n/a	Broadview to Donlands	n/a	and gas station.	n/a	to Donlands	n/a	Broadview to Bowden	-
393	Dec 11 2020 10:18 PM	Churches	n/a	Music hall	n/a	Main Street character	n/a	n/a	n/a	n/a	n/a
						Building at the south-		Holy Name			
						east corner of		Church at			
004	D 44 0000 00-E4 DM	Royal Bank at Pape and		The Marrie Hell		Broadview and		Gough and	1	/ -	/ -
394	Dec 11 2020 09:51 PM	Danforth	n/a	The Music Hall	n/a	Danforth	n/a	Danforth	n/a	n/a	n/a
								Distan		Bloor Viaduct	
205	D 44 0000 00:07 DM	Diversidada Daule	/-	Danfarth Music Hall	-1-	O		Playter		connection to	/
	Dec 11 2020 09:37 PM	Riverdale Park	n/a	Danforth Music Hall	n/a	Carrot Commons	n/a	Farmhouse	n/a	downtown Toronto	n/a
396	Dec 11 2020 09:24 PM	Churches	n/a	Greek town features	n/a	n/a	n/a	n/a	n/a	n/a	n/a
207	D 44 0000 00:04 DM	Again, see the EY Historical	/-	n /n	-1-	-1-		- la		1	/
397	Dec 11 2020 09:24 PM	society's work.	n/a	n/a	n/a	n/a	n/a	n/a	n/a	n/a	n/a
								Habi Mana		lots of restaurants	
				Ico an line near to the		Cracktown factures		Holy Name		and small	
200	Doc 44 2020 00:00 DM	Allemby/Devey The stre	2/2	keep/improve the	2/2	Greektown features	n/a	Church and	n/o	independent	2/2
	Dec 11 2020 09:08 PM	Allenby/Roxy Theatre	n/a	Coxwell Parkette	n/a	along the Danforth	n/a	School	n/a	businesses	n/a
	Dec 11 2020 09:01 PM	Danforth Music Hall	n/a	the "Roxy"	n/a	Churches	n/a	n/a	n/a	n/a	n/a
400	Dec 11 2020 08:35 PM	Old bank buildings	n/a	Churches	n/a	n/a	n/a	n/a	n/a	n/a	n/a
				The Creek Orthodox		The three churches		Alexander the		The parkettes	
404	Dec 11 2020 08:34 PM	The Carrot Common	n/o	The Greek Orthodox	n/o	near the Carrot Common	n/o	Alexander the	n/o	running north of the Danforth	n/o
401	Dec 11 2020 06.34 PW	Greek town - its loved	n/a	church	n/a	Common	n/a	Greek parkette	II/a	Daniorin	n/a
402	Dec 11 2020 08:30 PM	around the world.	n/a	n/a	n/o	n/a	n/a	n/a	n/o	n/a	n/a
402	Dec 11 2020 06.30 PW		II/a	II/a	n/a	this is not a cookie	II/a	II/a	n/a	II/a	II/a
403	Dec 11 2020 08:25 PM	Buildings with continued use through the decades	n/a	old bank buildings	n/a	cutter issue	n/a	n/a	n/a	n/a	n/a
403	Dec 11 2020 06.25 PW	Old bank I think - now yoga	II/a	old bank buildings	II/a	Greek Plaza -	II/a	II/a	II/a	II/a	II/a
404	Dec 11 2020 08:06 PM	studio on south east corner	n/a	Catholic church	n/a	Alexandra?	n/a	n/a	n/a	n/a	n/a
404	Dec 11 2020 06.00 PW	Studio on South east come	II/a	Catholic Church	II/a	The litte art deco	II/a	II/a	II/a	II/a	II/a
				The small-sized							
405	Dec 11 2020 04:03 PM	The little brick storefronts	n/a	storefronts	n/a	features in many buildings	n/a	n/a	n/a	n/a	n/a
	Dec 11 2020 04:00 FM	Church of the Holy Name	n/a	Madinah Masjid	n/a	n/a	n/a	n/a	n/a	n/a	n/a
400	DEC 11 2020 12.00 FIVI	Charter or the Hory Marile	11/4	Block with Allan's and	11/a	IIIa	11/a	II/a	11/a	ıııa	11/a
407	Dec 11 2020 12:41 PM	Music Hall	n/a	the Dora Que.	n/a	n/a	n/a	n/a	n/a	n/a	n/a
407	D60 11 2020 12.41 FW	IVIUSIC I Idii	11/4	ווופ טטומ עמכ.	11/a	II/a	II/a	II/a	11/4	II/a	11/a
		divsersity of		keep "ghost signs" on							
408	Dec 11 2020 10:56 AM	building/facade/roof shapes	n/a	brick walls when possible	n/a	n/a	n/a	n/a	n/a	n/a	n/a
400	DCC 11 2020 10.30 AIVI	Music Hall, churches, Greek	11/4	prior walls writer possible	11/a	II/a	11/4	11/4	11/a	II/a	11/a
400	Dec 10 2020 08:29 PM	heritage,	n/a	n/a	n/a	n/a	n/a	n/a	n/a	n/a	n/a
403	DCC 10 2020 00.29 F W	nonaye,	11/a	II/Q	11/a	II/a	II/a	11/4	11/4	11/a	11/4

Re	spondents Response Date	1.	Tags	2.	Tags2	3.	Tags3	4.	Tags4	5.	Tags5
		old banks (please don't let Money Mart take over historic buildings as on									
	<b>410</b> Dec 10 2020 07:10 PM	Monarch Park)	n/a	churches & schools	n/a	small local shops	n/a	Parkettes	n/a	Danforth Music Hall	n/a
	<b>411</b> Dec 10 2020 06:35 PM	Some of the churches  Older buildings should be restored to their original	n/a	n/a	n/a	n/a	n/a	n/a	n/a	n/a	n/a
	<b>412</b> Dec 10 2020 04:44 PM	condition on the street facing sides with the removal of out-of-character stucco finishes, modern windows and original trim, building caps and other architectural features returned.	n/a	n/a	n/a	n/a	n/a	n/a	n/a	n/a	n/a
	413 Dec 10 2020 04:24 PM	Buildings	n/a	Landmarks	n/a	n/a	n/a	n/a	n/a	n/a	n/a
	414 Dec 10 2020 03:51 PM	danforth music hall	n/a	taste of the Danforth	n/a	Greektown	n/a	Danforth pizza house	n/a	danforth bowl	n/a
	<b>415</b> Dec 10 2020 03:24 PM	Religious institutions.	n/a	n/a	n/a	n/a	n/a	n/a	n/a	n/a	n/a
	<b>416</b> Dec 10 2020 12:01 PM	above store living space	n/a	retail & restaurants	n/a	n/a	n/a	n/a	n/a	n/a	n/a
	<b>417</b> Dec 10 2020 11:54 AM	all older buildings	n/a	the churches	n/a	the green spaces	n/a	n/a	n/a	n/a	n/a
	<b>418</b> Dec 10 2020 10:58 AM	All of the unique designs & details	n/a	overall view across the area, downtown, city as a whole	n/a	n/a	n/a	n/a	n/a	n/a	n/a
	<b>419</b> Dec 10 2020 09:27 AM	the local corner market stores	n/a	n/a	n/a	n/a	n/a	n/a	n/a	n/a	n/a
	<b>420</b> Dec 09 2020 08:17 PM	Danforth Music Hall	n/a	Carrot Commons	n/a	Small retail spaces with separate entrances (rather than huge stores like the Shoppers near Broadview)	n/a	Lots of beautiful places of worship along that stretch	n/a	n/a	n/a
	<b>421</b> Dec 09 2020 07:11 PM	Historic former movie theatres (Danforth Music Hall, Goodlife Gym)	n/a	TTC building at Danforth/Coxwell (New police station?)	n/a	Parkettes/seating areas	n/a	Family-run restaurants/caf es with patios are symbolic	n/a	n/a	n/a
		All historic buildings should									
	<b>422</b> Dec 09 2020 06:24 PM	be preserved	n/a	n/a	n/a	n/a	n/a	n/a	n/a	n/a	n/a
	<b>423</b> Dec 09 2020 03:42 AM	Architecture	n/a	n/a	n/a	n/a	n/a	n/a	n/a	n/a	n/a
	<b>424</b> Dec 08 2020 10:42 PM	Talk to the experts!	n/a	n/a	n/a	n/a	n/a	n/a	n/a	n/a	n/a
	<b>425</b> Dec 08 2020 09:22 PM	Greektown	n/a	Danforth Music Hall	n/a	n/a	n/a	n/a	n/a	n/a	n/a
	<b>426</b> Dec 08 2020 09:20 PM	Danforth Music Hall	n/a	Carrot Common	n/a	Church of the Holy Name	n/a	Royal Bank of Canada (Danforth/Pape)	n/a	n/a	n/a
	<b>427</b> Dec 08 2020 07:23 PM	Carrot Common	n/a	Detroit eatery	n/a	n/a	n/a	n/a	n/a	n/a	n/a

Respondents Response Date	1.	Tags	2.	Tags2	3.	Tags3	4.	Tags4	5.	Tags5
	don't take away live lanes of									
<b>428</b> Dec 08 2020 06:46	PM traffic	n/a	n/a	n/a	n/a	n/a	n/a	n/a	n/a	n/a
	NW corner of Danforth and									
<b>429</b> Dec 08 2020 03:53	PM Logan	n/a	Carrot Common	n/a	Theatres	n/a	n/a	n/a	n/a	n/a
			Greek Orthodox Church		Architecturally interesting low rise buildings 80 plus					
<b>430</b> Dec 08 2020 02:07	PM Alex the Great fountain	n/a	on Gough	n/a	years	n/a	n/a	n/a	n/a	n/a
<b>431</b> Dec 08 2020 12:55	PM Danforth Music Hall	n/a	99 Danforth	n/a	n/a	n/a	n/a	n/a	n/a	n/a
<b>432</b> Dec 08 2020 11:03	THE DANFORTH MUSIC AM HALL	n/a	BUILDINGS WHOSE HISTORIES WE KNOW	n/a	n/a	n/a	n/a	n/a	n/a	n/a
<b>433</b> Dec 07 2020 08:41		Church es	walkability	n/a	access to transit	n/a	n/a	n/a	n/a	n/a
<b>434</b> Dec 07 2020 05:59	Archeological remains of First Nations peoples and PM artifacts.	n/a	The homes of the first immigrant colonial settlers.	n/a	The older retail stores.	n/a	Parks.	n/a	Parkettes.	n/a
435 Dec 07 2020 05:51	PM don't know but essentially all	n/a	n/a	n/a	n/a	n/a	n/a	n/a	n/a	n/a
	That very large church in	Church		Danforth Music						
<b>436</b> Dec 07 2020 05:08		es	Danforth Music Hall	Hall	n/a	n/a	n/a	n/a	n/a	n/a
<b>437</b> Dec 07 2020 05:06	PM the mosque near donlands	n/a Danfort	n/a	n/a	n/a	n/a	n/a	n/a	n/a	n/a
<b>438</b> Dec 07 2020 02:36	PM Danforth Music Hall	h Music Hal Danfort h Music	Allen's pub	n/a	n/a	n/a	n/a	n/a	n/a	n/a
<b>439</b> Dec 07 2020 02:24	PM The Danforth Music Hall	Hal	n/a	n/a	n/a	n/a	n/a	n/a	n/a	n/a
<b>440</b> Dec 07 2020 02:11		n/a	Music Hall	Danforth		n/a	Allenby Theater		n/a	n/a
<b>441</b> Dec 07 2020 11:37	ANYTHING THAT IS MORE AM THAN SIXTY YEARS OLD	n/a	NO MORE THEATRES CONVERTED TO TIM HORTONS	n/a	A CHRONOLOGY OF PEOPLES THAT POPULATE THE AREA	n/a	n/a	n/a	n/a	n/a
<b>442</b> Dec 07 2020 11:26	AM Terra cotta facades	n/a	Century Bldgs	n/a	n/a	n/a	n/a	n/a	n/a	n/a
<b>443</b> Dec 07 2020 07:33	AM All church buildings	Church es	RBC bank building at Danforth and Pape	n/a	Red brick construction	n/a	n/a	n/a	n/a	n/a
<b>444</b> Dec 07 2020 06:51	AM Historic buildings	n/a	Parks	n/a	n/a	n/a	n/a	n/a	n/a	n/a
<b>445</b> Dec 06 2020 08:52	•	Church	Bank on corner of Paper and Danforth	n/a	St Barnabas church	n/a	Greenwood to Coxwell north side brown brick	n/a	Alexander the Great Parkette	n/a
<b>446</b> Dec 06 2020 08:32	Holy Names Church is so beautiful, a landmark along PM the street	Church es	Alexander Parkette is delightful as a public square	n/a	The Mosque is so important to the area	n/a	n/a	n/a	n/a	n/a

Respondents	Response Date	1.	Tags	2.	Tags2	3.	Tags3	4.	Tags4	5.	Tags5
				Any building over 100							
4.47	D 00 0000 00 07 DM	Observations		years old should be		1-	/ -	1-	1	1-	1-
447	Dec 06 2020 08:27 PM	Churches	es	researched	n/a	n/a	n/a	n/a	n/a	n/a	n/a
			Danfort								
			n Music								
448	Dec 06 2020 07:33 PM	The Music Hall	Hal	Don't know any others!	n/a	n/a	n/a	n/a	n/a	n/a	n/a
		old churches, Madina		,							
		Masjid, facades with		it is a real shame when							
		interesting architectural	Church	an interesting facade is							
449	Dec 06 2020 07:26 PM	features	es	covered with stucco	n/a	n/a	n/a	n/a	n/a	n/a	n/a
450	D 00 0000 04 54 DM			Family run restaurants	,				,		
450	Dec 06 2020 04:54 PM	Church's	es	and businesses	n/a	n/a	n/a	n/a	n/a	n/a	n/a
			Church		Danforth Music						
451	Dec 06 2020 04:17 PM	Holy Name Church	es	Music Hall	Hall	Allenbys	n/a	n/a	n/a	n/a	n/a
401	DCC 00 2020 04.17 1 W	Not knowing any specific	03	Wasio Hali	I Idii	Alleribys	II/a	11/4	II/a	TI/A	II/a
		buildings, I would say keep									
		all historical buildings, areas									
452	Dec 06 2020 04:02 PM	and features intact.	n/a	n/a	n/a	n/a	n/a	n/a	n/a	n/a	n/a
		Bank at Danforth and		Royal Bank at Danforth				Danforth Music			
453	Dec 06 2020 03:18 PM	Broadview	n/a	and Pape	n/a	All churches	n/a	Hall	n/a	n/a	n/a
		Let the historical/ heritage									
454	Dag 06 2020 02:04 DM	society present options for	2/2	2/2	2/2	n/a	2/2	n/o	2/2	n /o	2/2
	Dec 06 2020 03:04 PM Dec 06 2020 03:01 PM	public discussion Facades	n/a n/a	n/a Small scale retail	n/a n/a	n/a Wide sidewalks	n/a n/a	n/a n/a	n/a n/a	n/a n/a	n/a n/a
	Dec 06 2020 03:01 PM	Traditional street scape	n/a	No high rises	n/a	n/a	n/a	n/a	n/a	n/a	n/a
430	Dec 00 2020 02.43 1 W	the buildings on the north	II/a	No nigri rises	II/a	11/a	II/a	II/a	II/a	11/a	II/a
		and south east corners of						the Alexander			
457	Dec 06 2020 02:39 PM	Danforth and Broadview	n/a	all the churches	n/a	the Allen music hall	n/a	parkette	n/a	n/a	n/a
			Church								
458	Dec 06 2020 02:32 PM	churches in the area	es	layout of Greektown	n/a	n/a	n/a	n/a	n/a	n/a	n/a
			Church								
459	Dec 06 2020 02:14 PM	All the churches	es	older retail facades	n/a	n/a	n/a	n/a	n/a	n/a	n/a
		theatres (before they all									
460	Doo 06 2020 02:11 DM	disappear or are converted into mini-marts)	n/o	2/2	n/o	n/o	2/0	n/o	n/o	n/o	n/o
460	Dec 06 2020 02:11 PM	into mini-marts)	n/a Danfort	n/a	n/a	n/a	n/a	n/a	n/a	n/a	n/a
			h								
			Music								
461	Dec 06 2020 02:05 PM	Danforth music hall	Hal	all of the older buildings	n/a	n/a	n/a	n/a	n/a	n/a	n/a
								permanent			
			Danfort	low-rise with historical				memorials for			
			h	architecture (at least		recongition of		thise lost to			
400	D == 00 0000 04:50 DM	Daniforth married Liell		keep the integrity of the	-1-	historical people or		violence or	- /-	10.10	
462	Dec 06 2020 01:58 PM	Danforth music Hall.	Hal	front of these buildings.	n/a	events.	n/a	other events.	n/a	n/a	n/a

Respondents Response Date	1.	Tags	2.	Tags2	3.	Tags3	4.	Tags4	5.	Tags5
	restore the Odeon Danforth	Danfort								
	Theatre - 635 Danforth Ave -						Danforth music			
	make it into a place like the		sunland fruit market and		Percy waters florist		hall & the		Any greek business	
<b>463</b> Dec 06 2020 01:26 PM	royal	Hal	similar buildings	n/a	and similar buildings	n/a	palace theatre	n/a	should be supported	n/a
444 B	Integrate new residential	,	Maintain heritage	,	Rezone land - no car	,		,		,
<b>464</b> Dec 06 2020 12:31 PM	where available	n/a	buildings	n/a	dealerships	n/a	n/a	n/a	n/a	n/a
<b>465</b> Dec 06 2020 12:11 PM	I'm not sure	n/a	n/a	n/a	n/a	n/a	n/a	n/a	n/a	n/a
		Danfort					The West			
		N Music	The Church of Depart and		The old bank		The Yoga			
<b>466</b> Dec 06 2020 12:04 PM	the Danforth Music Hall	Music Hal	The Church at Paper and Danforth	n/a	buildings	n/a	Sanctuary building	n/a	n/a	n/a
400 Dec 00 2020 12.04 F W	Any building over 100 years	ı ıaı	Daniorui	II/a	buildings	II/a	building	II/a	II/a	II/a
<b>467</b> Dec 06 2020 12:00 PM	old	n/a	n/a	n/a	n/a	n/a	n/a	n/a	n/a	n/a
401 Dec 00 2020 12.00 1 W	Old	TI/G	II/α	TI/ CI	any interesting old	11/G	pape/danforth,	II/G	11/4	Π/α
					buildings built for		northeast		logan/danforth,	
<b>468</b> Dec 06 2020 11:47 AM	broadview/danforth bank	n/a	coxwell, danforth bank	n/a	Greek community	n/a	corner	n/a	northeast corner	n/a
		Danfort				1.0				1.0
		h								
		Music								
<b>469</b> Dec 06 2020 11:45 AM	Dan forth music hall	Hal	n/a	n/a	n/a	n/a	n/a	n/a	n/a	n/a
			buildings with historic							
			significance (what							
			happened to the							
			Farmhouse should never							
			have been allowed- the							
			addition and especially							
<b>470</b> Dec 06 2020 09:36 AM	buildings +100 years	n/a	the wall)	n/a	n/a	n/a	n/a	n/a	n/a	n/a
		Danfort			T1 : (1 (					
		n Maria			The movie theater		Changes in		How the car took	
474 Dog 06 2020 00:06 AM	Denforth Music Hall	Music	Carrot Common	2/2	near Greenwood	n/o	how people	n/o	over and is finally	nlo
<b>471</b> Dec 06 2020 09:06 AM	Danforth Music Hall	Hal Danfort	Carrot Common	n/a	that's now a Timmy's	п/а	buy food	n/a	being put in its place	n/a
		h								
		Music			I can't think of any					
<b>472</b> Dec 06 2020 09:01 AM	Danforth music hall	Hal	Alexander parkette	n/a	other buildings	n/a	n/a	n/a	n/a	n/a
500 00 2020 00.017 W	Churchesresist	Church	, acturact paritotto	. I, G	and bandings	. I, G	.,, G	. 17 G	4	. ,, \
<b>473</b> Dec 06 2020 08:58 AM	conversion to condos	es	n/a	n/a	n/a	n/a	n/a	n/a	n/a	n/a
474 Dec 06 2020 08:43 AM	As many as possible	n/a	n/a	n/a	n/a	n/a	n/a	n/a	n/a	n/a
	Small one-family dwellings.									
	For example cottages. Do									
	not allocate more land to be									
	used as a car/truck parking									
<b>475</b> Dec 06 2020 06:12 AM	lot. Enough already!	n/a	n/a	n/a	n/a	n/a	n/a	n/a	n/a	n/a
	Unfortunately, I am not									
	familiar with this, but older									
	buildings should also be									
	condiered for transformation	,		,	,		,	,		
<b>476</b> Dec 06 2020 12:46 AM	within.	n/a	n/a	n/a	n/a	n/a	n/a	n/a	n/a	n/a

Respond	dents Response Date	1.	Tags	2.	Tags2	3.	Tags3	4.	Tags4	5.	Tags5
	<b>477</b> Dec 05 2020 10:55 PM	Rebuild	n/a	Rebuild	n/a	Rebuild	n/a	Rebuild	n/a	Rebuild	n/a
		Older houses of worship, ie Eastminster, St Barnabas,	Church								
	<b>478</b> Dec 05 2020 08:44 PM	plus Madinah Masjid	es	n/a	n/a	n/a	n/a	n/a	n/a	n/a	n/a
	<b>479</b> Dec 05 2020 08:29 PM	Pretty much any church (St. Barnaby, Eastminster, numerous others)	es	Prominent places such as Danforth Music Hall, Danforth Public Library	Danforth Music Hall	Old shops - brickwork is amazing thing, not to be demolished	n/a	All statues, lamp-posts	n/a	All parks	n/a
	400 Dag 05 2020 07:44 DM	Danfarth Music Hall	Danfort h Music		n/a		2/2		n/a	n/a	70/0
	<b>480</b> Dec 05 2020 07:44 PM	Danforth Music Hall cultural institututions. Old radio stations. Venues.	Hal	Allenby Theatre	n/a	n/a	n/a	n/a	n/a	n/a	n/a
	<b>481</b> Dec 05 2020 05:00 PM	Community gather spaces.	n/a	n/a	n/a	n/a	n/a	n/a	n/a	n/a	n/a
	<b>482</b> Dec 05 2020 04:16 PM	all original 2 story buildings	n/a	original buildings in intersections	n/a	churches	n/a	original Terminal restaurant at Coxwell & Danforth	n/a	n/a	n/a
						All 2-3 storey mixed-		,	,	,	
	<b>483</b> Dec 05 2020 03:34 PM	Green spaces	n/a	Greek street signs	n/a	use buildings	n/a	n/a	n/a	n/a	n/a
	<b>484</b> Dec 05 2020 02:47 PM	Older buildings need to be retained, upgraded so we don't lose the character of the street.	n/a	It's a people-friendly areacan't lose that.	n/a	n/a	n/a	n/a	n/a	n/a	n/a
	<b>485</b> Dec 05 2020 02:16 PM	None. There is no architecture of any value.	n/a	n/a	n/a	n/a	n/a	n/a	n/a	n/a	n/a
	<b>486</b> Dec 05 2020 01:28 PM	already buildings have been razed, ie, the funeral home for the Shoppers Drugmart	n/a	all of the older storefronts should be maintained	n/a	do we need to redo and demolish the atmosphere of the area	n/a	n/a	n/a	n/a	n/a
	<b>487</b> Dec 05 2020 12:50 PM	2 churches near Chester; Church near Pape Ave.; older shops there are several. The parkette near Logan Ave Withrow Park; old bank buildings	Church es	n/a	n/a	n/a	n/a	n/a	n/a	n/a	n/a
	701 DCC CC 2020 12.00 1 W	old ballit ballatings	0.0	11/4	11/4	TI/ C	11/4	11/4	11/4	11/G	TI/CI
	<b>488</b> Dec 05 2020 12:43 PM	Broadview to Pape looks like a European street For those that cannot afford going to Greece, Italy or France, this is the 2nd best thing. thos	n/a	Once you illiminate or change this, it no longer has this look.	n/a	You must then find a street in the area and support it to transfer this look.	n/a	As people love nature, they love patios, they love community	n/a	n/a	n/a
	<b>489</b> Dec 05 2020 12:40 PM	Jones Cemetery	n/a	n/a	n/a	n/a	n/a	n/a	n/a	n/a	n/a
		Blocks of fairly uniform 'fabric' buildings with		Churches, Mosque, theatres, Carrot	,						
	<b>490</b> Dec 05 2020 12:33 PM	apartments of shops.	n/a	Common, Corner banks	n/a	n/a	n/a	n/a	n/a	n/a	n/a

Respondents Response Date	1.	Tags	2.	Tags2	3.	Tags3	4.	Tags4	5.	Tags5
				Danforth						
404 Day 05 0000 40 00 DM	Factoriaistan Observat	Church	Danfanth Maraia I I all	Music	1	1-	1-	/ -	1-	/ -
<b>491</b> Dec 05 2020 12:28 PM	Eastminister Church	es	Danforth Music Hall		n/a	n/a	n/a	n/a	n/a	n/a
		Church		Danforth Music						
<b>492</b> Dec 05 2020 12:02 PM	All the churches	es	The Music Hall		n/a	n/a	n/a	n/a	n/a	n/a
		Danfort								
		h								
05 0000 44 50 444	5 6 11 44 1 11 11	Music		,		,	,	,		,
<b>493</b> Dec 05 2020 11:53 AM	Danforth Music Hall	Hal	n/a	n/a	n/a	n/a	n/a	n/a	n/a	n/a
<b>494</b> Dec 05 2020 11:38 AM	Buildings of architectural interest and history	n/a	Older bank buildings	n/a	n/a	n/a	n/a	n/a	n/a	n/a
204 Dec 00 2020 11.00 / (W	interest and history	Danfort	Older bank bandings	Π/α	II/a	II/G	11/4	11/4	11/4	TI/A
		h								
		Music								
<b>495</b> Dec 05 2020 11:13 AM	Danforth Music Hall	Hal	n/a	n/a	n/a	n/a	n/a	n/a	n/a	n/a
	Amy ald store fromt abould be		Historical facts paques or boards should be install							
	Any old store front should be incorporated into new		on some old buildings.							
	designs. we do not want a		we could have Danforth							
	wall of concrete and glass		historical walks in the							
<b>496</b> Dec 05 2020 10:53 AM	on the Danforth	n/a	summer	n/a	n/a	n/a	n/a	n/a	n/a	n/a
									TO's 2-storey	
407 Dec 05 2020 40:49 AM	Old hank buildings	n/o	Churches	n/o	Parkettes	nlo	Carrot Common	n/o	storefronts & patio	nla
<b>497</b> Dec 05 2020 10:48 AM <b>498</b> Dec 05 2020 10:11 AM	Old bank buildings	n/a n/a	n/a	n/a n/a	n/a	n/a n/a	n/a	n/a n/a	space n/a	n/a n/a
Dec 03 2020 10.11 AW	Hone	II/a	II/a	II/a	playter society	II/a	II/a	II/a	II/a	II/a
					building across from				church of the holy	
<b>499</b> Dec 05 2020 09:51 AM	music hall of course	n/a	cibc buliding	n/a	cibc	n/a	st barnabas	n/a	name	n/a
		Church								
<b>500</b> Dec 05 2020 09:07 AM	The big curches	es	n/a	n/a	n/a	n/a	n/a	n/a	n/a	n/a
			The history of this land is							
			racist. We don't need to preserve it, we need to							
<b>501</b> Dec 05 2020 08:32 AM	This isn't a priority to me	n/a	eradicate it	n/a	n/a	n/a	n/a	n/a	n/a	n/a
	constant a prosenty to the	Church								
<b>502</b> Dec 05 2020 08:27 AM	Churches	es	n/a	n/a	n/a	n/a	n/a	n/a	n/a	n/a
		Danfort								
		h								
<b>503</b> Dec 05 2020 07:05 AM	The Danforth music hall	Music Hal	Allen's	n/a	Carrot common	n/a	Sarah's cafe	n/a	n/a	n/a
Dec 03 2020 07.03 AIVI	THE DAINORN MUSIC HAII	ııaı	VIIGI1 2	11/a	All small scale	11/4	Salali S Cale	11/4	II/a	II/a
			Small Green grocers		'village' retail should					
<b>504</b> Dec 05 2020 06:54 AM	All historic buildings/facades	n/a	should be encouraged	n/a	be encouraged	n/a	n/a	n/a	n/a	n/a
		Church								
<b>505</b> Dec 05 2020 06:32 AM	Historical churches	es	Historical bank buildings	n/a	Bloor viaduct	n/a	n/a	n/a	n/a	n/a
<b>506</b> Dec 05 2020 12:29 AM	None	n/a	n/a	n/a	n/a	n/a	n/a	n/a	n/a	n/a

Respondents	Response Date	1.	Tags	2.	Tags2	3.	Tags3	4.	Tags4	5.	Tags5
	D 05 0000 40 00 414	Corners of Broadview and	,	,	,	,	,	,	,	,	,
507	Dec 05 2020 12:23 AM	Danforth.	n/a	n/a	n/a	n/a	n/a	n/a	n/a	n/a	n/a
		The existing 2 and 3 storey		Old movie/vaudville							
		shops and apartments that line the street and are what		houses and any other							
		has given the area its		arts establishments that		Parkettes above					
508	Dec 05 2020 12:18 AM	character.	n/a	are currently hidden.	n/a	subway.	n/a	n/a	n/a	n/a	n/a
	Dec 05 2020 12:08 AM	Whatever the experts say	n/a	n/a	n/a	n/a	n/a	n/a	n/a	n/a	n/a
	Dec 04 2020 10:23 PM	Mosque near donlands	n/a	n/a	n/a	n/a	n/a	n/a	n/a	n/a	n/a
0.10	200 0 1 2020 10.20 1 W	Mosque fredi demande	II/G	IIIu	TI/ G	TI/ C	TI/ G	11/4	11/4	TI/G	11/4
								Vincenzos,			
								Masellis, Plank			
								Rd Market, and			
			Danfort					the one near			
		Danforth Music, Roxy	h					Monarch Park			
		(what's left of it), Linsmore	Music	Eastminster, Holy Name,				Ave (I forget			
511	Dec 04 2020 10:19 PM	Tavern, Allen's,	Hal	the Mosque, etc	n/a	Carrot Common	n/a	the name).	n/a	n/a	n/a
			Danfort								
			h								
			Music								
512	Dec 04 2020 10:16 PM	Danforth Music Hall	Hal	n/a	n/a	n/a	n/a	n/a	n/a	n/a	n/a
			Church					Alexander the			
513	Dec 04 2020 10:10 PM	Pape and Danforth Church	es	Allenby Theatre	n/a	Danforth Music Hall	n/a	Great Parkette	n/a	The Only	n/a
			Danfort	The three church - east							
			h	minister, st Barnabas,		RBC at Pape , Scotia					
	D 04 0000 40 00 DM		Music	and the church on	,	bank branch at	,	440 Danforth -	,		,
	Dec 04 2020 10:08 PM	Danforth Music Hall	Hal	Gough and Danforth	n/a	Broadview	n/a	Pappas Grill	n/a	n/a	n/a
515	Dec 04 2020 09:59 PM	Greek	n/a	n/a	n/a	n/a	n/a	n/a	n/a	n/a	n/a
						old blocks with		D f 41- NA : -			
F40	D 04 0000 00:00 DM	all the end of hearter		all the salah alasmah as	/ -	apartments above &	/ -	Danforth Music		0	1-
516	Dec 04 2020 09:39 PM	all the old banks	n/a	all the old churches	n/a	retail on ground floor	n/a	Hall	n/a	Carrot Common	n/a
		There are several heritage		The old theatre that is		Denulation changes					
		There are several heritage buildings that might be		now a concert venue on		Population changes and evolution of					
517	Dec 04 2020 09:34 PM	highlighted.	n/a	Broadview next to Allen's.	n/a	neighbourhood.	n/a	n/a	n/a	n/a	n/a
317	Dec 04 2020 09.34 FIVI	nigniignted.	II/a	The mosque at	II/a	neighbourhood.	11/a	II/a	11/a	II/a	II/a
518	Dec 04 2020 09:31 PM	Allenby cinema	n/a	Donlands/Danforth	n/a	n/a	n/a	n/a	n/a	n/a	n/a
310	DOU UT 2020 03.01 F W	The CIBC building at	11/4	Domanas/Damorti	ı ı, a	ıı, a	II/a	1 1/ CI	ı ı, a	11/4	11/4
519	Dec 04 2020 09:23 PM	Broadview and Danforth	n/a	n/a	n/a	n/a	n/a	n/a	n/a	n/a	n/a
019	200 01 2020 00.20 I W	All buildings with a year	11,4	11/4	11/4	11, 4	TI/ G	11/4	11, 4	11/4	11/4
		engraved (typically at the									
520	Dec 04 2020 08:53 PM	top).	n/a	The RBC building at Pape	n/a	Danforth music hall	n/a	n/a	n/a	n/a	n/a
020			🛥	The older building south	, -					=	.,, .,
				side east of ape that							
				used to be a post office		Any architecturally					
521	Dec 04 2020 08:35 PM	Withrow Park	n/a	or govt building	n/a	unique buildings	n/a	n/a	n/a	n/a	n/a
	Dec 04 2020 08:34 PM	None	n/a	n/a	n/a	n/a	n/a	n/a	n/a	n/a	n/a

Respondent	s Response Date	1.	Tags	2.	Tags2	3.	Tags3	4.	Tags4	5.	Tags5
			Church								
	<b>523</b> Dec 04 2020 08:08 PM	churches	es	historic buildings	n/a	n/a	n/a	n/a	n/a	n/a	n/a
		The buildings at the north			Danforth						
	504 D 04 0000 07:40 DM	west corner of Pape and	/ -	Danfardi Maraia Hall	Music	1-		1-		1-	/ -
	<b>524</b> Dec 04 2020 07:46 PM	Danforth	n/a	Danforth Music Hall	Hall	n/a	n/a	n/a	n/a	n/a	n/a
			Danfort								
			h Music			Alexander the Great					
	<b>525</b> Dec 04 2020 07:44 PM	Danforth music hall	Hal	Carrot commons area	n/a	park	n/a	The churches	n/a	n/a	n/a
	323 Dec 04 2020 07:44 F W	Daillotti Illusic Ilali	Church	Carrot commons area	II/a	pain	II/a	The Churches	II/a	II/a	I I/a
	<b>526</b> Dec 04 2020 07:41 PM	the churches.	es	parkettes	n/a	n/a	n/a	n/a	n/a	n/a	n/a
	<b>527</b> Dec 04 2020 07:14 PM	New comers	n/a	Reason fir street names	n/a	n/a	n/a	n/a	n/a	n/a	n/a
	527 500 01 2020 07:111 W	Tron comerc	Danfort	Troubort in Stroot Harriso	117 64	11/4	TI/ G	III/ C	117 4	I I I	TI/ G
			h								
			Music								
	<b>528</b> Dec 04 2020 07:11 PM	The Danforth music hall	Hal	n/a	n/a	n/a	n/a	n/a	n/a	n/a	n/a
						facades of the					
					Danforth	commercial buildings					
					Music	from early 20th		Holy Name			
	<b>529</b> Dec 04 2020 07:09 PM	old bank buildings	n/a	Danforth Music Hall	Hall	century	n/a	church	n/a	Alexander Square	n/a
		i'm not familiar enough to									
		comment on particular									
	<b>530</b> Dec 04 2020 07:02 PM	buildings	n/a	n/a	n/a	n/a	n/a	n/a	n/a	n/a	n/a
			Danfort								
			h								
	F04 D = 04 0000 07:04 DM	The Devisional Theorem	Music	The discount of the second	/ -	1-		1-	/ -		/ -
	<b>531</b> Dec 04 2020 07:01 PM	The Danforth Theatre	Hal	The beautiful churches	n/a	n/a	n/a	n/a	n/a	n/a	n/a
		Not sure but I sure hate									
	<b>532</b> Dec 04 2020 06:56 PM	seeing so many Danforth storefronts boarded up	n/a	It's unsettling!	n/a	n/a	n/a	n/a	n/a	n/a	n/a
	932 Dec 04 2020 00:30 F W	storenonts boarded up	II/a	it's unsetting:	Danforth		II/a	II/a	II/a	II/a	II/a
			Church		Music	The RBC building @					
	<b>533</b> Dec 04 2020 06:50 PM	All churches	es	Danforth music house	Hall	Pape & Danforth	n/a	n/a	n/a	n/a	n/a
	200 0 1 2020 00:00 1 W	This is not my areas		Darnorar madio nodo	I IGII	r apo a Bamoran	II/G	TI/ CI	11/4	TIV CI	TI/ G
		knowledge, but I would like									
		this to be very carefully									
	<b>534</b> Dec 04 2020 06:42 PM	thought out.	n/a	n/a	n/a	n/a	n/a	n/a	n/a	n/a	n/a
				meeting places for local							
				community like the							
		Its low-rise human scale		square at Logan and							
	<b>535</b> Dec 04 2020 06:34 PM	nature	n/a	Danforth	n/a	n/a	n/a	n/a	n/a	n/a	n/a
				Any building/location of							
		All Buildings at least 100		historical significance		_		_	1.		
	<b>536</b> Dec 04 2020 06:31 PM	years old+	n/a	regardless of age.	n/a	n/a	n/a	n/a	n/a	n/a	n/a
			0.		Danforth						
	507 Dec 04 0000 00 00 00 01	Habi Name - Object	Church		Music	Yoga Sanctuary	l.c		/ -	n / n	I -
	537 Dec 04 2020 06:28 PM	Holy Name Church	es	Danforth Music Hall	Hall	building	n/a	n/a	n/a	n/a	n/a
	<b>538</b> Dec 04 2020 06:26 PM	See previous question 45	n/a	n/a	n/a	n/a	n/a	n/a	n/a	n/a	n/a

Respondents	Response Date	1.	Tags	2.	Tags2	3.	Tags3	4.	Tags4	5.	Tags5
5	39 Dec 04 2020 06:19 PM	Bank at corner broadview and Danforth	n/a	Greek churches	n/a	Carrot common	n/a	Danforth music hall !!!!!!	n/a	Allens	n/a
	<b>10</b> Dec 04 2020 06:14 PM	Some historical buildings and homes should be designated	n/a	n/a	n/a	n/a	n/a	n/a	n/a	n/a	n/a
		Small Storefronts along Danforth give it a special									
	11 Dec 04 2020 05:12 PM	History of key religious buildings (e.g. holy name,	n/a Church	History of current and former theatre buildings (e.g. Danforth music hall, the palace, the Allenby,	n/a  Danforth Music	Danforth and east	n/a	n/a History and preservation of vintage bank buildings (e.g. TD at logan, RBC at pape, CIBC at Broadview,	n/a	n/a  Parks and parkettes (e.g. Alexander the	n/a
	<b>12</b> Dec 04 2020 01:07 PM	east minster, mosque, etc.).	es	etc.).	Hall	york.	n/a	etc.).	n/a	Great parkette).	n/a
54	13 Dec 04 2020 01:04 PM	Not an expert	n/a Danfort h Music	n/a	n/a	n/a	n/a	n/a	n/a	n/a	n/a
54	14 Dec 04 2020 07:56 AM	Music hall	Hal	Logan parkette	n/a	n/a Please preserve	n/a	n/a	n/a	n/a	n/a
54	<b>15</b> Dec 04 2020 12:09 AM	Royal Bank at Pape and Danforth	n/a	CIBC at Broadview and Danforth	n/a	older architecture - adds so much richness to the area.	n/a	n/a	n/a	n/a	n/a
54	<b>16</b> Dec 03 2020 10:41 PM	Preserve the churches as they are and the CIBC at Broadview and Danforth.	Church es	n/a	n/a	n/a	n/a	n/a	n/a	n/a	n/a
5.	<b>17</b> Dec 03 2020 10:19 PM	The Music Hall	Danfort h Music Hal	Eastminster church	n/a	The WW1 And Ww2 monument alongside the church on the south side of the Dan forth near east minster.	n/a	Green grocers on the streetcorners	n/a	n/a	n/a
<u> </u>	Dec 03 2020 10.19 1 W	THE MUSIC Hall	ı ıaı	Historical buildings as	II/a	minster.	II/a	Succionicis	II/a	II/a	II/a
54	18 Dec 03 2020 09:37 PM	Fountain at Pape,	n/a	recently recognized churchs - catholic,	n/a	n/a	n/a	n/a	n/a	n/a	n/a
54	19 Dec 03 2020 09:10 PM	bank at Pape	n/a Danfort h Music	Anglican, mosque etc.	n/a	n/a	n/a	n/a	n/a	n/a	n/a
55	Dec 03 2020 08:32 PM	Danforth music hall	Hal	n/a	n/a	n/a	n/a	n/a	n/a	n/a	n/a
5	Dec 03 2020 06:06 PM	Too late for the Roxy or the Allenby.	n/a	n/a	n/a	n/a	n/a	n/a	n/a	n/a	n/a
5	<b>52</b> Dec 03 2020 05:51 PM	RBC at Pape and Danforth	n/a	CIBC at Broadview Danforth	n/a	South East Corner at Broadview Danforth	n/a	Library at Pape	n/a	n/a	n/a

Respondents	Response Date	1.	Tags	2.	Tags2	3.	Tags3	4.	Tags4	5.	Tags5
		can't think at the moment but sure there are some. I LOVE the idea of historical									
553	Dec 03 2020 05:04 PM	buildings	n/a	n/a	n/a	n/a	n/a	n/a	n/a	n/a	n/a
554	Dec 03 2020 12:48 PM	Vintage styles	n/a	n/a	n/a	n/a	n/a	n/a	n/a	n/a	n/a
555	Dec 03 2020 10:22 AM	Danforth Music Hall	Danfort h Music Hal	"Danforth Mosaic"/the East and North African heritage	n/a	Greektown	n/a	Madinah Masjid relatively new but an important part of the Danforth	n/a	n/a	n/a
556	Dec 03 2020 09:02 AM	Early Toronto architecture (up World War II)	n/a	Unique buildings of historical significance (birth places, etc.)	n/a	Old flora (trees)	n/a	n/a	n/a	n/a	n/a
557	Dec 03 2020 09:00 AM	small scale retail	n/a	small/mid rise apartments	n/a	history of immigration to East Toronto	n/a	n/a	n/a	n/a	n/a
558	Dec 02 2020 09:42 PM	All the existing Parkets	n/a	All the old church buildings	n/a	The old bank buildings	n/a	n/a	n/a	n/a	n/a
550	Dec 02 2020 08:42 PM	please don't call every old brick building heritage	n/a	just pick the best	n/a	n/a	n/a	n/a	n/a	n/a	n/a
	Dec 02 2020 06:46 PM	i don't know	n/a	n/a	n/a	n/a	n/a	n/a	n/a	n/a	n/a
	Dec 02 2020 03:35 PM	The people who have lived in the area for 30+ years.	n/a	The people who have lived in the area for 20+ years.	n/a	The people who have lived in the area for 10+ years.	n/a	n/a	n/a	n/a	n/a
			Danfort h Music								
562	Dec 02 2020 01:07 PM	Danforth Music Hall	Hal	Churches	n/a	n/a	n/a	n/a	n/a	n/a	n/a
	Dec 02 2020 12:49 PM	Few. Toronto is a city nowhere near as old as a Tokyo, Rome, or London, yet we strangle our ability to grow and scale with more overbearing rules on form and density than the greatest and oldest cities in history, which still grow and evolve today.	n/a	n/a	n/a	n/a	n/a	n/a	n/a	n/a	n/a
564	Dec 02 2020 11:36 AM	Roxy at Greenwood	n/a	n/a	n/a	n/a	n/a	n/a	n/a	n/a	n/a
565	Dec 02 2020 11:11 AM	I would like to see more buildings preserved with the materials that were originally used to build them (ie not allowing owners to adhere stucco onto brick or stone stone structures).	n/a	n/a	n/a	n/a	n/a	n/a	n/a	n/a	n/a

Respo	ondents Response Date	1.	Tags	2.	Tags2	3.	Tags3	4.	Tags4	5.	Tags5
			Danfort h Music							Alexander the Great	
	<b>566</b> Dec 02 2020 11:04 AM	Danforth Music Hall	Hal Danfort	Carrot Common	n/a	Withrow Park	n/a	Pape Library	n/a	parquette	n/a
			h Music								
	<b>567</b> Dec 02 2020 11:03 AM	Danforth Music Hall	Hal	n/a	n/a	n/a	n/a	n/a	n/a	n/a	n/a
	<b>568</b> Dec 02 2020 10:22 AM	Danforth Music Hall.	Danfort h Music Hal	Carrot Common	n/a	The churches and mosques. I'm not aware of any synagogues, but all places of worship.	n/a	n/a	n/a	n/a	n/a
	Jec 02 2020 10.22 AW	Dariiortii Music Haii.	ı ıaı	Unique architectural	П/а	places of worship.	II/a	II/a	II/a	II/a	II/a
	<b>569</b> Dec 02 2020 10:05 AM	Bank buildings	n/a	features	n/a	n/a	n/a	n/a	n/a	n/a	n/a
			Danfort h Music	Bank Buildings at the corners of Broadview							
	<b>570</b> Dec 02 2020 08:56 AM	Danforth Music Hall	Hal	and Danforth	n/a	n/a	n/a	n/a	n/a	n/a	n/a
	<b>571</b> Dec 02 2020 06:00 AM	churches	Church es	n/a	n/a	n/a	n/a	n/a	n/a	n/a	n/a
	<b>572</b> Dec 01 2020 11:06 PM	Danforth Music Hall	Danfort h Music Hal	The banks at coxwell,	n/a	Other areas that have cultural historical significance related to immigration	n/a	n/a	n/a	n/a	n/a
			Danfort h Music							Parkettes and Patios and Large Pedestrian	
	<b>573</b> Dec 01 2020 10:08 PM	Danforth Music Hall	Hal	Corner Banks	n/a	All Churches	n/a	Greek Signage	n/a	sidewalks	n/a
	<b>574</b> Dec 01 2020 09:17 PM	Music Hell 9 Days, Theatre	n/o	Churches	2/2	Many of the older 3 storey original storefronts	nlo	2/0	n/o	7/0	2/0
	575 Dec 01 2020 09:12 PM	Music Hall & Roxy Theatre all applicable	n/a n/a	n/a	n/a n/a	n/a	n/a n/a	n/a n/a	n/a n/a	n/a n/a	n/a n/a
	<b>576</b> Dec 01 2020 09:10 PM	brick storefronts/ 2-3 stories above	n/a	fruit/veggie sidewalk displays	n/a	parkettes	n/a	dining patios	n/a	n/a	n/a
	E77 Dec 04 0000 00 00 DM	The old movie theatre at Greenwood and Danforth - would be nice to see it used for cultural purposes and not			nla	w/a	7/5		m/s		n/s
	577 Dec 01 2020 08:30 PM	a gas station/Tim Hortons  The fine grain of the	n/a	Paying special attention	n/a	n/a Not allowing through block access off the Danforth if a large lot development gets	n/a	n/a	n/a	n/a	n/a
	<b>578</b> Dec 01 2020 06:36 PM	storefronts.	n/a	to the corners.	n/a	proposed.	n/a	n/a	n/a	n/a	n/a

## Danforth Study - Community Meeting 3 Survey

Respondents	Response Date	1.	Tags	2.	Tags2	3.	Tags3	4.	Tags4	5.	Tags5
								Allow			
								developers to			
								build more			
						Allow developers to		housing, don't		Allow developers to	
		Allow developers to build		Allow developers to build		build more housing,		give any more		build more housing,	
		more housing, don't give any		more housing, don't give		don't give any more		buildings		don't give any more	
		more buildings heritage		any more buildings		buildings heritage		heritage		buildings heritage	
579	Dec 01 2020 06:24 PM	designations	n/a	heritage designations	n/a	designations	n/a	designations	n/a	designations	n/a
			Church								
580	Dec 01 2020 04:57 PM	Churches	es	Old bank buildings	n/a	n/a	n/a	n/a	n/a	n/a	n/a
581	Dec 01 2020 04:47 PM	Pape Danforth Library	n/a	n/a	n/a	n/a	n/a	n/a	n/a	n/a	n/a