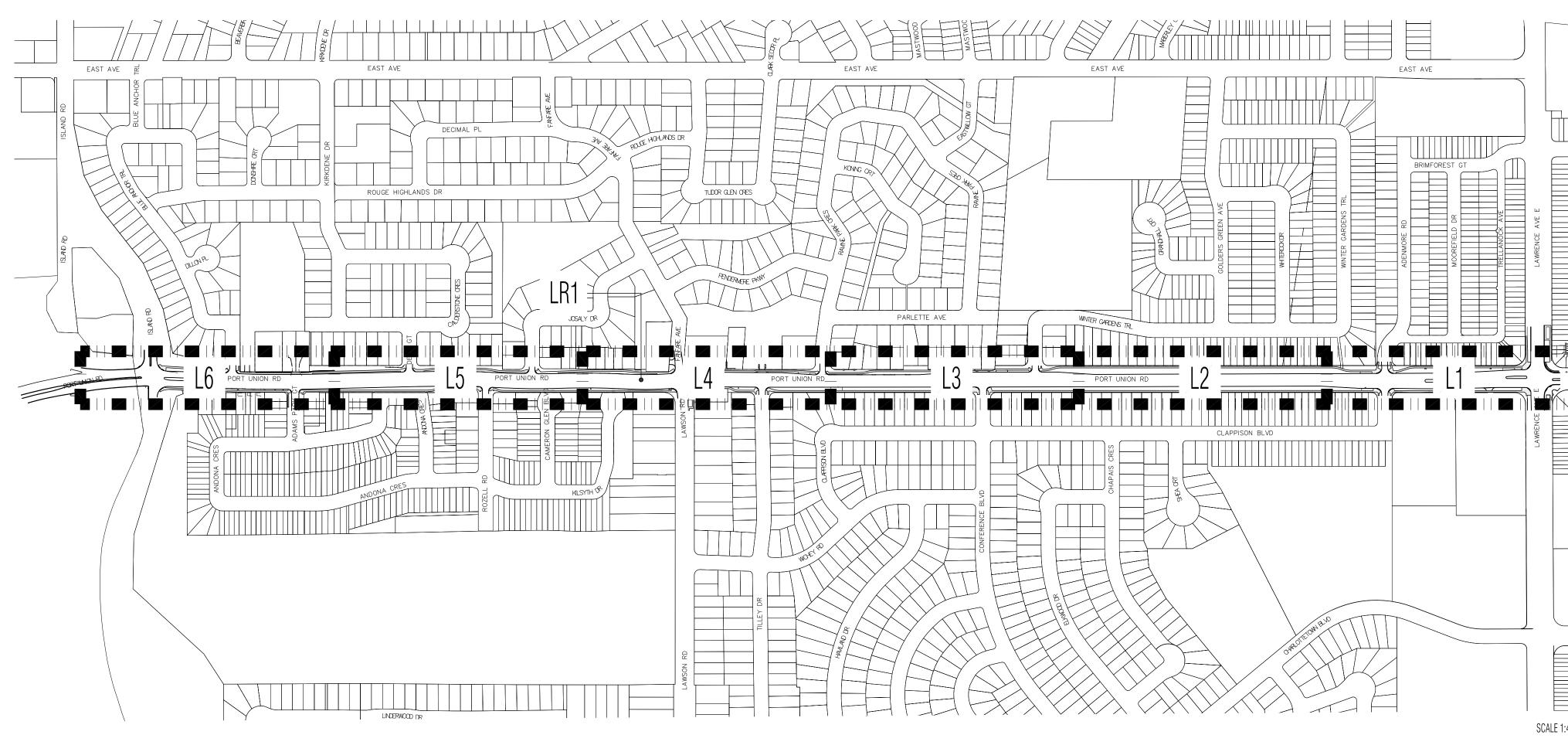
PLANS & DETAILS

PLANS

- L1 PLANTING PLAN
- L2 PLANTING PLAN
- L3 PLANTING PLAN
- L4 PLANTING PLAN
- L5 PLANTING PLAN
- L6 PLANTING PLAN
- LR1 ADAM'S CREEK RESTORATION PLAN

DETAILS

LD1 DETAILS

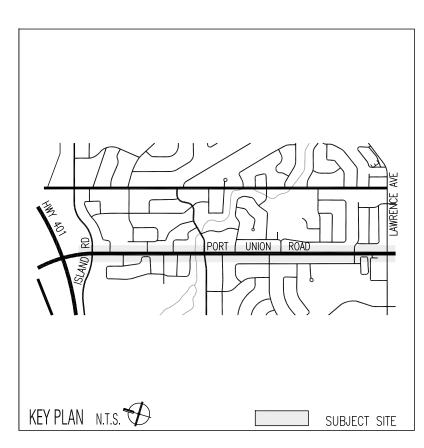


PORT UNION ROAD RECONSTRUCTION LAWRENCE AVE. E TO ISLAND RD. CITY OF TORONTO

SET NO.XX

LANDSCAPE ARCHITECTURAL PLANS

REVISED PER UPDATED ROAD ALIGNMENT: JULY 14, 2021 USING BASE INFORMATION - CANDEVCON LIMITED, JULY 30, 2021



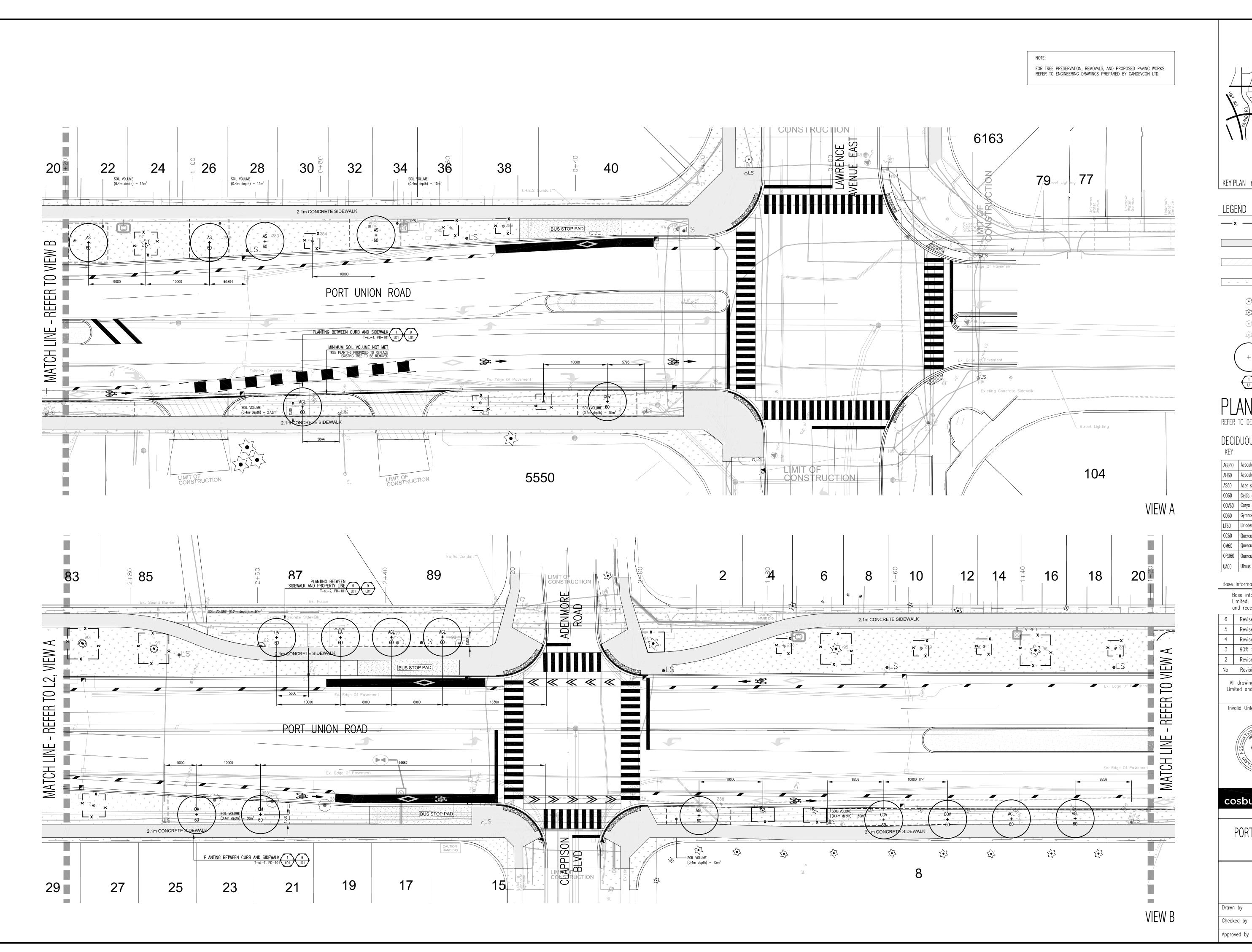


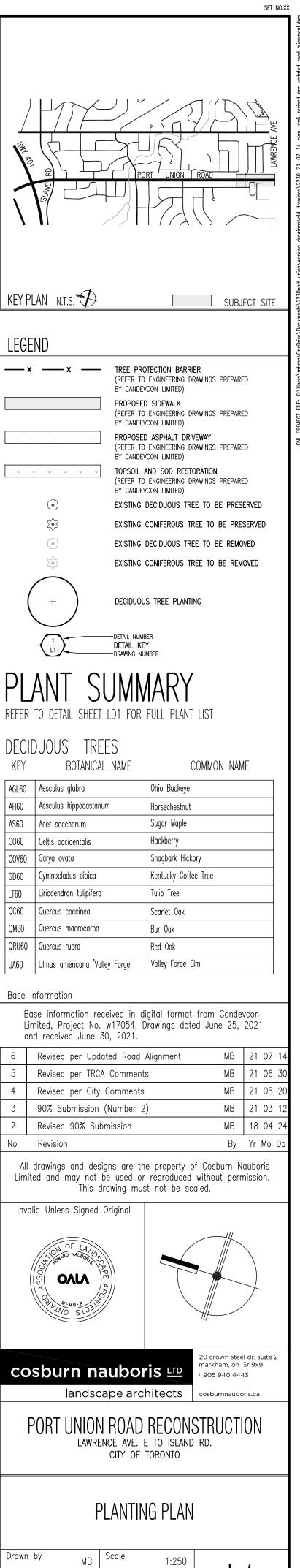
cosburn nauboris LTD landscape architects











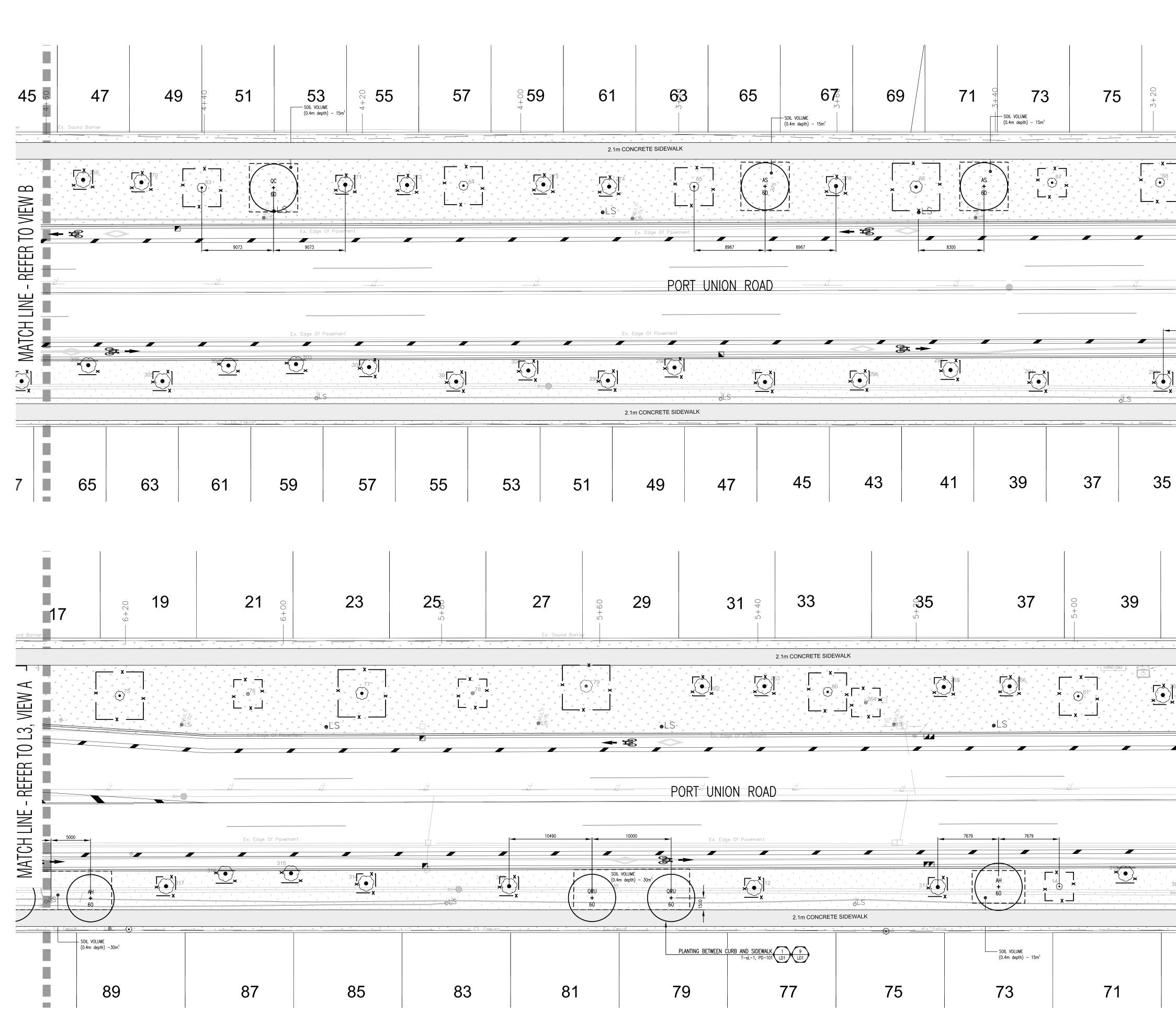
Plot Date 2021-07-14

2230

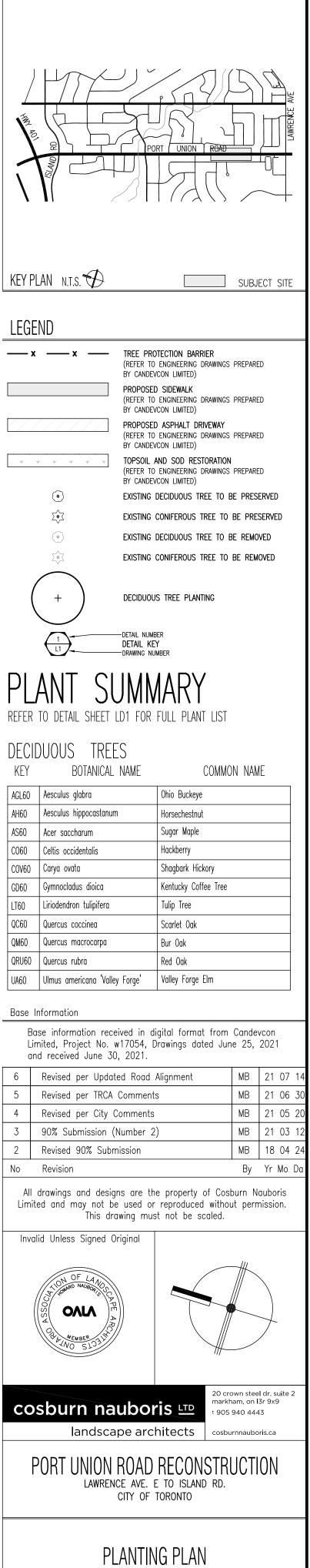
Drawina No.

HN |

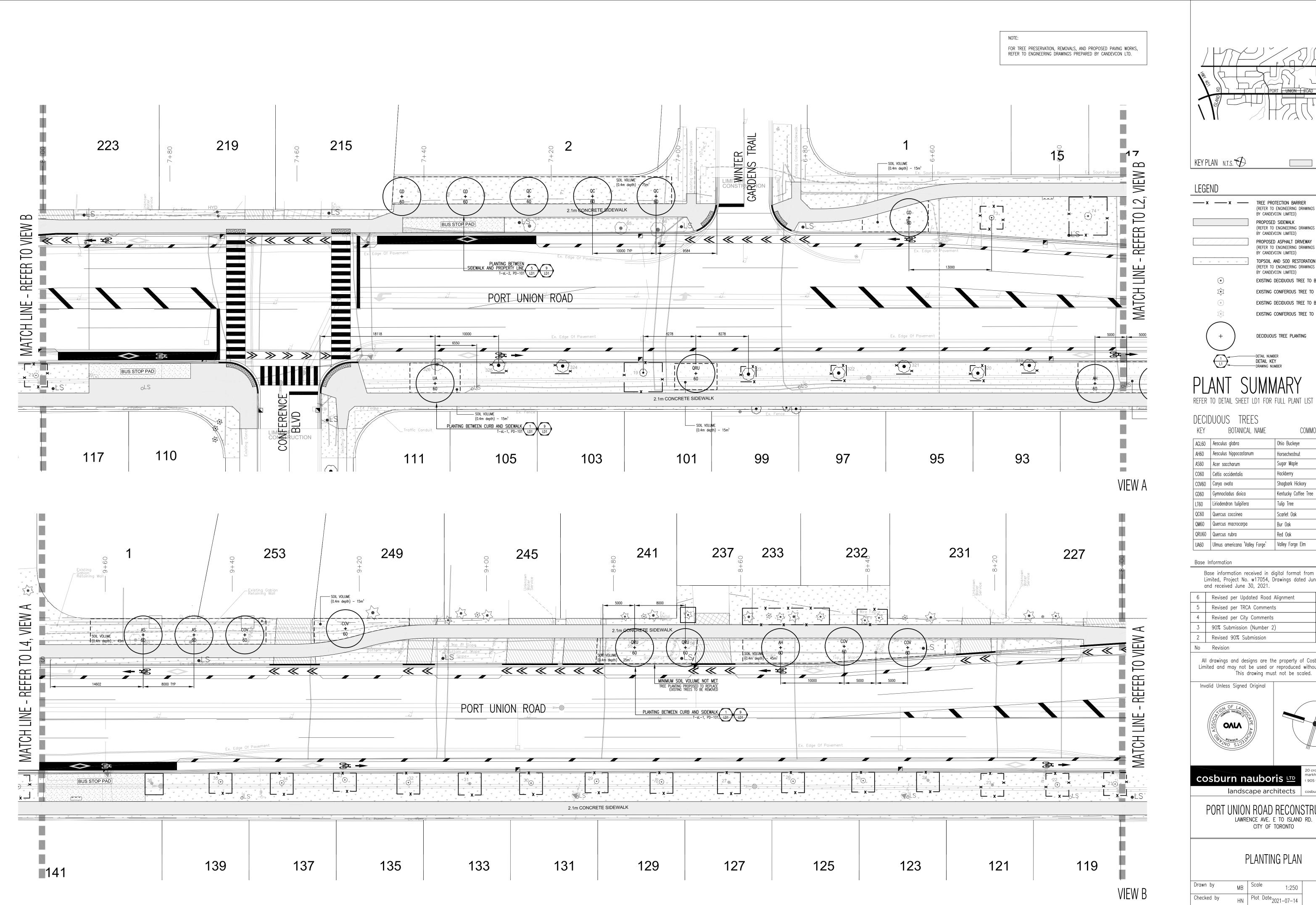
HN Project



NOTE: FOR TREE PRESERVATION, REMOVALS, AND PROPOSED PAVING WORKS, REFER TO ENGINEERING DRAWINGS PREPARED BY CANDEVCON LTD. 77 83 79 81 . ______ ____ / ____<u>*</u>__ × * * * * * * * * , **⊢** * * * -Ľ X, → •ĽS Ξ VIEW -01 REFER MATCH × - SOIL VOLUME (0.4m depth) - 15m³ 29 33 31 $\overline{}$ VIEW A 41 43 45 * * * * * * * * * \prec VIEW L<u>....</u>¥x . • •LS , OLS 10 REFER 1 MATCH LINE , <mark>×(●)</mark> 309—× $\underline{\frown}_{\mathsf{x}}$ -ðĽS--67 69 VIEW B



Drawn byMBScale1:250Checked byHNPlot Date2021-07-14L2230Approved byHNProject2230



SUBJECT SITE (REFER TO ENGINEERING DRAWINGS PREPARED (REFER TO ENGINEERING DRAWINGS PREPARED PROPOSED ASPHALT DRIVEWAY (REFER TO ENGINEERING DRAWINGS PREPARED TOPSOIL AND SOD RESTORATION (REFER TO ENGINEERING DRAWINGS PREPARED EXISTING DECIDUOUS TREE TO BE PRESERVED EXISTING CONIFEROUS TREE TO BE PRESERVED EXISTING DECIDUOUS TREE TO BE REMOVED EXISTING CONIFEROUS TREE TO BE REMOVED DECIDUOUS TREE PLANTING COMMON NAME Shagbark Hickory Kentucky Coffee Tree Base information received in digital format from Candevcon Limited, Project No. w17054, Drawings dated June 25, 2021 MB 21 07 MB 21 06 3 MB 21 05 2 MB 21 03 MB 18 04 2 By Yr Mo D

All drawings and designs are the property of Cosburn Nauboris Limited and may not be used or reproduced without permission. This drawing must not be scaled.

PORT UNION ROAD RECONSTRUCTION LAWRENCE AVE. E TO ISLAND RD.

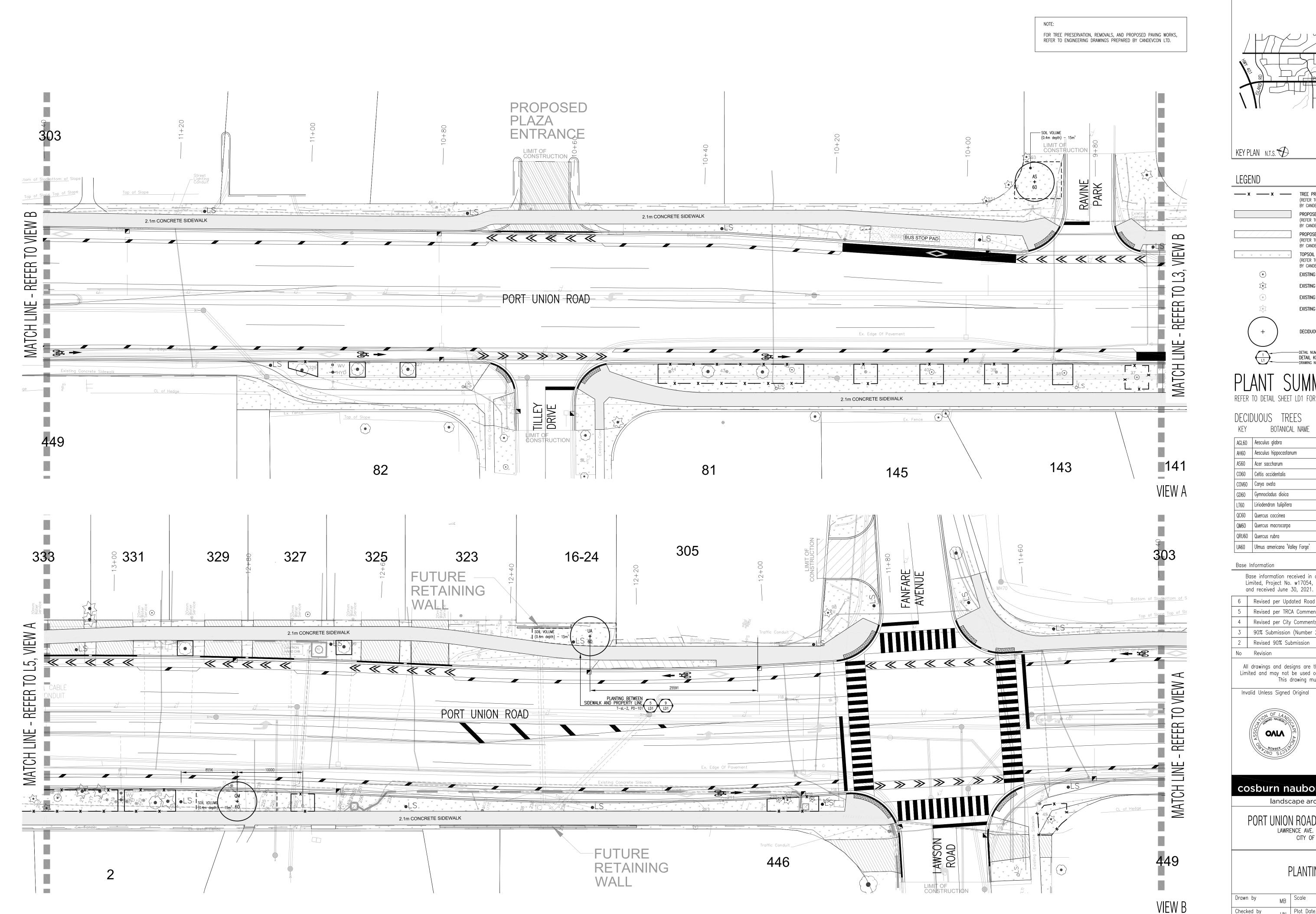
20 crown steel dr. suite 2 markham, on I3r 9x9

t 905 940 4443

cosburnnauboris.ca

PLANTING PLAN

Drawn by	MB	Scale	1:250	
Checked by	ΗN	Plot Date 202	21-07-14	13
Approved by	ΗN	Project	2230	Drawing No.



LINION Ì RÒ

SUBJECT SITE (REFER TO ENGINEERING DRAWINGS PREPARED BY CANDEVCON LIMITED) PROPOSED SIDEWALK (REFER TO ENGINEERING DRAWINGS PREPARED BY CANDEVCON LIMITED) PROPOSED ASPHALT DRIVEWAY (REFER TO ENGINEERING DRAWINGS PREPARED BY CANDEVCON LIMITED) TOPSOIL AND SOD RESTORATION (REFER TO ENGINEERING DRAWINGS PREPARED BY CANDEVCON LIMITED) EXISTING DECIDUOUS TREE TO BE PRESERVED EXISTING CONIFEROUS TREE TO BE PRESERVED EXISTING DECIDUOUS TREE TO BE REMOVED EXISTING CONIFEROUS TREE TO BE REMOVED DECIDUOUS TREE PLANTING —Detail Number DETAIL KEY — DRAWING NUMBER SUMMARY REFER TO DETAIL SHEET LD1 FOR FULL PLANT LIST COMMON NAME Ohio Buckeye Horsechestnut Sugar Maple Hackberry Shagbark Hickory Kentucky Coffee Tree Tulip Tree Scarlet Oak Bur Oak Red Oak UA60 Ulmus americana 'Valley Forge' Valley Forge Elm Base information received in digital format from Candevcon Limited, Project No. w17054, Drawings dated June 25, 2021 Revised per Updated Road Alignment MB 21 07 MB 21 06 3 Revised per TRCA Comments Revised per City Comments MB 21 05 2 90% Submission (Number 2) MB 21 03 MB 18 04 2 By Yr Mo D All drawings and designs are the property of Cosburn Nauboris Limited and may not be used or reproduced without permission. This drawing must not be scaled.

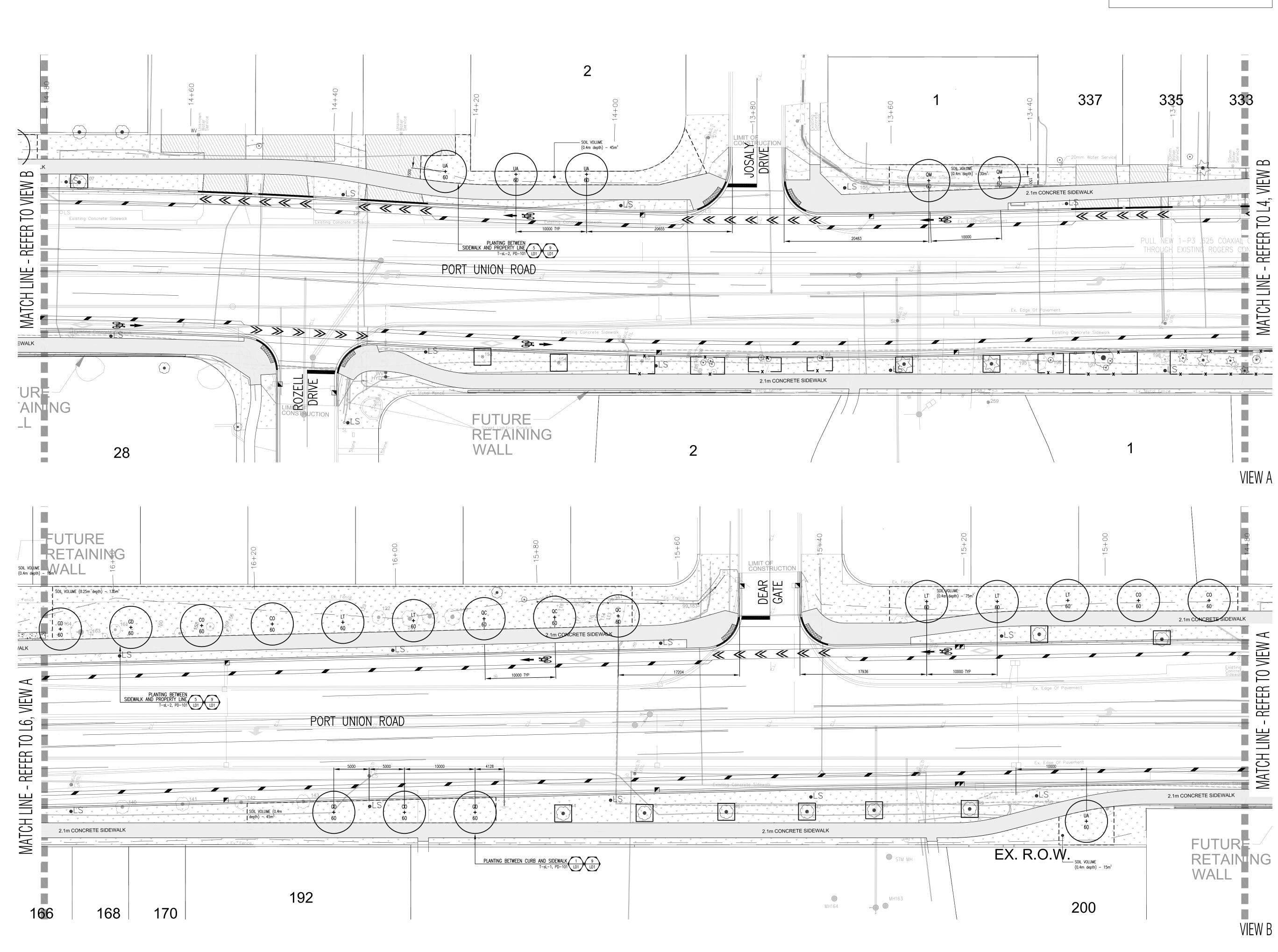
20 crown steel dr. suite 2 narkham, on I3r 9x9 cosburn nauboris 🞞 t 905 940 4443 landscape architects cosburnnauboris.ca

PORT UNION ROAD RECONSTRUCTION LAWRENCE AVE. E TO ISLAND RD. CITY OF TORONTO

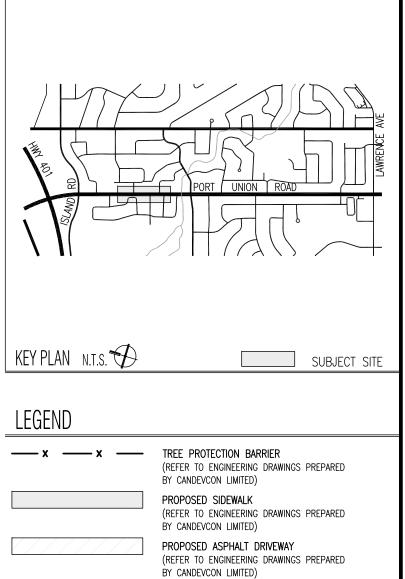
PLANTING PLAN 1:250 Checked by Plot Date 2021-07-14 ΗN Approved by HN Project

2230

Drawina No.



NOTE: FOR TREE PRESERVATION, REMOVALS, AND PROPOSED PAVING WORKS, REFER TO ENGINEERING DRAWINGS PREPARED BY CANDEVCON LTD.



TOPSOIL AND SOD RESTORATION

BY CANDEVCON LIMITED)

(REFER TO ENGINEERING DRAWINGS PREPARED

EXISTING DECIDUOUS TREE TO BE PRESERVED Σ•] EXISTING CONIFEROUS TREE TO BE PRESERVED EXISTING DECIDUOUS TREE TO BE REMOVED EXISTING CONIFEROUS TREE TO BE REMOVED DECIDUOUS TREE PLANTING + -DETAIL NUMBER DETAIL KEY — DRAWING NUMBER SUMMARY REFER TO DETAIL SHEET LD1 FOR FULL PLANT LIST DECIDUOUS TREES KEY BOTANICAL NAME COMMON NAME AGL60 Aesculus glabra Ohio Buckeye AH60 Aesculus hippocastanum Horsechestnut AS60 Acer saccharum Sugar Maple CO60 Celtis occidentalis Hackberry COV60 Carya ovata Shagbark Hickory GD60 Gymnocladus dioica Kentucky Coffee Tree LT60 Liriodendron tulipifera Tulip Tree

Base Information

QC60 Quercus coccinea

QRU60 Quercus rubra

QM60 Quercus macrocarpa

UA60 Ulmus americana 'Valley Forge' Valley Forge Elm

Base information									
l	Base information received in di .imited, Project No. w17054, D and received June 30, 2021.								
6	Revised per Updated Road	Alignment	MB	21 07 14					
5	Revised per TRCA Comment	S	MB	21 06 30					
4	Revised per City Comments		MB	21 05 20					
3	90% Submission (Number 2)	MB	21 03 12					
2	Revised 90% Submission		MB	18 04 24					
No	Revision		By	Yr Mo Da					
All drawings and designs are the property of Cosburn Nauboris Limited and may not be used or reproduced without permission. This drawing must not be scaled.									
Invalid Unless Signed Original									
	ON OF LAND			\backslash					

Scarlet Oak

Bur Oak Red Oak

ΟΛΙΛ 20 crown steel dr. suite 2 markham, on I3r 9x9

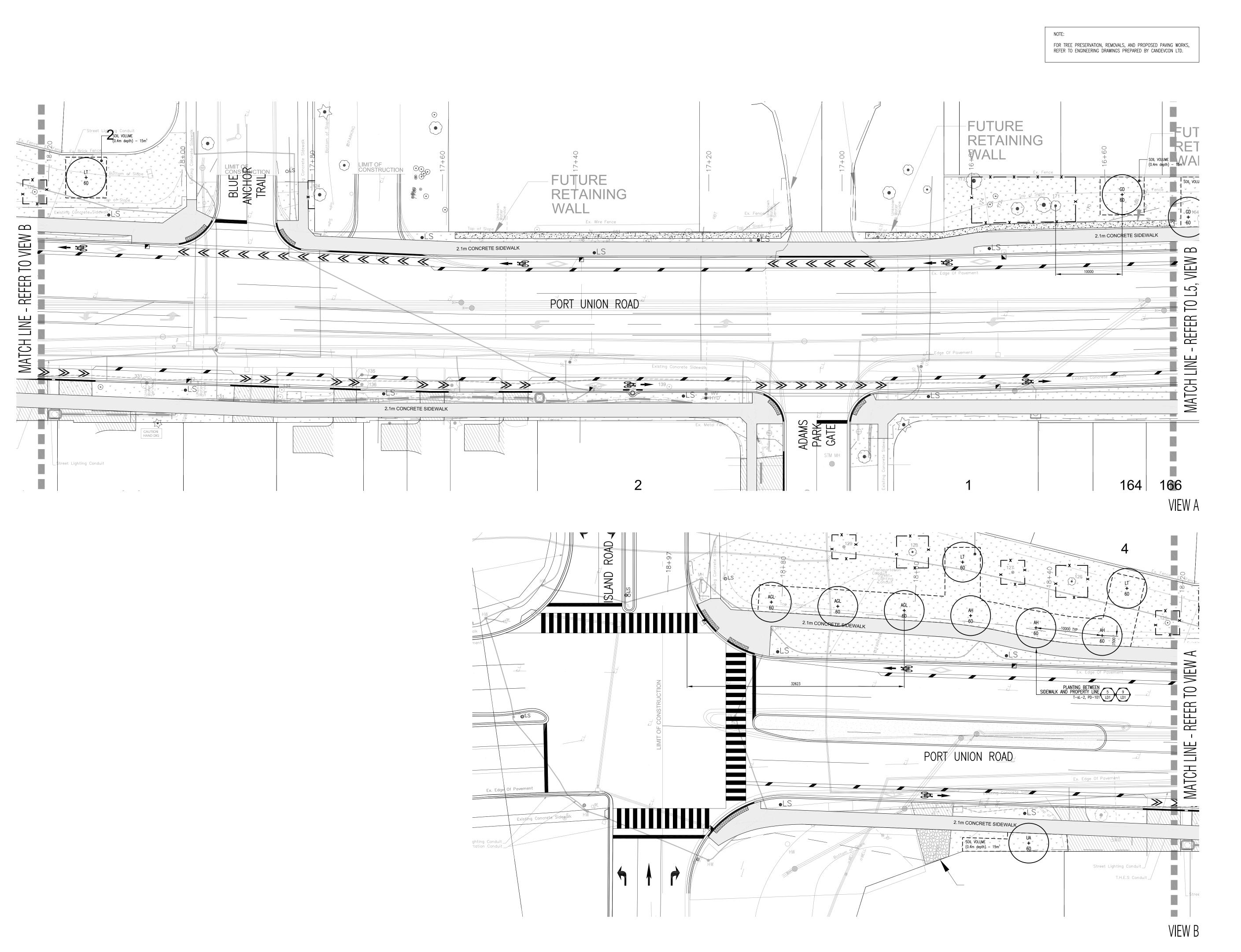
cosburn nauboris 🞞 t 905 940 4443 landscape architects

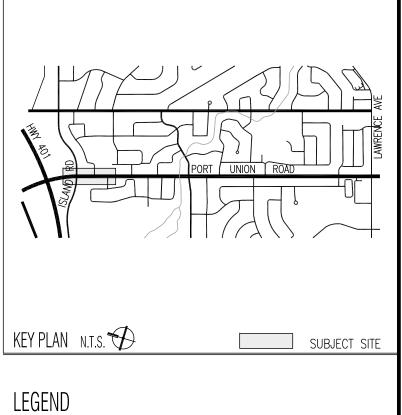
PORT UNION ROAD RECONSTRUCTION LAWRENCE AVE. E TO ISLAND RD. CITY OF TORONTO

osburnnauboris.ca

PLANTING PLAN

Drawn by	MB	Scale	1:250	
Checked by	ΗN	Plot Date 20)21-07-14	15
Approved by	ΗN	Project	2230	Drawing No.





Σ•]

----- X ----- X TREE PROTECTION BARRIER (REFER TO ENGINEERING DRAWINGS PREPARED BY CANDEVCON LIMITED) PROPOSED SIDEWALK (REFER TO ENGINEERING DRAWINGS PREPARED BY CANDEVCON LIMITED) PROPOSED ASPHALT DRIVEWAY (REFER TO ENGINEERING DRAWINGS PREPARED BY CANDEVCON LIMITED) TOPSOIL AND SOD RESTORATION (REFER TO ENGINEERING DRAWINGS PREPARED BY CANDEVCON LIMITED) EXISTING DECIDUOUS TREE TO BE PRESERVED EXISTING CONIFEROUS TREE TO BE PRESERVED EXISTING DECIDUOUS TREE TO BE REMOVED EXISTING CONIFEROUS TREE TO BE REMOVED

DECIDUOUS TREE PLANTING

DETAIL KEY — DRAWING NUMBER SUMMARY PLANT

REFER TO DETAIL SHEET LD1 FOR FULL PLANT LIST

-DETAIL NUMBER

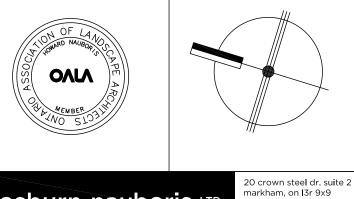
DECIDUOUS TREES

+

KEY	BOTANICAL NAME	COMMON NAME				
AGL60	Aesculus glabra	Ohio Buckeye				
AH60	Aesculus hippocastanum	Horsechestnut				
AS60	Acer saccharum	Sugar Maple				
C060	Celtis occidentalis	Hackberry				
C0V60	Carya ovata	Shagbark Hickory				
GD60	Gymnocladus dioica	Kentucky Coffee Tree				
LT60	Liriodendron tulipifera	Tulip Tree				
QC60	Quercus coccinea	Scarlet Oak				
QM60	Quercus macrocarpa	Bur Oak				
QRU60	Quercus rubra	Red Oak				
UA60	Ulmus americana 'Valley Forge'	Valley Forge Elm				

Base Information

Base information received in digital format from Candevcon Limited, Project No. w17054, Drawings dated June 25, 2021 and received June 30, 2021.									
6	Revised per Updated Road Alignment	MB	21 07 14						
5	Revised per TRCA Comments	MB	21 06 30						
4	Revised per City Comments	MB	21 05 20						
3	90% Submission (Number 2)	MB	21 03 12						
2	Revised 90% Submission	MB	18 04 24						
No	Revision	By	Yr Mo Da						
All drawings and designs are the property of Cosburn Nauboris Limited and may not be used or reproduced without permission. This drawing must not be scaled.									
Invalid Unless Signed Original									



cosburn nauboris 💷 t 905 940 4443 landscape architects osburnnauboris.ca

PORT UNION ROAD RECONSTRUCTION LAWRENCE AVE. E TO ISLAND RD. CITY OF TORONTO

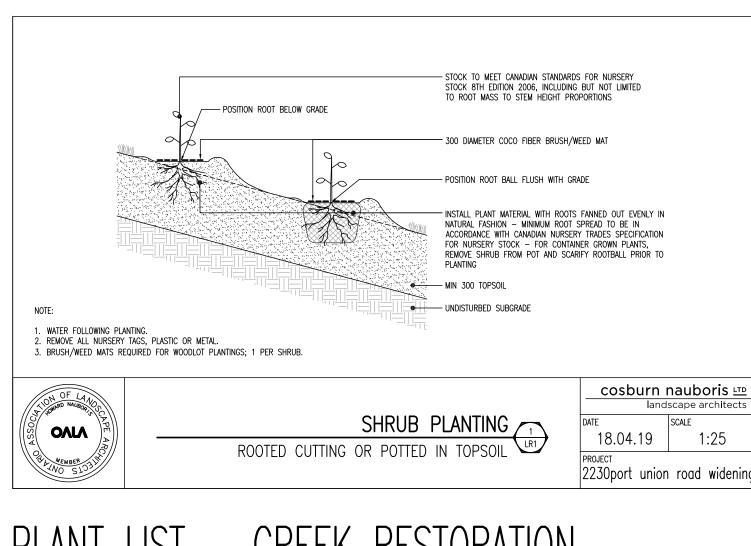
PLANTING PLAN MB Scale Drawn by 1:250 HN Plot Date 2021-07-14 Checked by L0

2230

Drawina No.

HN Project

Approved by



PLANT LIST - CREEK RESTORATION

DECIDUOUS SHRUBS KEY QTY. BOTANICAL NAME

NURSE CROP SEED MIXTURE

AVENA SATIVA COMMON OATS 100%

seeding application method: seed drilling by approved contractor

SEED SOURCE: OSC SEEDS P.O. BOX 7, WATERLOO, ON, N2J 326

TEL # 1-519-886-0557

APPLICATION RATE: 22–25 KG/HA

NOTE:

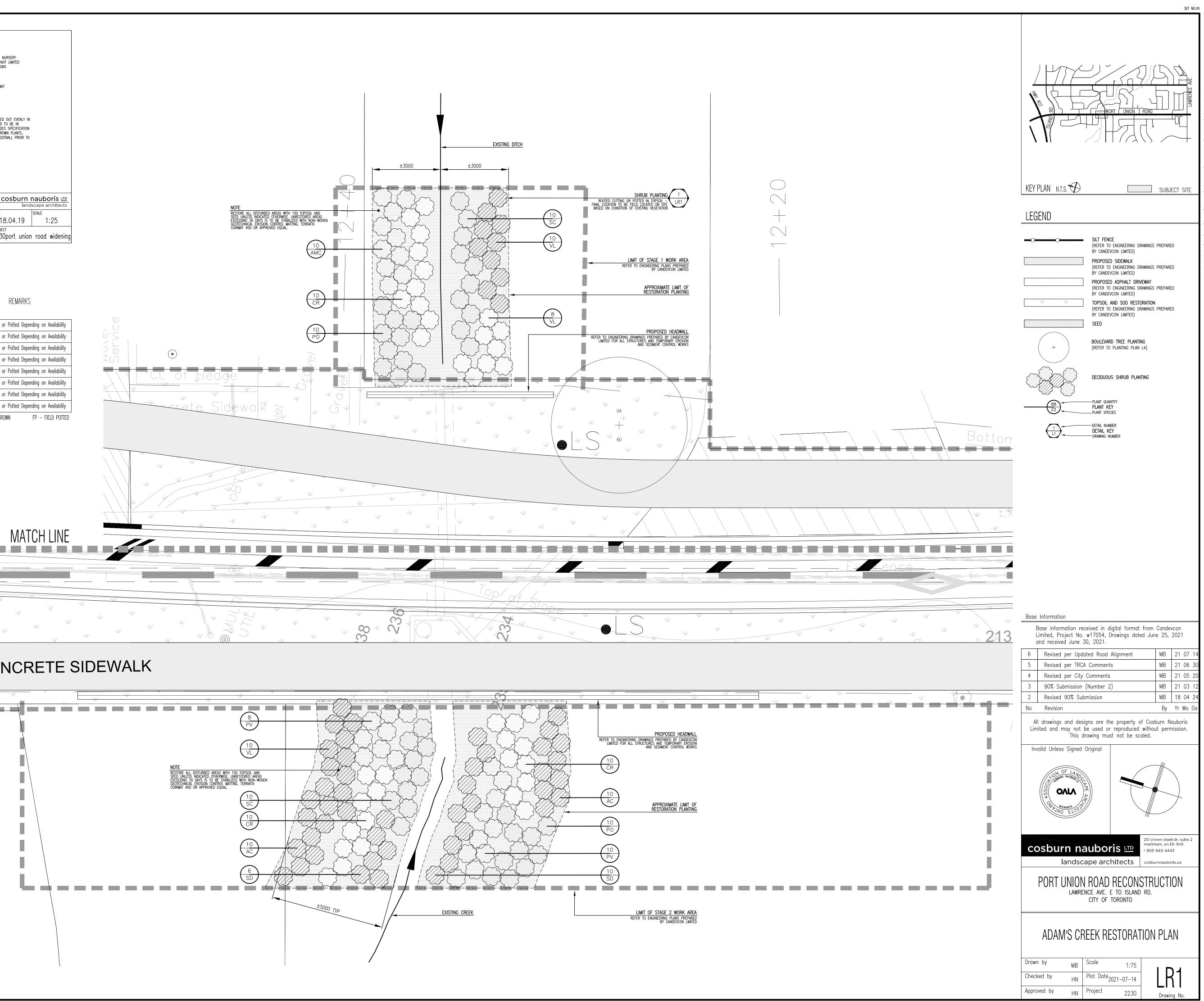
COMMON NAME CAL. HT. SPREAD ROOTS

(mm) (cm) (cm)

				· · /	· /	· · /		
AC	20	Amelanchier canadensis	Serviceberry	-	30	40	CG/FP	Rooted Cutting or Potted Depending on Availability
AMC	10	Aronia melanocarpa	Chokeberry	-	30	30	CG/FP	Rooted Cutting or Potted Depending on Availability
CR	38	Cornus racemosa	Gray Dogwood	-	30	40	CG/FP	Rooted Cutting or Potted Depending on Availability
PO	20	Physocarpus opulifolius	Ninebark	-	30	40	CG/FP	Rooted Cutting or Potted Depending on Availability
PV	18	Prunus virginiana	Chokecherry	-	30	30	CG/FP	Rooted Cutting or Potted Depending on Availability
SC	20	Sambucus canadensis	Common Elderberry	-	30	40	CG/FP	Rooted Cutting or Potted Depending on Availability
SD	16	Salix discolor	Pussy Willow	-	30	40	CG/FP	Rooted Cutting or Potted Depending on Availability
VL	21	Viburnum lentago	Nannyberry	-	30	40	CG/FP	Rooted Cutting or Potted Depending on Availability

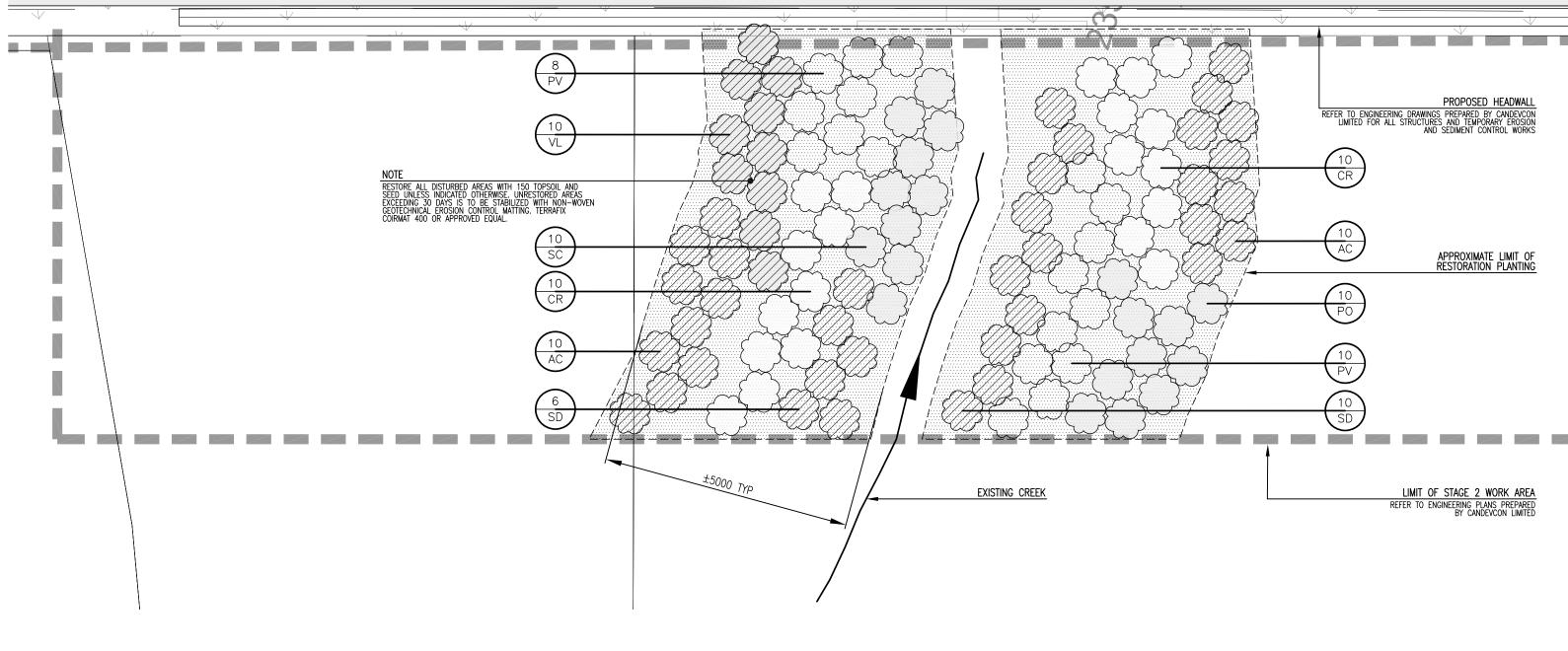
CG – CONTAINER GROWN FP – FIELD POTTED


REMARKS



FOR TREE PRESERVATION, REMOVALS, AND PROPOSED PAVING WORKS, REFER TO ENGINEERING DRAWINGS PREPARED BY CANDEVCON LTD.

NCRETE SIDEWALK





DECIE	DOD	s trees						
KEY	QTY.	BOTANICAL NAME	COMMON NAME	CAL. (mm)) ROOTS	REMARKS
AGL60	9	Aesculus glabra	Ohio Buckeye	60	-	-	WB	-
AH60	7	Aesculus hippocastanum	Horsechestnut	60	-	-	WB	-
AS60	9	Acer saccharum	Sugar Maple	60	-	-	WB	-
C060	5	Celtis occidentalis	Hackberry	60	-	-	WB	-
COV60	7	Carya ovata	Shagbark Hickory	60	-	-	WB	-
GD60	8	Gymnocladus dioica	Kentucky Coffee Tree	60	-	-	WB	-
LT60	8	Liriodendron tulipifera	Tulip Tree	60	-	-	WB	-
QC60	7	Quercus coccinea	Scarlet Oak	60	-	-	WB	-
QM60	6	Quercus macrocarpa	Bur Oak	60	-	-	WB	-
QRU60	5	Quercus rubra	Red Oak	60	-	-	WB	-
UA60	9	Ulmus americana 'Valley Forge'	Valley Forge Elm	60	-	-	WB	-
	80	TOTAL						
B&B	– BALLE	d and burlapped wb - wif	RE BASKET CG – CONTAINER GROW	N F	P – FIEL	_D POTTED	BR -	- BARE ROOT pot – POT GROWN

6	Revised per Updated Road Alignment	MB	21 07 14			
5	Revised per TRCA Comments	MB	21 06 30			
4	Revised per City Comments	MB	21 05 20			
3	90% Submission (Number 2)	MB	21 03 12			
2	Revised 90% Submission	MB	18 04 24			
No	Revision	By	Yr Mo Da			
All drawings and designs are the property of Cophurn Nauberia						

Drawn by	MB	Scale	AS SHOWN	רשו
Checked by	HN	Plot Dat	^e 2021-07-14	
Approved by	HN	Project	2230	Drawing No.