

Indigenous Community Meeting

Wednesday, May 22, 2024 6:30pm – 8:30pm









Meeting Opening

Land Acknowledgement
Offer of Tobacco
Traditional Opening by Elder Garry Sault



Land Acknowledgement

We acknowledge the land we are meeting on today is the traditional territory of many nations including the Anishnabeg, Haudenosaunee and Wendat peoples and is now home to many diverse First Nations, Inuit and Métis peoples. We also acknowledge that the lands in Toronto where North York Centre is located are covered by Treaty 13 with the Mississaugas of the Credit First Nation.





Traditional Opening





Agenda & Objectives

- Welcome and Introductions (20 minutes)
- Part A (30 minutes)
 - Project Overview
 - The Study Area from Past to Present
 - Approach to First Nations and Local Indigenous Community Engagement
 - Questions and Discussion
- Part B (65 minutes)
 - Draft Visioning Framework
 - Discussion
- Traditional Closing (5 minutes)

- To share an overview of the North York at the Centre project and study area with you.
- To answer any questions about the project and the study area that you may have.
- To listen to information you wish to share, and any thoughts that you may have about the project.
- To share future opportunities to stay involved in the project.



Tips for Virtual Engagement



All participants are muted.

If you would like to speak,

raise your hand and the

Project Team will unmute you.

If you are joining by cell-phone, you can **raise your hand** by clicking *9.



Computer audio issues or joining by phone? Use your cell-phone for audio by calling +1 647 558 0588

Meeting ID: **879 9004 9262**

Passcode: 302649



North York at the Centre

Project Overview



Project OverviewWhat is 'North York at the Centre'?

North York at the Centre is a review of the North York Centre Secondary Plan to refresh the vision and planning framework guiding growth and investment in the community.



The primary study area runs along Yonge Street, from Highway 401 to Cummer Avenue.



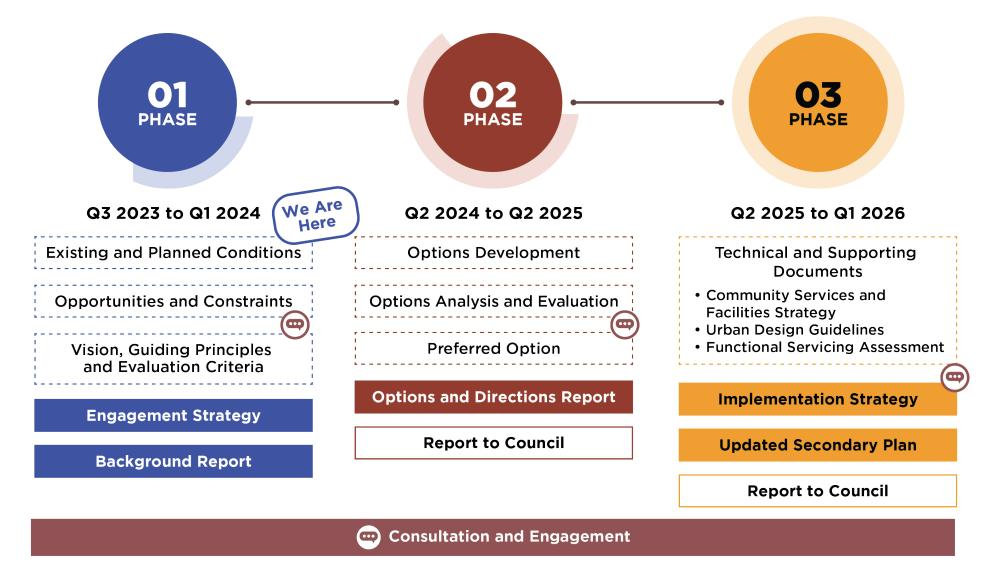


Project Components





Project Schedule





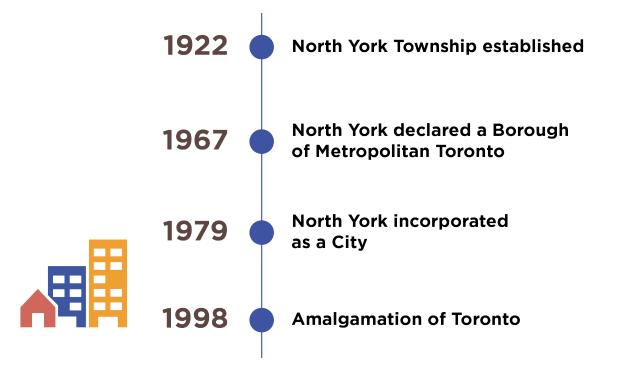
North York at the Centre

The Study Area from Past to Present



North York Centre - Settler Development

Following the initial signing of Treaty 13 with the Mississaugas of the Credit First Nation, several development periods shaped the Study Area's urban evolution.

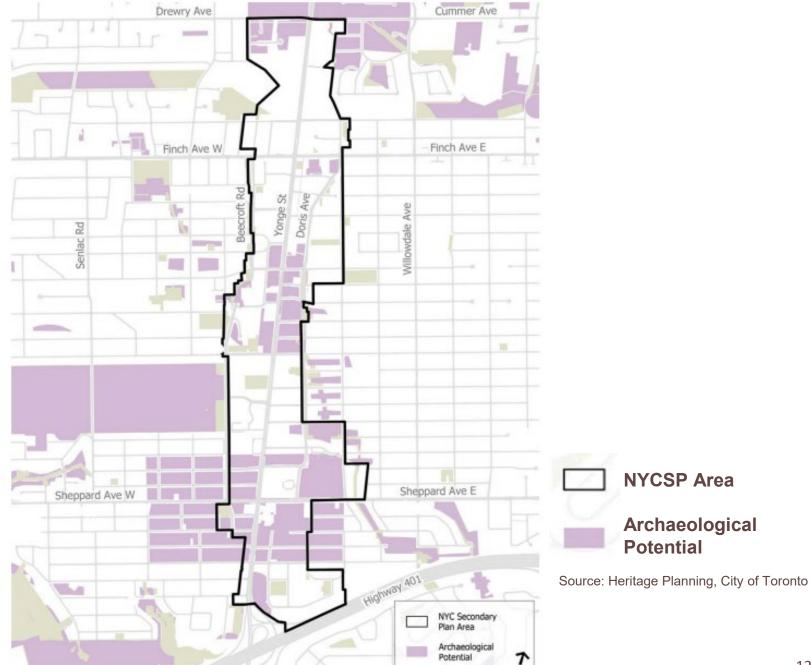






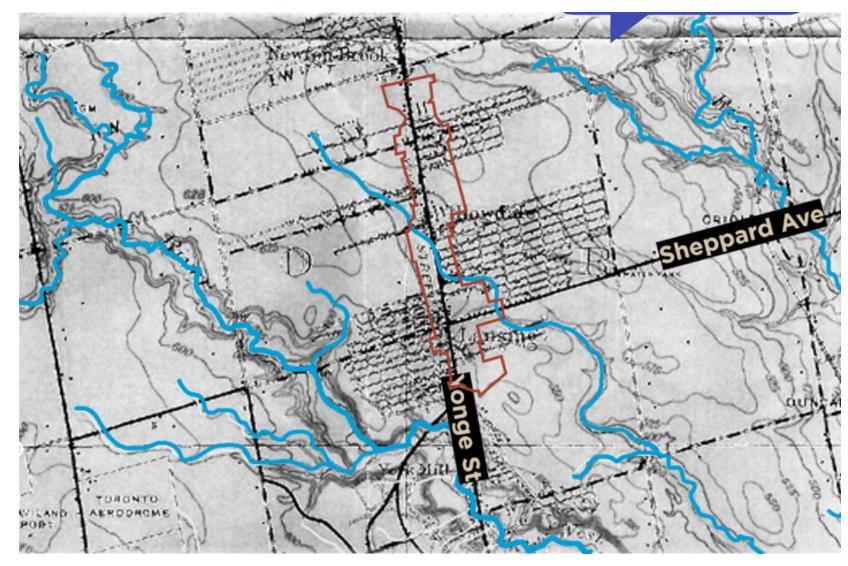
North York Centre Secondary Plan Study Area

Past





Natural Context Historic Waterways

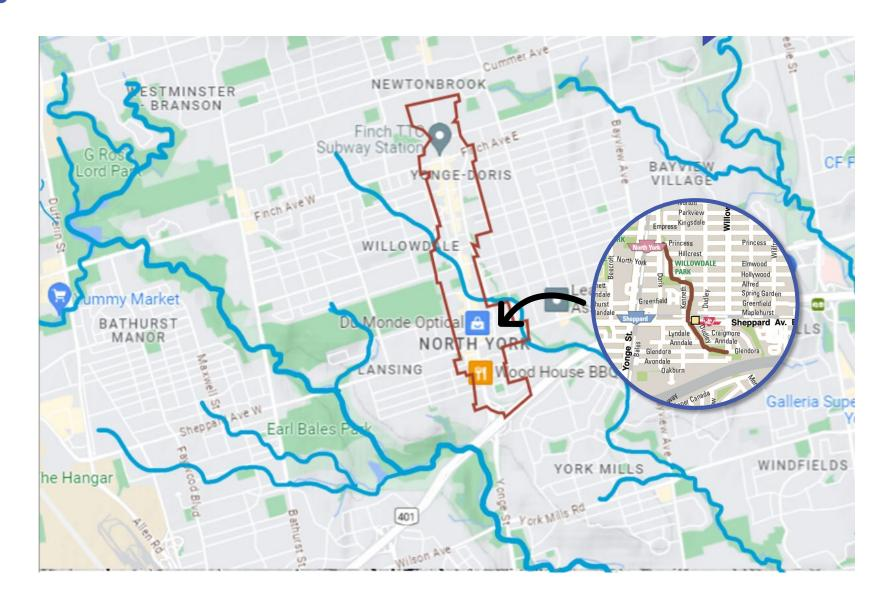




Source: Lost Rivers Toronto



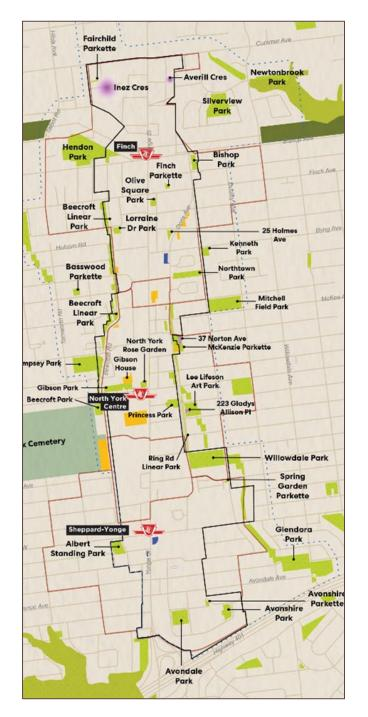
Waterways





Parks

LEGEND North York Centre Boundary Parks Context Area MTSA Boundary City Owned/Operated Park Squares / Plazas POPs York Cemetery Finch Hydro Corridor Ravine and Natural Heritage Future Park Location of Planned Parks





Princess Park



Lee Lifeson Art Park





Ethennonnhawahstihnen' Community Recreation Centre & Library ("where they had a good, beautiful life")

Example of placekeeping through Indigenous naming



North York Today








North York Today







North York Today







North York at the Centre

Approach to First Nations and Local Indigenous Community Engagement



Approach to First Nations and Local Indigenous Engagement

- Include First Nations and local Indigenous voices in meaningful ways to inform, inspire and influence North York at the Centre
- Act in ways that are relational and not transactional (to build stronger relationships)
- Embrace a "Two-eyed Seeing" approach that honours Indigenous Knowledge
- Consider All Our Relations in plans and discussions

Key actions in the City of Toronto Reconciliation Action Plan:

#7 – Enhance Indigenous Civic Engagement

#14 – Increase Access to Affordable Housing

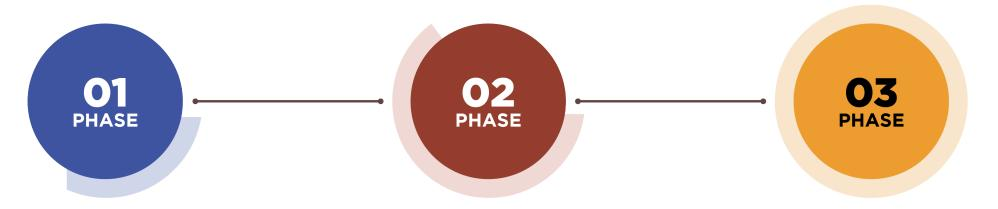
#15 – Support Indigenous Placekeeping

#21 – Decolonize Honoraria Practices





First Nations and Local Indigenous Engagement Milestones



Engagement- Winter / Spring 2024 (Issues and Opportunities)

- Toronto Aboriginal Support Services (TASSC) Meeting
- Meetings with Mississaugas of the Credit First Nation and Six Nations of the Grand River
- Local Indigenous Planning Workshop
 No. 1 April 2024
- Local Indigenous Community
 Meeting No. 1 May 2024

Engagement – Spring to Winter 2025 (Options Development)

- Ongoing engagement with First Nations
- Local Indigenous Community Meeting No. 2
- Local Indigenous Planning Workshop No. 2

Engagement – Spring 2025 – Winter 2026 (Updated Secondary Plan and Implementation Strategy)

- Ongoing engagement with First Nations
- Local Indigenous Workshop
- One-on-One Interviews, as-needed



What We've Heard

- A North York at the Centre that is more clearly recognizable.
- Community support to navigate systems and barriers.
- Centralized community hub for government and health services.
- Native Friendship Centre.
- Improved accessibility and transit.
- Variety of affordable housing types.
- Spaces for indigenous ceremony and gatherings, medicine gardens.
- Increase park spaces and greening, with indigenous plant species.
- Placekeeping that tells the story of the First Peoples of these lands, respect for ancestors.
- Art installations honouring Every Child Matters, Missing and Murdered Indigenous Women and Girls, and two spirit and trans peoples.











Questions / Discussion

- Do you have any questions about the presentation or this project?
- Is there any knowledge or information that you wish to share with us?
- Do you have any initial thoughts or impressions about the project?





North York at the Centre

Draft Visioning Framework



Overarching Lenses

Lenses allow us to examine the Guiding Principles and options to explore how they can help address key issues and opportunities.



Equity & Inclusion





Climate & Resilience



Guiding Principles

Identify more specific actions to shape the development of options and inform evaluation criteria.



Grow a Complete Centre



Green North York Centre



Build Connectivity



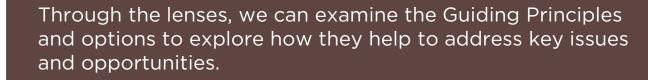
Design Places for People

Evaluation Criteria





Overarching Lenses





Equity & Inclusion

means identifying needs, barriers, impacts, and mitigation strategies to ensure that the review process and secondary plan policies benefit equity-deserving communities.



Truth & Reconciliation

means advancing the actions of the City's Reconciliation Action Plan, and committing to truth, justice, and reconciliation with Indigenous peoples.



Climate & Resilience

means planning to help adapt to the realities of climate change and mitigate the impacts, in support of the City-wide target of net zero emissions by 2040.





Guiding Principles help identify more specific actions to shape the development of options and inform evaluation criteria.

Guiding Principles



Grow a Complete Centre

is about defining what makes North York Centre a complete urban growth centre and regional centre for the north part of the city in terms of the type and amount of development.



Green North York Centre

is about how to introduce green into a dense urban centre and how North York Centre can play its part in achieving the City's climate targets.



Build Connectivity

is about defining the vision for how people move to, from, and through North York Centre and the quality of experience as they do so.



Design Places for People

is about defining the character of place in North York Centre in terms of built form and open space design.



Evaluation Criteria

A series of objectives that define what North York at the Centre is striving to achieve under each of the principles.



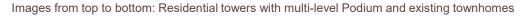
Grow a Complete Centre

is about defining what makes North York Centre a complete urban growth centre and regional centre for the north part of the city in terms of the type and amount of development.



- Density
- Housing supply (amount, unit size, affordability)
- Mix of office and retail
- Integration of community services and facilities
- Local strategies to address climate changes
- Servicing







Evaluation Criteria



Green North York Centre

is about how to introduce green into a dense urban centre and how North York Centre can play its part in achieving the City's climate targets.



- Parkland supply
- Programming and access
- Tree canopy
- Permeable surfaces
- Green infrastructure and low impact development Biodiversity
- Opportunities for Indigenous placekeeping in parks and open spaces





Evaluation Criteria



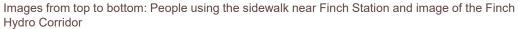
Build Connectivity

is about defining the vision for how people safely walk, roll, and move through North York Centre.



- Multi-modal network connectivity
- Prioritization of non-auto modes
- Improve safety for all users
- Streetscape and public realm improvements







Evaluation Criteria



Design Places for People

is about defining the character of place in North York Centre in terms of built form and open space design.



- Built form transitions
- Mix of building types
- Wind and sun conditions
- Opportunities to animate the public realm Incorporate Indigenous placekeeping
- Preserve and expand open spaces
- Celebrate the Centre's built heritage.









North York at the Centre

Discussion



Discussion Overview

The discussion will focus on the following topic areas:



Topic A. Grow a Complete Centre



Topic B. Green North York Centre



Topic C. Build Connectivity



Topic D. Design Places for People







Draft Visioning Framework - Guiding Principles / Questions





Grow a Complete Centre

- 1. Are there programming and/or service gaps that exists for the Indigenous community?
- 2. Do you have any recommendations on better addressing housing and employment needs for Indigenous Peoples in the area?
- 3. What features, programming or amenities in NYC are needed and necessary to better support the Indigenous community?
- 4. What do you think would make Indigenous people feel more welcome in the community?





Draft Visioning Framework - Guiding Principles



Green North York Centre



- 1. What values and approaches to creating parks and caring for the environment are important to you?
- 2. What kinds of parks and green spaces are currently being used by the Indigenous community, and/or are important to you?
- 3. Are there Indigenous elements to support cultural practices that you would like to see within the parks and open spaces?
- 4. Are you interested in land stewardship and growing food and medicines for your community? If so, what would that involve?



Draft Visioning Framework - Guiding Principles





- 1. What mobility modes do you prefer to use?
- 2. Which features would enhance mobility and safety for Indigenous People of any age to visit and spend time here?
- 3. Are there ways that Indigenous Placekeeping can support improvements to mobility and the public realm?
- 4. Are there Indigenous-inspired designs, patterns, colours and materials that could incorporated into the design of the streetscape and public realm?





Draft Visioning Framework - Guiding Principles





- 1. What kinds of buildings and spaces along the street would encourage you to visit the area?
- 2. Are there specific needs that the Indigenous community would like to see in the design of buildings and spaces at street level?
- 3. Are there Indigenous designs, forms, colours and materials that you would like to see reflected in the building designs?
- 4. Can you share any additional information such as Indigenous place names, teachings, and oral traditions to better inform this project?





Breakout Room Discussions





North York at the Centre

Closing







Stay in touch!

Stephen Gardiner , MCIP, RPP Jana Neumann , MCIP, RPP

City of Toronto Project Co-Leads

Sheila Boudreau, MCIP, RPP, OALA, AALA, APALA, CSLA

SpruceLab Inc. Indigenous Engagement Lead

e. nycentre@toronto.ca

w. toronto.ca/NYcentre



