Appendix A

Stage 1 Archaeological Assessment Report (Part 3 of 4)

8.0 IMAGES

Property Inspection Photos



Plate 1: View of Mount Pleasant Cemetery access over buried creek; Cemetery lands must be avoided by project designs



Plate 2: Heath Street trail access; Area is sloped and disturbed, no potential



Plate 3: View of channelized creek and erosion control measures; Area is disturbed, no potential



Plate 4: View of trail; Area requires test pit survey





Plate 5: View of channelized creek and erosion control measures; Area is disturbed and sloped, no potential



Plate 6: View of path to St. Clair Ave; Area is sloped, no potential



Plate 7: View of outfall; Area is disturbed, no potential



Plate 8: Avoca Ave Trail access; Area is disturbed, no potential



Plate 9: Entrance to David Balfour Park/Rosehill Reservoir; Area is disturbed, no potential



Plate 10: Eroding bank and trail; valley has complex potential and requires Stage 2 survey in some areas





Plate 11: Channelized creek and erosion control measures; Area is sloped and disturbed, no potential



Plate 12: Valley and trail; Area up to bottom of slope requires Stage 2 survey



Plate 13: Valley floor; Area requires test pit survey



Plate 14: Rosehill Pumping Station and David Balfour Park; Area is disturbed, no potential



Plate 15: View of channelized creek and valley sides; Area is disturbed and sloped, no potential




Plate 16: Summerhill Gardens entrance beside rail corridor; Area is disturbed, no potential





Plate 17: Valley under rail corridor; Area is disturbed and sloped, no potential



Plate 18: View of channelized creek and valley; Area is disturbed and sloped, no potential



Plate 19: View of valley and trail; Area is sloped, no potential



Plate 20: Thornwood Road apartments; Area is disturbed, no potential



Plate 21: View of buried creek; Area is disturbed, no potential



Plate 22: Mount Pleasant Road entrance and buried creek; Area is disturbed, no potential



Historical Images and Aerial Photography



City of Toronto Archives, Series 372, s0372_ss0060_it0019

Image 1: 1923 east view of Vale of Avoca ravine and Yellow Creek during construction of the St. Clair Ave.

Viaduct crossing (City of Toronto 2016)





City of Toronto Archives, Series 372, s0372_ss0060_it0024

Image 2: 1923 construction of the St. Clair Ave. Viaduct (City of Toronto 2016)



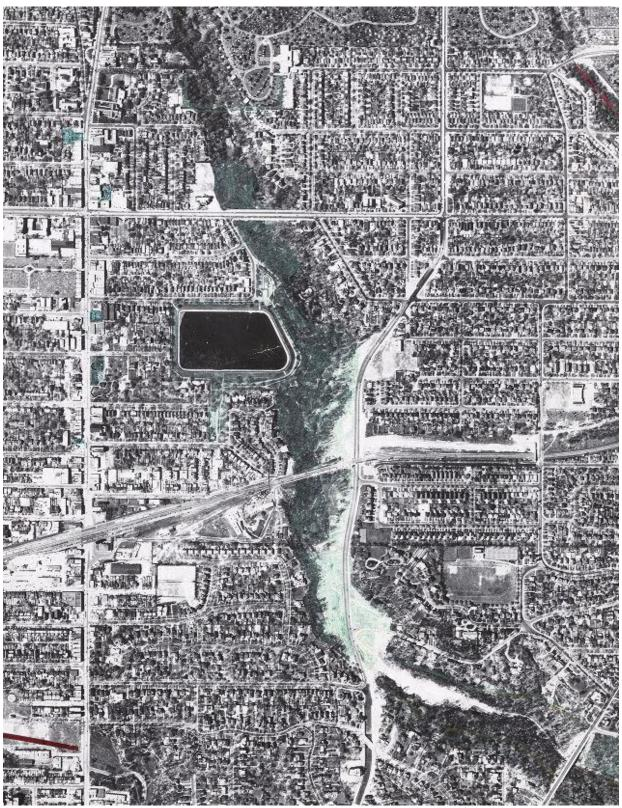


Image 3: 1950 Yellow Creek from Mount Pleasant Cemetery to Roxborough St E (City of Toronto Archives 2020b: 1950-18C)






Image 4: 1964 Yellow Creek from Mount Pleasant Cemetery to Roxborough St E (City of Toronto Archives 2020b:1964-91)





Image 5: 1966 Yellow Creek from Mount Pleasant Cemetery to Rosehill Avenue (City of Toronto Archives 2020b:1966-90)





Image 6: 1966 Yellow Creek from St. Clair Ave to Roxborough Ave (City of Toronto Archives 2020b:1966-66)





Image 7: 1983 Yellow Creek from Mount Pleasant Cemetery to Roxborough St E (City of Toronto Archives 2020b: 1983-51)

